



5th GENERATION INTEGRATED DEVELOPMENT PLAN (IDP) 2022 – 2027

As prescribed by Section 34 of the Local Government: Municipal Systems Act, 2000 (Act No. 32 of 2000) (MSA)

Draft 2nd Review March 2024





Table of Contents

LIST	OF ABB	REVIATIONS AND ACRONYMS	xiii
STRA	TEGIC	OVERVIEW	xvi
FORI	EWORD	BY THE EXECUTIVE MAYOR	1
OVE	RVIEW	BY THE MUNICIPAL MANAGER	3
СНА	PTER 1:	Governance and Institutional Arrangements	5
1.	1 In	tegrated Development Planning	5
1.3	2 C	ompilation and Legal Status of the 5 th Generation IDP 2022 – 2027	6
1.3	3 Re	elationship between the IDP, Budget, Performance Management and Risk Managemer	ıt 7
1.4	4 Re	elationship between the IDP and One Plan	7
1.	5 Th	e IDP and Ward Plans	8
1.0	6 Th	e IDP Planning Process (five-year cycle)	8
1.	7 Re	eview of the Integrated Development Plan	9
1.8	8 Ro	oles and Responsibilities	9
1.9	9 M	unicipal Council	.10
1.		ecutive Mayor and Mayoral Committee (MayCo)	
1.	11 Th	e Administration	.13
1.	12 Fir	st-Year Process Followed	.14
1.	13 Se	econd-Year Process Followed	.14
1.	14 Fir	st Amendment Process Followed	.15
1.	15 Th	ird-Year Process Followed	.16
1.	16 C	orporate Governance	.16
1.		sk Management	
1.		nti–Corruption and Anti–Fraud	
1.		udit and Performance Audit Committee (APAC)	
1.3	20 W	ard Committees	.19
1.2	21 St	akeholders	.19
СНА		State of the Greater Stellenbosch Area	
2.		troduction	
2.2		ard Demarcation	
2.3		ellenbosch Municipality at a Glance	
2.	4 Sc	ocio – Economic Context	
	2.4.1	Population Growth	
	2.4.2	Racial Split	
	2.4.3	Gender Ratio	
	2.4.4	Age Cohorts	
	2.4.5	Household Size	
	2.4.6	Population Density	
2.	5 Fc	ducation	.32



2.5.1 Learner enrolment, the learner-teacher ratio and learner retention rate		32
2.5.	Number of schools and no-fee schools	34
2.5.3	Schools with libraries / media centres	34
2.5.	Education outcomes (matric pass rate)	34
2.6	Health	35
2.6.	l Health Facilities	35
2.6.	2 Emergency Medical Services	35
2.6.3	3 HIV / AIDS and Tuberculosis	36
2.6.	4 Child Health	36
2.6.	5 Maternal Health	37
2.7	Poverty	37
2.7.	I GDPR Per Capita	37
2.7.	2 Income Inequality	38
2.7.3	3 Poverty Line	38
2.8	Basic Service Delivery	39
2.8.	Housing and household services	39
2.8.	2 Free Basic Services	40
2.9	Safety and Security	40
2.9.	l Murder	41
2.9.	2 Sexual Offences	41
2.9.	3 Common Assault	41
2.9.	4 Commercial Crime	41
2.9.	5 Drug–Related Offences	41
2.9.	S Driving under the influence (DUI)	42
2.9.	7 Residential Burglaries	42
2.10	Economy and Labour Market Performance	42
2.10	.1 Sectoral Overview	42
2.10	.2 Formal and Informal Employment	43
2.10	.3 Unemployment	44
CHAPTER	t 3: Strategic Policy Context	45
3.1	Municipal Vision and Strategy	45
3.2	Strategic Focus Areas (SFAs)	46
3.2.	Strategic Focus Area 1: Valley of Possibility	46
3.2.	Strategic Focus Area 2: Green and Sustainable Valley	47
3.2.	3 Strategic Focus Area 3: Safe Valley	47
3.2.	4 Strategic Focus Area 4: Dignified Living	47
3.2.	Strategic Focus Area 5: Good Governance and Compliance	47
3.3	Strategic Objectives and Predetermined Objectives	49
3.4	Core Principles in Executing Strategy	50
3.4.	Alignment with institutional structures and processes	50
3.4.	2 The tools of governance	51
3.5	Global Policy Direction	51



3.5	Sustainable Development Goals (SDGs)	52
3.6	National Policy Direction	52
3.6	.1 National Development Plan (NDP) – 2030	53
3.6	.2 Medium-Term Strategic Framework 2019 – 2024 (MTSF)	54
3.6	.3 National District Development Model and One Plan	55
3.6	.4 Integrated Urban Development Framework (IUDF)	56
3.7	Provincial Policy Direction	57
3.7	The Western Cape Government Provincial Strategic Plan 2019 – 2024	57
3.8	The Cape Winelands District Municipality (CWDM) Strategic Focus	57
3.9	Local Policy Direction	58
3.9	.1 Stellenbosch Municipality	58
3.10	Municipal Manager: Five-Year Plan	60
CHAPTE	R 4: Spatial Development Framework	64
4.1	The Purpose of the Spatial Development Framework	64
4.2	The relationship between the IDP and SDF	64
4.3	The Legislative Framework of Municipal SDFs	65
4.4	Stellenbosch Municipality's work on its SDF, Review and Proposed Amendments	67
4.5	The Spatial Proposals of the SDF	70
4.5	.1 Spatial development 20 -year vision statement	70
4.5	Strategic Focus and Spatial Alignment between the IDP and SDF	70
4.5	Spatial Proposals and Structuring elements of the SDF	71
4.6	SDF and CEF Implementation Frameworks	73
4.6	Settlement hierarchy, priority development areas and themes	74
4.6	.2 Policy Framework	76
4.7 Fram	Catalytic Initiatives - Adam Tas Corridor (ATC) Local Areas Spatial Development ework, Development Guidelines (October 2022) and overlay zone (March 2023)	82
4.7	7.1 Development of Klapmuts	84
4.7	7.2 Alternative rail service along the Baden Powell Drive-Adam Tas-R304 corridor	87
4.8	Institutional Arrangements	88
4.8	.1 Inter-municipal planning	88
4.8	3.2 Private Sector Joint Planning	88
4.8	3.3 Further Planning Work	89
4.8	Other local planning initiatives	89
4.8		
4.8	6.6 Partnerships	90
CHAPTE	R 5: Performance Summary of the 5th Generation IDP 2022 - 2027	92
5.1	Introduction	92
5.2	IDP Performance Reporting: Municipal Manager IDP Priorities for 2022 - 2027	92
5.3	IDP Performance Reporting: Executive Mayor Priorities for 2022 - 2027	
5.4	IDP Performance Reporting: Mayoral Portfolios for 2022 - 2027	
5.5	IDP Performance Reporting: Sector Plans Implementation for 2022 - 2027	100
CHAPTE	R 6: One Plan: Service D, budget, programmes, and projects	105



6.1		Introduction	105
6.2)	Relationship between the One Plan and Integrated Development Plan (IDP)	105
6.3	3	National and Provincial Government Priorities	106
(6.3.1	State of the Nation Address (SONA) 2024	106
(6.3.2	State of the Province Address (SOPA) 2024	107
6.4	ļ	Investments	109
(6.4.1	Public Sector Investment	109
6.5	·	Intergovernmental Budgetary Allocation	110
6.6	•	Cape Winelands District (CWD) JDMA Implementation Plan	114
(6.6.1	The Municipal Energy Resilience Project and Small-Scale Embedded Generations	115
(6.6.2	Cape Winelands District Joint District Approach	116
6.7	•	Agricultural Interventions	118
6.8	3	Stellenbosch Municipality Operational Support Plan	118
6.9)	Gender Mainstreaming	120
(6.9.1	Gender Interventions	120
(6.9.2	Gender Disaggregated Matrix	122
CHAI	PTER	7: Sector Plans and Implementation	125
7.1		Introduction	125
7.2	<u>-</u>	The relationship between the Sector Plans and Strategies	126
7.3	3	Sector Plans and Implementation Strategies	128
-	7.3.1	Air Quality Management Plan	128
-	7.3.2	Environmental Management Plan	129
-	7.3.3	Integrated Human Settlement	133
-	7.3.4	Comprehensive Integrated Transport Plan	145
-	7.3.5	Integrated Waste Management Plan (IWMP)	150
-	7.3.6	Electrical Master Plan	155
-	7.3.7	Water Services Development Plan	156
-	7.3.8	Water Demand Management (WDM)	162
-	7.3.9	Long-Term Water Conservation and Water Demand Management Strategy	166
-	7.3.1	0 Safety and Security Strategy	170
-	7.3.1	1 Disaster Management Plan	173
-	7.3.1	2 Local Economic Development Strategy	180
-	7.3.1	3 Community Development Strategy	187
-	7.3.1	4 Human Resource Strategy	191
-	7.3.1	5 ICT Strategy	192
CHAI	PTER	8: Council Term Projects 2022 – 2027	196
8.1		Smart City	196
8	8.1.1	Guiding Principles to create inclusive smart cities	
8	3.1.2		
8	3.1.3		
8.2		Political Leadership: Five–Year Plans	



	8.2.1	Executive Mayor	198
8.	3 N	Mayoral Portfolios	224
	8.3.1	Portfolio: Human Settlements	225
	8.3.2	Portfolio: Rural Management	233
	8.3.3	Portfolio: Youth, Sport, and Culture	235
	8.3.4	Portfolio: Planning, LED, and Tourism	237
	8.3.5	Portfolio: Financial Services	247
	8.3.6	Portfolio: Protection Services	249
	8.3.7	Portfolio: Corporate Services	252
	8.3.8	Portfolio: Infrastructure Services	254
	8.3.9	Portfolio: Parks, Open Spaces and Environment	259
	8.3.10	Portfolio: Community Services	262
CHA	APTER	9: Public Interest and Expression of Needs	264
9.	.1 (Community Participation	264
9.		Public Participation in the drafting of the $2^{\rm nd}$ Review of the $5^{\rm th}$ Generation IDP 265	2022 – 2027
9.	3 F	Public Participation Statistics: September 2023	268
9.	4 5	Summary of Needs and Priorities	269
9.	5 \	Vard Priorities	272
	9.5.1	Ward Priorities: Ward 1	272
	9.5.2	Ward Priorities: Ward 2	285
	9.5.3	Ward Priorities: Ward 3	290
	9.5.4	Ward Priorities: Ward 4	295
	9.5.5	Ward Priorities: Ward 5	304
	9.5.6	Ward Priorities: Ward 6	315
	9.5.7	Ward Priorities: Ward 7	325
	9.5.8	Ward Priorities: Ward 8	343
	9.5.9	Ward Priorities: Ward 9	347
	9.5.10) Ward Priorities: Ward 10	351
	9.5.11	Ward Priorities: Ward 11	356
	9.5.12	2 Ward Priorities: Ward 12	366
	9.5.13	3 Ward Priorities: Ward 13	374
	9.5.14	Ward Priorities: Ward 14	378
	9.5.15	5 Ward Priorities: Ward 15	381
	9.5.16	Ward Priorities: Ward 16	384
	9.5.17	7 Ward Priorities: Ward 17	390
	9.5.18	3 Ward Priorities: Ward 18	394
	9.5.19	Ward Priorities: Ward 19	399
	9.5.20) Ward Priorities: Ward 20	408
	9.5.21	Ward Priorities: Ward 21	417
	9.5.22	2 Ward Priorities: Ward 22	421
	9.5.23	3 Ward Priorities: Ward 23	426



CHAPTE	R 10: Financial Plan	431
10.1	Introduction	431
10.2	Capital and Operating Budget Estimates	431
10.2	2.1 Budget Assumptions	431
10.2	2.2 Operating Budget Estimates	431
10.3	Financial Management Arrangements	433
10.4	Financial Strategies and Programmes	434
10.5	Medium – Term Capital Expenditure per Strategic Focus Area	435
10.6	Medium – Term Operational Expenditure	436
10.7	Medium-Term Operational Revenue per Strategic Focus Area	436
10.8	Capital Budget 2024/25 – 2026/27 per Directorate	437
10.8	3.1 Capital Budget 2024/25 – 2026/27: Office of the Municipal Manager	437
10.8	3.2 Capital Budget 2023/24 – 2025/26- Directorate: Planning and Economic Development 437	opment
10.8	3.3 Capital Budget 2023/24 – 2025/26- Directorate: Community and Protection Ser	vices 439
10.8	3.4 Capital Budget 2024/25 – 2026/27- Directorate: Corporate Services	442
10.8	3.5 Capital Budget 2024/25 – 2026/27- Directorate: Infrastructure Services	443
10.8	3.6 Capital Budget 2023/24 – 2025/26- Directorate: Financial Services	449
10.9	National and Provincial Investment	450
CHAPTE	R 11: Organisational Scorecard (5 – years)	452
11.1	Five-Year Top-Level Service Delivery and Budget Implementation Plan (SDBIP)	452
11.2	SFA 1 – Valley of Possibility	453
11.3	SFA 2 – Green and Sustainable Valley	456
11.4	SFA 3 – Safe Valley	460
11.5	SFA 4 – Dignified Living	461
11.6	SFA 5 – Good Governance and Compliance	465
CHAPTE	R 12: Implementation, Monitoring and Review (1-year)	471
12.1	SFA 1 – Valley of Possibility	472
12.2	SFA 2 – Green and Sustainable Valley	473
12.3	SFA 3 – Safe Valley	475
12.4	SFA 4 – Dignified Living	476
12.5	SFA 5 – Good Governance and Compliance	479
List of Tal		
	Council Political Representation	
Table 3: I	Executive Mayor and Mayoral Committee (MayCo)	11
	Preparation for the first year of the 5 th Generation IDP 2022 – 2027 Preparation for the second year for the 1 st Review of the 5 th Generation IDP 2022 – 2027	
Table 6: P	reparation for the 1st Amendment of the 5th Generation IDP 2022 – 2027	15
	reparation of the third year for the review and amendment of the 5 th Generation IDP 2022 – 2027 Risk and IDP Alignment	
Table 9:	Members of the Audit Committee	19
	Key Stakeholders	
	Stellenbosch Municipality - Summarised Statistics	



Table 13:	Estimated Population Growth	29
Table 14:	Racial Split	29
Table 15:	Gender Ratio	30
	Health facilities	
	HIV/AIDS Management	
	Child Health	
	Maternal Health	
	Poverty Line	
	Access to Free Basic Services	
	CWDM Strategic Objective 2022 – 2027	
	Horizontal Alignment Matrix	
	Summary Results: Municipal Manager Priority IDP Deliverables 2022 - 2027	
	Municipal Manager 5-Year Plan 2022 - 2027 SPLUMA and Development Principles	
	Spatial Challenges	
	IDP Strategic Focus Areas and the SDF	
	Proposed settlement hierarchy for the Stellenbosch Municipality	
	Specific work guidelines	
	Provincial Infrastructure Projects and Programmes MTEF period 2024/25 – 2026/27	
	Provincial Infrastructure Investment Projects and Programmes in the Municipality for the MTEF period 2024/25 –	
		.111
	Agricultural Interventions for 2022 – 2027	
Table 34:	Agricultural Interventions	.118
Table 35:	Stellenbosch Municipality Operational Support Plan	.119
Table 36:	Gender-Based Interventions	.121
Table 37:	Gender Disaggregated Matrix	.122
Table 38:	The relationship between sector plans	.126
	Items in AQMP	
	Summary Results: EMP - IDP Deliverables 2022 - 2027	
	Implementation: Environmental Management Plan	
	Summary Results: Housing Pipeline - IDP Deliverables 2022 - 2027	
	Priority Housing Projects and Upgrading of Informal Settlements	
	Summary Results: CITP - IDP Deliverables 2022-2027	
	CITP Strategic Interventions	
	Summary Results: IWMP - IDP Deliverables 2022 - 2027	
	Integrated Waste Management Plan Interventions	
	Water Services Development Interventions	
	High-Priority Risks Identified	
	Summary Results: Disaster Management Plan - IDP Deliverables 2022 - 2027	
	Disaster Management Interventions	
	Summary Results: Local Economic Development (LED) - IDP Deliverables 2022 - 2027	
	Local Economic Development Interventions	
	Summary Results: Community Development - IDP Deliverables 2022 - 2027	
	Community development projects / programmes / initiatives	
Table 57:	Clarifying the role of HRM&D vis-à-vis Manager and employees	.191
Table 58:	Key Strategies	. 192
Table 59:	ICT Interventions	. 194
Table 60:	Summary of Results: Mayoral Outcome 1 - Clean, accountable and responsive local government	. 199
	Executive Mayor 5-Year Plan 2022 – 2027	
	Mayoral Outcome 1: Clean, accountable, and responsive local government	. 199
	Summary Results: Mayoral Outcome 2 - Excellent service delivery in all areas within the Greater Stellenbosch	
	Area	
	Mayoral Outcome 2: Excellent service delivery in all areas within the Greater Stellenbosch	
	Summary Results: Mayoral Outcome 3 - LED post the COVID-19 Pandemic and transfer of land to new farmers	
	Mayoral Outcome 3: LED post the COVID-19 Pandemic	
	Summary Results: Mayoral Outcome 4 - Provide housing opportunities for all residents in all housing categories	
	Summary Results: Mayoral Outcome 5 - Development of the Adam Tas Corridor and town establishment of all te	
	cross the municipality area	
	Mayoral Outcome 5: Development of the Adam Tas Corridor and town establishment of all ten dorpies in WCO	
	Mayoral editedine of bevolopinent of the Adam ras editated and fown establishment of all for delipies in Mee	
	Summary Results: Mayoral Outcome 6 - Streamline planning systems and procedures to facilitate desirable grow	
		217



Table 72:	Mayoral Outcome 6: Streamline planning systems and procedures to facilitate desirable growth	217
	Summary Result: Mayoral Outcome 7 - To create safer environments in our communities	
	Mayoral Outcome 7: To create safer environments in our communities	
	Summary Results: Mayoral Outcome 8 - Expansion of the green economy with innovative projects, creating	-
	ervice delivery and job creation	
	Mayoral Outcome 8: Expansion of the green economy with innovative projects, creating a new reality of	
	nd job creation	
	Summary Results: Mayoral Outcome 9 - Alternative Energy	
	Mayoral Outcome 9: Alternative Energy	
	Summary Results: Mayoral Portfolio Human Settlements - IDP Deliverables 2022 - 2027	
	Portfolio Human Settlements: 5-Year Plan 2022 – 2027 Summary Results: Mayoral Portfolio Rural Management - IDP Deliverables 2022/23	
	Portfolio Rural Management: 5-Year Plan 2022 – 2027	
	Summary Results: Mayoral Portfolio Youth, Sport, and Culture - IDP Deliverables 2022/23	
	Portfolio Youth, Sport and Culture: 5-Year Plan 2022 – 2027	
	Summary Results: Mayoral Portfolio Planning, LED, and Tourism- IDP Deliverables 2022/23	
	Portfolio Planning, LED, and Tourism: 5-Year Plan 2022 – 2027	
	Summary Results: Mayoral Portfolio Financial Services - IDP Deliverables 2022/23	
	Portfolio Financial Services: 5-Year Plan 2022 – 2027	
	Summary Results: Mayoral Portfolio Protection Services - IDP Deliverables 2022/23	
	Portfolio Protection Services: 5-Year Plan 2022 – 2027	
	Summary Results: Mayoral Portfolio Corporate Services - IDP Deliverables 2022/23	
	Portfolio Corporate Services: 5-Year Plan 2022 – 2027	
	Summary Results: Mayoral Portfolio Infrastructure Services - IDP Deliverables 2022/23	
Table 94:	Portfolio Infrastructure Services: 5-Year Plan 2022 – 2027	254
	Summary Results: Mayoral Portfolio Parks, Open Spaces. Environment - IDP Deliverables 2022/23	
Table 96:	Portfolio Parks, Open Spaces and Environment: 5-Year Plan 2022 – 2027	259
Table 97: S	ummary Results: Mayoral Portfolio Community Services – IDP Deliverables 2022 – 2023	262
Table 98:	Portfolio Community Services: 5-Year Plan 2022 – 2027	262
	IDP Public Participation Open Days Schedule – September 2023	
Table 100:	Number of Attendees disaggregated by Gender, September 2023	269
Table 101:	Priority areas per Ward	270
Table 102:	Ward 1 – Ward Priorities	272
	Ward 2 – Ward Priorities	
	Ward 3 – Ward Priorities	
	Ward 4 – Ward Priorities	
	Ward 5 - Ward Priorities	
	Ward 6 – Ward Priorities.	
	Ward 7- Ward Priorities	
	Ward 8 - Ward Priorities.	
	Ward 10 Ward Priorities	
	Ward 10 – Ward Priorities	
	Ward 17 - Ward Priorities	
	Ward 13 – Ward Priorities	
	Ward 14 - Ward Priorities	
	Ward 15 – Ward Priorities	
	Ward 16 - Ward Priorities	
	Ward 17 – Ward Priorities	
	Ward 18 - Ward Priorities	
	Ward 19 – Ward Priorities	
	Ward 20 - Ward Priorities	
	Ward 21 – Ward Priorities	
Table 123:	Ward 22 – Ward Priorities	421
	Ward 23 – Ward Priorities	
	Operating Budget Estimates	
Table 126:	Capital Budget Estimates	432
Table 127:	Management Arrangements	433
Table 128:	Key Financial Strategies	434
Table 129:	Capital Expenditure per Strategic Focus Area	435
Table 130:	Operational Expenditure per Strategic Focus Area	436
	Operational Revenue per Strategic Focus Area	
	Capital Budget 2023/24 – 2025/26: Office of the Municipal Manager	
Table 133:	Capital Budget 2024/25 – 2026/27- Directorate: Planning and Economic Development	437



Table 134. Capital Budget 2024/25 - 2020/27 - Directorate: Corporate Services	
Table 135: Capital Budget 2024/25–2026/27- Directorate: Corporate Services	
Table 136: Capital Budget 2024/25 – 2026/27- Directorate: Infrastructure Services	
Table 137: Capital Budget 2023/24 – 2025/26- Directorate: Financial Services	
Table 138: National and Provincial Investment	
Table 139: Provincial dilocation to the Stellenbosch Municipality	450
List of Figures	
Figure 1: Relationship between One Plan and IDP	7
Figure 2: Five-Year IDP Development and review cycle	8
Figure 3: Roles and Responsibilities	9
Figure 4: Executive Mayoral Committee	12
Figure 5: Municipal Management Team	13
Figure 6: Main duties of the Ward Committee	19
Figure 7: Racial Split for the WCO24	
Figure 8: Ratio of % females and males	
Figure 9: Household size	
Figure 10: Number of schools and no-fee schools	
Figure 11: Emergency Medical Services	
Figure 12: Service delivery access levels (HH)	
Figure 13: Sectoral contribution to GDPR 2021	
Figure 14: Municipal Vision and Strategy	
Figure 15: Strategic Focus Areas and Predetermined Objectives	
Figure 16: Sustainable Development Goals (SDGs)	
Figure 17: National Development Plan – An approach to change	
Figure 18: Three NDP Pillars	
Figure 19: UIDF Strategic Goals and Levers	
Figure 20: WCG: Vision Inspired Priorities (VIPs)	
Figure 22: Consolidated Concept for the Municipal Area (Approved November 2019 and 27 July 2019)	
Figure 23: Functional and priority development areas (CEF, June 2023)	
Figure 24: Adam Tas Corridor Local Areas SDF (October 2022)	
Figure 25: Concept Development Framework	
Figure 26: Number of Municipal Manager Priorities achieved for 2022 – 2027	
Figure 27: Comparative analysis of the One Plan and IDP	
Figure 28: Infrastructure Spend as a % of GDPR	
Figure 29: Cape Winelands District Joint District Approach	
Figure 30: Service Delivery Implementation Plans	
Figure 31: AQMP Time frames	129
Figure 32: Housing Pipeline Time Frame, Objective and Estimate Cost	133
Figure 33: Restructuring Zones as indicated in green	135
Figure 34: Priority Human Settlements and Housing Development Areas (PDSHDA)	137
Figure 35: Objectives for the Stellenbosch Municipality Comprehensive Integrated Transport Plans	an (CITP)145
Figure 36: Integrated Waste Management (IWMP) Purpose, Scope, and Status Quo	150
Figure 37: WCWSS Storage Record (2008 – present)	157
Figure 38: Water supply and accommodating growth (Total for WCO24)	
Figure 39: Water Losses from July 2022 to June 2023	
Figure 40: Stellenbosch Bulk Water Consumption	
Figure 41: WC / WDM Measures	
Figure 42: Stellenbosch Bulk Water input volumes	
Figure 43: Stellenbosch Bulk Water Sales	
Figure 44: Unrestricted versus WDM growth in demand	
Figure 45: Updated growth in demand 20-year planning horizon	
Figure 46: Structure of Disaster Management Plan	
Figure 47: Highest Risk, Disaster Risk Reduction Plans and Stakeholders	
Figure 48: Smart City components and initiatives.	
Figure 49: Communication Platforms.	
Figure 51: Capital Expanditure per Strategic Focus Area	
Figure 51: Capital Expenditure per Strategic Focus Area	433



List of Graphs

Graph 1: Age Cohorts for 2022	31
Graph 2: Level of Urbanisation	32
Graph 3: Learner Enrolment	33
Graph 4: Learner–Teacher Ratio	
Graph 5: Learner retention	
Graph 6: Education outcomes (matric pass rate)	
Graph 7: Number of TB patients registered on treatment	
Graph 8: GDP Per Capita	37
Graph 9: Income Inequality	
Graph 10: GDPR Forecast	
Graph 11: Skills Level Contribution, 2022	
Graph 12: Unemployment Rate	
Graph 13: Executive Mayoral Outcome 1: Implementation Progress 2022 – 2027	
Graph 14: Executive Mayoral Outcome 2: Implementation Progress 2022 – 2027	
Graph 15: Executive Mayoral Outcome 3: Implementation Progress 2022 – 2027	
Graph 16: Executive Mayoral Outcome 4: Implementation Progress 2022 – 2027	
Graph 17: Executive Mayoral Outcome 5: Implementation Progress 2022 – 2027	
Graph 18: Executive Mayoral Outcome 6: Implementation Progress 2022 – 2027	
Graph 19: Executive Mayoral Outcome 7: Implementation Progress 2022 – 2027	
Graph 20: Executive Mayoral Outcome 8: Implementation Progress 2022 – 2027	
Graph 21: Executive Mayoral Outcome 9: Implementation Progress 2022 – 2027	
Graph 22: Mayoral Portfolio – Human Settlements 2022 – 2027	
Graph 23: Mayoral Portfolio – Rural Management	
Graph 24: Mayoral Portfolio – Youth, Sport, and Culture	
Graph 25: Mayoral Portfolio – Planning, LED and Tourism	
Graph 26: Mayoral Portfolio – Community Services	
Graph 27: Mayoral Portfolio – Financial Services	
Graph 28: Mayoral Portfolio – Protection Services	
Graph 29: Mayoral Portfolio – Corporate Services	
Graph 30: Mayoral Portfolio – Infrastructure Services	
Graph 31: Parks, Open Spaces and Environment	
Graph 32: Environmental Management Plan – Implementation Plan Progress 2022 – 2027	
Graph 33: Integrated Human Settlements – Implementation Plan Progress 2022 - 2027	
Graph 34: Comprehensive Integrated Transport Plan – Implementation Plan Progress 2022 - 2027	
Graph 35: Integrated Waste Management Plan – Implementation Plan Progress 2022 – 2027	
Graph 36: Water Services Development Plan – Implementation Plan Progress 2022 – 2027	
Graph 37: Disaster Management Plan – Implementation Plan 2022 – 2027	
Graph 39: Community Development – Implementation Plan 2022 – 2027	
Graph 41: Total number of individual submissions per platform (Sept 2023)	
Graph 41: Total number of Ward inputs per ward (Sept 2023)	
Graph 42. Number of community inputs per priority area in sept 2025	207
List of Maps	
Map 1: Locality of Cape Winelands concerning Provincial Boundaries	
Map 2: Locality map of Stellenbosch Municipality concerning Cape Winelands District Boundaries	
Map 3: Locality map of municipal boundaries	
Map 4: Spatial distribution of Provincial Infrastructure Investment in WCO24 2024/25 - 2024/27	113



Contents Revisions

Section	Revisions made during the review process		
List of Acronyms	Reviewed		
Foreword by the Executive Mayor	The Foreword of the Executive Mayor was replaced to take into account changes in the social, political, and economic conditions.		
Overview by the Municipal Manager	The Foreword of the Municipal Manager was replaced to take into account changes in the social, political, and economic conditions.		
Chapter 1: Governance and Institutional Arrangements	Chapter 1 was reviewed and updated where necessary considering the municipality's changing circumstances.		
Chapter 2: State of the Greater Stellenbosch Area	Chapter 2 was reviewed and updated with figures from the 2023 MERO, SEP reports and 2022 SA Statistics.		
Chapter 3: Strategic Policy Context	Chapter 3 was reviewed and updated. The pre-determined objectives for the Strategic Focus Area (SFA) were corrected.		
Chapter 4: Spatial Development Framework	Additional information was included in Chapter 4 relating to the Adam Tas Corridor.		
Chapter 5: Performance Summary of the 5 th Generation IDP 2022 - 2027	Chapter 5 was reviewed to reflect on the performance of the implementation plans of the $5^{\rm th}$ Generation IDP 2022 -2027.		
Chapter 6: One Plan: Service Delivery, Budget, Programmes and Projects	Chapter 6 was reviewed and updated. The Cape Winelands Joint Approach initiatives and agricultural interventions have been updated to indicate the progress to date.		
Chapter 7: Sector Plans and Implementation	Chapter 7 was reviewed and updated. The sector plans were reviewed by the departments and updated to be aligned with newly adopted sector plans. The IDP deliverables and targets on the implementation plans have been adjusted taking into account changes in the social, political, and economic conditions.		
Chapter 8: Council Term Projects 2022 – 2027	Chapter 8 was reviewed and updated. The IDP deliverables and targets on the Mayoral and Mayoral Portfolio implementation plans have been adjusted taking into account changes in the social, political, and economic conditions.		
Chapter 9: Public Interest and Expression of Needs	Chapter 9 was reviewed and updated with the latest public participation statistics and draft revised ward priorities for 2022 – 2024.		
Chapter 10: Financial Plan	Chapter 10 was reviewed and updated where necessary considering the municipality's changing circumstances.		
Chapter 11: Organisational Scorecard (5-YEARS)	Chapter 11 was reviewed and updated where necessary considering the municipality's changing circumstances.		
Chapter 12: Implementation, Monitoring and Review (1-YEAR)	Chapter 12 was reviewed and updated where necessary considering the municipality's changing circumstances.		



LIST OF ABBREVIATIONS AND ACRONYMS

Abbreviation / Acronyms	Description	Abbreviation / Acronyms	Description
AQMP	Air Quality Management Plan	LUMS	Land Use Management System
CBD	Central Business District	LUPA	Land Use Planning Act
СВО	Community-Based Organisation	MAYCO	Mayoral Committee
CITP	Comprehensive Integrated Transport Plan	MDG	Millennium Development Goal
CoCT	City of Cape Town	MDGs	Millennium Development Goals
CRR	Capital Replacement Reserve	MEC	Member of the Executive Council
CSP	Community, Social and Personal Services	MFMA	Local Government: Municipal Financial Management Act, 2003 (Act No. 56 of 2003)
CWDM	Cape Winelands District Municipality	MOU	Memorandum of Understanding
DBSA	Development Bank of South Africa	MSA	Local Government: Municipal Systems Act, 2000 (Act No. 32 of 2000)
DCoG	Department of Cooperative Governance	MTREF	Medium-Term Revenue and Expenditure Framework
DEADP	Department of Environmental Affairs and Development Planning	MTSF	Medium-Term Strategic Framework
DGDS	District Growth and Development Strategy	NDP	National Development Plan
DLG	Department Local Government	NGO	Non-Governmental Organisation
DMA	Disaster Management Act, 2002 (Act No. 57 of 2002)	NGP	New Growth Path
DoRA	Division of Revenue Act	NHDP	Neighbourhood Development Plan
DTPW	Department of Transport and Public Works	NMT	Non-motorised Transport
du/ha	Dwelling units per hectare	NPO	Non-Profit Organisation
DWAF	Department of Water and Sanitation (previously Department of Water Affairs and Forestry)	NSDP	National Spatial Development Perspective
ECD	Early Childhood Development	PEA	Potentially Economically Active
EDA	Economic Development Agency	PGWC	Provincial Government of the Western Cape
EPWP	Expanded Public Works Programme	PMS	Performance Management System
FLISP	Finance Linked Individual Subsidy Programme	PMS	Performance Management System
FPSU	Farmer Production Support Unit	POE	Portfolio of Evidence
GCM	Greater Cape Metro	PSDF	Provincial Spatial Development Framework
GDP	Gross Domestic Product	PSTP	Provincial Sustainable Transport Programme
GDP-R	Gross Domestic Product in Rand	RAP	Rural Area Plan
GGP	Gross Geographic Product	RSIF	Regional Spatial Implementation Framework
GIS	Geographic Information System	SALGA	South African Local Government Association
GRAP	Generally-Recognised Accounting Practices	SAMWU	South African Municipal Workers Union
GVA-R	Gross Value-Added in Rand	SANBI	South African National Biodiversity Institute
HDI	Human Development Index	SAPS	South African Police Service
HIV/AIDS	Human Immunodeficiency Virus/Acquired Immune Deficiency Syndrome	SDBIP	Service Delivery and Budget Implementation Plan
HR	Human Resources	SDF	Spatial Development Framework
IDP	Integrated Development Plan	SITT	Stellenbosch Infrastructure Task Team
IHS	Integrated Human Settlements	SLA	Service Level Agreement
IHSP	Integrated Human Settlement Plan	SM	Stellenbosch Municipality
IIC	Infrastructure Innovation Committee	SMME	Small Medium and Micro Enterprises
I-MAP	Implementation Plan	SOE	State-Owned Enterprises



Abbreviation / Acronyms	Description	Abbreviation / Acronyms	Description
IMATU	Independent Municipal Allied Trade Union	SOP	Standard Operating Procedure
IMESA	Institute for Municipal Engineers South Africa ITP Integrated Transport Plan	SPLUMA	Spatial Planning and Land Use Management Act, 2013 (Act No. 16 of 2013)
IPC	Integrated Planning Committee	SU	Stellenbosch University
IRDP	Integrated Residential Development Programme	UDS	Urban Development Strategy
ISC	Integrated Steering Committee	UISP	Upgrading of Informal Settlements Programme
IWMP	Integrated Waste Management Plan	US	University of Stellenbosch
JPI	Joint Planning Initiative	WCDSP	Western Cape Draft Strategic Plan
KPA	Key Performance Area	WCG	Western Cape Government
KPI	Key Performance Indicator	WDM	Water Demand Management
LED	Local Economic Development	WESGRO	Western Cape Tourism, Trade and Investment Promotion Agency
LEO	Law Enforcement Officer	WSA	Water Service Authority
LGMTEC	Local Government MTEC	WSDP	Water Services Development Plan
LHA	Lanquedoc Housing Association	WtE	Waste to Energy
LM	Local Municipality	wwtw	Wastewater Treatment Works





Integrated Development Plan for 2022 – 2027

Compiled in terms of the Local Government: Municipal Systems Act, 2000 (Act No. 32 of 2000)

The Integrated Development Plan is the municipality's principal five-year strategic plan that deals with the most critical development needs of the municipal area (external focus) and the organisation's most critical governance needs (internal focus).

The Integrated Development Plan-

- is adopted by the council within one year after a municipal election and remains in force for the council's elected term (five years);
- is drafted and reviewed annually in consultation with the local community as well as interested organs of state and other role players;
- guides and informs all planning and development, and all decisions concerning planning, management, and development;
- forms the framework and basis for the municipality's medium-term expenditure framework, annual budgets, and performance management system; and
- seeks to promote integration by balancing the economic, ecological, and social pillars of sustainability without compromising the institutional capacity required in the implementation, and by coordinating actions across sectors and spheres of government.



STRATEGIC OVERVIEW

Vision, Mission, and Values





FOREWORD BY THE EXECUTIVE MAYOR



Cllr Adv Gesie van Deventer Executive Mayor

DRAFT

As we embark on the 2nd review of the 5th Generation Integrated Development Plan (IDP), we delve into Stellenbosch Municipality's vision for the upcoming five-year term. This comprehensive assessment not only reflects on our achievements but also critically evaluates our current status and outlines the tasks that lie ahead. Over the past few years, we have not only met but often surpassed our goals, triumphing over numerous challenges along the way.

Our overarching strategy centers on implementing pragmatic solutions, delivering exceptional services to our residents, prioritising economic and social development, and fortifying our reputation for good governance practices and sound financial management. Beyond a mere document or report, this IDP is deeply personal to me. It encapsulates the essence

of the Stellenbosch Council's plans, actions, and accomplishments, detailing our government's endeavours to create a clean, safe, and prosperous environment that attracts investment, fosters job creation, and uplifts communities out of poverty. Local government is the closest conduit to our residents and communities. As elected councillors, we are entrusted with the responsibility of serving the needs of all communities, including the 14 "dorpies," equitably and sustainably.

Public participation in the IDP and Budget processes is of paramount importance. Thankfully, our residents in Stellenbosch have actively engaged with the municipality, contributing insights into their needs and priorities. This engagement aids us in meticulous planning and ensures sustainable growth throughout the municipal area (WC024).

The IDP serves as the foundational framework for the municipality to fulfil its mandate and execute its budget. Additionally, it aids us in continuously planning ahead, working diligently, and delivering the services we are accountable for.

Among the key priorities for this term, we are steadfast in ensuring an efficient and effective local government that is accountable and responsive. Our zero-tolerance approach to corruption is unwavering, and we consistently demonstrate our commitment to act decisively when the need arises.

Our commitment to running a clean and transparent government is resolute, with a focus on optimising every public fund for service improvement, maintenance, upgrades, and development. Notably, we are progressing well in our plans to co-generate electricity to shield our communities from the adverse effects of load shedding.

The crucial matter of housing for all our residents remains a top priority. While housing is not a municipal competency, we continue to maximise our resources to provide housing opportunities across various categories, from rental stock to BNG and GAP housing, upgrades of informal settlements, and mixed-use developments.

We will continue to build a municipality of opportunity that creates an enabling environment for economic growth and job creation, and to aid those who need it most. We will also continue to provide quality services to all residents and serve the residents of the Greater Stellenbosch in a well-run, corruption-free administration.



I extend my gratitude to the Deputy Mayor, Councillor Jeremy Fasser, the members of my Mayoral Committee, all our councillors, and the Municipal Manager and Administration for crafting this updated roadmap. Our commitment to realising the vision of becoming a Valley of Opportunity and Innovation for all residents remains steadfast. This document symbolises our unwavering dedication to creating meaningful opportunities for everyone in our community.

CLLR ADV GESIE VAN DEVENTER EXECUTIVE MAYOR



OVERVIEW BY THE MUNICIPAL MANAGER



Geraldine Mettler Municipal Manager

DRAFT

In the realm of local governance, I take pride in Stellenbosch Municipality's commitment to delivering essential services amidst considerable pressure and uncertainty. Our ability to adapt and respond to the everchanging dynamics of the world has been a testament to our resilience as an organisation and our capability as a local government.

The IDP is a strategic tool that guides all the activities of local government in consultation with residents and stakeholders. Its focus is on development in a broader sense and is a structured plan that informs budget priorities, decision-making, and the allocation of resources. Since local government exists to provide municipal services to all residents, it is essential that it interact with the people living in the city and obtain their input in their elected government's plans and vision.

This IDP articulates a set of focused objectives aimed at directing public funds towards programmes and projects that provide the greatest benefit to the public in an equitable manner. The inputs from our communities form the bedrock of the entire IDP and budgeting processes.

Residents now have multiple avenues to express their views on the IDP and articulate their priorities for their wards. Interactive pages on our municipal website, emails, a dedicated WhatsApp line, a variety of social media platforms, and traditional written submissions have become invaluable tools for engaging with our communities. Coupled with community meetings across the entire municipal area, these tools have provided residents with ample opportunities to actively participate in the IDP and Budget processes.

The IDP serves as our roadmap, outlining our current position and future aspirations. It facilitates the evaluation of community needs, the identification of ward priorities, and the reaffirmation of our strategic objectives. Crucially, the IDP informs the municipal budget, aligning practical plans with identified needs. This underscores the importance of reaching as many residents as possible and encouraging active involvement in the decision-making process.

Key priorities outlined for the administration in the 5th Generation IDP encompass various facets:

- E-governance (SMART CITY);
- Bulk infrastructure upgrades for economic development;
- Critical road infrastructure upgrades for safety and development;
- Clean, green electricity generation for economic sustainability;
- Financial viability and sustainability through long-term planning;
- Zero-tolerance approach to corruption;
- Focus on social and gap housing;
- Finalising the Inclusionary Housing Policy;
- Continuing wealth creation through the title deed programme;
- The Adam Tas Corridor development;
- Improvements in business processes in the Planning Department;
- Establishment of a land invasion unit; and
- Enhancements to safety through expanded surveillance networks.



The municipality's achievements are a testament to our commitment to collaboration, good governance practices, transparency, and organisational stability. Fiscal discipline, operational restraint, and sound corporate governance have positioned the municipality to resiliently weather any storm.

Our effective partnerships with industry, investors, residents, and community organisations continue to strengthen, and I extend my gratitude to all partners and stakeholders for their contributions. I anticipate that opportunities for even stronger partnerships and collaboration will flourish during the implementation of this new IDP.

Special thanks to our Executive Mayor, Mayoral Committee, Councillors, and Directors for their guidance and significant contributions in enhancing the functionality of our administration for all residents. Together with the residents and stakeholders of the Stellenbosch Municipality, we can transform our towns into places of excellence and opportunity for all.

GERALDINE METTLER
MUNICIPAL MANAGER



CHAPTER 1:

Governance and Institutional Arrangements

1.1 Integrated Development Planning

The Local Government: Municipal Systems Act, 2000 (Act No. 32 of 2000) (MSA) mandates South African municipalities to formulate a five-year Integrated Development Plan (IDP) to inform the municipal budget and guide all development within the municipal area. The IDP is considered the municipality's principal strategic plan that deals with the most critical development needs of the municipal area as well as the most critical governance needs of the organisation.

As the principal planning instrument that guides and informs the municipal budget, the planning process has to provide a forum for identifying, unpacking, and resolving the real issues that face the residents of Stellenbosch Municipality. Identifying these issues in consultation with communities makes it possible for the municipality to propose realistic and workable solutions that can be budgeted for, implemented, and monitored in a controlled environment. These issues may be overarching issues that affect the whole municipality or may only affect specific communities. It is therefore crucially important that the IDP be developed after the completion of a public participation process in which community stakeholders were thoroughly consulted. The plan is also developed in partnership with the provincial and national governments as well as the district municipality.

At the heart of the IDP lies improvement in the provision of basic municipal services and expanding livelihood opportunities for the people of the Stellenbosch Municipality. The IDP also focuses on expanding and transforming municipal capacity, enterprise development, and, crucially, exploring new ways of working and living together. This is especially relevant in an ever-changing environment.



1.2 Compilation and Legal Status of the 5th Generation IDP 2022 – 2027

SECTION 35(1) OF THE MSA

An IDP is adopted by the council of a municipality:

- (a) is the principal strategic planning instrument which guides and informs all planning and development, and all decisions with regard to planning, management and development, in the municipality;
- (b) binds the municipality in the exercise of its executive authority, except to the extent of any inconsistency between a municipality's integrated development plan and national or provincial legislation, in which case such legislation prevails; and
- (c) binds all other persons to the extent that those parts of the integrated development plan that impose duties or affect the rights of those persons have been passed as a bylaw.



CHAPTER 5 AND SECTION 26 OF THE MSA

Core components of IDPs: An integrated development plan must reflect-

- (a) The municipal council's vision for the long-term development of the municipality, with special emphasis on the municipality's most critical development and internal transformation needs;
- (b) An assessment of the existing level of development in the municipality, which must include an identification of communities that do not have access to basic municipal services;
- (c) The council's development priorities and objectives for its elected term, including its local economic development aims and its internal transformation needs;
- (d) The council's development strategies, which must be aligned with any national and provincial sectoral plans and planning requirements binding on the municipality in terms of legislation;
- (e) A spatial development framework that must include the provision of basic guidelines for a land-use management system for the municipality;
- (f) The council's operational strategies;
- (g) Applicable disaster management plans;
- (h) A financial plan, which must include a budget projection for at least the next three years; and
- (i) The key performance indicators and performance targets are determined in terms of Section 41.

The IDP is informed by a leadership agenda, as contained in national and provincial policy documents, as well as the needs of local citizens and public, private, and community organisations. It directs and is informed by different aspects of the municipality's work, including how the municipality is structured politically and administratively, the municipal budget, the sector plans and service delivery and budget implementation plans of different municipal services, and how the municipality manages its performance.

The 2nd Amendment of the 5th Generation IDP 2022 – 2027 outlines the following chapters:

Chapter I:	Governance and	Institutional Arrangements;
------------	----------------	-----------------------------

- Chapter 2: State of the Greater Stellenbosch Area;
- Chapter 3: The Strategic Policy Context;
- Chapter 4: Spatial Development Framework;
- Chapter 5: Performance Summary of the 5th Generation IDP 2022 2027;
- Chapter 6: One Plan: Service Delivery, Budget, Programme and Projects;
- Chapter 7: Sector Planning and Implementation;
- Chapter 8: Council Term Projects 2022 2027;
- Chapter 9: Public Interest and Expression of Needs (Community Participation);
- Chapter 10: Financial Plan;
- Chapter 11: Organisational Scorecard (5 Years); and
- Chapter 12: Implementation, Monitoring and Review (1- year).



1.3 Relationship between the IDP, Budget, Performance Management and Risk Management

The IDP process, together with the performance management process, should be seamlessly integrated, where the IDP ensures that the planning stage for performance management occurs, and performance management fulfils the implementation, monitoring, and evaluation of the IDP process. This is prescribed according to the Performance Management Guide for Municipalities, DPLG, 2001.

The role of the Budget is to attach money to the objectives that are contained in the IDP, and the Budget gets monitored through the Service Delivery Budget Implementation Plan (SDBIP). The IDP, therefore, provides the strategic direction for the municipality, whereas the Budget should ensure the implementation of the IDP.

Risk management is one of management's core responsibilities according to Section 62 of the Local Government: Municipal Finance Management Act, 2003 (Act No. 56 of 2003) (MFMA) and is an integral part of the internal processes of a municipality. It is a systematic process to identify, evaluate, and address risks continuously before such risks can negatively impact the service delivery capacity of the Stellenbosch Municipality. Risk management provides reasonable assurance that the institution will be successful in achieving its goals and objectives.

1.4 Relationship between the IDP and One Plan

The One Plan does not replace the Integrated Development Plan (IDP) of the municipality as the "single, inclusive, and strategic plan for the development of the municipality." It is envisaged that the One Plan will strengthen and enhance the IDP and other plans of the municipalities. It is foreseen to provide greater certainty and direction for the IDP. During the development of the One Plan, the IDP informed the One Plan. However, after approval of the One Plan, the IDP will be guided by the strategies and priorities outlined in the One Plan. In this regard, the IDP will be the vehicle through which implementation of the One Plan will happen at the local government level.

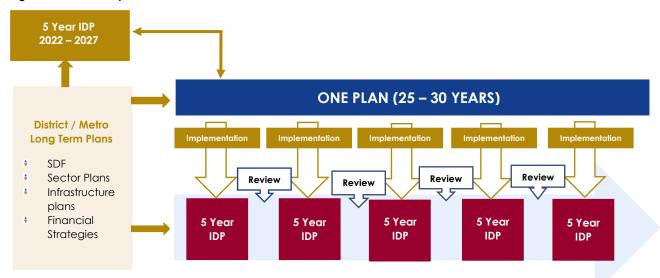


Figure 1: Relationship between One Plan and IDP



1.5 The IDP and Ward Plans

The twenty - three (23) ward plans include:

- A consensus on priorities for the relevant ward(s);
- An implementation plan; and
- † The capital budget is available for the relevant wards, including the small capital budget.

Ward plans help make sure that the IDP is more targeted and relevant to the needs of all groups, including the most vulnerable. These plans give ward committees a way to plan and carry out their roles and responsibilities in a systematic way. They are the basis for conversations between the municipality and ward committees about setting priorities and making budget requests. Ward committees will also use them to keep track of and evaluate progress throughout the year. The information is, however, on a detailed level and is not duplicated in the IDP, but a detailed ward plan is available on request.

1.6 The IDP Planning Process (five-year cycle)

According to the MSA, every new council that comes into office after the local government elections has to prepare an IDP that will guide them for the five years that they are in office. The IDP is, therefore, linked to the five-year term of office of councillors. This does, however, not restrict all proposals in the IDP to five years. The strategic goals that are part of the municipality's strategy all have a longer than five-year horizon, similar to the Spatial Development Framework (SDF) of the municipality.

A clear distinction must also be made between the main IDP, which is compiled every five years (or if a new council comes into power within the five-year period and does not accept the previous council's IDP), and the annual review of the IDP. The annual review is not a replacement for the five-year IDP, and its purpose is not to interfere with the long-term strategic orientation of the municipality. The annual review reflects, and progress reports made concerning the five-year strategy (and strategic goals) and proposes adjustments to the strategy, if necessary, because of changing internal and external circumstances that impact the appropriateness of the IDP.

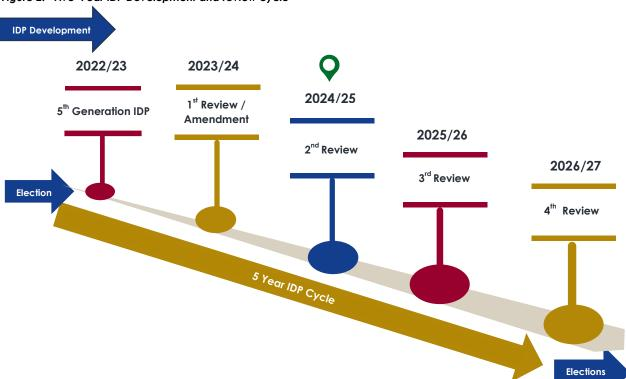


Figure 2: Five-Year IDP Development and review cycle



1.7 Review of the Integrated Development Plan

Section 34 of the MSA prescribes that a municipality -

- a) must review its integrated development plan
 - annually following an assessment of its performance measurement in terms of section 41;
 - (ii) to the extent that changing circumstances so demand;

The review process serves as an institutional monitoring process where stakeholders can meet to discuss the successes and progress of the previous financial year. It is not designed to interfere with the long-term strategic objectives of the municipality. The review process is a strategic process to ensure the institution remains in touch with its intentions, informed of the varying needs of residents and up to date with the changing environment within which it functions.

The Stellenbosch Municipality, in collaboration with all relevant stakeholders and following the completion of the IDP public participation engagements during September 2023, must now review its

This is the second review to occur since the adoption of the 5th Generation IDP 2022 - 2027 in May 2022.

Importantly, this review does not seek to replace or rewrite the IDP that was adopted by the Council on 25 May 2022. The purpose of this review, as instructed by the MSA, is to examine the progress made on the implementation of the IDP and assess the municipality's strategic objectives and targets as set out in the IDP.

The priorities and key performance deliverables identified in this review of the IDP will seek to better inform the municipality's budget, and sector plans and streamline service delivery initiatives. This will ensure that the Stellenbosch Municipality remains on course to attain its strategic objectives.

1.8 **Roles and Responsibilities**

Section 53 of the Local Government: Municipal Systems Act, 2000 (Act No. 32 of 2000) (MSA) stipulates, inter alia, that the respective roles and areas of responsibility of each political structure and political office bearer of the municipality and the Municipal Manager must be defined.

Figure 3: Roles and Responsibilities

Executive Mayor and Municipal Council Municipal Manager and Management Team In terms of the MSA and the MFMA, the Executive Assist with public participation process. Provide technical / sector expertise Assist the ward councillor (who is the and information Mayor must: Manage the drafting of the IDP; chairperson) in identifying challenges and Provide inputs related to the various Assign responsibilities in this regard to the needs of residents. planning steps; Nunicipal Manager; Provide a mechanism for discussion and Summarise / digest / process inputs Submit the draft plan to the municipal council negotiation between different from the participation process for adoption; and stakeholders in the ward; Discuss and comment on inputs from Co-ordinate the annual revision of the IDP and Interact with other forums and specialists; and determine how the IDP taken into account or organisations on matters affecting the Address inputs from and give revised for the purposes of the Budget. feedback to the community. ward; The Municipal Council Draw up a ward plan that offers The Council is the ultimate decision-making suggestions on how to improve service authority. delivery in the particular ward; Decisions to approve or amend the Disseminate information in the ward; and municipality's IDP may not be delegated and Monitor the implementation process have to be taken by the full Council. concerning its area



1.9 Municipal Council

The Council performs both legislative and executive functions. It focuses on legislative, oversight, and participatory roles and has delegated its executive function to the Executive Mayor and the Mayoral Committee. Its primary role is to debate issues publicly as well as facilitate political debates and discussions. Apart from their functions as policymakers, councillors are also actively involved with community work and in the various social programmes in the municipal area.

Stellenbosch Municipality is represented by 45 councillors, of whom 23 were elected directly as ward councillors. The rest of the councillors were elected based on the proportion of votes cast for the different political parties. The political composition of the Council is as follows:

Table 1: Council Political Representation

Political Party	Number of Councillors
Democratic Alliance (DA)	28
African National Congress (ANC)	8
GOOD	3
Economic Freedom Fighters (EFF)	2
African Christian Democratic Party (ACDP)	1
People's Democratic Movement (PDM)	1
Patriotic Alliance (PA)	1
Vryheidsfront Plus (VF)	1
Total	45

Below is a table that categorises the councillors within their respective political parties and wards.

Table 2: Ward Councillors and Proportional Councillors

No.	Name of Councillor	Capacity	Political Party	Ward Councillor and Proportional (PR)
1.	G van Deventer (Adv)	Executive Mayor	DA	PR
2.	JS Fasser (Mr)	Deputy Executive Mayor including Financial Services portfolio	DA	PR
3.	Q Smit (Mr)	Speaker	DA	PR
4.	A Hanekom (Mr)	Part-time	DA	PR
5.	S Schafer (Mr)	Part-time	DA	PR
6.	X Kalipa (Mr)	MayCo Member	DA	PR
7.	P Crawley (Ms)	Chief Whip	DA	PR
8.	X Mdemka (Ms)	Part - time	DA	PR
9.	N Olayi (Mr)	Part-time	DA	PR
10.	R Pheiffer (Mr)	MayCo Member	DA	Ward Councillor: Ward 1
11.	WC Petersen (Ms)	Part-time	DA	Ward Councillor: Ward 2
12.	C Manuel (Mr)	Part-time	DA	Ward Councillor: Ward 3
13.	R Adams (Mr)	Part-Time	DA	Ward Councillor: Ward 4
14.	RB van Rooyen (Mr)	Part-time	DA	Ward Councillor: Ward 5
15.	NE Mcombring (Ms)	Part-time	DA	Ward Councillor: Ward 6
16.	A Ferns (Ms)	Part-time	DA	Ward Councillor: Ward 7
17.	C van Wyk (Ms)	MayCo Member	DA	Ward Councillor: Ward 8
18.	Z Dalling (Ms)	Part-Time	DA	Ward Councillor: Ward 9
19.	R du Toit (Ms)	MayCo Member	DA	Ward Councillor: Ward 10
20.	J Serdyn (Ms)	Part-time	DA	Ward Councillor: Ward 11
21.	E Vermeulen (Ms)	Part-time	DA	Ward Councillor: Ward 16
22.	P Johnson (Mr)	MayCo Member	DA	Ward Councillor: Ward 17
23.	J Anthony (Ald)	MayCo Member	DA	Ward Councillor: Ward 18
24.	J Williams (Mr)	MayCo Member	DA	Ward Councillor: Ward 19
25.	J Joon (Mr)	MayCo Member	DA	Ward Councillor: Ward 20



No.	Name of Councillor	Capacity	Political Party	Ward Councillor and Proportional (PR)
26.	M Slabbert (Mr)	Part-time	DA	Ward Councillor: Ward 21
27.	E Groenewald (Ms)	Part-time	DA	Ward Councillor: Ward 22
28.	L Nkamisa (Mr)	MayCo Member	DA	Ward Councillor: Ward 23
29.	RS Nalumango (Ms)	Part-time	ANC	PR
30.	N Ntsunguzi (Ms)	Part-time	ANC	PR
31.	MG Rataza (Mr)	Part-time	ANC	PR
32.	N Mananga – Gugushe (Ms)	Part-time	ANC	PR
33.	A Tomose (Mr)	Part-time	ANC	Ward Councillor: Ward 12
34.	M Nkopane (Ms)	Part-time	ANC	Ward Councillor: Ward 13
35.	MM Danana (Mr)	Part-time	ANC	Ward Councillor: Ward 14
36.	EP Masiminini (Mr)	Part-time	ANC	Ward Councillor: Ward 15
37.	CD Noble (Mr)	Part-time	GOOD	PR
38.	RB Hendrikse (Ms)	Part-time	GOOD	PR
39.	M van Stade (Mr)	Part-time	GOOD	PR
40.	ZR Ndalasi (Mr)	Part-time	EFF	PR
41.	NM Mkhontwana (Ms)	Part-time	EFF	PR
42.	OL Jooste (Mr)	Part-time	ACDP	PR
43.	W Pietersen (Mr)	MPAC Chairperson	PDM	PR
44.	J Andrews (Mr)	Part-time	PA	PR
45.	I De Taillefer (Ms)	Part-time	VF Plus	PR

1.10 Executive Mayor and Mayoral Committee (MayCo)

The Mayoral Committee assists the Executive Mayor of the municipality, who oversees the municipality's political executive branch. The Executive Mayor is at the centre of the system of governance since executive powers are vested in the executive mayor to oversee the day-to-day affairs. This encompasses an overarching strategic and political responsibility. The key element of the executive model is that executive power is vested in the Executive Mayor, in addition to delegated powers assigned by the Council. Although accountable for the strategic direction and performance of the municipality, the Executive Mayor operates in consultation with the Mayoral Committee.

Table 3: Executive Mayor and Mayoral Committee (MayCo)

Name of member	Portfolio
Alderman G van Deventer	Executive Mayor
Cllr J Fasser	Deputy Executive Mayor, including Financial Services
Cllr P Johnson	MayCo member: Infrastructure Services
Cllr X Kalipa	MayCo member: Community Services
Cllr R Pheiffer	MayCo member: Protection Services
Cllr L Nkamisa	MayCo member: Corporate Services
Cllr JC Anthony	MayCo member: Youth, Sport, and Culture
Cllr J Williams	MayCo member: Parks, Open Spaces and Environment
Cllr R du Toit	MayCo member: Human Settlements
Cllr J Joon	MayCo member: Rural Management
Cllr C van Wyk	MayCo member: Planning, Local Economic Development and Tourism



Figure 4: Executive Mayoral Committee



MayCo Members



Reginald Pheiffer Protection Services



JC Anthony



Carli van Wyk Youth, Sport and Culture Planning, LED & Tourism



Jeremy Fasser Financial Services



Rozette du Toit Human Settlement



Peter Johnson Infrastructure Services



Xolile Kalipa Community Services



Lwando Nkamisa Corporate Services



James Williams Parks, Open Spaces & Environment



Joseph Joon Rural Management



1.11 The Administration

The Municipal Manager is the Chief Accounting Officer of the municipality. The Municipal Manager is the head of the administration and primarily must serve as the chief custodian of service delivery. The Municipal Manager is assisted by the Management Team, which reports directly to the Municipal Manager. The structure of the management team is outlined in the diagram below:

Figure 5: Municipal Management Team



Annalene de Beer Director: Corporate Services

Administrative Services; Legal and Compliance; Human Resources Management; Individual Performance Management; Information and Communication Technology; Councillor's Support; Committee Services; Municipal Court; and Properties Management and Municipal Building Maintenance.



Anthony Barnes
Director: Planning and Economic
Development

Development Management; Development Planning; Integrated Human Settlements; Building Management; Heritage Resource Management; Spatial Planning and Land Use Management; Local Economic Development and Tourism, Housing Development; Informal Settlements; and Housing Administration.



Geraldine Mettler Municipal Manager

Strategic Management; Internal Audit; Corporate Governance; Risk Management; Intergovernmental Relations; International Relations; Integrated Development Planning; Organisational Performance Management; Communications; and Knowledge Management.



Kevin Carolus Chief Financial Officer

Revenue Management; Expenditure Management; Budget Preparation and Management; Management of Financial Statements; Supply Chain Management; Financial Systems; and Asset Management.



Shane Chandaka Director: Infrastructure Services

Roads, Transport and Storm Water; Water and Wastewater Services; Electrical Services; Waste Management; and Infrastructure Planning, Development, and Implementation.



Gary Boshoff Director: Community and Protection Services

Community Development; Protection Services; Disaster Management and Fire Services, Traffic and Law Enforcement Services; Library Services; Parks and Cemeteries; Recreation, Sport, and Halls; and Environmental Management.



1.12 First-Year Process Followed

The table below reflects the preparation for the 5th Generation Integrated Development Plan 2022 – 2027.

Table 4: Preparation for the first year of the 5th Generation IDP 2022 - 2027

Date	Action(s)
July / August 2021	 Approval of the mSDF / IDP / Budget Process Plan / Time Schedule. Cape Winelands District Municipality hosted a discussion session on the Section 27 Framework.
September 2021 - November 2021	 With the Local Government Elections completed in November 2021, it was critical for the municipality to carefully manage the process to ensure compliance with legislation and the successful development of the 5th Generation IDP 2022 – 2027, therefore an Amended mSDF / IDP / Budget Process Plan / Time Schedule was submitted to Council on 23 November 2021 for consideration and approval. The IDP public participation period started on 29 November 2021 and ended on 12 January 2022. A link to access IDP pre-recorded videos was published on the municipal Youtube Channel, shared via Facebook, Twitter, WhatsApp, Stellenbosch Citizen App and on the municipal website. Feedback was also provided on the implementation of projects per ward. An electronic written submission form was created on the municipal website for the community and stakeholders to provide input into the development of the 5th Generation IDP 2022 – 2027. This website link (URL) was shared via Facebook, Twitter, WhatsApp, and the Stellenbosch Citizen App. Hard copies of the submission form were also made available at all libraries and ward offices.
December 2021 - February 2022	 An Online Sector Engagement was held on 11 January 2022 to determine the sector needs and collectively devise plans to address the needs. MayCo and management had a strategic session from 13 – 14 January 2022 to consider the external and internal analysis and strategies around the 5-year development priorities and operational strategies (programmes / projects / activities and actions). Departmental sessions were held with all departments to set their 5-year implementation plans for the 5th Generation IDP 2022 – 2027.
March 2022 – April 2022	 The Process Plan for 2022 – 2027 to guide the planning, drafting, adoption and review of the 5th Generation IDP 2022 – 2027 was approved by the Council on 30 March 2022, for public comment for 21 days. A second revision of the SDF / IDP / Budget Time Schedule for 2022/23 was submitted to the Council on 30 March 2022 for consideration and approval, which in effect moved the adoption of the Process Plan to May 2022. This was done to ensure compliance and alignment between the MSA Section 27 Framework of the CWDM and the Process Plan for 2022 – 2027 of the Stellenbosch Municipality. The draft 5th Generation IDP 2022 – 2027 and draft MTREF 2022/23 – 2024/25 for Stellenbosch Municipality was submitted to the Council on 30 March 2022 for consideration and approval to be released for public comments. The IDP and Budget public participation process within the Stellenbosch Municipal area commenced on 04 – 28 April 2022. Inputs and comments on the draft 5th Generation IDP 2022 – 2027 and draft MTREF 2022/23 – 2024/25 will be compiled and distributed to the directorates for consideration in finalising the IDP and Budget.
May – June 2022	 Adoption of the final IDP and Budget, Tariffs and Budget-related policies. Submit adopted IDP to Cape Winelands District Municipality, Provincial Government and National Treasury. Approval of SDBIP by the Executive Mayor within 28 days after adoption of the IDP and Budget.

1.13 Second-Year Process Followed

The table below reflects the preparation for the 1st Review of the 5th Generation Integrated Development Plan 2022 – 2027 for the 2023/24 financial year.



Table 5: Preparation for the second year for the 1st Review of the 5th Generation IDP 2022 – 2027

Date	Action(s)
July / August 2022	 Approval of the Spatial Development Framework (SDF) / Integrated Development Plan (IDP) / Budget Time Schedule / Process Plan for 2023/24
September 2022 – November 2022	 The IDP public participation period was open from 07 – 28 September 2022. The hybrid public participation meetings were held from 19 – 22 September 2022. The online stakeholder engagement was held on 27 September 2022. An electronic written submission form was created on the municipal website for the community and stakeholders to provide input into the 1st Review of the 5th Generation IDP 2022 – 2027. This website link (URL) was shared via Facebook, Twitter, WhatsApp, and the Stellenbosch Citizen App. Hard copies of the "Have Your Say' submission form was also made available at all libraries and ward offices. An all-ward councillor session was held on 7 October 2022, for the reprioritisation of ward priorities for the 2023/24 financial year taking into account the community inputs as baseline information for the reprioritisation of ward priorities.
December 2022 - February 2023	 Departmental sessions were held to review the IDP deliverables and targets set for the period 2022 – 2027. An Indaba 2 Engagement was attended on 7 February 2023 to provide the opportunity to the municipality to engage Western Cape Government (WCG) departments on planning priorities, service delivery challenges and WCG-planned projects / programmes. Management strategic session on 15 and 16 February 2023 to consider the external and internal analysis and strategies around the 5-year development priorities and operational strategies (programmes / projects / activities and actions).
March-May 2023	 MayCo and Council considered the draft 1st Review of the 5th Generation IDP 2022 – 2027 to obtain public input and comments. The IDP and Budget public participation period has commenced on 03 April – 25 April 2023. A virtual Stakeholder Engagement was held on 20 April 2023 to provide feedback on major projects / programmes / initiatives. The closing date for the IDP and Budget submission was 25 April 2023. Consultation and refinement of SDF, IDP and Budget documents. Adoption of final IDP, Budget, Tariffs, and budget-related policies. Submission of the adopted IDP to the Provincial Government and other role-players.

1.14 First Amendment Process Followed

The table below stipulates the key activities in preparation for the 1^{st} Amendment of the 5^{th} Generation IDP 2022 – 2027:

Table 6: Preparation for the 1st Amendment of the 5th Generation IDP 2022 – 2027

Date	Action(s)
August 2023 - September 2023	 Submit the draft proposed amendments to the IDP to MayCo, taking into consideration the requirements of the Municipal Planning and Performance Management Regulations, to recommend to the Council. Submit the proposed draft IDP amendments, taking into consideration the requirements of the Municipal Planning and Performance Management Regulations, to the Council for approval for the purpose of obtaining public comment (21 days). The proposed draft IDP amendments were advertised for a period of 21 days to allow for public comment on the municipal website and local newspaper. The period for public comment on the proposed draft IDP amendments was 21 days. Submit the proposed draft IDP Amendments to the MEC, Provincial Treasury, National Treasury, and other affected organs of state within 10 working days after the Council approval. Submit the draft IDP Amendment to the District Municipality for input within 10 working days after the Council approval.
October 2023	 Submit the final amended IDP to the Council for adoption together with the memorandum in terms of Regulation 3. The adopted IDP Amendment was placed on the municipal website. An electronic and hard copy of the adopted IDP Amendment was submitted to the MEC for local government as well as Provincial Treasury, National Treasury, and District Municipality within 10 days of the adoption or amendment of the plan. A notice was published in the local newspaper to inform the public of the adoption of the amended IDP (within 14 days of the adoption of the plan) and to place hard copies in libraries and ward offices.



1.15 Third-Year Process Followed

The table below reflects the preparation for the review and proposed 2nd Amendment of the 5th Generation Integrated Development Plan 2022 – 2027 for the 2024/25 financial year.

Table 7: Preparation of the third year for the review and amendment of the 5th Generation IDP 2022 – 2027

Date	Action(s)
July / August 2023	Approval of the Spatial Development Framework (SDF) / Integrated Development Plan (IDP) / Budget Time Schedule / Process Plan for 2024/25
September 2023 – November 2023	 The IDP public participation period was open from 04 September to 04 October 2023. The area-based IDP public participation open days were held from 12 September – 02 October 2023. The IDP stakeholder engagement was held on 04 October 2023. An electronic submission form was created on the municipal website for the community and stakeholders to provide their community needs and inputs. This website link (URL) was shared via Facebook, Twitter, WhatsApp, and the Stellenbosch Citizen App. Hard copies of the "Have Your Say' submission form was also made available at all libraries and ward offices. All-ward councillor sessions were facilitated from 14 to 16 November 2023, for the reprioritisation of the 2022 – 2027 ward priorities, taking into account community inputs as baseline information for the reprioritisation of ward priorities.
December 2023 - February 2024	 Departmental sessions were held to review the IDP deliverables and targets for the 2nd Review of the 5th Generation IDP 2022 – 2027. MayCo and Management had a strategic session on 12 January 2024 to consider the external and internal analysis and strategies around the 5-year development priorities and operational strategies (programmes / projects / activities and actions).
March-May 2024	 MayCo and Council to consider the draft 2nd Review of the 5th Generation IDP 2022 – 2027 to obtain public input and comments. The IDP and Budget public participation period is scheduled to commence on 02 April – 23 April 2024. A Stakeholder Engagement will be held on 16 April 2024. Consultation and refinement of the IDP and Budget documents. Adoption of the final IDP, Budget, Tariffs, and budget-related policies in May 2024. Submission of the adopted IDP to the Provincial Government and other role-players.

1.16 Corporate Governance

Corporate governance is the set of processes, practices, policies, laws, and stakeholders affecting the way an institution is directed, administered, and controlled. Corporate governance also encompasses the relationships among the many stakeholders involved and the goals for which the institution is governed.

1.17 Risk Management

Section 62 of the MFMA, states that the Accounting Officer should take all reasonable steps to ensure that the municipality has and maintains effective, efficient and transparent systems of financial and risk management and internal control, as well as the effective, efficient and economical use of the resources of the municipality.

Certain risks have also been revised to ensure that the municipality can appropriately respond to the impact of these risks on municipal service delivery, taking into account changing external and internal factors. Provision was also made for ineffective service delivery due to geopolitical instability and the impact of Ukraine and the Russian war on global commodities, particularly fuel.



The top 5 strategic risks identified include:

- R 01 Availability and cost of electricity
- 02 Increased risk of land invasion
- S 03 Economic downturn due to civil unrest and crime
- K 04 Scarcity of landfill space
- Increase in community unrest since growth in demand for housing exceeds the resources available for development

The municipal risks have been aligned with the Integrated Development Plan (IDP) through linkages to the Strategic Focus Areas (SFAs). The following table depicts these linkages:

Table 8: Risk and IDP Alignment

	Strategic Risks					
Risk Item	Risk Description	Risk Background	Strategic Focus Areas	Impact Rating	Likelihood Ratings	Directorate
1	Availability and cost of electricity	Continuous and persistent load shedding; sustainability of the national power supplier	Green and Sustainable Valley Dignified Living	10	10	Directorate: Infrastructure Services
2	Increased risk of land invasion	Legal precedents are set under the disaster management declaration, limiting the municipal scope to evict. Illegal invasions and land grabs. Compromising housing development and housing opportunities	Dignified Living Safe Valley Good Governance and Compliance	9	10	All Directorates
3	Economic downturn due to civil unrest, crime, and continuous load-shedding	Increase in criminal activities, civil unrest, and reputational risk due to the perceived increase in the said activities. The impact of prolonged load shedding - not sufficient light at night as streetlights, CCTV cameras, and traffic lights are not functioning—can lead to more criminal activities.	Safe Valley Dignified Living	10	8	Directorate: Community and Protection Services
4	Scarcity of landfill space	Unavailability of suitable land; costs of SLAs and alternative waste disposal; legislative requirements, i.e., EIA applications and approvals, etc.	Green and Sustainable Valley	8	8	Directorate: Infrastructure Services
5	Increase in community unrest since the growth in demand for housing exceeds the resources available for development	Lack of bulk infrastructure; lack of identified and suitable land, unrealistic eviction judgements, housing backlogs, migration.	Dignified Living Safe Valley	8	8	Directorate: Community and Protection Services



		Strategic F	lisks			
Risk Item	Risk Description	Risk Background	Strategic Focus Areas	Impact Rating	Likelihood Ratings	Directorate
		Operational	Risks			
1	Insufficient burial space in the greater Stellenbosch	Planning and funding; land availability. Insufficient funding.	Dignified Living	8	8	Directorate: Community and Protection Services
2	Timeous Capital Spending	A steady increase in budget allocation; growing population and demand for services; demand management.	Good Governance and Compliance	10	4	Directorate: Financial Services
3	COVID-19 Pandemic	Manage the COVID-19 pandemic within the context of the prescribed regulations, taking the possible 4th wave and intensity of new infections into account.	Safe Valley Dignified Living	8	4	All Directorates
4	Climate Change	Changing weather patterns, unpredictable rainfall, flash floods, drought natural disasters, fires (seasonal and other).	Green and Sustainable Valley Safe Valley	8	4	Office of the Municipal Manager
5	High Vacancy Rate	A skilled and capable workforce is necessary to support growth objectives, and quality and timeous service delivery need to be provided by all departments.	Good Governance and Compliance	8	4	Directorate: Corporate Services

1.18 Anti-Corruption and Anti-Fraud

SECTION 83(C) OF THE MSA

Refers to the implementation of effective bidding structures to minimise the possibility of fraud and corruption.

SECTION 115(1) OF THE MFMA

States that the accounting officer must take reasonable steps to ensure that mechanisms and separation of duties in a supply chain management system are in place to minimise the likelihood of corruption and fraud.

SECTION 62(1) OF THE MFMA

States the following "the accounting officer of a municipality is responsible for managing the financial administration of the municipality, and must for this purpose take all reasonable steps to ensure: –

- (a) That the resources of the municipality are used affectively, efficiently and economically;
- (b) That the full and proper records of the financial affairs are kept in accordance with any prescribed norms and standards;
- (c) That the municipality has and maintains effective, efficient and transparent systems
 - (i) Of financial and risk management and internal control;
 - (ii) Of internal audit operating in accordance with any prescribed norms and standards;
- (d) That unauthorised, irregular of fruitless and wasteful expenditure and other losses are prevented; and
- (e) That disciplinary or, when appropriate, criminal proceedings are instituted against any official of the municipality who has allegedly committed an act of financial or an offence in terms of Chapter 15."



1.19 Audit and Performance Audit Committee (APAC)

The Municipal Audit and Performance Audit Committee (APAC) (refer to Table below for members of the Audit Committee), appointed in terms of Section 166 of the MFMA, has also been appointed as the Performance Audit Committee. Section 166(2) of the MFMA states that an audit committee is an independent advisory body that must:

- (a) advise the municipal council, the political office-bearers, the accounting officer and the management staff of the municipality, on matters relating to:
 - internal financial control and internal audit;
 - risk management;
 - accounting policies;
 - the adequacy, reliability, and accuracy of financial reporting information;
 - performance management;
 - effective governance;
 - compliance with this Act, the annual Division of Revenue Act, 2013 (Act No. 2 of 2013) and any other applicable legislation;
 - performance evaluation; and
 - any other issues referred to it by the municipality.

Table 9: Members of the Audit Committee

Name of representative	Capacity
LC Nene (Mr)	Chairperson
J Williams (Ms)	Member
V Botto (Mr)	Member
TW Lesihla (Mr)	Member

1.20 Ward Committees

Stellenbosch Municipality has a ward committee system in place, which plays a crucial role in achieving the aims of local governance and democracy, as mentioned in the Constitution of 1996. A ward committee is independent of the council and not politically aligned. The figure below depicts the main duties of the ward committees.

Figure 6: Main duties of the Ward Committee

Advisory Role	Representative	Communication	Participation
Advises council on matters affecting the ward	Represents the people in the ward and is elected by the community	Ensures good communication between council and community	Ensures better participation from the community to inform council decisions
Assists the councillor with consultation and report-back to the community	Community representatives in a local municipal ward / metro municipality	Is independent of the council and must be impartial	

1.21 Stakeholders

To ensure effective service delivery, high levels of cooperation must exist between all three spheres of government. Effective inter-governmental relations (IGR) structures are especially important to the developmental role of municipalities. This role can only be fulfilled through the active involvement of



all spheres of government in the setting of priorities, resource allocation, and development planning.

The demonstration of the importance of partnerships for the municipality is illustrated in the table below.

Table 10: Key Stakeholders

Name of Partner	Purpose of MOU / MOA	
@ Heart	The @heart partnership is a long-standing relationship built on experience with youth work and HCT testing from a municipal facility.	
City of Cape Town and Drakenstein Municipality	Partnership through the Greater Cape Metro Regional Spatial Implementation Framework has been initiated to improve coordination around the development of the Klapmuts area.	
Community structures (Forums, ECD centres, religious fraternities, etc.) CSIR (Council of Scientific and	Aim to promote and implement: † platforms to share knowledge; † disaster risk reduction initiatives; † community safety programmes; and † campaigns to promote safe resilient sustainable communities. A partnership aimed at multidisciplinary research and development by supporting	
Industrial Research)	innovation in Stellenbosch.	
Department of Education	Aims to promote a culture of prevention, preparedness, and resilience at all levels through knowledge, innovation and education.	
Department Social Development, DCAS, Cape Winelands District Municipality	Joint implementation of programmes focusing on common issues within WC024.	
Disaster Management Advisory Forum	An advisory forum on all safety issues as well as remedial measures implemented to address and alleviate and / or minimise risks.	
Executive Mayor and Rector Forum	A partnership with the University of Stellenbosch to ensure aligned development planning and that the municipality draws from the University's expertise and resources.	
Memorandum of Cooperation between the Stellenbosch Municipality and Stellenbosch University (SU)	Cooperation in terms of closed-circuit television in the interest of the security of the town and the campus with a view to a crime-free university town.	
Genius of Space	This initiative developed from and forms part of the Western Cape 110% Green Initiative. The Biomimicry Genius of Space project is a registered flagship project of 110% Green. This initiative combines two priorities of the Western Cape Government – the Berg River and the Green Economy – to find an innovative solution to water pollution in the Berg River.	
Green Cape	The Green Cape partnership represents cooperation with the Province's 110% green initiatives, focusing on alternative waste management initiatives and energy efficiency.	
HeartFlow	Helping people on the fringes of society. Provide paper coupons that can be exchanged for a stay at the night shelter, a blanket, or a meal. The programme was extended to include an electronic app through which said coupons can be bought to benefit people who are homeless.	
ICLEI (International Council for Local Environmental Initiatives)	A partnership between the City of Cape Town, ECLEI and Stellenbosch Municipality to discuss developments in Transport, Waste and Electricity Generation, towards ensuring sustainability.	
IMESA (Institute for Municipal Engineers South Africa)	A partnership with IMESA aimed at strengthening knowledge and capacity related to municipal infrastructure and service delivery.	
Infrastructure Innovation Committee (IIC)	A partnership with the Stellenbosch University and other stakeholders aimed at exploring sustainable and innovative infrastructure provisions to meet the needs of the municipality and achieve future sustainability.	
Integrated Development Committee (IDC)	A partnership with the Stellenbosch University and other stakeholders aimed at exploring spatial and urban planning possibilities for Stellenbosch to meet the needs of the municipality and University.	
IPC (Integrated Planning Committee)	The Integrated Planning Committee is a working group between the City of Cape Town, Stellenbosch, Saldanha Bay, Overstrand, Theewaterskloof, and Drakenstein Municipality that discusses all transport-related matters to effectively promote regional planning.	
Landfill Monitoring Committee	A partnership with the Devon Valley residents, whereby residents monitor the	



Name of Partner	Purpose of MOU / MOA
LTAB (Land Transport Advisory Board)	A partnership was formed between political leaders to discuss Land Transport related matters that affect transport in the area.
NMT (Non-motorised Transport) Working Group	A working group that discusses all Non-Motorised Transport matters in the Stellenbosch area. The group consists of NMT users, officials, representatives from the University and the disabled fraternity.
Provincial Disaster Management Centre, Cape Winelands District Municipal Disaster Management Centre	Aims to promote the development, implementation, and maintenance of effective services within its area of jurisdiction.
Provincial Waste Management Officer's Forum	Quarterly Meetings (All designated Waste Management Officers of Western Cape engage with the Provincial Government's Waste Management Department (DEA&DP on issues relating to policy, best practice, etc.).
Ranyaka	Sustainable and integrated solutions to the challenges facing towns, neighbourhoods, and communities.
Roads Safety Management	Assisting with schools and education, special projects, e.g. Learners' license classes.
Safety Forum	An advisory forum to the Executive Mayor on all safety issues as well as remedial measures implemented to address and alleviate threats.
SALGA Municipal Benchmarking Committee	A partnership aimed at improving efficiency and effectiveness through comparative process benchmarking, peer-to-peer operational knowledge sharing, and interactive performance improvements.
SCORE	Youth Sports Development at the Indoor Sports Centre, Franschhoek.
Stellenbosch Alternate Energy Research	A joint working relationship is being launched among the University of Stellenbosch, the Council for Scientific and Industrial Research, the Western Cape Government, and the municipality to investigate the generation of alternate electricity to combat load shedding from Eskom.
Visit Stellenbosch	A partnership with the umbrella tourism body for the Greater Stellenbosch area aimed at growing and sustaining the municipality's tourism industry and broadening tourism-related benefits.
Social Housing Regulatory Authority (SHRA)	An informal working partnership on promoting and implementing Social Housing within the Stellenbosch Municipal area.
Stellenbosch and Gotland Municipality Partnership	A partnership with Gotland municipality focusing on programmes in local economic development.
Stellenbosch Heritage Foundation	The initiative is aimed at providing support to the municipality on the interactive website of the Heritage Foundation and assisting with the compilation of the heritage inventory.
Stellenbosch Infrastructure Task Team (SITT)	A partnership with the University of Stellenbosch and other stakeholders aimed at exploring sustainable infrastructure provision to meet the needs of the municipality.
Stellenbosch Night Shelter	A partnership to enable appropriate management of the municipal night shelter.
Stellenbosch River Collaborative Steering Committee	A partnership was formed between various role-players to improve the water quality in the Eerste River catchment, with the focus being on the Plankenbrug River.
Mobility Forum and NMT Working Group	A Mobility Forum and NMT Working Group were established to discuss transport-related matters that affect Stellenbosch, including all relevant governmental institutions and other role-players.
University of Stellenbosch – Student Representative Council	A partnership with the University, whereby students provide: † relief aid (clothing, food); † placement of students to assist during incidents/disasters; and
	awareness programmes.
University of Stellenbosch – Department of Geography and Environmental Studies	A partnership with the University and other stakeholders focusing on strengthening community-based risk assessment capabilities in disaster-prone areas.
University of Stellenbosch – Maties Sport: Community Interaction	A partnership striving for excellence in meeting the needs of the youth through innovative and sustainable programmes to disseminate information on risk avoidance, hazards and their effects, and preventative activities.
Western Cape Planning Heads Forum	A partnership with all local municipalities within the Western Cape and the Western Cape Government Department of Environmental Affairs and Development Planning is aimed at the sharing of best practices and improving coordination on matters related to the Spatial Planning and Land Use Management sector.
Western Cape Government Department of Environmental Affairs and Development Planning.	A partnership around the implementation of the Adam Tas Corridor Catalytic initiative.



Name of Partner	Purpose of MOU / MOA
Western Cape Government Department of Environmental Affairs and Development Planning.	A Partnership around the development of an Inclusionary Housing Policy Framework for Stellenbosch Municipality.
Western Cape Government Department of Environmental Affairs and Development Planning.	A partnership through the Greater Cape Metro Regional Spatial Implementation Framework has been initiated to improve coordination around the development of the Klapmuts area.
Western Cape Department of Public Works, Roads and Transport	As part of the Provincial Sustainable Transport Programme (PSTP), the Western Cape Department of Public Works, Roads, and Transport identified Stellenbosch as a priority municipality for the development of a sustainable transport system. The emphasis will be on the development of a public transport system and the development of infrastructure to improve non-motorised transport.
Western Cape Recycling Action Group Forum	Quarterly meetings (meetings involving the private sector, industries, and government in terms of waste minimisation initiatives).
WOF (Working on Fire)	A partnership aimed at promoting capacity building through various programmes helps to develop social cohesion.



CHAPTER 2: State of the Greater Stellenbosch Area

2.1 Introduction

Stellenbosch Municipality is located at the edge of the City of Cape Town but still manages to retain its distinct small-town character. This undoubtedly gives Stellenbosch a strong competitive advantage – sharply contrasting with similarly sized towns located 400 km or more from the nearest metropolis. Aside from being a mere 50 km from Cape Town's central business district (CBD) and being flanked by the N1 and N2 main routes, Stellenbosch is also just 30 km away from the sea (at Somerset West/Strand) and only a few kilometres away from one of the most attractive mountain ranges of the Boland. In addition, Stellenbosch is a mere 28 km from Cape Town International Airport, one of South Africa's top (air) links to the global economy, and not much further away from Cape Town Harbour, the shipping portal to both the Atlantic and Indian Oceans.

This convergence of environmental resources, scenic quality and business opportunities has two other mutually reinforcing spin-offs: The largest number of JSE-listed companies based in any small South African town have their headquarters in Stellenbosch and the town is home to a disproportionately high number of corporate CEOs and executives, which in turn means that it can sustain a comparatively high level of economic activity and consumer services for a town of its size. This results in other benefits throughout the value-add chain and for employment. The municipal area covers approximately 900 km². The municipality's area of jurisdiction includes the towns of Stellenbosch and Franschhoek, as well as several rural hamlets such as Wemmershoek, La Motte, De Novo, Kylemore, Pniël, Johannesdal, Lanquedoc, Groot Drakenstein, Muldersvlei, Klapmuts, Elsenburg, Raithby, Jamestown, Koelenhof and Vlottenburg (most with a population of less than 5 000). Apart from formal settlement areas, the municipal area also includes several informal settlements.

Stellenbosch town is the second oldest town in South Africa, dating back to 1679 when an island in the Eerste River was named Stellenbosch by the then Governor of the Cape, Simon van der Stel. The first farming activities in the area were started in 1679. Today, the area has become primarily known for its extraordinary wines and fruits. The towns of Stellenbosch and Franschhoek are renowned for various architectural styles such as Dutch, Georgian and Victorian, which reflect their heritage and traditions, but also divisions of the past.

The area houses excellent educational institutions, including the University of Stellenbosch and several prestigious schools. It has a strong business sector, ranging from major South African businesses and corporations to smaller enterprises and home industries. The tourism industry alone is responsible for the creation of about 18 000 jobs in the area. Wine farms and cellars abound, and the area is the home of the very first wine route in South Africa. A variety of sports facilities are available. Coetzenburg, with its athletics and rugby stadiums, has delivered star performances over many generations. The municipal area has a variety of theatres, which include Stellenbosch University's HB Thom Theatre, Oude Libertas Amphitheatre (renowned for its summer season of music, theatre, and dance), Spier Amphitheatre, as well as Klein Libertas Theatre, Dorp Street Theatre, and Aan de Braak Theatre.



2.2 Ward Demarcation

The Stellenbosch Municipality is currently structured into the following 23 wards:

Table 11: Municipal ward demarcation

 Martin J Lindlev) The Hydro, Rustenberg and Surrounding Farms Mostertscifft, Kraindol, Rozendal, Uniopark, Simonswyk and Universiteisoord Stellenbosch University campus and university residence area; Coetzenburg, [partially.] Koloniesland Stellenbosch CBD, Part of the US campus (residential areas within both these areas), the Southern border is Ensterker. The Northern border is Mertiman Street, the Eastern border is but Lact an and the Western border is Street Forste River, the Northern border is Mertiman Street, the Castern border is Street Fornand-Wille, Lakay Street, Itius Street, Langsuid Street up to Lakay Street, Tennant Street, Lapan Street, Bell Street Bird Street, La Colline (Dr Motan Street), Dan Plenacr Street, Poul Roos Street, Johnuk Park, Irene Park, La Colline Residence, Street, Vangsuid Street, Bell Street, Langsenboven Street, Du Tail Station, Ryneveld Street, Karee Street, Joliani Street, Banghack Road, Academing, Sasman Street, Strubt Road, Jou Cellies Street, Hongrich Street, Langsenboven Street, Strubt Road, Journal Street, Banghack Road, Academing, Sasman Street, Strubt Road, Journal Street, Dear Street, Mark Street, Distillery Rc Santhagen Road, Swawel Avenue, Kanarie Road, Ereitand Street, School Crescent, Snake Valley, Enkanini, Waterga Watergang Road, Swawel Avenue, Kanarie Road, Insertinal Road, Hammerkap Road, Leerie Road, Mulder Landgoed, and all areas in Onder Papegaalberg and businesses Kayamandi Zone A, Chris Hann Jürke, JOhne, JOhn and 13th Street, School Crescent, Snake Valley, Enkanini, Waterga Watergang T&A 2 and Watergang Informal Settlements Kayamandi Zone J, Red Bricks, Zone K and L, Hostiels, Dairy and University Hostels, Old Bricks House Read Road, Sur	Table 11:	Municipal ward demarcation
2 Langrug, La Matte, Dennegeur, Groendal 3 Lanquedoc, Wemmershoek to La Matte Wine Farm and Leopards Leap Wine Farm 4 Kylemore, Johannesdell, mièll and Surounding Farms 5 Ida's Valley (Hillside Village, La Caralitude Park (Kreefgat), The Ridge, La Roche, Lindida, Bloekomlaan(Mos Martin) Lindley) 6 The Hydro, Rustlenberg and Surrounding Farms 7 Mostertsdrift, Karindal, Rozendal, Unieparis, Simonswyk and Universiteitsoord 8 Stellenbosch University campus and university residence area; Coetzenburg, (partially.) Koloniesland 5 Stellenbosch CBB, Part of the US campus (residenfial areas within both these areas), the Southern border is 6 Eerste River, the Northern border is Meriman Street, the Eastern border is Die Laan and the Western border is 7 Street 7 Tennantville, Lakay Street, Titus Street, Langsuid Street up to Lakay Street, Tennant Street, Lappa Street, Bird Street 8 Tennantville, Lakay Street, Titus Street, Langsuid Street up to Lakay Street, Tennant Street, Lappa Street, Bird Street, Lacopies (Pr. Malan Street), Dan Pienaar Street, Paul Roos Street, Tohurk Park, Irena Park, La Colline Ro Conde Streat, Taylor Street, Mount Albert Street), Front Street, Dan Pienaar Street, Paul Roos Street, Tohurk Park, Irena Park, La Colline Ro Conde Streat, Taylor Street, Mount Albert Street), Kromstvier Road, Jan Collines Street, Harmmanshand, Dis Ba Street, Voorplein Street, Bird Street, Langenhoven Street, Dan Street, Dan Beer Road, De Villiers Road in Street, Kromstvier Road, Jan Collines Street, Harmmanshand, Dis Ba Boundaries of the ward are: Kidage Road, Harte Street, Skane Ulsig Road onto Alexander Street onto Du Toil Street, Roady Road, Asaders Adam Las Road onto George Blake Street, Mark Street, Disliens Road November Street on Colline Road, Depter Road, Colline Road, Street Stree	Ward	Areas
 Lanquedoc, Wernmershoek to La Matte Wine Farm and Leopards Leap Wine Farm Kylemore, Johannesdal, Philis and Surrounding Farms Ida's Valley (Hillisted) Vallage, La Grafithude Park (Kreefgat), The Ridge, La Roche, Lindida, Bloekomlaan(Mos Martin) Lindley) The Hydro, Rustenberg and Surrounding Farms Mostertsdrift, Karindal, Rozendal, Uniepark, Simonsyk and Universiteitsoord Stellenbosch University campus and university residence area; Coetzenburg, (partially:) Koloniesland Stellenbosch CBD, Part of the US campus (residential areas within both these areas), the Southern border is Ensk River, the Northern border is Merriman Street, the Easten border is Die Ladon and the Western border is Street Eerste River, the Northern border is Merriman Street, the Easten border is Die Ladon and the Western border is Street Ennannt-Nile, Lakay Street, Illus Street, Langsuid Street up to Lakay Street, Tennant Street, Lapan Street, Bell Str. Bird Street, La Colline (Dr. Malan Street, Dan Pienaar Street, Paul Roos Street, Tohorik Park, Irane Park, La Colline River, Lapan Street, Bell Str. Street, Street, Street, Street, Street, Street, Street, Street, Mark Street, Dun Pienaar Street, Dia Die Street, Lapan Street, Bell Street, Langenboven Street, Dun Die Street, De Beer Road, De Villiers Rood in Riversel Street, Street, Dia Die Street, Street to Cluver Road on the left-hand side Boundaries of the ward are: Kridge Road, Harle Street, Skane Ultisig Road onto Alexander Street and Du Joil St Loward Merriman Avenue Lowards Adam Tas Road onto George Bicke Street, Mark Street, Distillion; Kr. Santhogen Road, Swawell Avenue, Road, Pelikaan Street, Pathys Road, Harmmerkop Road, Leefie Road, Mulder Londgoed, and all areas in Order Papagaalega and Durinesses Koyamandi; Zone A, Chris Hani Dirive, 10th and 13th Street, School Crescent, Snake Valley, Enkanini, Waterga Waltergang IRA 2 and Walte	1	Mooiwater, Franschhoek Town and Surrounding Farms
 Kylemore, Johannesdal, Pniël and Surrounding Farms Ida's Valley Filliside Village, La Grafitude Park (Kreefgal), The Ridge, La Roche, Lindida, Bloekomlaan(Mos Marin) Ilundiov) The Hydro, Rustenberg and Surrounding Farms Mostertschiff, Karindal, Rozendal, Uniepark, Simonswyk and Universitreistoord Stellenbosch University campus and university residence area; Coetzenburg, (partially) Koloniesland Stellenbosch Der John Steret, Brand Steret, Langsuid Street up to Lakay Street, Jensel, Southern border is Earste River, the Northern border is Merriman Street, the Eastern border is Die Laan and the Western border is Street Tennantiville, Lakay Street, Illius Street, Langsuid Street up to Lakay Street, Tennant Street, Langsuid Street up to Lakay Street, Tennant Street, Langsuid Street up to Lakay Street, Tennant Street, Langsuid Street up to Lakay Street, Torburk Park, Irene Park, Lac Colline Ro Conde Street, Voorpleis Tisteet, Bird Street, Langsahovan Street, Paul Roos Street, Torburk Park, Irene Park, Lac Colline Ro Conde Street, Voorpleis Tisteet, Bird Street, Langsahovan Street, Paul Roos Street, Torburk Park, Irene Park, Lac Colline Ro Street, Voorpleis Tisteet, Bird Street, Langsahovan Street, Paul Roos Street, De Beer Road, De Villiers Road in Street, Kong Langsahovan Street, Street Park, Street De Langsahovan Street, De Beer Road, De Villiers Road in Street, Street Street, De Langsahovan Street, De Beer Road, De Villiers Road in Novard Memiran Avenue Jowards Adam Tos Road onto George Black Street, Law Road, De Villiers Road in Landsay Street, Street Street, Street Street, De Road, Laerie And Street, Stilliers Road Street, Road, Laerie Road, Street, Carbon Road, Park Park, Park, Road, Hammerkop Road, Laerie Road, Street, Street, Park, Road, Hammerkop Road, Laerie Road, Street, Park, Road, Street, Langstreet, Park, Park, Park,	2	Langrug, La Motte, Dennegeur, Groendal
da's Valley (Hillside Village, La Gratitude Park (Kreefgat), The Ridge, La Roche, Lindida, Blaekomlaan(Mos Martin) Lindiey) The Hydro, Rustenberg and Surrounding Farms Mostertsdriff, Karindal, Rozendal, Uniepark, Simonswyk and Universiteitsoord Stellenbosch Driversity campus and university residence area; Coetzenburg, (partially:) Koloniesland Stellenbosch CBD, Part of the US campus (residence area; Coetzenburg, (partially:) Koloniesland Stellenbosch CBD, Part of the US campus (residence area; Coetzenburg, (partially:) Koloniesland Stellenbosch CBD, Part of the US campus (residence area; Coetzenburg, (partially:) Koloniesland Stellenbosch CBD, Part of the US campus (residence area; Coetzenburg, (partially:) Koloniesland Stellenbosch CBD, Part of the US campus (residence area; Coetzenburg, (partially:) Koloniesland Stellenbosch CBD, Part of the US campus (residence area; Coetzenburg, (partially:) Koloniesland Bird Street, Lac Colline (Dr. Mallar Steet), Allar Campus (partially:) Koloniesland, Jan Celliers Street, Lapan, Street, Ball Street, Cores Steet, Colline (partially:) Koloniesland, Jan Celliers Street, Kampus Kampus (partially:) Koloniesland, Jan Celliers Street, Lapan, Street, Ball Street, Marka (partially:) Koloniesland, Jan Celliers Street, Kampus Street, Street, Mallar Street, Vacopiela Street, Kampus Street, Street, Ball Street, Langus (partially:) Koloniesland, Street, Ball Street, Street, Ball Street, Ballar Street, Campus Street, Ballar Street,	3	Lanquedoc, Wemmershoek to La Motte Wine Farm and Leopards Leap Wine Farm
 Martinj Lindley) The Hydro, Rustenberg and Surrounding Farms Mostentsdriff, Karindal, Rozendal, Uniepark, Simonswyk and Universiteisoard Stellenbosch University campus and university residence area; Coetzenburg, (partially;) Koloniesland Stellenbosch CBD, Part of the US campus (residential areas within both these areas), the Southern border is Perste River, the Nothern border is Mertiman Street, the Eastern border is Die Loan and the Western border is Street Ferste River, the Nothern border is Mertiman Street, the Eastern border is Die Loan and the Western border is Street Ferste River, the Nothern border is Mertiman Street, Loan Branch Branch Rote, Irangan Street, Branch Rote, Irangan Street, Dan Brenca Street, Poul Ros Street, Tohnuk Park, Irange Park, La Colline Re Conde Street, Taylor Street, Mount Albert Street, Kromriver Road, Jan Celliers Street, Hannando, Ds & Street, Voorplein Street, Bird Street, Langenhoven Street, Bou Toil Station, Ryneveld Street, Karee Street, Olienh Street, Banghoek Rood, Academica Bosman Street, Smuts Road, Jan Celliers Street, Karee Street, Olienh Street, Banghoek Rood, Academica Bosman Street, Smuts Road, Jan Celliers Road, De Villiers Road Ryneveld Street to Cluver Road on the left-hand side Boundaries of the ward are: Kiráge Road, Herte Street, Skone Uitsig Road onto Alexander Street onto Du Toil St toward Mertiman Avenue towards Adam Tas Road onto George Blake Street, Mark Street, Distillery Road, Road, Relikan Street, Branch Road, Hammerkop Road, Leefe Road, Mulder Candgoed, and all areas in Onder Papegaalberg and businesses Kayamandiz Road, Aprile Libra, University Alexander Street, School Crescent, Snake Valley, Enkanini, Waterga Watergang TRA 2 and Watergang Informal Settlements Koyamandiz Zone A, Chris Hara Divise, 10th 19th 19th 19th 19th 19th 19th 19th 19	4	Kylemore, Johannesdal, Pniël and Surrounding Farms
 Mostertsdriff, Karindal, Rozendal, Uniepark, Simonswyk and Universiteitsoord Stellenbosch Driversity campus and university residence area: Coetzenburg, (partially:) Koloniesland Stelenbosch CBD, Part of the US campus (residential areas within both these areas), the Southern border is Berste River, the Northern border is Meriman Street, the Eastern border is Die Laan and the Western border is Street Tennantville, Lakay Street, Titus Street, Langsuid Street up to Lakay Street, Tennant Street, Lapan Street, Bell Str. Bird Street, La Colline (Dr Malan Street, Dan Pienaar Street, Paul Roos Street, Tobruk Park, Irene Park, La Colline Rod Street, Voorpiein Street, Bird Street, Langenhoven Street, Du Toit Station, Ryneveld Street, Karee Street, Gleinh Street, Banghoek Road, Academia, Bosman Street, Marte Road, Joubert Street, De Beer Road, De Villiers Road Ryneveld Street to Cluver Road on the left-hand side Boundaries of the ward are: Ktalage Road, Herte Street, Street Buston, Joubert Street, De Beer Road, De Villiers Road Ryneveld Street to Cluver Road on the left-hand side Boundaries of the ward are: Ktalage Road, Herte Street, Street Buston, Joubert Street, Mark Street, Distilliery Road, Riewire Road, Degbreek Road, Pelikanan Street, Pathys Road, Hammerkop Road, Locete Road, Mulder Landgoed, and all areas in Onder Papegaalberg and businesses Kayamandiz Zone A, Chris Hand Triver, 10th and 13th Street, School Crescent, Snake Valley, Enkanini, Waterga Watergang TRA 2 and Watergang Informal Settlements Kayamandiz Zone J, Red Bricks, Zone K and L, Hostels, Dairy and Linversity Hostels, Old Bricks Houses Red Roz Zweilsha, Costaland Kayamandiz Zone D, J, Fol and O, Costaland, Marikana, Watergang, Smartles (Magabadell Street), Monde Cresc Watergang Tea. P. J. F. D and O, Costaland, Marikana, Watergang, Smartles (Magabadell Street), Monde Cresc Road, Bricks Long Street, Crombi Road to the end of Gabries Road,	5	Ida's Valley (Hillside Village, La Gratitude Park (Kreefgat), The Ridge, La Roche, Lindida, Bloekomlaan(Moses / Martin) Lindley)
Stellenbosch University campus and university residence area; Coetzenburg, (partially;) Koloniesland Stellenbosch CBD, Part of the US campus (residential areas within both these areas), the Southem border is Street Tennantville, Lakay Street, Titus Street, Langsuid Street up to Lokay Street, Tennant Street, Lapan Street, Bell Street Tennantville, Lakay Street, Titus Street, Langsuid Street up to Lokay Street, Tennant Street, Lapan Street, Bell Street in Conde Street, Lacouline (Dr Malan Street, Dan Pienaar Street, Paul Roos Street, Tohnuk Park, Irene Park, La Colline Roc Conde Street, Taylor Street, Mount Albert Street), Kromrivier Road, Jon Celliers Street, Hammanshand, Ds Bo Street, Voorplein Street, Bunghnoven Street, Du Toil Statian, Ryneveld Street to Cluver Road on the left-hand side Boundaries of the ward are: Kidge Road, Herte Street, Skone Ultisig Road anto Alexander Street and Du Toil St toward Merriman Avenue towards Adam Tos Road and George Bloke Street, Mark Street, Distillery Road, Road, Riewier Road, Swawel Avenue, Kanarie Road, Tarentaal Road, Bokmakierie Road, Fisant Road, Devon Vc Road, Riewier Road, Deptreek Road, Pellakon Street, Pathys Road, Hammerkop Road, Lendegoed, and all areas in Onder Papegaalberg and businesses 12 Kayamandi: Zone A, Christ Hani Drive, 10th and 13th Street, School Crescent, Snake Valley, Enkanini, Waterga Watergang TRA 2 and Watergang IRRA 2 and Watergang IRRA 2 and Watergang IRRA 2 and Watergang Irka 2 and Watergang Irka Road, Islammer Street, Forest Drive The borders are Tennat Road, Long Street, Crombi Road to the end of Gobriels Road, Asolea Road, 2º Road, Na Road, Bailey Road, Airchilles Road, Boliey Road, Airchilles Road, Breys Road, Breys Road, Breys Road, Breys Road, Breys Road, Breet, Lender Road, Conza Road, Breet, Lender Road, Breet, Lender Road, Conza Road, Breet, Breet Road, Breet, Lender Road, Poor Road, Breet, Lender Road,	6	The Hydro, Rustenberg and Surrounding Farms
Stellenbosch CBD. Part of the US campus (residential areas within both these areas), the Southern border is Serste River, the Northern border is Merriman Street, the Eastern border is Die Laan and the Western border is Street Tennantville, Lakay Street, Titus Street, Langsuid Street up to Lakay Street, Tennant Street, Lapan Street, Bell Str. Bird Street, La Colline (Dr Malan Street), Dan Pienaar Street, Paul Roos Street, Tonky Park, Irane Park, La Colline Rood, Conde Street, Toylor Street, Mount Albert Street), Kromfvier Road, Jan Celliers Street, Hammanshand, Ds Sc. Street, Voorpiein Street, Bird Street, Langenhoven Street, Draid Stration, Ryneveld Street, Karee Street, Olienth Street, Banghoek Road, Academia, Bosman Street, Smuls Road, Joubert Street, De Beer Road, De Villiers Road in Ryneveld Street to Cluver Road on the left-hand side Boundaries of the ward are: Kidge Road, Herlet Street, Skone Uitsig Road onto Alexander Street onto Du Toit Str. toward Merriman Avenue towards Adam Tas Road onto George Blake Street, Mark Street, Disillery Road, Road, Klewiel Road, Dagbreek Road, Pelikaan Street, Patrys Road, Hammerkop Road, Loerie Road, Mulders Landgoed, and all area in Onder Papeagoaiberg and businesses 12 Kayamandi: Zone A, Chris Hani Drive, 10th and 13th Street, School Crescent, Snake Valley, Enkanini, Waterga Watergang TRA 2 and Watergang Informal Settlements 13 Kayamandi: Zone A, Red Bricks, Zone K and L, Hostels, Dairy and University Hostels, Old Bricks Houses Red Ro Zwellsha. Costaland 14 Kayamandi: Zone P, I, F, D and O, Costaland, Marikana, Watergang, Smarties (Mgabadell Street), Monde Cresc Kayamandi: Zone M, N. O, 4th and 5th Avenue, 10th, 12th and 14th Street, Long Street, Retreat Street, Forest Drive The borders are tenant Road, Long Street, Crombi Road to the end of Gabriek Road, Alade Road, Park Road, Boiley Road, Beige Road, Alade Road, Park Road, Capida Road, Road, Beige Road, Alade Road, Park Road, Brickel, Long Street, Long Street, Honge, Road, Gonder, North End, Vredelust, Gensbock,	7	Mostertsdrift, Karindal, Rozendal, Uniepark, Simonswyk and Universiteitsoord
9 Eerste River, the Northern border is Merriman Street, the Eastern border is Dile Laan and the Western border is Street Tennantville, Lakay Street, Titus Street, Langsuid Street up to Lakay Street, Tennant Street, Lapan Street, Bell Str. Bird Street, La Colline (Dr. Malan Street, Langsuid Street) per Lakay Street, Laboun Street, Bell Str. Bird Street, La Colline (Dr. Malan Street), Earn Street, Kornnivier Road, Jan Celliers Street, Hammanshand, Ds Bo Street, Voorplein Street, Bird Street, Langenhoven Street, Du Toil Station, Ryneveld Street, Karee Street, Ollen's Street, Banghoek Road, Academia, Bosman Street, Du Toil Station, Ryneveld Street, Karee Street, Ollen's Ryneveld Street for Cluver Road on the left-hand side Boundaries of the ward are: Kridge Road, Herte Street, Skone Ultsig Road onto Alexander Street onto Du Toil'St toward Merriman Avenue towards Adam Tas Road onto George Blake Street, Mark Street, Distillery Road Street, Card, Steward Nack, Street, Distillery Road, Glewier Road, Degbreek Road, Pelikanos Street, Pathys Road, Hammerkop Road, Ledele Road, Mulder Landgoed, and all areas in Onder Papegaalberg and businesses 12 Kayamandi: Zone A., Christ Hant Drive, 10th and 13th Street, School Crescent, Snake Valley, Enkanini, Watergor Watergang TRA 2 and Watergang Informal Settlements 13 Zwellisha, Costaland 14 Kayamandi: Zone P. J. F. D and O, Costaland, Marikana, Watergang, Smarties (Mgabadeli Street), Monde Cresc Kayamandi: Zone N. N. O., 4th and 5th Avenue, 10th, 12th and 14th Street, Long Street, Retireat Street, Foresto Drive The borders are Tenant Road, Long Street, Crombi Road to the end of Gabriels Road, Asalea Road, 2th Road, Road, Breet, Long Street, Crombi Road to the end of Gabriels Road, Asalea Road, 2th Road, Road, Breet, Long Street, Crombi Road, Olavides Road, George, Road, Robyr Road, Gonza Road, Mark Road, Archiller Road, Pinnrose Street, Fine (Road, Ondor), North End, Vredelust, Germsbok, Dalf Single, Steps, Syivid Street, Liand Street, Last Street, Foreter (White Chiy), Firikk	8	Stellenbosch University campus and university residence area; Coetzenburg, (partially:) Koloniesland
Bird Street, La Colline (Dr. Malan Street, Dan Pienaan Street, Paul Roas Street, Tobruk Park, Irene Park, La Colline Rod. Street, Voorplein Street, Bird Street, Langenhoven Street, Du Tolf Station, Ryneveld Street, Karee Street, Olienh Street, Banghoek Road, Academia, Bosman Street, Sunds Road, Joubert Street, De Beer Road, De Villiers Road of Ryneveld Street to Cluver Road on the left-hand side Boundaries of the ward are: Kridge Road, Herte Street, Skone Ultisg Road onto Alexander Street onto Du Toit St toward Merriman Avenue towards Adam Tas Road onto George Blake Street, Mark Street, Distillery Road, Santhagen Road, Swawel Avenue, Kanarie Road, Tarentaal Road, Bokmaklerie Road, Fisant Road, Devon Ve Road, Kiewiet Road, Degbreek Road, Pelkana Street, Pathry Road, Bakmaklerie Road, Fisant Road, Devon Ve Road, Kiewiet Road, Degbreek Road, Pelkana Street, Pathry Road, Hammerkop Road, Loerie Road, Mulders Landgoed, and all areas in Onder Papegaciberg and businesses 12 Kayamandi: Zone A., Chris Hani Drive, 10th and 13th Street, School Crescent, Snake Valley, Enkanini, Waterga Wardergang TRA 2 and Watergang Informal Settlements 13 Kayamandi: Zone J, Red Bricks, Zone K and L, Hosfels, Dairy and University Hosfels, Old Bricks Houses Red Ro Zweilisha, Costaland Kayamandi: Zone M, N, O, 4 th and 5 th Avenue, 10 th , 12 th and 14 th Street, Long Street, Retreat Street, Forest Drive The borders are Tenant Road, Long Street, Crombi Road to the end of Gabriels Road, Asalea Road, 2 th Road, North Road, Bergsted Road, Bergsted Road, Davidse Road, Cypids Road, Pearce Road, Robyn Road, Gonza Road, Hercules Road, Arithony Road, Broad, Markin Road, Almida Road, Moldel Road, Kloba Road, Gonza Road, Hercules Road, Olippendole Road, Alfika Road, Almida Road, September Road, Jokarandoliste, Gemsbok, Daff Single, Steps, Sylvia Street, Elland Str	9	Stellenbosch CBD, Part of the US campus (residential areas within both these areas), the Southern border is the Eerste River, the Northern border is Merriman Street, the Eastern border is Die Laan and the Western border is Bird Street
 toward Meriman Avenue towards Adam Tas Road onto George Blake Street, Mark Street, Distillery Rc Sonthagen Road, Swawel Avenue, Kanarie Road, Tarentoal Road, Bokmakierie Road, Fisant Road, Devon Ve Road, Kiewiet Road, Dagbreek Road, Pelikaan Street, Patrys Road, Harmerkop Road, Loerie Road, Mulders Landgoed, and all areas in Onder Papegaaiberg and businesses Kayamandi: Zone A, Christ Hani Drive, 10th and 13th Street, School Crescent, Snake Valley, Enkanini, Watergot Watergang TRA 2 and Watergang Informal Settlements Kayamandi: Zone J, Red Bricks, Zone K and L, Hostels, Dairy and University Hostels, Old Bricks Houses Red Ro Zweiitsha, Costaland Kayamandi: Zone J, Red Bricks, Zone K and L, Hostels, Dairy and University Hostels, Old Bricks Houses Red Ro Zweiitsha, Costaland Kayamandi: Zone P, I, F, D and O, Costaland, Marikana, Watergang, Smarties (Mgabadeli Street), Monde Cresc Kayamandi: Zone M, N, O, 4th and 5th Avenue, 10th, 12th and 14th Street, Long Street, Retreat Street, Forest Drive The borders are Tenant Road, Long Street, Crombi Road to the end of Gabriels Road, Asalea Road, 2nd Road, Balley Road, Elike Street, Curry Street, Hoop Road, Pansy Road, West Road, Loai Road, Anthony Ro Carriem Road, Archilles Road, Bergstedt Road, Davidse Road, Cypido Road, Pearce Road, Robyn Road, Gonza Road, Hercules Road, Chippendale Road, Afrika Road, Arnolds Road, September Road, Jakaranda Street, Street, Fore (Bo en Onder), North End, Vredelust, Gemsbok, Daff Single, Steps, Sylvia Street, Eliand Street, Last Street (White City), Frikkadel Dorp, September Street A part of Cloefesville (Lakay Road towards Langstradt – Suid Road, Klord Street, Firsteet, Fortein Road, Williams R towards Gabriels Road towards February Road, Valer Road, Pool Road, Razier Road, Ortell Road, Rhode Road, King Road, Hine Road, Hendrikse Road, Rhode Road, Well Road, Roa	10	Tennantville, Lakay Street, Titus Street, Langsuid Street up to Lakay Street, Tennant Street, Lapan Street, Bell Street, Bird Street, La Colline (Dr Malan Street, Dan Pienaar Street, Paul Roos Street, Tobruk Park, Irene Park, La Colline Road, Conde Street, Taylor Street, Mount Albert Street), Kromrivier Road, Jan Celliers Street, Hammanshand, Ds Botha Street, Voorplein Street, Bird Street, Langenhoven Street, Du Toit Station, Ryneveld Street, Karee Street, Olienhout Street, Banghoek Road, Academia, Bosman Street, Smuts Road, Joubert Street, De Beer Road, De Villiers Road from Ryneveld Street to Cluver Road on the left-hand side
 Watergang TRA 2 and Watergang Informal Settlements Kayamandi: Zone J, Red Bricks, Zone K and L, Hostels, Dairy and University Hostels, Old Bricks Houses Red Rc Zwelitsha, Costaland Kayamandi: Zone P, I, F, D and O, Costaland, Marikana, Watergang, Smarties (Mgabadeli Street), Monde Cresc Kayamandi: Zone M, N, O, 4th and 5th Avenue, 10th, 12th and 14th Street, Long Street, Retreat Street, Forest Drive The borders are Tenant Road, Long Street, Crombi Road to the end of Gabriels Road. Asalea Road, 2th Road, Na Road, Bailey Road, Elke Street, Curry Street, Hoop Road, Pensy Road, West Road, Loai Road, Anthony Rc Carriem Road, Archilles Road, Bergstedt Road, Davidse Road, Cupido Road, Pearce Road, Robyn Road, Gonza Road, Hercules Road, Chippendale Road, Afrika Road, Annolds Road, September Road, Jakaranda Street, Slad, Guarry Road, Middle Road, Primrose Street, Pine (Bo en Onder), North End, Vredelust, Gemsbok, Daff Single, Steps, Sylvia Street, Elland Street, Last Street (White City), Frikkadel Dorp, September Street A part of Cloetesville (Lakay Road towards Langstraat – Suid Road, Rood, Road, Road, Bertal Road, Ortell Road, Rhode Road, Well as Welgevonden, Green Oaks, Stellita Park, Weltevrede, Welgevonden Estate (Red Oak Road, Bladou Street, Wildeklawer Welgevonden Boulevard, Olive Road, Sonnedou Road, Mountain Silver Road, Silver Oak Ro Froetang Road, Katbos Road, Everlasting, Frynbos Street, Sourfig Street, Scarlet Cresent, Pin Oak Street, Evergre Autumn Close, Nenta, Chernywood, Candelabra, Froetang, Candelabra, Kouter, Protea Street, Minc Gooseberry, Honeybush), Klein Welgevonden Estate, 15 Weltevreden Estate, 17 The borders of the ward are the Klapmuts Road and Long Street. Klapmuts Road and Long Street. Long Streets, Bertha Wines and Weltevrede Park, Klapmuts New Houses, Mandela City and La Rochelle In	11	Boundaries of the ward are: Kridge Road, Herte Street, Skone Uitsig Road onto Alexander Street onto Du Toit Street toward Merriman Avenue towards Adam Tas Road onto George Blake Street, Mark Street, Distillery Road, Santhagen Road, Swawel Avenue, Kanarie Road, Tarentaal Road, Bokmakierie Road, Fisant Road, Devon Valley Road, Kiewiet Road, Dagbreek Road, Pelikaan Street, Patrys Road, Hammerkop Road, Loerie Road, Muldersvlei Landgoed, and all areas in Onder Papegaaiberg and businesses
 Zwelitsha, Costaland Kayamandi: Zone P, I, F, D and O, Costaland, Marikana, Watergang, Smarties (Mgabadeli Street), Monde Cresco Kayamandi: Zone M, N, O, 4th and 5th Avenue, 10th, 12th and 14th Street, Long Street, Retreat Street, Forest Drive The borders are Tenant Road, Long Street, Crombi Road to the end of Gabriels Road, Asalae Road, 2th Road, Road, Biles Street, Curry Street, Hoop Road, Pansy Road, West Road, Laai Road, Anthony Roc Carriem Road, Archilles Road, Bergstedt Road, Davidse Road, Cupido Road, Pearce Road, Robyn Road, Gonza Road, Hercules Road, Chippendale Road, Affika Road, Arnolds Road, Pearce Road, Robyn Road, Gonza Road, Hercules Road, Chippendale Road, Affika Road, Arnolds Road, September Road, Jakaranda Street, Single, Steps, Sylvia Street, Elland Street, Last Street (White City), Frikkadel Dorp, September Street A part of Cloetesville (Lakay Road towards Langstraat - Suid Road, Kloof Street, Fir Street, Fontein Road, Williams R towards Gabriels Road towards February Road, Valer Road, Pool Road, Raziet Road, Ortell Road, Rhode Road, King Road, Hine Road, Hendrikse Road, Silver Oak Road, Street, Wildeklawer Welgevonden Boulevard, Olive Road, Sonnedou Road, Mountain Silver Road, Silver Oak Roffredang Road, Katbos Road, Everlasting, Fynbos Street, Sourfig Street, Scaret Cresent, Pin Oak Street, Evergre Autumn Close, Nenta, Cherrywood, Candelabra, Froetang, Candelabra, Kouter, Profea Street, Minc Gosseberry, Honeybush), Klein Welgevonden (La Belle Vie, Chablis) and the Municipal Flats in Rhode, Kloof t Long Streets, Bertha Wines and Weltevreden Estate, 15 Weltevreden Estate,) The borders of the ward are the Klapmuts Town Centre, Bennitsville, Weltevrede Park, Klapmuts New Houses, Mandela City and La Rochelle Infor Settlement, Klapmuts Farms (The Purple Windmill, Arra Vineyards, Hidden Gerns Wines, Gravel Junction Wine of Settlement, Rogeny, Wine Estate Le Bonheur, Anna Vinyard, Dalewood Farms, Blueberry Bar, Klapmuts Transfer Stat Trophy SA, D	12	Kayamandi: Zone A, Chris Hani Drive, 10th and 13th Street, School Crescent, Snake Valley, Enkanini, Watergang, Watergang TRA 2 and Watergang Informal Settlements
 Kayamandi: Zone M. N., O., 4th and 5th Avenue, 10th, 12th and 14th Street, Long Street, Retreat Street, Forest Drive The borders are Tenant Road, Long Street, Crombi Road to the end of Gabriels Road. Asalea Road, 2nd Road, No. Road, Bailey Road, Elke Street, Curry Street, Hoop Road, Pansy Road, West Road, Laai Road, Anthony Road, Bailey Road, Bergistedt Road, Davidse Road, Cupido Road, Pearce Road, Robyn Road, Gonza Carriem Road, Archilles Road, Bergistedt Road, Davidse Road, Cupido Road, Pearce Road, Robyn Road, Gonza Road, Hercules Road, Chippendale Road, Afrika Road, Amolds Road, September Road, Jakaranda Street, Single, Steps, Sylvia Street, Elland Street, Pine (Bo en Onder), North End, Vredelust, Gemsbok, Daff Single, Steps, Sylvia Street, Eland Street (White City), Frikkadel Dorp, September Street A part of Cloetesville (Lakay Road towards Langstraat – Suid Road, Kloof Street, Fir Street, Fontein Road, Williams R towards Gabriels Road towards February Road, Valer Road, Pool Road, September Street, Wildeklawer Welgevonden Boulevard, Olive Road, Sonnedou Road, Mountain Silver Road, Silver Oak Ro Froetang Road, Kalbos Road, Everlasting, Fynbos Street, Sourfig Street, Scarlet Cresent, Pin Oak Street, Evergre Autumn Close, Nenta, Cherrywood, Candelabra, Froetang, Candelabra, Kouter, Protea Street, Minc Gooseberry, Honeybush), Klein Welgevonden (La Belle Vie, Chablis) and the Municipal Flats in Rhode, Kloof Long Streets, Bertha Wines and Weltevreden Estate, 15 Weltevreden Estate.) The borders of the ward are the Klapmuts Road and Long Street. Klapmuts Town Centre, Bennitsville, Weltevrede Park, Klapmuts New Houses, Mandela City and La Rochelle Infor Settlement, Klapmuts Farms (The Purple Windmill, Arra Vineyards, Hidden Gems Wines, Gravel Junction Wine & Spirits Company, Wine Estate Le Bonheur, Anura Vinyard, Dalewood Farms, Blueberry Bar, Klapmuts	13	Kayamandi: Zone J, Red Bricks, Zone K and L, Hostels, Dairy and University Hostels, Old Bricks Houses Red Roofs, Zwelitsha, Costaland
The borders are Tenant Road, Long Street, Crombi Road to the end of Gabriels Road. Asalea Road, 2nd Road, No. Road, Bailey Road, Eike Street, Curry Street, Hoop Road, Pansy Road, West Road, Laai Road, Anthony Road, Bailey Road, Eike Street, Curry Street, Hoop Road, Pansy Road, West Road, Laai Road, Anthony Road, Garriam Road, Archilles Road, Bergstedt Road, Davidse Road, Cupido Road, Pearce Road, Robyn Road, Gonza Road, Hercules Road, Chippendale Road, Afrika Road, Arnolds Road, September Road, Jakaranda Street, Stroad, Quarry Road, Middle Road, Primrose Street, Pine (Bo en Onder), North End, Vredelust, Gemsbok, Daff Single, Steps, Sylvia Street, Eiland Street, Last Street (White City), Frikkadel Dorp, September Street A part of Cloetesville (Lakay Road towards Langstraat – Suid Road, Kloof Street, Fir Street, Fontein Road, Williams R towards Gabriels Road towards February Road, Valer Road, Pool Road, Silver Oak Road, Street, Wildeklawer Welgevonden Boulevard, Olive Road, Sonnedou Road, Mountain Silver Road, Silver Oak Road, Street, Wildeklawer Welgevonden Boulevard, Olive Road, Sonnedou Road, Mountain Silver Road, Silver Oak Road, Routurm Close, Nenta, Cherrywood, Candelabra, Froetang, Candelabra, Kouter, Protea Street, Minc Gooseberry, Honeybush), Klein Welgevonden (La Belle Vie, Chablis) and the Municipal Flats in Rhode, Kloof of Long Streets, Bertha Wines and Weltevreden Estate, 15 Weltevreden Estate,) The borders of the ward are the Klapmuts Road and Long Street. Klapmuts Town Centre, Bennitsville, Weltevrede Park, Klapmuts New Houses, Mandela City and La Rochelle Infor Settlement, Klapmuts Farms (The Purple Windmill, Arra Vineyards, Hidden Gems Wines, Gravel Junction Wine of Settlement, Klapmuts Farms (The Purple Windmill, Arra Vineyards, Hidden Gems Wines, Gravel Junction Wine of Settlement	14	Kayamandi: Zone P, I, F, D and O, Costaland, Marikana, Watergang, Smarties (Mgabadeli Street), Monde Crescent
 Road, Bailey Road, Eike Street, Curry Street, Hoop Road, Pansy Road, West Road, Laai Road, Anthony Ro Carriem Road, Archilles Road, Bergstedt Road, Davidse Road, Cupido Road, Pearce Road, Robyn Road, Gonza Road, Hercules Road, Chippenalde Road, Afrika Road, Arnolds Road, September Road, Jakaranda Street, St. Road, Quarry Road, Middle Road, Primrose Street, Pine (Bo en Onder), North End, Vredelust, Gemsbok, Daff Single, Steps, Sylvia Street, Eiland Street, Last Street (White City), Frikkadel Dorp, September Street A part of Cloetesville (Lakay Road towards Langstraat – Suid Road, Kloof Street, Fir Street, Fontein Road, Williams R towards Gabriels Road towards February Road, Valer Road, Pool Road, Raziet Road, Ortell Road, Rhode Road, King Road, Hendrikse Road, Rhode Road, well as Welgevonden, Green Oaks, Stellita Park, Weltevrede, Welgevonden Estate (Red Oak Road, Belladowell as Welgevonden, Green Oaks, Stellita Park, Weltevrede, Welgevonden Estate (Red Oak Road, Billadowell as Welgevonden, Green Oaks, Stellita Park, Weltevrede, Welgevonden Estate (Red Oak Road, Billadowell as Welgevonden, Green Oaks, Stepten, Sourfig Street, Scarlet Cresent, Pin Oak Street, Evergree Auturn Close, Nenta, Cherrywood, Candelabra, Froetang, Candelabra, Kouter, Protea Street, Minc Gooseberry, Honeybush), Klein Welgevonden (La Belle Vie, Chablis) and the Municipal Flats in Rhode, Kloof of Long Streets, Bertha Wines and Weltevreden Estate, 15 Weltevreden Estate,) The borders of the ward are the Klapmuts Road and Long Street. Klapmuts Town Centre, Bennitsville, Weltevrede Park, Klapmuts New Houses, Mandela City and La Rochelle Infor Settlement, Klapmuts Farms (The Purple Windmill, Ara Vineyards, Hidden Gems Wines, Gravel Junction Wine of Spirits Company, Wine Estate Le Bonheur, Anura Vinyard, Dalewood Farms, Blueberry Bar, Klapmuts Transfer Stat Trophy SA, DKL Transport Pty, Welgelee Estate) De Novo, Kromme Rhee, Vaaldraai, Muldersvlei, Koelenhof and surrounding Farms, Koelenhof Stati	15	Kayamandi: Zone M, N, O, 4th and 5th Avenue, 10th, 12th and 14th Street, Long Street, Retreat Street, Forest Drive
Suid Road, Kloof Street, Fir Street, Fontein Road, Williams R towards Gabriels Road towards February Road, Valer Road, Pool Road, Raziet Road, Ortell Road, Rhode Road, King Road, Hine Road, Hendrikse Road, Rhode Road) well as Welgevonden, Green Oaks, Stellita Park, Weltevrede, Welgevonden Estate (Red Oak Road, Bellador Street, Wildeklawer Welgevonden Boulevard, Olive Road, Sonnedou Road, Mountain Silver Road, Silver Oak Ro Froetang Road, Katbos Road, Everlasting, Fynbos Street, Sourfig Street, Scarlet Cresent, Pin Oak Street, Evergree Autumn Close, Nenta, Cherrywood, Candelabra, Froetang, Candelabra, Kouter, Protea Street, Minc Gooseberry, Honeybush), Klein Welgevonden (La Belle Vie, Chablis) and the Municipal Flats in Rhode, Kloof of Long Streets, Bertha Wines and Weltevreden Estate, 15 Weltevreden Estate,) The borders of the ward are the Klapmuts Road and Long Street. Klapmuts Town Centre, Bennitsville, Weltevrede Park, Klapmuts New Houses, Mandela City and La Rochelle Infor Settlement, Klapmuts Farms (The Purple Windmill, Arra Vineyards, Hidden Gems Wines, Gravel Junction Wine of Spirits Company, Wine Estate Le Bonheur, Anura Vinyard, Dalewood Farms, Blueberry Bar, Klapmuts Transfer Stat Trophy SA, DKL Transport Pty, Welgelee Estate) De Novo, Kromme Rhee, Vaaldraai, Muldersvlei, Koelenhof and surrounding Farms, Koelenhof Station, Slay Hunting, Koelenhof Farms, Poultrey / Mariendahl, De Hoop, Nooitgedacht Village, Bottelary and Surrounding Far De Waalshof, Weltevrede 1, Weltevrede 2, Smartie Town. Vlottenberg, Raithby, Mooiberge, Lynedoch Brandwacht Aan Rivier, Paradyskloof, Stellenbosch Golf Course, Blaauwklippen / Stellenzicht Farms, De Zound Jamestown, Mountainview, Stellenbosch Airfield	16	The borders are Tenant Road, Long Street, Crombi Road to the end of Gabriels Road. Asalea Road, 2nd Road, Noble Road, Bailey Road, Eike Street, Curry Street, Hoop Road, Pansy Road, West Road, Laai Road, Anthony Road, Carriem Road, Archilles Road, Bergstedt Road, Davidse Road, Cupido Road, Pearce Road, Robyn Road, Gonzalves Road, Hercules Road, Chippendale Road, Afrika Road, Arnolds Road, September Road, Jakaranda Street, Short Road, Quarry Road, Middle Road, Primrose Street, Pine (Bo en Onder), North End, Vredelust, Gemsbok, Daffodil Single, Steps, Sylvia Street, Eiland Street, Last Street (White City), Frikkadel Dorp, September Street
Settlement, Klapmuts Farms (The Purple Windmill, Arra Vineyards, Hidden Gems Wines, Gravel Junction Wine of Spirits Company, Wine Estate Le Bonheur, Anura Vinyard, Dalewood Farms, Blueberry Bar, Klapmuts Transfer Stat Trophy SA, DKL Transport Pty, Welgelee Estate) De Novo, Kromme Rhee, Vaaldraai, Muldersvlei, Koelenhof and surrounding Farms, Koelenhof Station, Slay Hunting, Koelenhof Farms, Poultrey / Mariendahl, De Hoop, Nooitgedacht Village, Bottelary and Surrounding Farm De Waalshof, Weltevrede 1, Weltevrede 2, Smartie Town. Vlottenberg, Raithby, Mooiberge, Lynedoch Brandwacht Aan Rivier, Paradyskloof, Stellenbosch Golf Course, Blaauwklippen / Stellenzicht Farms, De Zo Jamestown, Mountainview, Stellenbosch Airfield	17	Suid Road, Kloof Street, Fir Street, Fontein Road, Williams R towards Gabriels Road towards February Road, Valentyn Road, Pool Road, Raziet Road, Ortell Road, Rhode Road, King Road, Hine Road, Hendrikse Road, Rhode Road), as well as Welgevonden, Green Oaks, Stellita Park, Weltevrede, Welgevonden Estate (Red Oak Road, Belladonna Street, Wildeklawer Welgevonden Boulevard, Olive Road, Sonnedou Road, Mountain Silver Road, Silver Oak Road, Froetang Road, Katbos Road, Everlasting, Fynbos Street, Sourlig Street, Scarlet Cresent, Pin Oak Street, Evergreen, Autumn Close, Nenta, Cherrywood, Candelabra, Froetang, Candelabra, Kouter, Protea Street, Minaret, Gooseberry, Honeybush), Klein Welgevonden (La Belle Vie, Chablis) and the Municipal Flats in Rhode, Kloof and Long Streets, Bertha Wines and Weltevreden Estate, 15 Weltevreden Estate,) The borders of the ward are the R44
 Hunting, Koelenhof Farms, Poultrey / Mariendahl, De Hoop, Nooitgedacht Village, Bottelary and Surrounding Far De Waalshof, Weltevrede 1, Weltevrede 2, Smartie Town. Vlottenberg, Raithby, Mooiberge, Lynedoch Brandwacht Aan Rivier, Paradyskloof, Stellenbosch Golf Course, Blaauwklippen / Stellenzicht Farms, De Zo Jamestown, Mountainview, Stellenbosch Airfield 	18	Klapmuts Town Centre, Bennitsville, Weltevrede Park, Klapmuts New Houses, Mandela City and La Rochelle Informal Settlement, Klapmuts Farms (The Purple Windmill, Arra Vineyards, Hidden Gems Wines, Gravel Junction Wine and Spirits Company, Wine Estate Le Bonheur, Anura Vinyard, Dalewood Farms, Blueberry Bar, Klapmuts Transfer Station, Trophy SA, DKL Transport Pty, Welgelee Estate)
Brandwacht Aan Rivier, Paradyskloof, Stellenbosch Golf Course, Blaauwklippen / Stellenzicht Farms, De Zo Jamestown, Mountainview, Stellenbosch Airfield	19	De Novo, Kromme Rhee, Vaaldraai, Muldersvlei, Koelenhof and surrounding Farms, Koelenhof Station, Slayley, Hunting, Koelenhof Farms, Poultrey / Mariendahl, De Hoop, Nooitgedacht Village, Bottelary and Surrounding Farms, De Waalshof, Weltevrede 1, Weltevrede 2, Smartie Town.
Jamestown, Mountainview, Stellenbosch Airfield	20	Vlottenberg, Raithby, Mooiberge, Lynedoch
22 Die Boord Dalsia Brandwacht Krigeville Libertas Farm	21	Brandwacht Aan Rivier, Paradyskloof, Stellenbosch Golf Course, Blaauwklippen / Stellenzicht Farms, De Zalze, Jamestown, Mountainview, Stellenbosch Airfield
bio boord, baisig, biarrawacin, kiigo viiio, biborras raim	22	Die Boord, Dalsig, Brandwacht, Krigeville, Libertas Farm



Ward	Areas
23	Dorp Street, Krige, Hamman Street, Schroder Road, Die Braak, Bird Street from Dorp Street, Dennesig area, Muller Road, Banghoek Road, Ryneveld Street, Plankenburg Industrial area and Kayamandi Corridor.

Below is a map of the Cape Winelands District concerning the provincial district boundaries:

Map 1: Locality of Cape Winelands concerning Provincial Boundaries

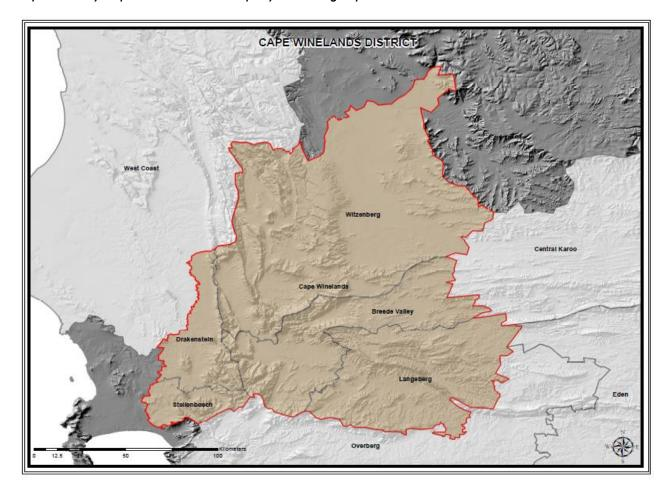


The Western Cape Province makes up 10.6% of the country's land surface and encompasses an area of 129 462 km2. The province's spatial area includes 1 metropolitan area (City of Cape Town), 5 district municipal areas (Central Karoo, Eden renamed Garden Route, Overberg, Cape Winelands, and West Coast), and 24 local municipalities.



Below is a map of the municipalities concerning the Cape Winelands District:

Map 2: Locality map of Stellenbosch Municipality concerning Cape Winelands District Boundaries

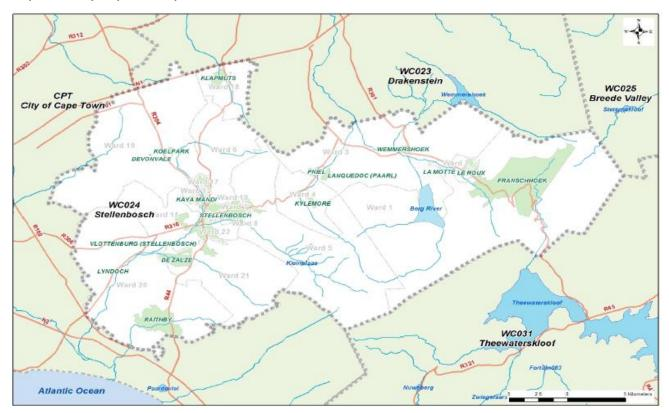


The Cape Winelands District Municipality is located within proximity of the City of Cape Town, which offers excellent access to trade opportunities, routes, and infrastructure such as expanding broadband networks, an international airport (with direct flights to international cities), the second-largest container port in the country, and a comprehensive road and rail network. This makes the Cape Winelands district ideally located as an investment destination. The Cape Winelands District municipal area incorporates Drakenstein, Stellenbosch, Breede Valley, Langeberg, and Witzenberg.



Below is a map of the Stellenbosch Municipality's area of jurisdiction:

Map 3: Locality map of municipal boundaries



Stellenbosch Local Municipality is located in the heart of the Cape Winelands and adjacent to the City of Cape Town and Drakenstein Municipality. Stellenbosch Municipality, as a local authority, governs the towns of Stellenbosch, Pniël, Klapmuts, Kylemore, Jamestown, Raithby, Ida's Valley, Cloetesville, Kayamandi, and Vlottenburg, as well as the surrounding rural areas. The area covers 831 square kilometres and adjoins the City of Cape Town (CoCT) to the west and south and the Breede Valley, Drakenstein, and Theewaterskloof Municipalities to the east and north. Functionally, Stellenbosch Municipality (SM) forms part of the Greater Cape Town metropolitan area.

The main settlements in SM are the historic towns of Stellenbosch, Franschhoek, and Klapmuts. There are also several smaller villages, including Jamestown (contiguous with Stellenbosch town), Pniël, Johannesdal, Lanquedoc, Lynedoch, and Raithby. New nodes are emerging around agricultural service centres, for example, Koelenhof and Vlottenburg. Stellenbosch is a sought-after space, offering opportunity and quality of living while being near city life. This has placed the municipal area under constant development pressure.



2.3 Stellenbosch Municipality at a Glance

Table 12: Stellenbosch Municipality - Summarised Statistics

	Population Estimate	s, 2022		Act	tual households, 202	2	
4	Population 175 411		1	in the	Households 59 626		
Education		2022		Poverty		2022	
	Matric Pass Rate	84.7%		Gin	i-Coefficient	0.61	
	Learner Retentior	n Rate 82.0%	C C		on which the result of a count of the	1.	
	Learner-Teacher	Ratio 26.7	V	(UBI	erty Head Count Ro PL)	66.68%	
Health						2022/23	
	Primary Health Care Facilities	Immunisation Rate	Maternal Mo (per 100 000			ncies – Delivery rate men U/18	
	8 (excl. mobile / satellite)	64.5%	60.	2	1:	12.5%	
Safety and Sec	urity		į.	The ann	ual number of repo	rted cases in 2022/23	
CO	Residential Burglaries	DUI	Drug-related Crimes		Murder	Sexual Offences	
O	869	251	1463		77	207	
Access to Basic	Service Delivery		Percentage	of household	ds with access to ba	sic services, 2022/23	
Water	A	Refuse Removal	Electrici [.]	ty	Sanitation	Housing	
86.4%		87.3%	96.9%		96.8%	87.3%	
Road Safe	ety 2021/22	Labour, 202	3		Socio-economic	C Risks	
Fatal Crashes	31	Unemployment Ro	ate	Risk 1	Job Losses		
Road User Fatalities 39		(narrow definition	n)	Risk 2	Low Learne	r retention	
		15.2%		Risk 3	Low skills ba		
Largest 3 secto					Cont	ribution to GDP, 2021	
	nce, real estate and ess services		d retail trade, c commodation		Mc	anufacturing	
25.7%	8	18	8.1%		₹	17.2%	

Source: Western Cape, Social-Economic Profile 2022 and 2023 (Stellenbosch Municipality) and StatsSA 2022

2.4 Socio – Economic Context

All socio-economic information is sourced from the Local Government Socio-Economic Profile 2022 and 2023. The statistical data are primarily sourced from Statistics South Africa, administrative data from sector departments, the Municipal Review and Outlook (MERO), Global Insight Regional Explorer, and Quantec.

The GDPR performance, risk, and vulnerability factors can be read in detail within the Local Government Socio-economic Profile 2023 for the Stellenbosch municipal area.



2.4.1 Population Growth

In 2022, the Stellenbosch municipal area, a prominent region within the Cape Winelands, accommodated 21 per cent of the area's population, totalling 175 411 individuals. Projections indicate a steady rise, estimating a population of 192 951 residents by 2027, marking an average annual population growth rate of 2.0 per cent during this period. This growth rate surpasses the Cape Winelands District's average annual population growth rate of 1.7 per cent by 0.3 percentage points. The socio-economic implications of this demographic shift are multifaceted, impacting various sectors including housing, employment, and education within the region.

The table below depicts the population growth from 2022 to 2027:

Table 13: Estimated Population Growth

Area	2022	2023	2024	2025	2026	2027				
%										
Stellenbosch	3.3	2.0	2.1	1.8	2.0	1.6				
Cape Winelands	2.7	1.6	1.6	1.7	1.7	1.6				
Western Cape	2.9	1.6	1.6	1.6	1.7	1.6				

Source: Western Cape, Social–Economic Profile 2022 and 2023 (Stellenbosch Municipality) and StatsSA 2022

2.4.2 Racial Split

The race dynamics in the Stellenbosch municipal area present a diverse demographic landscape. Much of the population comprises Black African individuals, accounting for 37.0 per cent of the total, followed closely by the Coloured community, constituting 37.8 per cent. White residents make up 23.3 per cent of the population, while individuals categorised as Indian / Asian represent a smaller proportion at 0.5 per cent.

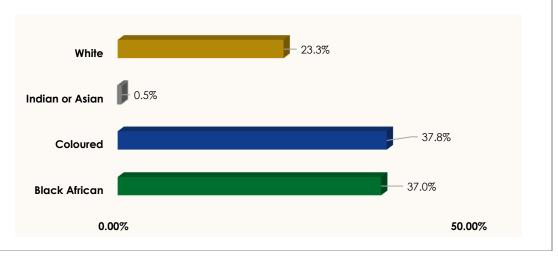
This cross-analysis highlights the intricate racial composition within the Stellenbosch community, underscoring the significance of cultural diversity and its potential impact on economic and social interactions.

The table and graph below indicate the ratio split within the Cape Winelands District.

Table 14: Racial Split

Race	Cape Winelands	Witzenberg	Drakenstein	Stellenbosch	Breede Valley	Langeberg
Black African	28.2%	30.1%	27.6%	37.0%	29.1%	19.4%
Coloured	61.8%	64.1%	61.8%	37.8%	62.3%	70.6%
Indian or Asian	0.4%	0.2%	0.4%	0.5%	0.5%	0.3%
White	9.6%	5.7%	10.2%	23.3%	8.1%	9.6%

Figure 7: Racial Split for the WCO24



Source: Western Cape Local Government Social-Economic Profile 2023 and Statistics South Africa 2022

2.4.3 Gender Ratio

According to Stats SA, the Stellenbosch municipal area presented a gender ratio of 94.2, indicating that there are 94.2 men for every 100 women in the population. This ratio translates to 48.5 per cent males and 51.5 per cent females.

The slight increase in the ratio observed towards 2023 suggests a potential influx of working males to the area or a rise in female mortality rates. This demographic shift carries significant socio-economic implications, as it impacts workforce dynamics and social structures within the municipal area.

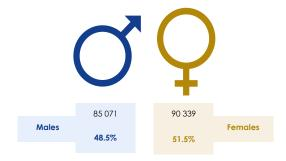
The table below depicts the gender ratio within the Stellenbosch municipal area.

Table 15: Gender Ratio

Year	Cape Winelands	Witzenberg	Drakenstein	Stellenbosch	Breede Valley	Langeberg
2022	94.1	97.7	98.8	94.2	93.3	92.7
2023	98.7	110.0	98.4	96.2	94.4	96.9
2024	98.8	110.3	98.5	96.3	94.4	97.0
2025	98.9	110.6	98.6	96.3	94.3	97.1
2026	99.0	110.3	98.9	96.3	94.3	97.4

Source: Western Cape, Social-Economic Profile 2023 and StatsSA 2022

Figure 8: Ratio of % females and males



Source: Western Cape, Social–Economic Profile 2023 and StatsSA 2022



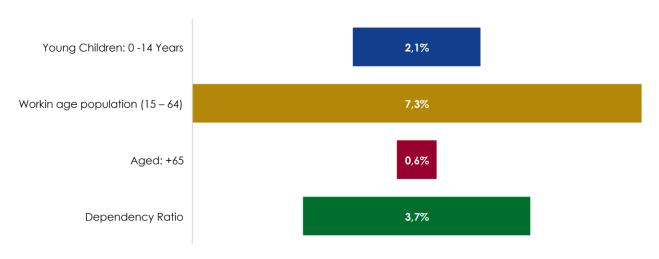
2.4.4 Age Cohorts

Within the Stellenbosch municipal area, a distinct age composition was apparent in 2022. The youth population was the largest, accounting for a substantial 73.1 per cent of residents.

Following closely behind were those between the ages of 35 and 64, who constituted 31.5 per cent of the population. This composition is primarily attributed to the presence of the acclaimed Stellenbosch University, which attracts students from across South Africa and around the world.

Additionally, the age composition of the population is analysed through dependency ratios, which highlight the proportion of individuals within the working age group (15 – 64) supporting dependents, including children and senior citizens. The higher dependency ratio in the graph below places increased strain on social systems and essential service delivery.

Graph 1: Age Cohorts for 2022



Source: Western Cape, Social–Economic Profile 2022 and 2023 (Stellenbosch Municipality) and StatsSA 2022

2.4.5 Household Size

Household size refers to the number of people per household. The average size of households is expected to remain an average of 2.9 individuals from 2022 to 2026. The trend of the average household size could be attributed to a wide range of factors, including but not limited to underlying socio-economic factors like patterns in employment opportunities, educational access, and housing market dynamics that shape this trend.

The table below depicts the household sizes from 2022 to 2026:

Figure 9: Household size



Source: Western Cape, Social-Economic Profile 2022 and 2023 (Stellenbosch Municipality) and StatsSA 2022



2.4.6 Population Density

Amidst rapid urbanisation across the Western Cape, population density figures will aid public sector decision-makers in mitigating environmental, health, and service delivery risks. In 2022, the population density of the Cape Winelands District was 45 persons per square kilometer. In order of highest to lowest, the various local municipal areas are compared as follows:

In order of highest to lowest, the various local municipal areas compare as follows:

Stellenbosch 245 people/km2;
Drakenstein 194 people/km2;
Breede Valley 51 people/km2;
Langeberg 27 people/km2; and
Witzenberg 14 people/km2.

According to the above comparison, Stellenbosch has the **highest density** in the Cape Winelands District. This is helped a lot by the fact that the Municipal Spatial Development Framework (mSDF) says that urban development should stay within the limits of the urban edge.

Graph 2: Level of Urbanisation



Source: Western Cape, Social–Economic Profile 2022 and 2023 (Stellenbosch Municipality) and StatsSA 2022

2.5 Education

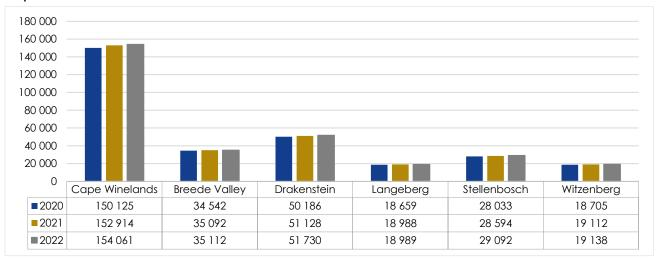
The socio-economic impact of education within municipalities is profound and complex, touching on various aspects of community development and individual well-being. Quality education equips individuals with essential skills, knowledge, and critical thinking abilities, empowering them to participate meaningfully in the local economy. As the educational attainment level rises within a municipality, there is a corresponding increase in employment opportunities and higher earning potential for residents. Additionally, an educated workforce attracts investments and industries, fostering economic growth and stability. Education also plays a pivotal role in reducing poverty and promoting social equity by breaking the cycle of intergenerational poverty.

2.5.1 Learner enrolment, the learner-teacher ratio and learner retention rate

Learner enrolment in Stellenbosch experienced a notable surge from 28 033 enrolments in 2020 to 29 092 in 2022, which reflects an increase of 1 059 learners. It is evident that the educational growth depicts a positive socio-economic trend within the region, presenting an enhanced emphasis on education and potentially indicating improved access to educational facilities.

The graphs below depict learner enrollments, learner-teacher ratios, and learner retention from 2020 to 2022.

Graph 3: Learner Enrolment

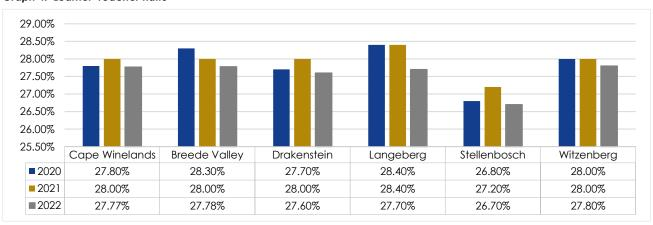


Source: Western Cape, Social-Economic Profile 2022 and 2023 (Stellenbosch Municipality)

It is crucial to establish healthy learner-teacher ratios to determine the schools' capacity to accommodate the students. Lower learner-teacher ratios are associated with enhanced teacher-student interaction, fostering better-quality education. The 2022 Schools Realities Publications emphasise that government-paid teachers face high learner-teacher ratios, indicating larger class sizes. Despite a minor decrease from 26.8 students per teacher in 2020 to 26.6 in 2022, the ratio remains within the recommended range of 35:1 to 40:1.

This suggests relatively uncrowded classrooms, aligning with established standards and ensuring a conducive learning environment, ultimately impacting the socio-economic landscape positively.

Graph 4: Learner-Teacher Ratio



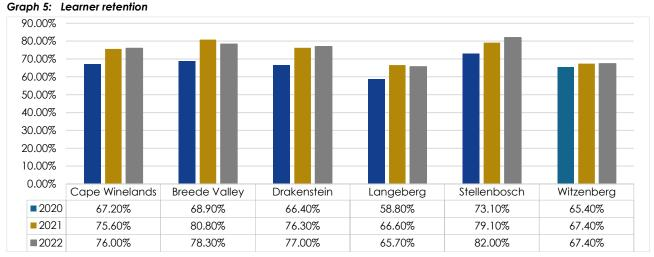
Source: Western Cape, Social–Economic Profile 2022 and 2023 (Stellenbosch Municipality)

The learner retention rate measures the proportion of learners in Grade 12 who were in Grade 10 two years prior. This can reflect essential socio-economic factors and personal circumstances that have a significant impact on education.

The inverse of the learner-retention rate is commonly referred to as the drop-out rate. Learner retention rates are influenced by a wide array of factors, including low socio-economic background, student attitudes towards education, overcrowded classrooms, critical thinking skills, study skills, and other personal circumstances that can make it difficult for the learner to focus on education. Despite the learner retention rate progressing in the Stellenbosch municipal area, improving from 79.1 per cent in 2021 to 82 per cent in 2022, 18 per cent of the learners did not complete their studies. Addressing these



factors is necessary for encouraging a more conducive learning environment, ensuring higher retention rates, and ultimately enhancing the region's overall socio-economic landscape.



Source: Western Cape, Social-Economic Profile 2022 and 2023 (Stellenbosch Municipality)

2.5.2 Number of schools and no-fee schools

Figure 10: Number of schools and no-fee schools

The number of schools within the Stellenbosch municipal area was recorded at 42 in 2022. Over the Medium-Term Expenditure Framework (MTEF), a substantial budget has been allocated for vital upgrades, additions, and the construction of new facilities in specific schools. This allocation is slated for use in enhancing the infrastructure of key educational institutions, including Aviation, Elsenburg Agri School, New Klapmuts Primary and High Schools, and New Stellenbosch Primary School. Such investments signify a proactive approach to bolstering the educational landscape, fostering an environment conducive to quality learning.

The proportion of no-fee schools in the Stellenbosch municipal area remains at 66.7 per cent in 2022, whereby 71.4 per cent are equipped with libraries.



Source: Western Cape, Social–Economic Profile 2023

2.5.3 Schools with libraries / media centres

The Stellenbosch municipal area consists of 42 schools in 2022, of which 30 were equipped with libraries. The availability of library facilities within schools contributes towards narrowing the academic attainment gap by allowing students access to information, which is in turn directly linked to improved education outcomes.



2.5.4 Education outcomes (matric pass rate)

Education remains one of the key avenues through which the state is involved in the economy. In preparing individuals for future engagement in the labour market, policy choices and decisions in the sphere of education play a critical role in determining the extent to which future economic and poverty reduction plans can be realised.



65.00%

64.70%

70.90%

The graph below depicts the Matric pass rates from 2020 to 2022.

75.20%

66.90%

67.00%

100.00% 90.00% 80.00% 70.00% 60.00% 50.00% 40.00% 30.00% 20.00% 10.00% 0.00% Cape Winelands Breede Valley Drakenstein Langeberg Stellenbosch Witzenberg

Graph 6: Education outcomes (matric pass rate)

Source: Western Cape, Social-Economic Profile 2023

73.80%

73.60%

79.20%

85.10%

87.90%

84.70%

83.70%

80.10%

81.90%

2.6 Health

2020

2021

2022

2.6.1 Health Facilities

78.40%

76.30%

77.40%

According to the LGSEP 2022, in 2021, the Stellenbosch municipal area had 8 fixed primary healthcare facilities, comprising 7 fixed clinics, 1 community day centre, as well as 6 mobile / satellite clinics. In addition to these primary healthcare facilities, there is one district hospital, nine ART treatment sites, and 13 TB clinics. The municipal area has 14 (17.9 per cent) out of the 78 primary healthcare facilities within the Cape Winelands district.

The table depicts the total healthcare facilities.

Table 16: Health facilities




Source: Western Cape, Social–Economic Profile 2023

2.6.2 Emergency Medical Services

The provision of more operational ambulances can provide greater coverage for emergency medical services. This number below only refers to provincial ambulances and excludes all private service providers, and it remained unchanged between 2021/22 and 2022/23.



Figure 11: Emergency Medical Services



2.6.3 HIV / AIDS and Tuberculosis

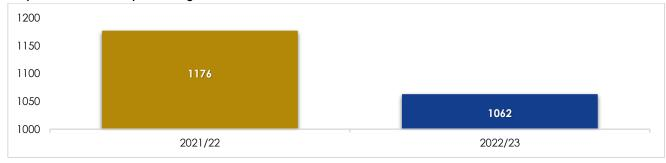
The number of clients (patients) that remain committed to their antiretroviral treatment (ART) plan in the Stellenbosch municipal area increased from 6 915 registered patients in 2021/22 to 7 062 in 2022/23, while the number of new patients receiving ART declined from 481 to 429 during the same period. Similarly, the number of registered patients receiving TB treatment exhibited an average annual decrease of 9.7 per cent between 2021/22 and 2022/23.

Table 17: HIV/AIDS Management

Area	Registered patie	nts receiving ART	Number of new ART patients		
Aleu	2021/22	2022/23	2021/22	2022/23	
Stellenbosch	6915	7062	481	429	

Source: Western Cape, Social-Economic Profile 2023

Graph 7: Number of TB patients registered on treatment



Source: Western Cape, Social–Economic Profile 2023

2.6.4 Child Health

The immunisation coverage rate for children under the age of one in the municipal area worsened from 73.3 per cent to 64.5 per cent between 2021/22 and 2022/23. The overall Child Welfare and Development (CWD) rate also showed improvement, rising from 60.6 per cent to 62.2 per cent. However, there was a notable increase in malnourished children under the age of five, with severe acute malnutrition rising from 1.5 to 1.6 per 100 000 people between 2021/22 and 2022/23.

The CWD also increased from 1.8 per cent to 2.2 per cent while the provincial average changed from 0.9 to 1.3 per cent. The neonatal mortality rate (deaths per 1 000 live births before 28 days of life) for the municipal area declined from 6.3 in 2020/21 to 3.1 in 2021/22. The rate was still notably below the CWD average of 8.0. A total of 9.8 per cent of all babies born in a facility in the municipal area in 2021/22 weighed less than 2 500 grams, indicating possible challenges with long-term maternal malnutrition and poor health care during pregnancy.



Table 18: Child Health

Area	Low Birth Weight		Neonatal Mortality Rate per 1000		Acute Malnutrition Rate (Under 5) per 100 000		Immunisation Rate (Under 1)	
	2022	2023	2022	2023	2022	2023	2022	2023
Stellenbosch	9.8	9,8	3.1	4.8	1.5	1.6	73.3	64.5
Cape Winelands District	16.0	16.7	8.0	8.6	2.2	2.5	77.0	76.4

Source: Western Cape, Social-Economic Profile 2023

2.6.5 Maternal Health

In 2021/22, the Stellenbosch municipal area recorded the second lowest number of maternal deaths (61.1 per cent) and the lowest teenage pregnancies (13.2 per cent) in the CWD; however, these numbers decreased to 60.2 per cent (maternal deaths) and 12.5 per cent (teenage pregnancies) in 2022/23. However, the termination of pregnancy rate (0.7 per cent) remained unchanged across this period.

Table 19: Maternal Health

Area	Maternal M	ortality Rate		ery rate of 0- 19 years	Termination of pregnancy rate	
	2022	2023	2022	2023	2022	2023
Stellenbosch	61.1	60.2	13.2	12.5	0.6	0.7
Cape Winelands District	120.1	54.7	14.0	13.3	0.7	0.8

Source: Western Cape, Social-Economic Profile 2023

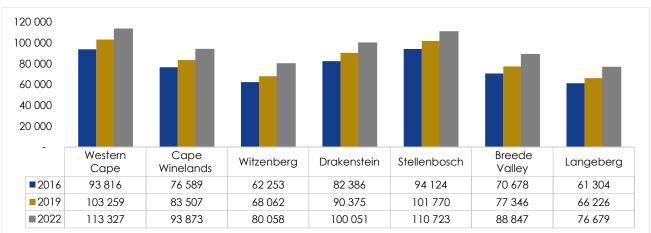
2.7 Poverty

2.7.1 GDPR Per Capita

In terms of Gross Domestic Product per capita (GDPR), an increase is only witnessed when economic growth surpasses population growth. According to the LGSEP 2023, the real GDPR per capita was R93 873 whereby the Stellenbosch municipal area has grown significantly with a per capita income of R110 7, marking the highest figure in the Cape Winelands District for 2022. All the data below are sourced from the Local Government Socio-economic Profile 2023 for the Stellenbosch Municipal area.

Despite a moderate regression in the period between 2016 and 2022, this highlights the municipality's robust economic potential, particularly noteworthy considering the recent economic challenges posed by the recession and the global COVID-19 pandemic, which impacted economic activities regionally and globally.

Graph 8: GDP Per Capita



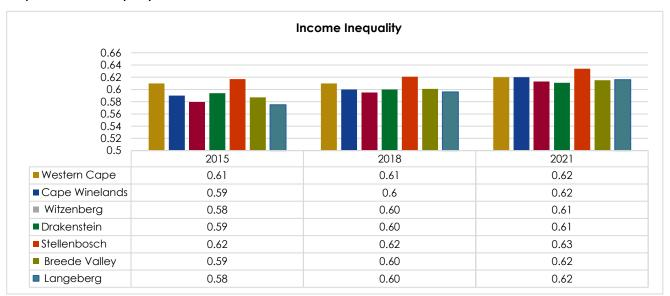
Source: Western Cape, Social–Economic Profile 2022



2.7.2 Income Inequality

According to the widely used Gini index, South Africa has one of the highest levels of inequality globally. Inequality is seen through a distorted distribution of income, unequal opportunities, and regional discrepancies.

The National Development Plan (NDP) has set a target of reducing income inequality in South Africa from a Gini coefficient of 0.7 in 2010 to 0.6 by 2030. In the Cape Winelands District, income inequality worsened to 0.69 in 2022, a trend expected to exacerbate due to the potential aftermath of the COVID-19 pandemic. Stellenbosch improved its income inequality, with inequality levels declining from 0.63 in 2021 to 0.61 in 2022, aligning below the district's trajectory.



Graph 9: Income Inequality

Source: Western Cape, Social–Economic Profile 2022

2.7.3 Poverty Line

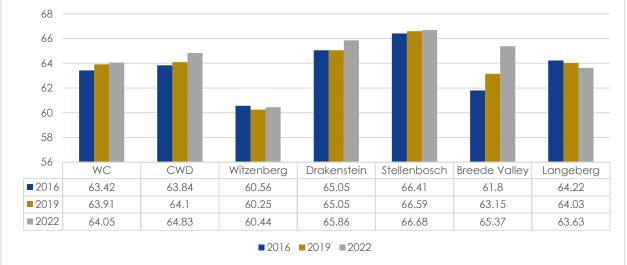
The Upper Bound Poverty Line (UBPL) headcount ratio is the proportion of the population living below the UBPL, i.e., that cannot afford to purchase adequate levels of food and non-food items.

Poverty affects the social development of communities through lower life expectancy, malnutrition and food insecurity, higher exposure to crime and substance abuse, lower educational attainment, and poor living conditions.

In 2022, 66.7 per cent of Stellenbosch's population fell below the UBPL. In 2022, 66.7 per cent of Stellenbosch's population fell below the UBPL, a slight improvement from 2016 and 2019. Stellenbosch and Drakenstein had the highest poverty rates in the Cape Winelands District, with Stellenbosch's 66.7 per cent slightly below the district's 64.8 per cent in 2022. Addressing these socio-economic challenges is essential for ensuring sustainable growth and development within the municipality.







Source: Western Cape, Social-Economic Profile 2023

2.8 Basic Service Delivery

The Constitution stipulates that every citizen has the right to adequate housing access and that the state must take reasonable legislative and other measures within its available resources to achieve the progressive realisation of this right. Access to housing also includes access to basic services such as potable water, basic sanitation, safe energy sources, and refuse removal services, to ensure that households enjoy a decent standard of living.

This section considers to what extent this has been achieved by reflecting on the latest available information from Quantec Research for 2021. The latest official statistics were collected by Statistics South Africa for the 2016 Community Survey; the 2021 Census will provide the updated official statistics. The information on free basic services is obtained from Statistics South Africa's Non-Financial Census of Municipalities Survey findings.


2.8.1 Housing and household services

During 2023, the Stellenbosch municipal area, which comprises 59 626 households, 87.3 per cent had access to formal housing, lower than the Cape Winelands District average of 88.8 per cent. The area also recorded a significantly higher proportion of informal dwellings, totaling 11.8 per cent, in contrast to the District's 10.3 per cent.

Service delivery access levels within the municipal area were considerably higher than the access to formal housing, with access to piped water access (86.4 per cent), flush or chemical toilet access (96.8 per cent), electricity access (including generators) for lighting (96.9 per cent), for lighting at 96.9 per cent and the removal of refuse at least weekly by the local authority at 87.3 per cent of households. These access levels were above the District figures for electricity and refuse removal services.



Figure 12: Service delivery access levels (HH)



Source: Western Cape: Socio-Economic Profile 2023

2.8.2 Free Basic Services

The following table indicates the percentage of average registered indigent households that have access to free basic municipal services. The total number of indigent households excludes all informal households and includes formal households that have been registered as indigent households. The total i.t.o. of free basic electricity includes only indigent households claiming 100 kWh from the Stellenbosch Municipality. Additionally, it excludes the totals for areas where ESKOM manages the electricity distribution.

Per the approved Indigent Policy of the municipality, all households earning less than R6 500 per month will receive free basic services as prescribed by national policy and in terms of Stellenbosch Municipality's Indigent Policy.

The table below indicates the number of households receiving free basic services.

Table 21: Access to Free Basic Services

		Number of Households										
Year	Total no.	Free Basic Water		Free Basic Sanitation		Free Basic Electricity		Free Basic Refuse Removal				
	of HH	Access	%	Access	%	Access	%	Access	%			
2018/19	52 374	6 813	13.01	6 813	13.01	4 833	9.23	6 813	13.01			
2019/20	52 374	6 666	100%	6 666	100%	4 932	100%	6 666	100%			
2020/21	50 328	7 283	100%	7 283	100%	5 189	100%	7 283	100%			
2021/22	50 328	4 681	100%	4 681	100%	4 982	84.25%	4 681	100%			
2022/23	59 626	5 744	100%	5 744	100%	5 744	100%	5 744	100%			

Source: Western Cape Local Government Social-Economic Profile 2023 and Statistics South Africa 2022

Municipalities offer free basic services to financially vulnerable households, and the number of households receiving these services in the Stellenbosch municipal area sharply declined in 2020. The strained economic conditions are anticipated to increase demand for these services, leading to a rise in the number of indigent households. However, this trend is area-specific and contingent on the qualifying criteria applied. These findings underscore the persistent challenges and socio-economic factors influencing housing and essential service access within the Stellenbosch municipal area, emphasising the need for targeted interventions to uphold citizens' constitutional rights and enhance overall living standards.

2.9 Safety and Security

All the data below are sourced from the Local Government Socio–Economic Profile for 2023 for Stellenbosch Municipal area.



2.9.1 Murder

Murder is defined as the unlawful and intentional killing of another person.

Within the Stellenbosch area, the number of murders de-escalated from 90 cases in 2021/22, reaching 77 cases in 2022/23. The Stellenbosch municipal area's murder rate (per 100 000 people) decreased from 46 in 2021/22 to 38 in 2022/23, reflecting a similar trend in the Cape Winelands District, where the rate increased from 45 to 41 for the same period.

2.9.2 Sexual Offences

Sexual offences include rape (updated to the new definition of rape to provide for the inclusion of male rape), sex work, pornography, public indecency, and human trafficking.

In 2022/23, there were 207 sexual offences in the Stellenbosch area, compared to 989 reported cases in the Cape Winelands District. The incidence of sexual offences (per 100 000 people) in the Stellenbosch municipal area (104) was higher than that of the district (102) in 2022/23.

2.9.3 Common Assault

In Stellenbosch, the crime rate per 100 000 people for common assault showed a concerning upward trend, with 510 reported incidents per 100 000 people, which increased from 527 in 2021/22 to 557 in 2022/23. This escalation in common assault cases per capita suggests a challenging security environment, which could potentially have socio-economic implications. Addressing this rising trend is vital to ensuring the safety and well-being of the community and fostering a secure environment for residents, businesses, and investors. Implementing effective crime prevention measures and community outreach initiatives may be essential to reversing this trend and creating a safer atmosphere conducive to economic growth and development.

2.9.4 Commercial Crime

In Stellenbosch, the crime rate per 100 000 people for commercial crime showed a steady upward trend over the analysed period. In 2020/21, there were 340 reported incidents per 100 000 people, which increased slightly to 443 in 2021/22 but then increased significantly to 528 in 2022/23. This fluctuation in commercial crime rates could indicate varying challenges faced by local businesses and law enforcement in combating economic offences. Addressing this issue is crucial as it directly impacts the business environment, investor confidence, and the overall economic stability of the municipality. Implementing robust measures to combat commercial crimes, such as fraud and embezzlement, is essential for fostering a secure and trustworthy business environment, supporting economic growth, and attracting investments in the Stellenbosch municipal area.

2.9.5 Drug–Related Offences

Drug-related crimes refer to the situation where the perpetrator is found to have, been under the influence of, or selling illegal drugs.

Drug-related crime within the Stellenbosch area increased from 1 224 cases in 2021/22 to 1 463 cases in 2022/23. The Cape Winelands District's drug-related offences surged from 6 047 in 2021/22 to 6 783 in 2022/23. When considering the rate per 100 000 people, with 734 drug-related offences per 100 000 people in 2022/23, the Stellenbosch area's rate is above the district's rate of 700 per 100 000 population.



2.9.6 Driving under the influence (DUI)

A situation where the driver of a vehicle is found to be over the legal blood alcohol limit.

The number of cases of driving under the influence of alcohol or drugs in the Stellenbosch area declined from 262 in 2021/22 to 251 in 2022/23. This translates into a rate of 126 per 100 000 people in 2022/23, which is above the district's 79 per 100 000 people.

2.9.7 Residential Burglaries

The unlawful entry of a residential structure with the intent to commit a crime, usually theft.

Stellenbosch's rate of 436 residential burglaries per 100 000 people, which is well below the district's rate of 453 for 2022/23, indicates that the targeted strategies that were implicated to address these crime rates improved the safety and security in the community.

2.10 Economy and Labour Market Performance

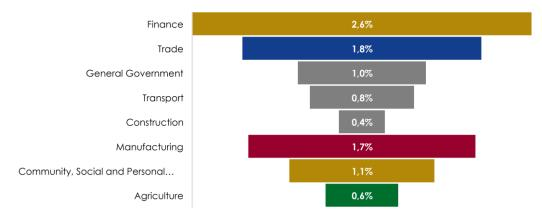
2.10.1 Sectoral Overview

In 2021, the economic landscape of the Stellenbosch municipal area boasted a Gross Domestic Product at regional level (GDPR) totaling R20.6 billion and provided gainful employment to 69 012 individuals. The municipality's economy thrives on a robust agriculture sector, primarily specialising in grape cultivation for its globally acclaimed wineries, which serves as a pivotal driver for trade and tourism. Notably, the finance sector emerged as the primary contributor to the local economy, generating R5.3 billion in 2021 and constituting 25.7 per cent of the total GDPR, further solidifying the area's economic significance. The sectors that contributed to GDPR growth in 2022 were finance and transport, both accounting for 1.0 percentage point, followed by trade, which contributed a 0.6 percentage point.

Moreover, the potential for overall Gross Domestic Product at the regional level (GDPR) growth was impeded by declines in the primary and secondary sectors. Apart from agriculture, which experienced growth rates of 20.3 per cent in 2020 and 5.0 per cent in 2021, these sectors have yet to recover to their 2019 levels. The occurrence of load-shedding in 2022 had adverse effects on both farmers and manufacturers, diminishing their production capacities significantly.

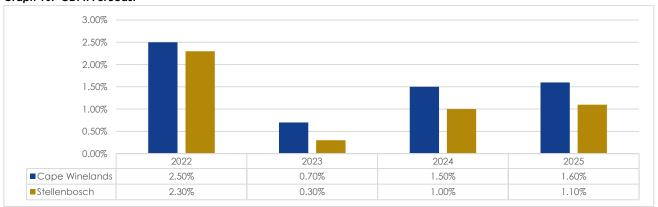
In the current economic landscape of South Africa, marked by challenges such as load-shedding, constrained consumer spending, and diminished business confidence, the Stellenbosch municipal area is predicted to experience near-stagnant Gross Domestic Product at regional level (GDPR) growth of 0.3 per cent in 2023, as indicated on the graph below. Several sectors, including agriculture, manufacturing, construction, general government, and personal services, are expected to underperform due to the macroeconomic pressures dampening overall business activities. However, there is a more optimistic outlook for GDPR growth in 2024, projected at 1.0 per cent. This optimism is rooted in the anticipation of increased tourist activities and robust growth in the finance sector, which are poised to bolster the local economy.

Figure 13: Sectoral contribution to GDPR 2021



Source: Western Cape, Social-Economic Profile 2023

Graph 10: GDPR Forecast



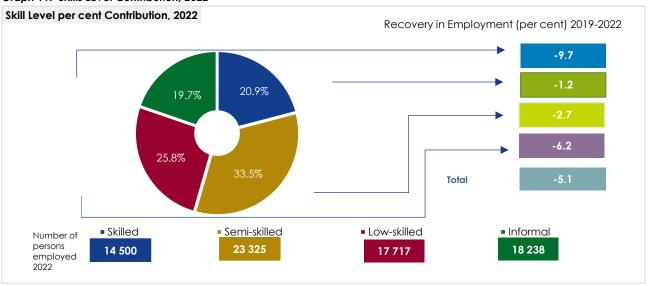
Source: Western Cape, Social–Economic Profile 2023

2.10.2 Formal and Informal Employment

The presence of Stellenbosch University and the diverse industries in the area have led to a significant workforce composition, with 20.9 per cent classified as skilled workers and 33.5 per cent as semi-skilled workers. Informal sector activities, particularly in trade, agriculture, and personal services, contribute significantly to employment, accounting for 19.7 per cent of the workforce in 2021. However, a notable challenge exists for low-skilled workers, constituting 25.8 per cent of the workforce, as recent job creation trends have favoured semi-skilled and skilled workers, limiting opportunities for this demographic.



Graph 11: Skills Level Contribution, 2022



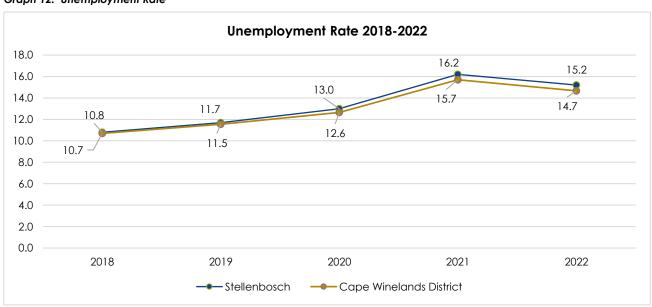
Source: Western Cape, Social-Economic Profile 2023

2.10.3 Unemployment

It is crucial to facilitate access to education and skills development initiatives in communities where high unemployment rates occur. Social transformation needs to be promoted and provide enough relevant opportunities and resources for affected demographic areas.

Not only does this initiative enhance the socio-economic landscape, but it also has implications for municipal revenue. A skilled and educated workforce can contribute to a more vibrant local economy, generating higher tax revenues to support municipal projects and services.

Graph 12: Unemployment Rate



Source: Western Cape Local Government Social–Economic Profile 2022 and 2023 (Stellenbosch Municipality)

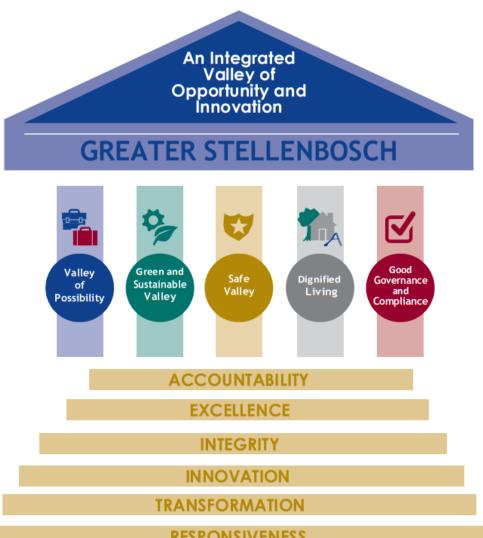


CHAPTER 3:

Strategic Policy Context

3.1 **Municipal Vision and Strategy**

Figure 14: Municipal Vision and Strategy



RESPONSIVENESS

OUR MISSION: To deliver services in an enabling environment through sustainable, cost-effective and accountable services for our community

OUR VALUES: In all of our work and engagements, we subscribe to the following values:

Accountability: As responsible public servants, we pledge to perform our duties in a manner that is open to oversight and public scrutiny. and public scruliny. This commitment is shaped by our understanding to give an account of our actions to individuals, groups and organisations.

municipality, we will strive to deliver excellent services for all areas within the greater Stellenbosch. Integrity: As servants of the public, we undertake to perform the functions and operations of the Municipality in an honest and ethical

Innovation: We will continuously review our systems, procedures and processes to make them more responsive them more responsive to customer needs, in partnership with our stakeholders we will seek innovative solutions to complex problems. We will encourage and reward initiatives which show creativity and ingenuity. Transformation: We, as custodians of hope, will work firelessly at transforming our Muricipality, communities and broader society by unlocking the endless possibilities that our valley holds and treasures. This treasures. This commitment is shaped by our understanding of the historical, spatial, social and economic inequalities in our valley

Responsiveness: The municipality to be a responsive municipal entity with zero tolerance for corruption and illegal actions.



VISION

We describe the vision of where we want to be as a municipality and the Greater Stellenbosch area as the "An Integrated Valley of Opportunity and Innovation"

MISSION

Our mission is to deliver services in an enabling environment through sustainable, cost-effective and accountable services for our community

VALUES

In all our work and engagements with the community and other stakeholders, we subscribe to the following values:

Integrity: As servants of the public, we undertake to perform the functions and operations of the municipality honestly and ethically.

Accountability: As responsible public servants, we pledge to perform our duties in a manner that is open to oversight and public scrutiny. This commitment is shaped by our understanding of the need to give an account of our actions to individuals, groups, and organisations.

Transformation: We, as custodians of hope, will work tirelessly to transform our municipality, communities, and broader society by unlocking the endless possibilities that our valley holds and treasures. This commitment is shaped by our understanding of the historical, spatial, social, and economic inequalities in our valley.

Innovation: We will continuously review our systems, procedures, and processes to make them less bureaucratic and more responsive to customer needs. We will acknowledge and reward initiatives that show creativity and ingenuity.

Excellence: As a municipality, we will strive to deliver excellent services for all areas within the greater Stellenbosch.

Responsiveness: The municipality is a responsive municipal entity with zero tolerance for corruption and illegal actions.

3.2 Strategic Focus Areas (SFAs)

3.2.1 Strategic Focus Area 1: Valley of Possibility

The Stellenbosch area offers ample possibilities to their stakeholders. The unlocking of these possibilities to encourage opportunities for enterprise, creativity and business development in our cities, towns and villages is an urgent issue in South Africa. Unemployment, poverty, income inequality, and skills shortages are major concerns impacting the economy. This strategic focus area has three broad dimensions that address these challenges: The first relates to the provision of services to citizens and how these services can assist them in facilitating development and job creation. The second relates to the internal workings of the municipality and how municipal procurement of services aids in fostering opportunities for enterprise development and creativity. The third dimension asserts that efficient infrastructure and services lie at the heart of the municipality's mandate. Infrastructure and services of different kinds fulfil the basic needs of citizens and also enable enterprise and business development. Without appropriate, well-maintained infrastructure, the greater Stellenbosch area will fail as a place of living, work, and learning.



3.2.2 Strategic Focus Area 2: Green and Sustainable Valley

Several dimensions of the environment underpin its importance for the greater Stellenbosch area and the people living within it. The first is an ecological dimension, which recognises that the natural environment and its processes provide the setting in which and the basic resources with which human life is played out.

The second is an economic and productive dimension, which recognises that the natural environment underpins vitally important tourism and agricultural economies. The third is a psychological, social, and recreational dimension, which recognises that human life is qualitatively affected by a sense of place and the need for places of 'escape' from urban life. The fourth is a cultural dimension, which recognises the inextricable relationship between the characteristics of a place, people's activities in that place, and the emergence of cultural expressions and forms.

There are at least three reasons why the spatial direction is important. Firstly, we live our lives in geographic spaces; how activities and infrastructure are organised in space fundamentally impacts people's access to opportunity. For example, prioritising new urban development on agricultural land may harm the overall viability of agriculture and the food security of an area. Another example is the location of housing for poor people far away from work opportunities, which impacts disposable income, work productivity, and transport infrastructure provision. Secondly, the municipal strategy has, over the last decade, taken a strong sectoral approach. The approach looks at development in sectors as reflected in the LED plans, plans for creative industries, small enterprises, tourism, and so on. Unfortunately, much of this work is silent on the impact of space on specific sectors and has helped to hide spatial inequity in our settlements. Thirdly, the municipal government has considerable influence over the space economy of settlements. Under its mandate, local government can determine the nature and location of key infrastructure and where settlement is to occur and where not. Local government cannot grow the economy, but it impacts economic success through the provision and maintenance of infrastructure and how activities are organised in space.

3.2.3 Strategic Focus Area 3: Safe Valley

Establishing safety and law-abiding behaviour in greater Stellenbosch is an absolute priority. All our efforts to improve services, opportunities, and sound financial position – including affordable rates – will come to nothing if by-laws are not respected, our assets are vandalised, or our neighbourhoods, roads, business areas, and recreational facilities are not safe. Safety and security, together with cleanliness, are often cited as the most important factors in getting investment into a city or town. A safe and secure greater Stellenbosch area is thus not only a functional necessity but also underpins elements of economic and social development strategies.

3.2.4 Strategic Focus Area 4: Dignified Living

All our citizens should have access to a dignified life, irrespective of their relative material wealth or their background. By a dignified life, we mean, inter alia, access to shelter, ethical administration of municipal housing, and sufficient choice in housing opportunities for different income groups, including young people. We also mean neighbourhoods with accessible public facilities and services. Support for vulnerable groups, including the youth, women, and elderly, is critical, as is a close working relationship with other government and social agencies that focus on the needs of these groups.

3.2.5 Strategic Focus Area 5: Good Governance and Compliance

As more people become urbanised, towns and cities have become increasingly important foci of political and economic power and service provision. As the 13th largest economy nationally, the greater Stellenbosch area and municipality is a significant seat of power and deliverer of services. Deciding what to do, when, where, and to whose benefit it is, however, is a difficult task. The range of



services to be provided is wide in scope, and the needs of citizens and enterprises vary significantly. Given the depth of need in many communities and limited resources, tough choices have to be made. To succeed, municipalities have to develop appropriate policy and decision-making structures and plan carefully for the long and short term (across territorial areas and sectors). They should also ensure synergy between the work of the political and administrative spheres of the municipality, their work, and that of other spheres of government, civil society, and the business sector. Municipalities should communicate well and monitor processes and procedures in a structured manner. It is also important that excellence in service delivery contributions, both external and internal to the organisation, be recognised and built upon.

We cannot serve the needs of our citizens without a skilled and customer-focused administration in all the different functional areas and at all levels of the municipality. Given the rapid change in all facets of society, the opportunity must exist for staff to develop their skills, whether in specific functional areas or management. To ensure the best use of public resources, regular performance management is essential. The information must be readily available and contact between citizens and the municipality should be responsive and as efficient as possible.

The facilities that house the administration also need to be organised in a manner that facilitates integrated and joint work among the staff themselves, and between staff, political leadership, and other sectors of the community.

A sound financial basis is central to implementing any strategy. The greater Stellenbosch area is no exception. To meet the needs of its citizens, the municipality is required to manage revenue streams sustainably. It also needs to ensure that funds available are utilised for identified projects and that value for money is achieved. In procuring goods and services, ethical conduct is essential to ensuring the integrity of the municipality. It is most important that the use of municipal resources supports agreed-upon objectives; in other words, the municipal budget and ongoing expenditure must be strategy-led.



3.3 Strategic Objectives and Predetermined Objectives

Figure 15: Strategic Focus Areas and Predetermined Objectives

SFA 1: Valley of Possibility

Predetermined Objectives

- 1.1 Create an environment conducive to business development and job creation.
- 1.2 To facilitate and coordinate support for emerging entrepreneurs by utilising internal SCM processes and linking SMMEs with opportunities in the market.
- 1.3 To provide, upgrade, and maintain an effective engineering infrastructure to support effective
- 1.4 To ensure the provision of non-motorised transport routes as a functional mode of transport.

Predetermined Objectives

- 2.1 Managing human use of the biosphere and its resources.
- 2.2 Enhancing the integrity of the environment is imperative for long-term sustainability.
- 2.3 Incorporating biodiversity into the environment is an imperative for long-term sustainability.
- 2.4 Ensuring spatial sustainability.
- 2.5 Facilitate the efficient use of all forms of capital available to Stellenbosch.
- 2.6 Building human capacity and ability.
- 2.7 Efficient information management.

SFA 2: Green and Sustainable Valley

SFA 3: Safe Valley

Predetermined Objectives

- 3.1 To implement an integrated safety strategy that incorporates multi-stakeholder engagement and social crime preventions.
- 3.2 To develop and implement institutional crime prevention strategies, with a focus on improved law enforcement and neighbourhood watches.

Predetermined Objectives

- 4.1 To develop and maintain sustainable human settlements that will meet the diverse range of housing needs.
- 4.2 To develop and implement a social infrastructure master plan for the upgrading and maintenance of social facilities in all wards.
- 4.3 To involve and build the capacity of stakeholders in the planning and management (governance) of the areas where they live. (Promote participatory planning and integrated implementation).
- 1.4 To provide access to basic services for households in the WC024 area.

SFA 4: Dignified Living

SFA 5: Good Governance and Compliance

Predetermined Objectives

- 5.1 To develop, align, and implement effective management Information systems.
- 5.2 An effective asset management system to optimise the use of municipal assets.
- 5.3 To manage integrated development planning and the efficient measurement of predetermined objectives as per the regulatory framework.
- 5.4 To involve the community in the planning and management of programmes and projects impacting their ward(s).
- 5.5 To review municipal governance processes as per the Risk-Based Audit Plan.
- 5.6 A skilled and capable workforce that supports the growth objectives of the municipal area.
- 5.7 A responsive, accountable, effective, and efficient local government system.
- 5.8 To implement an effective revenue management system.
- 5.9 To provide accurate and relevant financial information for decision-making.
- 5.10 To develop and implement a responsive, accountable, effective, and efficient customer care structure and system.



3.4 Core Principles in Executing Strategy

The municipality comprises three core components:

- Democratically elected political leadership;
- The administration, comprising officials; and
- Citizens, as individuals, interest groups, and organisations (public, community-based and private).

For sustainable municipal management, political leadership, and the administration work closely together. Ultimately, democratically elected political leadership is responsible for policy direction. The administration provides advice and implements policy.

International best practice shows that the only way to carry out sustainable urban management is to engage in meaningful partnerships with communities, where communities take full responsibility for the development of their neighbourhoods. Stellenbosch Municipality is committed to ensuring that the real social and economic development of our poorest communities is realised through proper community input and ownership. It is not generally realised that communities are legally part of the municipality. This being the case, however, means that local communities cannot simply play the role of critics or passive bystanders. Local communities must play an active part in the planning and implementation of projects and programmes in their neighbourhoods.

A component of community participation focuses on ward-based planning, where the desired outcome is to have a ward-based plan for each of the 23 wards. Ward-based plans are a form of participatory planning designed to promote community action, with clear linkages to the IDP. Such plans mobilise communities and citizens to take responsibility for their destinies and capture what communities see as their desired outcomes. They also help to speed up the implementation of the IDP. This ensures that the IDP objectives become the collective responsibility of community members, ward councillors, ward committees, the business community, NGOs and CBOs, and all other stakeholders in the greater Stellenbosch. This presents an opportunity for visionary local leaders to implement a shared agenda and show tangible and measurable results through collectively addressing the above-mentioned ward priorities.

3.4.1 Alignment with institutional structures and processes

Conventional strategic planning processes aimed at guiding development and management decisions are time-consuming. Preparing a detailed strategic framework and implementation programme can take months. Unfortunately, these processes do not provide for the "now" – the need to guide decisions today. For municipalities, the "now" has become extremely important. Every month counts. We believe that our challenges have become so significant that if we do not find an integrated and commonly shared response to them fast, we may lose much of what is special about an area and be poorly prepared to meet future challenges successfully. We often find that the fact that a strategy is "under preparation" is used as an excuse for inaction or even poor decision-making. The arm's length approach also appears to neglect local experiential knowledge – what people know through working with service issues daily. With this in mind, we have provided for regular, informal, but structured engagements between the MayCo and Director's Forum to discuss strategic matters and how to best respond to these issues.

These planning methods bridge the gap between local experiential knowledge, the technical requirements of strategy preparation, and the need for strategic frameworks to be available to deal with immediate decision-making. This process is aimed at getting an initial position through intense, structured information-sharing and planning workshops on how to direct the development and management of the municipality. Written up as an initial strategy, provision is made for influencing the



decisions of today and the nature of further work in a manner that supports the strategy. The strategy becomes the broad strategic framework, elaborated on in further technical work.

3.4.2 The tools of governance

Policy: defining / framing the position of government and direction for action concerning issues where clear choices exist (for example, to focus on private or public transport, to grow a settlement outwards or contain it inwards).

Plan making: indicating where resources should focus functionally or spatially, in what form, and when.

Legislation: directing, constraining, and rewarding (potentially) the behaviour of different actors in society (in the interest of all citizens).

Regulation: elaborating on behaviour outlined in legislation through guidelines, standards, and so on.

Fiscal measures: fees, charges, and taxes for services as a means for raising government revenue and directing action in support of policy and legislation (through fiscal "incentives").

Financial measures: the priorities and areas of government spending, including investments in infrastructure, facilities, and programmes to support spatial and sectoral or functional area policy and plans.

Institutional measures: arrangements for decision-making, the allocation of powers, responsibilities, agreements, and relationships between government and other actors, human resource capacity / competency, and measurement systems within government and between government and other actors.

Asset management: the approach taken to the management of government assets (land, public facilities, and so on).

Knowledge and information management: the government's investment in and dissemination of knowledge about existing / anticipated conditions that require management.

Advocacy: the positions that the government takes on issues, "positive" and "negative." This could be through the media, public meetings / engagements, events, and so on.

3.5 Global Policy Direction

The Stellenbosch Municipality's strategic planning does not occur in a vacuum. Various key policy directives are being employed that range from a global reach to more specific directives applicable to the municipality and its neighbouring municipalities. All these directives are considered when framing future strategic planning and resource allocation. The sections below outline key policy directives considered when framing Stellenbosch Municipality's 2^{nd} Review and Amendment of the 5^{th} Generation IDP 2022 - 2027.



3.5.1 Sustainable Development Goals (SDGs)

The Sustainable Development Goals (SDGs), officially known as Transforming Our World: The 2030 Agenda for Sustainable Development is a set of seventeen aspirational "Global Goals" with 169 targets between them. The Agenda is an action plan for people, the planet, and prosperity, with a focus on strengthening peace and partnerships. The SDGs are integrated and indivisible and balance the three dimensions of sustainable development: the economic, social, and environmental. The Goals are the following:

Sustainable Development Goals (SDGs) 2030

- Goal 1: End poverty in all its forms everywhere.
- Goal 2: End hunger, achieve food security and improved nutrition, and promote sustainable agriculture.
- Goal 3: Ensure healthy lives and promote well-being for all ages.
- Goal 4: Ensure inclusive and equitable quality education and promote life-long learning opportunities for all.
- Goal 5: Achieve gender equality and empower all women and girls.
- Goal 6: Ensure availability and sustainable management of water and sanitation for all.
- Goal 7: Ensure access to affordable, reliable, sustainable, and modern energy for all.
- Goal 8: Promote sustained, inclusive, and sustainable economic growth, full and productive employment, and decent work for all.
- Goal 9: Build resilient infrastructure, promote inclusive and sustainable industrialisation, and foster innovation.
- Goal 10: Reduce inequality within and among countries.
- Goal 11: Make cities and human settlements inclusive, safe, resilient, and sustainable.
- Goal 12: Ensure sustainable consumption and production patterns.
- Goal 13: Take urgent action to combat climate change and its impacts.
- Goal 14: Conserve and sustainably use the oceans, seas, and marine resources for sustainable development.
- Goal 15: Protect, restore, and promote sustainable use of terrestrial ecosystems, sustainably manage forests, combat deforestation, halt and reverse land degradation, and halt biodiversity loss.
- Goal 16: Promote peaceful and inclusive societies for sustainable development, provide access to justice for all, and build effective, accountable, and inclusive institutions at all levels.
- Goal 17: Strengthen the means of implementation and revitalise the global partnership for sustainable development.

3.6 National Policy Direction

Based on the national government's election manifesto and Medium-Term Strategic Framework, a set of twelve outcomes was developed through extensive consultation and discussion at both the ministerial and administrative levels. These outcomes reflect the desired development impacts sought nationally, given the government's policy priorities indicated below:

National Strategic Outcomes

- Goal 1: Improved quality of basic education.
- Goal 2: A long, healthy life for all South Africans.
- Goal 3: All people in SA are and feel safe.





- Goal 4: Decent employment through inclusive economic growth.
- Goal 5: A skilled and capable workforce to support an inclusive growth path.
- Goal 6: An efficient, competitive, and responsive economic infrastructure network.
- Goal 7: Vibrant, equitable and sustainable rural communities with food security for all.
- Goal 8: Sustainable human settlements and improved quality of household life.
- Goal 9: A responsive, accountable, effective, and efficient local government system.
- Goal 10: Environmental assets and natural resources that are well protected and continually enhanced.
- Goal 11: Create a better SA and contribute to a better and safer Africa and World.
- Goal 12: An efficient, effective, and development-oriented public service and an empowered, fair, and inclusive citizenship.

3.6.1 National Development Plan (NDP) – 2030

The President appointed a National Planning Commission in May 2010 to draft a vision and plan for the country. On 9 June 2011, the Commission released a diagnostic document and elements of a vision statement. On 11 November 2011, the vision statement and the plan were released for consideration. The Commission consulted widely on the draft plan. The National Development Plan was adopted by the Cabinet in September 2012.

An approach to change

The graphic below demonstrates the close link between capabilities, opportunities, and employment on social and living conditions. It shows how leadership, active citizenry and effective government can help drive development in a socially cohesive environment.



Figure 17: National Development Plan – An approach to change

The plan focuses on the critical capabilities needed to transform the economy and society. Achieving these capabilities is not automatic, nor will they emerge if the country continues on its present trajectory. Rising levels of frustration and impatience suggest that time is of the essence: failure to act will threaten democratic gains. In particular, South Africa must find ways to urgently reduce alarming levels of youth unemployment and provide young people with broader opportunities.

Progress over the next two decades means doing things differently. Given the complexity of national development, the plan sets out six interlinked priorities:

Uniting all South Africans around a common programme to achieve prosperity and equity.



- Promoting active citizenry to strengthen development, democracy, and accountability;
- Bringing about faster economic growth, higher investment, and greater labour absorption;
- Focusing on key capabilities of people and the state;
- Building a capable and developmental state; and
- Encouraging strong leadership throughout society to work together to solve problems.

The Plan in brief

By 2030

- Eliminate income poverty Reduce the proportion of households with a monthly income below R419 per person (in 2009 prices) from 39% to zero; and
- Reduce inequality The Gini coefficient should fall from 0.69 to 0.6.

Enabling milestones

- Increase employment from 13 million in 2010 to 24 million in 2030.
- Raise per capita income from R50 000 in 2010 to R120 000 by 2030.
- Increase the share of national income in the bottom 40% from 6% to 10%.
- **Establish** a competitive base of infrastructure, human resources, and regulatory frameworks.
- Ensure that skilled, technical, professional, and managerial posts better reflect the country's racial, gender, and disability makeup.
- Broaden ownership of assets to historically disadvantaged groups.
- Increase the quality of education so that all children have at least two years of preschool education and all children in grade 3 can read and write.
- Provide affordable access to quality health care while promoting health and well-being.
- Establish effective, safe, and affordable public transport.
- Produce sufficient energy to support the industry at competitive prices, ensuring access for poor households, while reducing carbon emissions per unit of power by about one-third.
- Ensure that all South Africans have access to clean running water in their homes.
- Make high-speed broadband internet universally available at competitive prices.
- Realise a food trade surplus, with one-third produced by small-scale farmers or households.
- Ensure household food and nutrition security.
- Entrench a social security system covering all working people, with social protection for the poor and other groups in need, such as children and people with disabilities.
- Realise a developmental, capable, and ethical state that treats citizens with dignity.
- Ensure that all people live safely, with an independent and fair criminal justice system.
- Broaden social cohesion and unity while redressing the inequities of the past.
- Play a leading role in continental development, economic integration, and human rights.

3.6.2 Medium-Term Strategic Framework 2019 – 2024 (MTSF)

The MTSF is a high-level strategic document to guide the five-year implementation and monitoring of the National Development Plan (NDP) 2030. It identifies the priorities to be undertaken during the 2019 – 2024 period to put the country on a positive trajectory towards the achievement of the 2030 vision. It sets targets for the implementation of the priorities and interventions for the next five years and states the outcomes and indicators to be monitored.

The implementation of the MTSF 2019–2024 was, however, disrupted by the outbreak of the COVID-19 pandemic and the declaration of a National State of Disaster on 15 March 2020. The government had to reprioritise its plans and budgets in response to the pandemic, which has had a devastating impact on the health, social, and economic aspects of the lives of South Africans. The President launched the Economic Reconstruction and Recovery Plan (ERRP) on 15 October 2020, which sought to restore much-needed economic growth and employment. The combination of all these factors



has meant that the MTSF 2019–2024 had to be revised to include critical interventions that are part of the government's relief and recovery efforts.

The Revised MTSF 2019–2024 also prioritises government commitments to prevail over the coronavirus pandemic and to work towards recovery. These commitments are to defeat the coronavirus pandemic, accelerate our economic recovery, implement economic reforms to create sustainable jobs and drive inclusive growth, and lastly, fight corruption and strengthen the capacity of the state. These commitments are included in the revised MTSF for 2019–2024 and will provide the focus for annual and strategic plans.

The MTSF 2019 – 2024 aims to address the challenges of **unemployment**, **inequality**, and **poverty** through the three pillars of the NDP.

Figure 18: Three NDP Pillars



The priorities, which will be achieved through more focused implementation, coordination, and integration by the various levels of government, including state-owned enterprises, the private sector, and civil society, are as follows:

Priority 1: A capable, ethical, and developmental state;

Priority 2: Economic transformation and job creation;

Priority 3: Education, skills, and health;

Priority 4: Consolidating the social wage through reliable and quality basic services;

Priority 5: Spatial integration, human settlements, and local government;

Priority 6: Social cohesion and safe communities; and

Priority 7: A better Africa and world.

3.6.3 National District Development Model and One Plan

Cabinet approved the District Development Model (DDM) as an All of Government and Society Approach, providing a method by which all three spheres of government and state entities work in unison in an impact-oriented way to speed up service delivery to ensure that municipalities are properly supported and adequately resourced. The DDM is an intergovernmental approach focusing on 44 districts and 8 metropolitan spaces for more effective joint planning, budgeting, and implementation over multi-year planning and electoral cycles. Although each sphere, sector, or entity has its own distinct constitutional powers, functions, and responsibilities, they cooperate and undertake collaborative planning, budgeting, and implementation processes, converging developmental efforts at the district / metropolitan level.

The objectives of the DDM are to:

- solve the silos at a horizontal and vertical level;
- * maximise impact and align plans and resources at our disposal through the development of "One District, One Plan, and One Budget";



- narrow the distance between people and government by strengthening the coordination role and capacities at the district level;
- ensure inclusivity through gender-responsive budgeting based on the needs and aspirations of our people and communities at a local level;
- build government capacity to support municipalities;
- strengthen monitoring and evaluation at district and local levels;
- implement a balanced approach towards development between urban and rural areas;
- ensure sustainable development while accelerating initiatives to promote poverty eradication, employment, and equality; and
- exercise oversight over budgets and projects in an accountable and transparent manner.

Nationally, the DDM is expressed through the development of a One Plan. The One Plan is defined as an intergovernmental plan setting out a 25–30-year long-term strategic framework (consisting of short, medium, and long-term actions) to guide investment and delivery in each of the districts and metropolitan spaces. This plan for each space is to be jointly developed and agreed to by all three spheres of government.

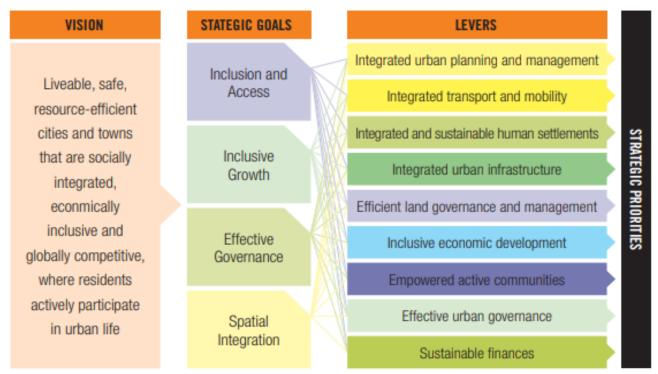
3.6.4 Integrated Urban Development Framework (IUDF)

The National Development Plan (NPD) indicated that by 2030, South Africa should observe meaningful and measurable progress in creating more functionally integrated, balanced, and vibrant urban settlements. To attain this goal, the Department of Cooperative Governance, working in collaboration with other national departments and other role-players, developed the Integrated Urban Development Framework (IUDF) to transform and restructure South Africa's urban spaces.

The IUDF aims to guide the development of **inclusive**, **resilient**, and **liveable urban settlements** while directly addressing the unique conditions and challenges facing South Africa's cities and towns.

To achieve the transformation vision, four (4) overall strategic goals were introduced:

Figure 19: UIDF Strategic Goals and Levers



Source: Integrated Urban Development Framework



The IUDF strategic goals listed above create nine policy levers. These policy levers can only be used if they are added to tools for planning municipal development, like the Spatial Development Framework (SDF) and Integrated Development Plan (IDP).

3.7 Provincial Policy Direction

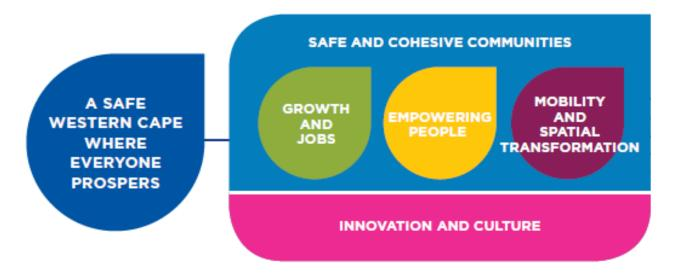
3.7.1 The Western Cape Government Provincial Strategic Plan 2019 – 2024

The Western Cape Provincial Government (WCG) committed itself, through its recently adopted Vision Inspired Priorities (VIPs), to building a values-based competent state that enables opportunity and promotes responsibility in a safer Western Cape.

The VIPs are as follows:



Figure 20: WCG: Vision Inspired Priorities (VIPs)



3.8 The Cape Winelands District Municipality (CWDM) Strategic Focus

The Cape Winelands District Municipality has set the following strategic objectives for their District:

Table 22: CWDM Strategic Objective 2022 – 2027

SOs	Strategic Objective 2022 – 2027
SO 1	Creating an environment and forging partnerships that ensure social and economic development of all communities, including the empowerment of the poor in the Cape Winelands District.
SO 2	Promoting sustainable infrastructure services and a transport system which fosters social and economic opportunities.
SO 3	Providing effective and efficient financial and strategic support services to the Cape Winelands District Municipality.



3.9 Local Policy Direction

3.9.1 Stellenbosch Municipality

The intent of the strategic goals for the 1^{st} Review of the 5^{th} Generation IDP 2022 - 2027 will remain the same as the strategic goals of the 5^{th} Generation IDP 2017 - 2022.

The table below indicates how the municipality's Strategic Focus Areas (SFAs) are aligned with national, provincial, and district plans.

Table 23: Horizontal Alignment Matrix

Strategic Focus Areas (SFAs)	Sustainable Development Goals (SDGs)	National Strategic Outcomes	Medium-Term Strategic Framework	Western Cape Provincial Government Strategic Plan	CWDM Strategic Objectives
SFA 1- Valley of Possibility	Promote sustained, inclusive, and sustainable economic growth, full and productive employment, and decent work for all (8)	Ensuring decent employment through inclusive economic growth (4)	Economic transformation and job creation (2)	Growth and Jobs (VIP 2)	Promoting sustainable infrastructure services and transport systems which foster social and economic opportunities.
SFA 2- Green and Sustainable	Take urgent action to combat climate change (13) Protect, restore, and promote sustainable use of terrestrial ecosystems, sustainably manage forests, combat desertification, and halt and reverse land degradation and halt biodiversity loss (15)	Ensuring that the environmental assets and natural resources are well protected and continually enhanced (10)	Social cohesion and safe communities (6) Spatial integration, human settlements, and local government (5)	Empowering People (VIP 3)	Creating an environment and forging partnerships that ensure the health, safety, social and economic development of all communities including the empowerment of the poor in the Cape Winelands District through economic, environmental, and social infrastructure investment.
Valley	Make cities and human settlements inclusive, safe, resilient, and sustainable(11)	Ensuring vibrant, equitable and sustainable rural communities with food security for all (7) Promoting sustainable human settlements and improved quality of household life [8]	Social cohesion and safe communities (6)	Mobility and Spatial Transformation (VIP 4)	Promoting sustainable infrastructure services and transport systems which foster social and economic opportunities.
SFA 3- Safe Valley	Promote peaceful and inclusive societies for sustainable development, provide access to justice for all and build effective, accountable, and inclusive institutions at all levels (16)	Ensuring all people in South Africa are and feel safe (3)	Social cohesion and safe communities (6)	Safe and Cohesive Communities (VIP 1)	Creating an environment and forging partnerships that ensure the health, safety, social and economic development of all communities including the empowerment of the poor in the Cape Winelands District.



Strategic Focus Areas (SFAs)	Sustainable Development Goals (SDGs)	National Strategic Outcomes	Medium-Term Strategic Framework	Western Cape Provincial Government Strategic Plan	CWDM Strategic Objectives
SFA 4- Dignified Living	Ensure inclusive and equitable quality education and promote lifelong learning opportunities for all (4) Ensure healthy lives and promote wellbeing for all at all ages (3)	Providing improved quality of basic education (1) Enabling a long, healthy life for all South Africans (2)	Education, skills, and health (3)	Growth and Jobs (VIP 2)	Creating an environment and forging partnerships that ensure the health, safety, social and economic development of all communities, including the empowerment of the poor in the Cape Winelands District.
	Build resilient infrastructure, promote inclusive and sustainable industrialisation and foster innovation (9)	Setting up an efficient, competitive, and responsive economic infrastructure network (6)	A capable, ethical, and developmental state (1)	Empowering People (VIP 3)	Promoting sustainable infrastructure services and transport systems which foster social and economic opportunities.
SFA 5- Good Governance and Compliance	Promote peaceful and inclusive societies for sustainable development, provide access to justice for all and build effective, accountable, and inclusive institutions at all levels (16)	Achieving an accountable, effective, and efficient local government system (9) Creating a better South Africa and a better and safer Africa and the world (11) Building an efficient, effective, and developmentoriented public service and an empowered fair and inclusive citizenship (12)	A capable, ethical, and developmental state (1) Education, skills, and health (3) Social cohesion and safe communities (6)	Innovation and Culture (VIP 5)	Promoting sustainable infrastructure services and transport systems which foster social and economic opportunities.
		Achieving a responsive, accountable, effective, and efficient local government system (9)	A capable, ethical, and developmental state (1)	Embed good governance and integrated service delivery through partnerships and spatial alignment (5)	To provide an effective and efficient financial and strategic support service to the Cape Winelands District Municipality.



3.10 Municipal Manager: Five–Year Plan

Table 24: Summary Results: Municipal Manager Priority IDP Deliverables 2022 - 2027

Period	2022 - 2027	2022/23	2023/24
©	Project completed	6	0
(2)	Project in progress	0	4
8	Not completed / No budget available / District Function / Provincial Function	1	0
N/A	IDP Deliverable Not Yet Measured	0	0
Total IDP Deliverabl	es es	7	4

Table 25: Municipal Manager 5-Year Plan 2022 - 2027

	<u> </u>				Project Rating	
©	Project completed.	(4)	Project in progress.	8	Not completed / No budget available / District Function / Provincial Function	

							Municipal Man	ager Five-Year Pla	ın 202	2 – 202	7										
			KPA	SFA									Targel				Prog	gress Ro	ating		
IDP Ref No	Responsible Directorate	Responsible Department	National	Municipal	Portfolio	Priority	KPI Name	Description of Unit of Measurement	Ward	5-Year Target	2022/23	2023/24	2024/25	2025/26	2026/27	2022/23	2023/24	2024/25	2025/26	2026/27	Performance Comment
ТВС	Office of the Municipal Manager	Section: Communication	NKPA 5	SFA 5	Corporate Services	Customer-Centric Approach to basic services and improve on it where needed and expand	Develop a Communication Strategy	Number of Communication Strategies developed by 30 June	WCO24	1	n/a	n/a	1	n/a	n/a	n/a	n/a	n/a	n/a	n/a	Communication Strategy to be formulated after the adoption of the Revised Communication Policy.
TBC	Directorate: Corporate Services	Department: Information Communications Technology (ICT)	NKPA 5	SFA 5	Corporate Services	E-governance (SMART CITY)	Drafting of a Smart City Framework	Number of Smart City Frameworks drafted by 31 May	WC024	1	n/a	n/a	1	n/a	n/a	n/a	n/a	n/a	n/a	n/a	Draft Smart City Framework submitted to the Director Corporate Services.
ТВС	Directorate: Infrastructure Services	Department: Waste Management	NKPA 1	SFA1	Infrastructure Services	Continues with our plan with bulk infrastructure upgrades to ensure sufficient bulk capacity – key for economic development	Establish a new cell at the Stellenbosch Landfill Site	Number of new cells established at the Stellenbosch Landfill Site by 30 June	WC024	1	n/a	1	n/a	n/a	n/a	n/a	(2)	n/a	n/a	n/a	Linked to the IWMP. The project is divided into 3 phases. Phase 1 will be completed by 30 June 2024.



Municipal Manager Five-Year Plan 2022 – 2027																					
			KPA	FΑ									Targel	1			Prog	gress R	ating		
IDP Ref No	Responsible Directorate	Responsible Department	National K	Municipal SFA	Portfolio	Priority	KPI Name	Description of Unit of Measurement	Ward	5-Year Target	2022/23	2023/24	2024/25	2025/26	2026/27	2022/23	2023/24	2024/25	2025/26	2026/27	Performance Comment
TBC	Directorate: Infrastructure Services	Department: Waste Management	NKPA 1	SFA1	Infrastructure Services	Continues with our plan with bulk infrastructure upgrades to ensure sufficient bulk capacity – key for economic development	Develop an Infrastructure Asset Register	Number of Infrastructure Asset Registers developed by 30 June	WCO24	1	n/a	n/a	n/a	n/a	1	n/a	n/a	n/a	n/a	n/a	To date, an Infrastructure Asset Management Framework has been developed and signed off by the Municipal Manager. Before considering a software system, the next step is to develop an Infrastructure Asset Management Policy.
TBC	Directorate: Infrastructure Services	Department: Roads, Transport and Storm Water (RTS)	NKPA 1	SFA 3	Infrastructure Services	Critical road infrastructure upgrades from a safety and development point of view – R45, Western by- pass, etc	Completion of the Adam Tas Link Road	Number of Adam Tas Link roads completed by 30 June	WCO24	1	n/a	n/a	n/a	1	n/a	n/a	n/a	n/a	n/a	n/a	
TBC	Directorate: Infrastructure Services	Department: Electrical Services	NKPA 1	SFA 1	Infrastructure Services	Clean, green electricity generation to ensure economic sustainability	Develop a policy to allow purchasing of electricity from the public	Number of policies were developed to allow purchasing of electricity from the public by 30 June	WCO24	1	n/a	n/a	1	n/a	n/a	n/a	n/a	n/a	n/a	n/a	The municipality is purchasing electricity from its customers in the form of credits.
TBC	Directorate: Financial Services	Department: Financial Management Services	NKPA 4	SFA 5	Financial Services	Financial viability and sustainability through long-term financial planning and prudent financial management Zero tolerance for corruption		Number of revised Capital Expenditure Frameworks (CEF) submitted to CoGTA by 30 June	WCO24	2	1	n/a	n/a	1	n/a	©	n/a	n/a	n/a	n/a	In terms of COGTA compliance, a CEF should be compiled every five (5) years. The CEF was adopted by Council in June 2023.
TBC	Directorate: Planning and Economic Development	Department: Integrated Human Settlements	NKPA 1	SFA 4	Human Settlements	Focus on social housing and Gap housing to address the plight of the backyarders and to provide dignified living	Submission of the Stellenbosch Inclusionary Housing Policy to the Council	Number of Stellenbosch Inclusionary Housing Policies submitted to Council by 31 March	WC024	1	1	n/a	n/a	n/a	n/a	©	n/a	n/a	n/a	n/a	Linked to Mayoral Outcome and Spatial Planning Outcome. Target achieved. Council adopted the Inclusionary Housing Policy on 27 June 2023.



							Municipal Mana	ıger Five-Year Plo	ın 202	22 – 202	7										
			Α	SFA									Targe	H		Progress Rating					
IDP Ref No	Responsible Directorate	Responsible Department	National KPA	Municipal SFA	Portfolio	Priority	KPI Name	Description of Unit of Measurement	Ward	5-Year Target	2022/23	2023/24	2024/25	2025/26	2026/27	2022/23	2023/24	2024/25	2025/26	2026/27	Performance Comment
TBC	Directorate: Planning and Economic Development	Department: Integrated Human Settlements	NKPA 5	SFA 4	Human Settlements	Continuing with wealth creation through the title deed programme	Transferring title deeds to approved beneficiaries	The number of title deeds transferred to approved beneficiaries by 30 June	WC024	750	150	150	150	150	150	©	\(\text{\tin}\text{\tex{\tex	n/a	n/a	n/a	Linked to Mayoral Outcome. In the 2022/23 financial year, 190 title deeds were transferred. The 5-year target has been adjusted downwards due to the challenges experienced with resolving late estates.
ТВС	Directorate: Planning and Economic Development	Development Planning	NKPA 3	SFA 1	Planning, LED and Tourism	Adam Tas Corridor is an excellent private- public partnership for sustainable urban development and inclusion	Development of an ATC Local Spatial Development Framework	Number of ATC Local Spatial Development Frameworks developed by 30 September	WCO24	1	1	n/a	n/a	n/a	n/a	©	n/a	n/a	n/a	n/a	Target achieved. Linked to Mayoral Outcome.
ТВС	Directorate: Planning and Economic Development	Development Planning	NKPA 5	SFA 1	Planning, LED and Tourism	Improve business processes in the Planning department	Compilation of an annual report on the policy / guideline / SOP needs assessment for the Department: Development Management	Number of annual reports on the policy / guideline / SOP needs assessment for the Department: Development Management, compiled by 31 March	WCO24	5	1	1	1	1	1	©	@	n/a	n/a	n/a	The target will be reported on by 31 March 2024 for the 2023/24 financial year.
ТВС	Directorate: Community and Protection Services	Department: Protection Services	NKPA 1	SFA 3	Protection Services	Implementation of a land invasion unit	Appointment of Law Enforcement Officers (Tactical Reaction Unit (TRU))	Number of Law Enforcement Officers (TRU) appointed by 30 June	WCO24	n/a	n/a	n/a	n/a	n/a	n/a	n/a	n/a	n/a	n/a	n/a	The establishment of a TRU needs to be finalised before appointments can be made.



							Municipal Mana	ıger Five-Year Pla	n 202	2 – 202	7										
			ΡΑ	SFA									Target				Prog	gress R	ating		
IDP Ref No	Responsible Directorate	Responsible Department	National KPA	Municipal SFA	Portfolio	Priority	KPI Name	Description of Unit of Measurement	Ward	5-Year Target	2022/23	2023/24	2024/25	2025/26	2026/27	2022/23	2023/24	2024/25	2025/26	2026/27	Performance Comment
TBC	Directorate: Community and Protection Services	Department: Profection Services	NKPA 1	SFA 3	Protection Services	Continuing to improve on the safer environment, through adding to our cameras and surveillance as well as supporting and creating more neighbourhood watches	Spending of the Capital Budget on CCTV cameras and equipment for the Department: Protection Services	Percentage of the Capital Budget on CCTV cameras and equipment for the Department: Protection Services by 30 June	WCO24	90%	90%	90%	90%	90%	90%	8	©	n/a	n/a	n/a	Linked to the Mayoral Outcome Actual spending was 0.22% for 2023/24 due to the tender not being finalised. 0.00% capital spending. A tender is currently being advertised. The ongoing process of expenditure on CCTV cameras as per the master plan. This will include UPS solar power for the batteries.
ТВС	Directorate: Infrastructure Services	Department: Electrical Services	NKPA 1	SFA 2	Infrastructure	Clean, green electricity generation to ensure economic sustainability	Develop an Energy Master Plan	Number of Energy Master Plans to be developed by 31 December	WCO24	1	1	n/a	n/a	n/a	n/a	©	n/a	n/a	n/a	n/a	Target achieved. The Energy Master Plan was presented to the Municipal Manager and Directors on 08 November 2022 by CSIR.



CHAPTER 4: Spatial Development Framework

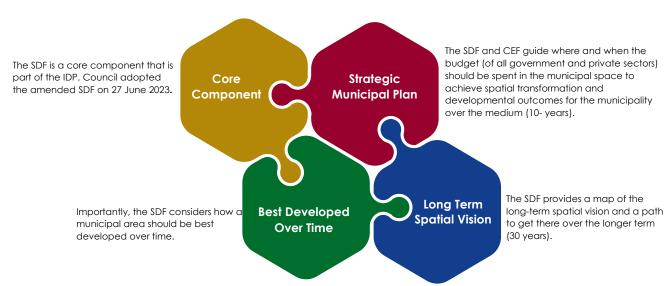
4.1 The Purpose of the Spatial Development Framework

Spatial Development Frameworks (SDFs) serve to provide strategic direction and align the efforts of all government spheres as they apply within the municipal area. The SDF serves to give a coherent spatial direction to the municipal Integrated Development Plan (IDP) and provide a planned and integrated approach to achieve the shared spatial development vision, goals, and objectives for sector plans of government over the short term (5 years) as well as over the strategically longer term (10–20 years) to achieve the desired spatial growth and development pattern of the municipality. Most importantly, the SDF outlines the municipality's spatial agenda for its service departments, ensuring that their sector plans, programmes, and projects are grounded in sound and common spatial logic.

In essence, the SDF is a spatial contract between all spheres of government as well as the private sector, which is binding and must assist in integrating, coordinating, aligning, and expressing development efforts. It should be actively supported through the specific arrangement of prioritising, mobilising, sequencing, and implementing investment in priority spatial structuring areas to achieve the legislated development principles of sustainable development. Therefore, the SDF and the Capital Expenditure Framework (CEF) indicate where and how the municipality intends to channel public investment, influence, and other resources at its disposal. In broad terms, this includes where infrastructure and public facility investment will be prioritised, where private sector partners will be sought in development, and how the municipality will view development applications through its spatial planning and land use management system.

4.2 The relationship between the IDP and SDF

Figure 21: Relationship: IDP and SDF



At its core, SDFs deal with the art and science of shaping places at different scales (or areas of influence, from large regions to municipal jurisdictions or neighbourhood precincts). The SDF aims to:

- Enable a long-term spatial vision for the future of regions and places to be best developed over time that is based on evidence, local distinctiveness, and community-derived objectives;
- * Translate this vision into a set of strategic municipal planning, policies, priorities, programmes,



- and land allocations, together with the public-sector resources (budget) to deliver them;
- Create a framework for private investment and regeneration that promotes economic, environmental, and social well-being for a specific region or area, i.e., the Adam Tas Corridor Local Areas Spatial Development Framework and Development Guidelines (October 2022); and
- Coordinate and deliver the public-sector components of this vision with other agencies and processes to ensure implementation through its CEF (medium-term) and IDP (short-term).

In the case of Stellenbosch Municipality, the SDF, CEF, and IDP must answer the following questions: "How is Stellenbosch going to develop over the next ten to thirty years? What kind of development will take place, where will it take place, and who will be responsible for what aspect of the development?"

4.3 The Legislative Framework of Municipal SDFs

With the enactment of the Spatial Planning and Land Use Management Act, 2013 (Act No. 16 of 2013) (SPLUMA), a new planning regime was introduced in South Africa. The coherent legislative system has been designed to spatially transform the country in its democratic era. In broad terms, SPLUMA differentiates between two components of the planning system:

- \$ Spatial Development Frameworks; and
- † The Land Use Management System (LUMS).

Section 12(1) of SPLUMA sets out general provisions that apply to the preparation of all scales of SDFs. These provisions require that all SDFs must:

- Interpret and represent the spatial development vision of the responsible sphere of government and competent authority;
- Be informed by a long-term spatial development vision;
- Represent the integration and trade-off of all relevant sector policies and plans;
- Guide planning and development decisions across all sectors of government;
- Guide a provincial department or municipality in taking any decision or exercising any discretion in terms of this Act or any other law relating to spatial planning and land use management systems;
- Contribute to a coherent, planned approach to spatial development in the national, provincial, and municipal spheres;
- Provide clear and accessible information to the public and private sectors and provide direction for investment purposes;
- Include previously disadvantaged areas, areas under traditional leadership, rural areas, informal settlements, slums, and land holdings of state-owned enterprises and government agencies, and address their inclusion and integration into the spatial, economic, social, and environmental objectives of the relevant sphere;
- Address historical spatial imbalances in development;
- Identify the long-term risks of spatial patterns of growth and development and the policies and strategies necessary to mitigate those risks;
- Provide direction for strategic developments, and infrastructure investment;
- Promote efficient, sustainable, and planned investments by all sectors;
- Indicate priority areas for investment in land development;
- Promote a rational and predictable land development environment to create trust and stimulate investment;
- † Take cognisance of any environmental management instrument adopted by the relevant environmental management authority;
- Give effect to national legislation and policies on mineral resources and sustainable utilisation and protection of agricultural resources; and



Consider and, where necessary, incorporate the outcomes of substantial public engagement, including direct participation in the process through public meetings, public exhibitions, public debates and discourses in the media, and any other forum or mechanisms that promote such direct involvement.

Chapter 2 of SPLUMA sets out the development principles that must guide the preparation, adoption, and implementation of any SDF, policy, or by-law concerning spatial planning and the development or use of land. The table below summarises the five SPLUMA principles and what they mean.

Table 26: SPLUMA and Development Principles

Principle	and Development Principles Meaning
Spatial justice	Past spatial and other development imbalances must be redressed through improved access to and use of land. SDFs (and associated policies) must address the inclusion of persons and areas that were previously excluded, with an emphasis on informal settlements, and areas characterised by widespread poverty and deprivation. Spatial planning mechanisms, including zoning scheme by-laws, must incorporate provisions that enable redress in access to land by disadvantaged communities and persons. Land use management systems must include all areas of a municipality and specifically include provisions that are flexible and appropriate for the management of disadvantaged areas and informal settlements. Land development procedures must include provisions that accommodate access to secure tenure and the incremental upgrading of informal areas. In considering an application, a Municipal Planning Tribunal may not impede or restrict the exercise of its discretion solely because the value of land or property is affected by the outcome of the application.
Spatial sustainability	 Promote land development that is within the fiscal, institutional, and administrative means of government. Give special consideration to the protection of prime and unique agricultural land. Uphold the consistency of land use measures under environmental management instruments. Promote and stimulate the effective and equitable functioning of land markets. Consider all current and future costs to all parties for the provision of infrastructure and social services in land developments. Promote land development in sustainable locations, limit urban sprawl, and result in viable communities.
Efficiency	 Land development must optimise the use of existing resources and infrastructure. Decision-making procedures must be designed to minimise negative financial, social, economic, or environmental impacts. Development application procedures must be efficient and streamlined, and timeframes must be adhered to by all parties.
Spatial resilience	The flexibility of spatial plans, policies, and land use management systems is necessary to ensure sustainable livelihoods in communities most likely to suffer the impacts of economic and environmental shocks.
Good administration	 All spheres of government must ensure an integrated approach to land use and land development, guided by spatial planning and land use management systems. All government departments must provide their sector inputs and comply with any other prescribed requirements during the preparation or amendment of SDFs. The requirements of any law relating to land development and land use must be met timeously. Transparent processes of public participation are incorporated into the preparation and amendment of spatial plans, policies, land use schemes, and development applications to allow all parties to provide input on matters affecting them. Policies, legislation, and procedures must be set up to inform and empower members of the public.

At the municipal sphere of government, aligned with SPLUMA, and the Western Cape Land Use Planning Act, 2014 (Act No. 3 of 2014) (LUPA), the Stellenbosch Municipal Land Use Planning By-law (dated 9 June 2023) further outlines minimum standards for SDFs, both in the preparation process and content. In support of SPLUMA, the Department of Rural Development and Land Reform (now known as the Department of Agriculture, Land Reform, and Rural Development) prepared a detailed process and content entitled "Guidelines for the Development of Provincial, Regional and Municipal Spatial Development Frameworks and Precinct Plans." The Stellenbosch Municipality follows these legislative frameworks and guidelines in its work on the municipal and local SDFs, which is subject to an extensive review every five years, with less comprehensive reviews annually.



4.4 Stellenbosch Municipality's work on its SDF, Review and Proposed Amendments

The Council approved the commencement of the proposed amendment to the Municipal Spatial Development Framework, 2019 due to the following pertinent factors:

- The review of the MSDF highlighted the need for minor amendments to the MSDF to incorporate previous Council resolutions to ensure continued strategic support and guidance from an integrated spatial and financial planning perspective.
- The proposed amendment process of the MSDF was initiated through Council decisions and actions as part of the implementation framework of the MSDF and other strategic / master planning documents, which include the Housing Pipeline, the Integrated Waste Management Plan, and the Capital Expenditure Framework.

In essence, the amendment process of the MSDF was initiated to achieve strategic, spatial, and financial alignment and to enable the coordination of policies within the municipality. Following the integrative spatial and financial planning approach helps to avoid duplication of efforts and ensure maximum positive impact from the investment of resources.

Accordingly, the review and amendment process of the MSDF was initiated and approved by the Council in November 2021. The amendment was included in the Integrated Development Plan (IDP) and Budget Process Plan for 2022-2027 and the revised SDF/IDP/Budget Time Schedule for 2022/2023. The Council also supported and approved the process as stipulated in terms of Section 11(b) of LUPA; Section 3(1)(b) of the MPBL for amending the MSDF. Therefore, Council approved the establishment of a municipal project steering committee (PSC) and the publication of the proposed amended MSDF for a sixty-day period for public commenting to all organs of the state and the public. The standard operating procedure for the amendment of the MSDF without an Intergovernmental Steering Committee (ISC), as contained in the WCG: DEA&DP Circular, was used as a guideline, and the steps were recorded in the IDP and Budget Time Schedule / Process Plan (as referenced above) in terms of Section 28 of the MSA.

In preparing the review and amendment of the MSDF, previous studies, new and updated policy documents, and plans have been considered and continue to form the basis of the MSDF, 2019 and its subsequent proposed and adopted amendment (27 June 2023). The methodology comprised primary and secondary data collection and intensive consultation with local, national, and provincial government actors as well as the communities. The collected data were triangulated with a desktop review of multiple literature sources, including academic sources. A set of spatial analyses were conducted from regional, municipal, and neighbourhood scales to define the major challenges and opportunities to inform the implementation plans (including the CEF). These socio-economic, spatial profiles, and spatial demand quantification were initiated during the CEF process in 2021 and updated in the 2023/24 document with specific consideration for the adoption of the catalytic projects as approved in the ATC LASDF (2022). These profiles and spatial outcomes were reviewed and validated with the strategic assessment and primary actors in the project. The profiles inform and confirm the status quo of the MSDF in 2019 and the spatial transformation vision and targets reflected in the spatial strategies of the MSDF.

In the drafting of the proposed draft amended MSDF, some of the sections of the MSDF, 2019 were found not necessary to be updated due to no changes being noted since the adoption of the MSDF (2020) and its subsequent reviews (2022/23). The sections listed below were updated to reflect the current status quo:

- Part 1: Introduction, which reflects the approach and actions of the amendment to the MSDF process.
- Part 2: Legislative and Policy Context (partially updated) to reflect the updated 5th Generation IDP 2022-2027.



- Part 5: Plans and Settlement Proposals (partially updated) to reflect the corrected Tables 20 and 28 as adopted by Council on 25 May 2022.
- Part 7: Capital Expenditure Framework as updated and adopted by the Council on 31 March 2021. Currently, the CEF is being updated as a result of the approval and implementation of the catalytic project, Adam Tas Corridor, and the new updated and adopted CEF (which is a core component of the SDF) will be attached in Appendix G.
- Appendix F: Reviewed Housing Pipeline was updated and adopted by the Council on 25 May 2022. The yearly review and update will be attached to the first draft amended MSDF in Appendix F for public participation.

In addition to the abovementioned process, the public was also invited to submit any development proposals for consideration in September 2022. Submissions received consisted of strategic catalytic and infrastructure projects committed to by the Council in previous decisions and sector planning policies, as well as a few private sector development representations for urban edge amendments. These proposals were considered by the Planning Steering Committee (PSC), consisting of the Municipal Manager, Chief Financial Officer, and Directors and Senior Managers of municipal departments – Corporate Services (specifically IDP); Planning and Economic Development; Infrastructure Services; and Community and Protection Services. The MSDF Project Steering Committee (PSC) considered and made recommendations on the proposals that were incorporated within the first amended MSDF. These recommendations and the first draft amended MSDF were presented to the Council, and they were supported at the 12th Council Meeting dated 29 March 2023, and the amended MSDF was accordingly advertised for public comment for a period of sixty (60) days.

During this second round of public participation, general comments were received from various interested and affected parties, including property owners requesting amendments to the urban edges. These proposals for the amendment of the urban edge were submitted during the comment period for the proposed draft amended MSDF during April - May 2023 and accordingly, they were not submitted timeously for consideration as part of the amended MSDF, inclusive of the amendment and review of the CEF. Although the proposals were submitted outside of the timeframe, they were captured and considered using the principles of the MSDF, spatial alignment criteria applicable within the CEF, and a high-level strategic environmental assessment using applicable policies (i.e., SEMF, Heritage Inventory, Biodiversity Spatial Plan) and spatial datasets normally associated with these policies. The aforementioned criteria were broadly used to ascertain if, in terms of adopted and approved municipal spatial policies, a form of compliance, conformance, and / or deviation was found between the proposals and policy. The outcome of the preliminary analysis demonstrated that the proposals currently deviate from the Council policy and principles, and accordingly, the recommendations that these proposals should not be recommended were supported by a Council Meeting dated 27 June 2023. It is also important to note that, should these proposals be considered, they will have a material impact on the spatial strategies of the MSDF as well as the spatial targeting of the capital expenditure framework. Accordingly, both documents will have to procedurally follow another amendment process as prescribed by the applicable legislation.

The sections below provide an overview of the spatial challenges, opportunities, strategies, and programmes as reflected in the SDF over the longer term. The spatial challenges and opportunities identified in the SDF

The Stellenbosch Municipality's SDF attempts to address the spatial dimensions of varied challenges, documented in this IDP and numerous studies and documents produced to date, dealing with spatial and non-spatial matters.

Framed as a question, the key challenge revolves around how to achieve, through managing the spatial distribution and form of development—primarily land use activities and associated structures, both new and existing—shared and inclusive growth, increased access to opportunities (particularly for disadvantaged citizens), improved sustainability by minimising ecological footprints, and



maintenance of the unique sense of place of the settlements and surrounding lands that constitute the municipality.

In addressing these challenges, the SDF has two tasks. The first relates to how activities should be organised and accommodated in space to best address challenges. The second is to guide how other sectors, services, or functional areas should adjust their focus and work to support the recommended organisation and accommodation of activities in space.

Without re-stating the varied challenges of the municipality outlined in full in the IDP and sector documents, the table below lists specific spatial challenges addressed by the SDF, following the broad themes contained in the SDF Guidelines.

Table 27: Spatial Challenges

Theme	Spatial Challenges
Biophysical context	 The degradation of key ecological assets and the loss of productive agricultural land have been ongoing. The condition of the river systems within the municipality has deteriorated. Climate change is likely to have a significant impact on the natural resource base of the municipal area, which will include a reduction in water, increased temperatures, increased fire risks, and increased incidences of extreme weather events. This in turn will impact agricultural production, scenic landscapes, the liveability of urban areas, and the ability to provide basic services such as water and sewerage treatment.
Socio-economic context	The population in the municipality will continue to grow above the average provincial rate, and urbanisation rates will increase with settlements absorbing the bulk of growth. The ability of the economy to absorb growth, particularly concerning job creation, is concerning. The informal sector will continue to provide livelihoods to a significant proportion of residents. The growing youthful population, large student population, and seasonal influx of labour are likely to increase the municipality's dependency ratio, in addition to a smaller base from which the municipality can collect revenue to provide services and opportunities that will improve the lives of the poor. Inequality in the municipal area, and particularly in historic towns such as Stellenbosch and Franschhoek, remains significant, and current development patterns are not addressing the issue. Crime rates remain high, and the market response, i.e., private security provision for those who can afford it, is likely to exacerbate inequality. Upgrading and providing basic services and housing will remain the focus of the municipality, including other government agencies, for the foreseeable future. The focus on these priority areas can lead to foregoing investment in other areas that would likely have more socio-economic spin-offs and result in improved place-making. The municipality's inability to provide basic services (e.g., refuse removal) leads to dumping, environmental degradation, and resulting health-related problems.
Built environment context	Infrastructure backlogs – especially in poor areas – and essential municipal infrastructure require significant investment and maintenance. This applies to all basic services (electricity, water supply, wastewater management, and solid waste disposal). The need for housing and shelter – both for the lower-income groups and those with employment – has not been adequately met. The existing housing pipeline will not meet the needs of those requiring state assistance, and little is built that is affordable to ordinary workers. A pattern of intermittent land invasions and associated responsive basic infrastructure provision, as well as the daily inward commuting of ordinary workers and students, is likely to continue. Property and land are inordinately expensive in the municipality, locking out both the poor and lower / middle-income workers from the property market. Without significant intervention in the property market, this situation is likely to worsen. Inequality in the municipality is particularly evident in the structure of settlements, with low-density development accommodating the wealthy, while the poor are accommodated in high-density, poor-quality peripheral areas. Significant numbers of people live in informal shelters. Many new developments reinforce a pattern of low overall densities and are located in peripheral areas, entrenching dependency on private transport, amongst other inefficiencies. The new high-density development mostly focuses on the student market, and target groups using private vehicles. Numerous heritage resources located within the settlements are assets of immense value. Many of these, are underutilised and have the potential to become vehicles for innovative development that can contribute to creating a more inclusive economy. The existing industrial / manufacturing operations and land holdings in the centre of Stellenbosch town impede large-scale restructuring of the settlement. The planned move of Distell – occupying large tracts of strategic land in Stellenbosch town –



Theme	Spatial Challenges
	Transport planning practice at the provincial level has maintained a regional mobility lens with the bulk of planning effort and funding allocated to road infrastructure rehabilitation and expansions that provide for and respond to demand-side growth, largely attributed to unconstrained low occupancy private vehicles at the cost of local mobility. Too little focus is placed on progressively improving the efficiency of the use of existing road space through shifting modes and altering travel patterns. This regional mobility and growth approach's focus has very high financial, economic, social, and environmental costs, as it is unsustainable and exclusionary for most of the population. The regional focus on private vehicle growth has an adverse consequence for managing transport at the localised level where trips are generated. The provision of public transport, non-motorised modes, and travel demand management programmes is generally considered a local municipal function and not a core responsibility or competency of the provincial government. Given the extent of transport issues in the municipality, the municipality has limited institutional capacity and funding for the management of transport issues. As a result, sustainable transport approaches have been extensively overlooked in favour of traditional engineering solutions. The municipality continuously updates the online housing demand database and associated mobile applications to provide a valuable source for planning and delivery.
Institutional context	 The limited capital budget of the municipality, given the extent and depth of community needs. Limited funds to address critical issues, especially those related to infrastructure augmentation and maintenance, place the municipality in a tenuous position to reverse backlogs or negative trends in shelter or infrastructure needs. Private sector investment is not structured to contribute to the long-term maintenance of common assets or address the developmental needs of the municipal area. The growth in rates of income will largely be used to maintain existing infrastructure and services and will likely not focus on new productive investments. The limited professional resources of the municipality, specifically concerning the rigorous and dedicated full-time management of large-scale projects. Sector planning remains fragmented, and most developments follow a business-as-usual pattern.

4.5 The Spatial Proposals of the SDF

4.5.1 Spatial development 20 -year vision statement

In line with the SM's vision as the "valley of opportunity and innovation" (as contained in the IDP), the vision for spatial development and management is described as follows:

"We envisage a municipal area even more special than it is today; a place of natural beauty, rich in the way it preserves and exposes elements of history and culture, its produce from the land, the quality of its institutions, and the mindfulness and innovations of its people.

It is a future Stellenbosch municipal area that remains familiar; it has retained what differentiates the municipality from other places, its landscapes, historic buildings and settlement patterns, and the specialness of its institutions. It is resilient; it has adapted to the needs of today without losing what is special from the past. It is inclusive; it has accommodated the needs of citizens from all walks of life without fear. It is diverse and therefore productive. Adapting to new needs, and accommodating new people, it becomes the stage for new expressions of culture, new businesses, and new ways of doing.

In form, it comprises a set of compact settlements, large and small, surrounded by natural and productive landscapes, and linked using public transport. Internally, settlements are relatively dense, cyclable and walkable. Each portrays a unique character, closely linked to its surrounding landscape, the reach and extent of its public institutions, and the capacity and opportunity of its infrastructure. Each provides for a range of citizens from all walks of life, with significant choice in place of residence."

4.5.2 Strategic Focus and Spatial Alignment between the IDP and SDF

The table below illustrates how work on the SDF relates – in terms of its focus and contribution – to achieving the five municipal strategic focus areas as contained in the IDP.



Table 28: IDP Strategic Focus Areas and the SDF

IDP Strategic Focus Area	Related concerns of the SDF	SDF Strategic Direction
SFA1: Valley of Possibility	The way settlements, nature, and agriculture are spatially developed and managed to enhance individual and collective livelihood opportunities and enterprise development and overcome inequity and exclusion.	 Containment of settlements to protect nature / agricultural areas and enable public and nonmotorised transport and movement. A focus on public and non-motorised transport and movement.
SFA2: Green and Sustainable Valley	The way settlements, nature, and agricultural areas are spatially developed and managed to maintain and enhance natural resources and ensure a future balance between human settlement and its use of natural resources and opportunities.	Protection of natural areas, agricultural areas, and river corridors.
SFA3: Safe Valley	The way settlements, nature, and agricultural areas are spatially developed and managed to ensure individual and collective safety in living, in movement, at work, in institutions, and play.	Denser settlements with diverse activity to ensure surveillance.
SFA4: Dignified Living	The way settlements, nature, and agricultural areas are spatially developed and managed to ensure equal access to shelter, facilities, and services, notwithstanding material wealth, age, gender, or physical ability.	A specific focus is on the needs of "ordinary" citizens, who experience limited access to opportunity because of restricted material resources.
SFA5: Good Governance and Compliance	The way settlements, nature, and agricultural areas are spatially developed and managed to ensure individual and collective participation – based on accessible information and open processes – in matters related to spatial planning and land use management.	Presenting information, including opportunities and choices, in a manner that assists its internalisation by all.

4.5.3 Spatial Proposals and Structuring elements of the SDF

The conceptual framework extracted from the SDF shows the expression of the seven key principles, which include:

Maintain and grow the assets of Stellenbosch's natural environment and farming areas

- The spatial policies that relate to this principle, focus on protective actions, also called urban management.
- The intent is to protect and expand priority conservation areas, establish ecological linkages, and preserve high-potential agricultural land within the municipality.
- Resist the subdivision of viable agricultural land, unless it forms part of a new balanced, integrated, and inclusive settlement supportive of the SDF objectives (including settlement hierarchy), and rural guidelines.
- Support compatible and sustainable rural activities outside the urban edge (including tourism) if these activities are of a nature and form appropriate in a rural context, generate positive socioeconomic returns, and do not compromise the environment, agricultural sustainability, or the ability of the municipality to deliver on its mandate.

Respect, preserve, and grow our cultural heritage

- The spatial policies that relate to this principle, focus on protective actions around specific spatial elements, e.g., scenic landscapes, scenic routes, and special places of arrival, while also focusing on improving the landscape and public amenities associated with these cultural assets.
- The intent is to preserve significant cultural and historic assets within the municipality and to grow the opportunity for new or emerging forms of cultural expression through expanding the use of cultural assets or supporting new uses for areas or structures of historic value.
- As far as possible, protect cultural landscape assets including undeveloped ridgelines, view corridors, scenic routes, and vistas from development.



Direct growth to areas of lesser natural and cultural significance as well as movement opportunity

- The spatial policies that relate to this principle, focus on protective actions around specific spatial elements e.g. maintaining the urban edge and following the defined settlement hierarchy.
- In addition to the abovementioned, spatial policies are directed at urban restructuring and spatial transformation (also referred to as change and new development actions) and include, informal settlement upgrading; residential densification and infill development; mixed land use and improved economic opportunity; improved access and mobility; improved access to community facilities; and improved landscaping and public amenities.

The spatial policies are spatially targeted in priority development areas and include Baden Powell Adam Tas-R304 corridor for growth and new development; Stellenbosch town and Klapmuts.

- The spatial policies that relate to this principle focus on protective actions around specific spatial elements, e.g., maintaining the urban edge and following the defined settlement hierarchy. In clarifying and respecting the different roles and potentials for settlements within the municipality, the natural and cultural assets are protected while ensuring that the capacity of existing infrastructure can accommodate change and growth.
- The spatial policies that are directed at urban restructuring and spatial transformation within the hierarchy of settlements focus on new growth and development primarily in larger settlements (as referenced in principle 3 above), to:
 - a) Minimise associated impacts on the environment, agricultural land, and natural resources.
 - b) Maximise the livelihood opportunity (also referred to as quality of life) by building on the availability of existing public facilities and commercial opportunities.
 - c) Maximise the sustainability of new facilities and commercial opportunities.
 - d) Enable the provision of infrastructure most efficiently and cost-effectively.
 - e) Minimise the need for inter-settlement movement.
 - f) Maximise opportunity for and use of non-motorised and public transport.
 - g) Minimise growth in smaller settlements where opportunity is limited while improving access to local services and facilities (required daily).
 - h) Maintain and enhance the unique historic, cultural, and settlement characteristics of different settlements.

Clarify and respect the roles and functions of different elements of the movement structure

- The spatial policies that are directed at urban restructuring and spatial transformation within the hierarchy of settlements ensure a balanced approach to transport in the municipality that appropriately serves regional mobility needs and local-level accessibility improvements.
- The spatial policies actively promote compact, dense, mixed-use development, which reduces and promotes non-motorised and public transport.

Ensure balanced, sustainable communities

- The spatial policies that are directed at urban restructuring and spatial transformation within the hierarchy of settlements (including maintaining the urban edge) work towards and maintain, for each settlement, a compact urban form and structure to achieve better efficiency in service delivery and resource use, the viability of non-motorised and public transport, and facilitate inclusion, integration, and entrepreneurship development.
- Adopting a conservative view towards the extension of existing urban edges over the SDF period.
- Actively support infill development and adaptive reuse of existing structures.
- Support increased densities in new, infill, and redevelopment projects.



- Rationalise space standards especially for social facilities and release surplus land for other uses, specifically housing.
- Support the general upgrading and transformation of existing informal settlements.
- Expand housing opportunities for a broader range of groups including lower-income groups and students – particularly in settlements forming part of the Baden Powell-Adam Tas-R304 corridor.
- Provide and maintain a system of accessible social facilities, integrated with public space and non-motorised transport (NMT) routes.
- Provide and maintain an urban open space / public space system integrated with public transport / NMT, social facilities, and linked to natural assets.
- Ensure work and commercial opportunities are accessible through public transport and NMT to all communities and provide opportunities to emerging and small entrepreneurs.
- Ensure that all settlements are balanced and sustainable, providing for different groups, maintaining minimal development footprints, ensuring walkability, and so on.

Focus collective energy on a few catalytic areas that offer extensive opportunity and address present risk

The spatial policies focus on major development efforts concerning new mixed-use, industrial, and residential developments, and significant changes in access and mobility are spatially targeted in the Adam Tas Corridor (Stellenbosch town) and Klapmuts.

City of Cape
City of Cape
Town

The eworlersidoof

The eworlersidoof

City of Cape
Town

The eworlersidoof

The eworlersidoof

City of Cape
Town

The eworlersidoof

The eworlersidoof

The eworlersidoof

City of Cape
Town

The eworlersidoof

The eworlersidoof

City of Cape
Town

The eworlersidoof

Figure 22: Consolidated Concept for the Municipal Area (Approved November 2019 and 27 June 2023)

4.6 SDF and CEF Implementation Frameworks

The SPLUMA guidelines require, as part of the SDF, a high-level implementation framework setting out the required measures that will support the adoption of the SDF proposals while aligning the capital



investment and budgeting processes moving forward. The SDF, and CEF Implementation Framework comprise the following sections:

- A proposed settlement hierarchy to inform and guide the investment rationale (linked to plans and settlement proposals);
- Priority development areas and themes;
- A policy framework (linked to strategies);
- Guidelines, studies, and information supporting the policies;
- Implications for sector planning and specific development themes, including:
 - Environmental and rural area management
 - Movement;
 - Housing; and
 - Local economic development;
- Land use management guidelines and regulations;
- Implications for inter-municipal planning;
- Catalytic initiatives;
- Further planning work;
- Institutional arrangements;
- Checklists in support of decision-making;
- A municipal leadership and advocacy agenda related to spatial development and management;
- Capital Expenditure Framework; and
- Monitoring and review.

4.6.1 Settlement hierarchy, priority development areas and themes

In terms of the SDF concept, prioritisation of development – at a broad level – is done through two main spatial structuring elements. The first is spatial and targeted at significant future growth in functional and priority development areas. The second is sectoral or thematic, focused on the kind of development to be prioritised.

The functional and priority development areas are categorised into urban and rural nodes and are depicted in the figure below, with the detailed description provided in the table:

The spatial areas for priority development over the SDF planning period are:

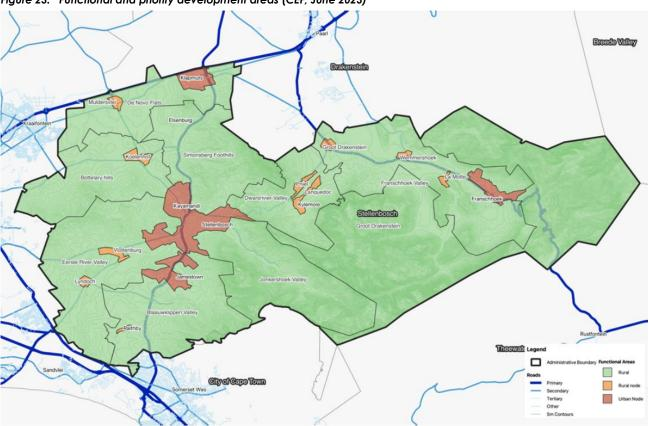
- \$ Stellenbosch Town;
- Klapmuts; and
- Franschhoek (maintenance).

In terms of sectoral or thematic focus, the spatial development priority in all settlements should be to:

- Upgrade the servicing and transformation of informal settlements;
- Provide housing for lower-income groups in well-located areas (specifically through infill of vacant and underutilised land or redevelopment of existing building footprints);
- Expand and improve public and NMT routes;
- Improve public and community facilities and places (e.g., through clustering, framing them with infill development to improve edges and surveillance, prioritising landscaping, and so on); and
- Expand the recognition, restoration, and exposure of historically and culturally significant precincts and places (both in the form and use of precincts and places).



Figure 23: Functional and priority development areas (CEF, June 2023)



The proposed settlement hierarchy for SM, supporting the spatial plan and proposals for the settlement, is A significant centre comprising extensive education, commercial, and government services with a reach both locally and beyond the borders of the municipality, tourism attractions, places of residence, and associated community facilities outlined in the table below.

Table 29: Proposed settlement hierarchy for the Stellenbosch Municipality

Settlement	Role	Development and Land Use Management Focus		
Primary urban settlements				
Stellenbosch town	A significant centre comprising extensive education, commercial and government services with a reach both locally and beyond the borders of the municipality, tourism attractions, places of residence, and associated community facilities.	 Broadening of residential opportunities for lower-income groups, students, and the lower to middle housing market segments. Upgrade of informal settlements. Retention of university functions in the town. Enablement of the Adam Tas Corridor. Sensitive residential infill and compaction. Drive to establish "balanced" precincts. Public transport development, travel demand management, parking controls, and NMT improvements. 		
Klapmuts	Focus on economic development (using a favourable location for manufacturing, logistics, and warehousing enterprises) and associated residential opportunities.	 Support for the development of RE / Farm 736 as a lever to economic development utilising a favourable location for manufacturing, logistics, and warehousing enterprises. Balanced housing provision in Klapmuts South is focused on those who can benefit from employment provision through unlocking Klapmuts North. Establishing the Klapmuts town centre. NMT improvements. 		
Franschhoek	Secondary service centre, significant tourist destination, and place of residence.	 Upgrade of informal settlements. NMT improvements. Sensitive infill within the urban edge provides inclusive housing and extended commercial opportunity (also for small and emerging entrepreneurs). Retention of historic character. 		
	Secon	ndary urban settlements		



Settlement	Role	Development and Land Use Management Focus
La Motte	Contained rural settlement.	 Diversification of existing activities to curtail the need for movement. Sensitive location of diversified uses closer to the R45. Limited further housing development.
Wemmershoek	Contained rural settlement.	Possible extension of residential opportunity linked to re-use of the saw-mill site and local employment opportunity.
Groot Drakenstein	Contained rural settlement.	Accommodation of sensitive private and public sector initiatives offering expanded livelihood (including tourism) and residential opportunities.
Dwars River Valley	Contained historic rural settlements.	Accommodation of sensitive private and public sector initiatives offering expanded livelihood (including tourism) and residential opportunities.
Jonkershoek	Contained, but a dispersed collection of institutional, recreational, and residential uses.	Potential future consolidated, inclusive settlement linked to rail / bus.
Muldersvlei	Contained rural settlement.	Potential future consolidated, inclusive settlement linked to rail / bus.
Koelenhof	Contained rural settlement.	Potential future consolidated, inclusive settlement linked to rail / bus.
Vlottenburg	Contained rural settlement.	Gradual expansion of a unique development model based on sustainable living and education.
Lynedoch	Contained village and institutional clusters.	Containment and limited expansion of existing offerings.
Spier	Contained tourism and cultural centre.	Protection of unique historic settlement structure and form.
Raithby	Contained historic rural settlement.	Potential future consolidated, inclusive settlement linked to rail/ bus.

Over the longer term, Muldersvlei / Koelenhof, and Vlottenburg / Lynedoch along the Baden Powell-Adam Tas-R304 could accommodate more growth and be established as inclusive settlements offering a range of opportunities. However, much work needs to be done to ensure the appropriate make-up of these settlements (including each providing opportunity for a range of income groups) and integration with the corridor in terms of public transport. They are therefore not prioritised for significant development over the SDF period. Should significant development be enabled in these areas now, it is likely to be focused on private vehicular use and higher-income groups (in gated developments) and will in all probability reduce the potential of initiatives to transform Stellenbosch town and Klapmuts.

The focus on Stellenbosch town and Klapmuts does not exclude all development efforts in Franschhoek and the smaller settlements. Rather, it is argued that these settlements should not accommodate significant growth, as the pre-conditions for accommodating such growth do not exist to the same extent as in Stellenbosch town and Klapmuts.

What should be emphasised in Franschhoek, and smaller settlements is improving conditions for existing residents and natural growth within the context of retaining what is uniquely special in each (from the perspective of history, settlement structure and form, relationship with nature and agriculture, and so on).

4.6.2 Policy Framework

The table below sets out specific spatial policies to support the SDF concept and settlement plans. In using the policy framework, it is important to note that one specific policy or guideline should not be highlighted or used exclusively to support a specific initiative. Rather, each policy supports the other; each "frames" the other. Thus, initiatives or proposals should be evaluated in terms of the policy framework as a whole.

Further, the successful implementation of spatial policies and guidelines is often dependent on



related, supportive, non-spatial policies. This implies policy alignment across municipal functional areas and services.

The table also includes specific work guidelines that begin to frame the work to be undertaken or continued in support of proposed policies.

Table 30: Specific work guidelines

No.	Strategy	Spatial Policy	Non-Spatial, Supportive Policy	Work Guidelines
1.	Maintain and grow the assets of SM's natural environment.	 As far as possible, protect and expand priority conservation areas, establish ecological linkages, and preserve high-potential agricultural land within the municipality. Resist the subdivision of viable agricultural land unless it forms part of a new balanced, integrated, and inclusive settlement supportive of the SDF objectives, an agri-village in line with provincial policy for the settlement of farmworkers, or the formalisation of the "urban" component of existing forestry settlements (for example, Jonkershoek and La Motte). Support compatible and sustainable rural activities outside the urban edge (including tourism) if these activities are of a nature and form appropriate in a rural context, generate positive socio-economic returns, and do not compromise the environment, agricultural sustainability, or the ability of the municipality to deliver on its mandate. 	 Proactively maintain and upgrade municipal infrastructure services to limit / mitigate the risk to ecological services. Support initiatives to protect water resources, rehabilitate degraded aquatic systems, retrofit or implement water demand management systems, and mainstream water conservation. Support energy diversification and energy efficiency initiatives to enable a transition to a low-carbon, sustainable energy future. Support initiatives to extend public access to natural assets without compromising the integrity of natural areas or ecological services. Support initiatives by the private sector to extend environmental stewardship. Assist in initiatives to diversify, strengthen, and open up new opportunities and jobs in the rural economy, including the identification of strategically located land for land reform purposes. Support initiatives to utilise municipal-owned agricultural land for small-scale agriculture, forge partnerships with nongovernmental or public benefit organisations to assume management responsibilities for commonages and provide basic agricultural services to commonages. 	 Prepare and implement management plans for municipal nature reserves and other ecological assets. Prepare and implement invasive species control plans for municipal properties. Prepare and implement initiatives for the rehabilitation of rivers and wetlands in urban areas. Develop resource-efficient strategies for all municipal services and land and building development (e.g., compulsory green energy installations in building development, greywater circulation, sustainable urban drainage, etc.). Utilise and contribute to municipal and provincial mapping and planning initiatives that inform landuse decision-making supportive of ecological integrity, secure natural resources, and protect agricultural land of high value. Delineate and manage urban edges and watercourse setbacks in a manner that diverts urban growth pressures away from important natural and agricultural assets. Apply biodiversity offsets in cases where development in areas of endangered and irreplaceable biodiversity cannot be avoided. Actively engage with adjoining municipalities and provincial governments to ensure that the integrity of SM's natural environment is maintained (specifically regarding land use management in adjoining municipal areas).



No.	Strategy	Spatial Policy	Non-Spatial, Supportive Policy	Work Guidelines
2.	Respect, preserve and grow the cultural heritage of SM.	 Preserve significant cultural and historic assets within the municipality and grow the opportunity for new or emerging forms of cultural expression through expanding the use of existing cultural assets or supporting new uses for areas or structures of historic value. As far as possible, protect cultural landscape assets – including undeveloped ridgelines, view corridors, scenic routes, and vistas – from development. Support alternative uses for historic structures and places that will enable their preservation (subject to adherence to the general SDF strategy and policies). 	 Support the transfer of municipal assets of cultural and historic value to organisations geared to manage these assets sustainably in the interest of the broader community. Manage heritage places and structures in terms of the recommendations of municipal heritage studies. 	 Maintain and utilise municipal and intergovernmental evaluation and mapping initiatives to inform land-use decision-making supportive of cultural integrity and secure historic places and structures. Actively engage – continuously – with adjoining municipalities and the provincial government to ensure that the integrity of SM's heritage is maintained (specifically regarding land use management in adjoining municipal areas).
3.	Direct significant growth or new development in SM to areas: Not identified as having the most critical natural or cultural significance. Where the most opportunity exists in existing infrastructure investment, whether reconfigured, augmented, or expanded.	 Prioritise the targeted settlements on the Baden Powell-Adam Tas-R304 corridor for growth / new development. Over the SDF period, focus on Stellenbosch town and Klapmuts to accommodate significant new growth. 	 Align the policy and planning of all municipal services to support accommodating significant growth and new development as proposed in specific areas. Progressively utilise the municipality's significant asset of land as a resource to direct major growth or new development to areas not identified as of the most critical natural or cultural significance. Allocate municipal funds for land acquisition in areas identified as most suitable for growth or new development (specifically for development as lower-income housing). 	 Together with the WCG, undertake inter-service investigations to determine the exact location, size, nature, and form of new settlement areas to accommodate new growth. Develop specific framework planning, land use management, infrastructure, financial, and urban design provisions, and directives to ensure the optimal development of identified settlement areas to accommodate new growth.
4.	Clarify and respect the different roles and potentials of settlements in SM and maintain the identity of each.	Ensure that each settlement – large and small – remains a distinct entity, surrounded by natural open space and agricultural land. Maintain a clear hierarchy of settlements that (in general terms) focuses on new growth and development in larger settlements to: Minimise associated impacts on the environment, agricultural land, and natural resources. Maximise livelihood opportunities by building on the availability of existing public facilities and	 Align the policy and planning of all municipal services to support the proposed settlement hierarchy and development / management approach. Reinforce the role of Stellenbosch town as a regional service and tourism centre focused on higher-order educational, health, government, and commercial uses, as well as unique historic assets. Reinforce the role of Klapmuts as a potential regional logistics / warehousing / manufacturing hub - with associated residential opportunity - based on its location at the intersection of the N1 and regional north / south movement routes. 	 Support the re-location of land extensive manufacturing, logistics, and warehousing enterprises from Stellenbosch town to Klapmuts. Maintain the nature and form of small rural settlements while enabling small changes towards improving livelihood opportunities.



No.	Strategy	Spatial Policy	Non-Spatial, Supportive Policy	Work Guidelines
		commercial opportunities. Maximise the sustainability of new facilities and commercial opportunities. Enable the provision of infrastructure most efficiently and cost- effectively. Minimise the need for inter-settlement movement. Maximise the opportunity for and use of non-motorised and public transport. Minimise growth in smaller settlements where opportunity is limited while improving access to local services and facilities (required daily). Maintain and enhance the unique historic, cultural, and settlement characteristics of different settlements.	Maintain Franschhoek as a centre for tourism and culture with limited growth potential.	
5.	Ensure a balanced approach to transport in SM, that appropriately serves regional mobility needs and local-level accessibility improvements.	Actively promote compact, dense, mixeduse development that reduces car dependence and enables and promotes the use of public and NMT.	 Shift municipal resources to include a greater focus on nonmotorised, shared vehicle travel, and public transport solutions. Establish measures to ensure that there is an inter-service agreement on the settlement hierarchy, settlement roles, associated functions, modes of transport to be carried out, and the development / management approach to be followed concerning different sections of the municipal movement network. Work with the provincial and national governments to affirm the proposed categorisation of movement forms, and associated infrastructure and management needs in Stellenbosch. Proactively seek management of travel demand among key stakeholders in SM in such a manner that significantly higher passenger volumes are gradually achieved from existing transport infrastructure. Proactively allocate resources to improve NMT in the municipal area. Strengthen the role played by rail-based public transport, including advocating for a new, lighter, frequent rail service on the Eerste River / Klapmuts rail line as the backbone of transport movement along the Baden Powell-Adam Tas-R304 corridor. 	 Assess future transport development / improvements concerning the impact on the complete settlement system. Guard against needed / required vehicular routes of necessity resulting in the development of undeveloped land traversed by the route.



No.	Strategy	Spatial Policy	Non-Spatial, Supportive Policy	Work Guidelines
	Develop all settlements as balanced, inclusive, appropriately serviced, communities, negotiable	 Work towards and maintain – for each settlement in the municipality – a compact form and structure to achieve better efficiency in service delivery and resource use, the viability of public and NMT, and facilitate inclusion, integration, and entrepreneurship development. Adopt a conservative view towards the extension of existing urban edges over the SDF period. Actively support infill development and the adaptive reuse of existing structures. Support increased densities in new, infill, and redevelopment projects. Rationalise space standards – especially for social facilities – and release surplus land for other uses, specifically housing. 	 Proactively drive transport demand management programmes (specifically in and around Stellenbosch town) to curtail private vehicle use. Shift more transport resources to the development and operation of effective public transport services and the comprehensive provision of NMT. 	 Review the delineation of restructuring zones to support the mSDF objectives. Support development that emphasises public transport / NMT as opposed to private vehicular use. Integrate spatial planning, transport planning (emphasis on public and NMT), and social facility planning. Move away from self-reinforcing conditions for development in terms of car parking minimum standards, and ensure the active participation and collaboration between landowner, developer, and municipality towards the provision of alternatives to car use. Actively engage – continuously – with adjoining municipalities and provincial government to ensure that the integrity of SM's settlements as contained, and balanced communities is maintained (specifically about land use management in adjoining municipal areas).
6.		Support the general upgrading and transformation of existing informal settlements.	 Prioritise basic residential services for poor households, specifically in informal settlements and backyard dwellings, and a minimum level of basic services for marginalised rural settlements. Resist existing informal settlements as the only viable settlement option for poor households by supporting the identification and servicing of alternative areas for settlement. Ensure that asset management best practices are followed to maintain existing infrastructure investments and prevent greater replacement costs in the future. Reinforce basic service delivery with good-quality urban management to support household and economic asset development. 	 Put in place an intergovernmental portfolio of land (existing and earmarked for purchase), an agreed land preparation programme, and a release strategy, for publicly assisted, lowerincome housing (including the BNG, FLISP, social / rental, and GAP markets). Identify alternative settlement locations for poor households, over and above existing informal settlements. To assist the municipality in housing provision, and support initiatives to house farmworkers on farms (in a manner that secures tenure).
		Expand housing opportunities for a broader range of groups – including lower-income groups and students – particularly in settlements forming part of the Baden Powell-Adam Tas-R304 corridor.	The planning of infrastructure and social facilities should accommodate the likelihood of back-yarding and its contribution to livelihood strategies.	 Develop an inclusionary housing policy and guidelines. Prioritise infill housing opportunities on public land for the BNG, FLISP, social / rental, and GAP markets. Where possible, proactively plan for back-yarding opportunities in lower-income housing projects. Actively support the development of student



No.	Strategy	Spatial Policy	Non-Spatial, Supportive Policy	Work Guidelines
		Provide and maintain a system of accessible social facilities, integrated with public space and public and NMT routes. Provide and maintain an urban open space / public space system integrated with public transport / NMT, social facilities, and linked to natural assets (e.g., river corridors).	 Reinforce social facilities with good quality urban management to ensure service excellence and sustainability. Focus on fewer but better social facilities. Prioritise open / public space development in poor and denser neighbourhoods of the municipality. Reinforce open / public space with good quality urban management to ensure use and safety. 	housing in Stellenbosch town. Cluster social facilities. Locate facilities in association with public space and public and NMT routes. Ensure that the edges between building development and open spaces promote activity and passive surveillance.
		Ensure work and commercial opportunities are accessible through public and NMT to all communities and provide opportunities for emerging and small entrepreneurs.		 Avoid large retail malls and office parks in peripheral locations reliant on private vehicular access, which detract from the viability of established commercial and work areas and lock out small entrepreneurs.
7.	Actively seek conditions to enable the private and community sectors to align their resources and initiatives with the SDF principles and proposals.	Conscious of public resource constraints, actively seek and support private and community sector partnerships to expand livelihood opportunities, settlement opportunities for ordinary citizens, and the national imperative to expand participation in the economy.	Develop an incentive package to support private and community sector partnerships in achieving the SDF principles and proposals.	Enable private and community sector participation by making known the municipality's spatial principles and intent in user-friendly communique and guidelines. Require private landowners in key areas to plan and coordinate development collectively (beyond individual property boundaries and interests) to ensure appropriate infrastructure arrangements, the provision of inclusionary housing, public facilities, and so on.
8.	Focus major development energy in SM on a few catalytic development areas that offer extensive, inclusive opportunities.	Focus major development effort in SM on: • Unlocking development in Klapmuts North. • The Adam Tas Corridor (in Stellenbosch Town).	 Communicate municipal objectives and principles – across functional areas and services – for development and urban management in catalytic areas. Seek landowner, provincial government, and national government support to develop catalytic areas in the best public interest. Support the establishment of institutional arrangements solely dedicated to enabling the development of catalytic areas and proceed with work to detail the broader plan and activity programme. Align municipal infrastructure and social services planning to support development in catalytic areas. Use municipal and governmentowned land assets to support development in catalytic areas. 	 Ensure that catalytic areas are developed as inclusive, appropriately serviced communities, negotiable through NMT, and exhibit a positive relationship with surrounding nature and agricultural land. Prepare land use management measures to enable development in catalytic areas. Define catalytic areas as "restructuring" or other special-measure areas to enable benefit from national and provincial support and incentives.



4.7 Catalytic Initiatives - Adam Tas Corridor (ATC) Local Areas Spatial Development Framework, Development Guidelines (October 2022) and overlay zone (March 2023)

Large industrial spaces, including land that was formerly home to Cape Sawmills and Distell facilities, make up the most strategically located land in Stellenbosch town. A significant proportion of these have been vacated or will be vacated in the foreseeable future in response to changes in the operating context of manufacturing enterprises. Thoughtful redevelopment of these spaces – at scale – can contribute meaningfully to meeting existing challenges and SDF objectives.

In simple terms, the concept is to launch a process of re-imagining and re-purposing the land around Adam Tas Road within Stellenbosch town to enable the maximum potential of this space. This will entail the redevelopment of the Adam Tas Corridor, which includes the area stretching along the R310 and R44 along the foot of Papegaaiberg, from the disused Cape Sawmills site to the west of Kayamandi and Cloetesville along the northern part of this corridor.

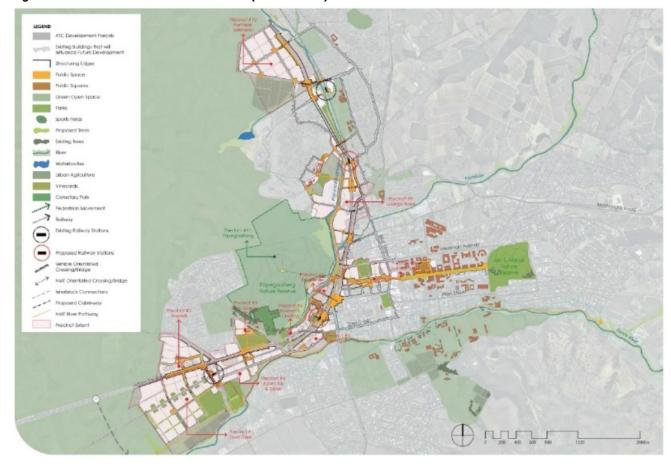


Figure 24: Adam Tas Corridor Local Areas SDF (October 2022)

It forms the western edge of the town but is not well integrated with the rest of Stellenbosch, largely because of the barrier / severance effect of the R44 and the railway line. Much of the area was historically used for light industrial and manufacturing purposes. It includes the disused Sawmill site, the government-owned Droë Dyke area, Distell's Adam Tas facility, Oude Libertas, various Remgro property assets, Bosman's Crossing, the rail station, the Bergkelder complex, the Van der Stel sports complex, the George Blake Road area, and parts of Kayamandi and Cloetesville. Under-utilised and disused land in the area measures more than 300ha.

Conceptually, a linear new district within Stellenbosch is envisaged adjacent to and straddling (in places) Adam Tas Road, the R44, and the railway line. Overall, development should be residentially led with a strong mixed-use basis and high density and should favour non-motorised ("NMT") access to the centre of Stellenbosch Town. It is estimated that the Adam Tas Corridor, through a preliminary



development conceptual framework, will produce approximately 3 million square metres of bulk within a 293-hectare area, with 69% earmarked for residential usage.

A central movement system (with an emphasis on public transport and NMT) forms the spine of the area and is linked to adjacent districts south and west of the corridor. The corridor retains west-east and north-south vehicular movement (both destined for Stellenbosch town and through movement), as well as the rail line. Remote parking facilities will enable ease of access within the corridor concept, with passengers transferring via public transport, cycling, and walking to reach destinations within the town of Stellenbosch.

The corridor is not envisaged as homogenous along its length, with uses and built forms responding to existing conditions and its relationship with surrounding areas. Conceptually, three (3) areas could be defined, each linked through a sub-district.

- Grow Stellenbosch town and accommodate existing demand in a manner that prevents sprawl and creates conditions for efficient, creative living and working;
- Stimulate and act as a catalyst for the development of improved public transport and NMT;
- Rethink and reconstruct infrastructure, particularly the movement system, including the possible partial grade separation of east-west and north-south movement systems, in turn integrating the east and west of town and releasing land for development;
- Integrate Kayamandi and Stellenbosch town seamlessly;
- Shift the new development focus to the west of town, with the Die Braak and Rhenish complex forming the centre and seam between the new west and east of Stellenbosch town;
- Investigating options for alternative parking provision initiatives in and around the town while the corridor provides for and promotes a greater focus on NMT;
- Accommodate uses that meet urgent needs, specifically higher density housing and university expansion, while also assisting in establishing a compact, less sprawling town, public transport, and NMT; and
- Increases land value east of the R44 and in the area between Kayamandi and the Bergkelder complex.

Along the corridor as a whole – depending on local conditions – significant re-use of existing buildings is envisaged. This is seen as a fundamental prerequisite for diversity, in-built character, and activity (as re-purpose offers the opportunity for a great variety of spaces). Aspects of the industrial history of the area should remain visible. A range of housing typologies accommodates different income groups and family types.

Redevelopment, in terms of the concept, offers the opportunity to:

- Re-imagine the future use of the land encompassed in the ATC;
- Grow Stellenbosch town and accommodate existing demand in a manner that prevents sprawl and creates conditions for efficient, creative living and working;
- Stimulate and act as a catalyst for the development of improved public transport and NMT;
- Reconstruct infrastructure, and particularly the movement system, including the possible partial grade separation of east-west and north-south movement systems, in turn, integrating the east and west of town and releasing land for development;
- Integrate Kayamandi and Stellenbosch town seamlessly;
- Shift new development focus to the west of town, with Die Braak and Rhenish complexes forming the centre and seam between the new west and east of Stellenbosch town;
- Investigate options for alternative parking provision initiatives in and around the town while the corridor provides for and promotes a greater focus on non-motorised transport; and
- Accommodate uses that meet urgent needs, specifically higher density housing and university expansion, as well as assisting in establishing a compact, less sprawling town, public transport, and NMT.



Existing manufacturing businesses can gradually relocate to the north, closer to the N1 logistics corridor (as Distell has planned for their operations).

A Local Spatial Development Framework ("LSDF") for the Adam Tas Corridor as well as comprehensive development guidelines were formally approved by the Council in October 2022 and will be used as the enabling planning framework to realise the implementation of the Adam Tas Corridor over the next 3–20 years. This LSDF includes an implementation framework that will guide the following:

- Most appropriate land use strategy;
- Action Areas / Catalytic Projects;
- Framework for Investment; and
- Other enabling interventions.

Following the implementation framework, the overlay zone for the Adam Tas Corridor has been approved (24 May 2023) and has been included as a special zone in the Stellenbosch Municipality Zoning Scheme Bylaw, 2023 (17 November 2023). The purpose of the overlay zone is to award the zoning rights envisaged by the Adam Tas Corridor LSDF to the individual land portions, together with the conditions applicable to each property, for the landowner to take up these rights.

Institutional arrangements are critical and include all spheres of government, private stakeholder involvement, and established partnerships. It would include a broad agreement between landowners and the municipality to pursue the corridor development concepts. The landowners collective and the municipality entered into a Memorandum of Understanding (MOU) confirming the spatial vision and implementation of the ATC LASDF. The Council approved the MOU in August 2022.

To assist Stellenbosch Municipality in coordinating the implementation of the Adam Tas Corridor LSDF and development guidelines, a project management unit (PMU) needs to be established. The purpose of the project management unit (PMU) is to coordinate, plan, and assist with the implementation of development along the corridor. The PMU will be formed on an equal basis between the municipality and the private sector involved with the Adam Tas corridor. The purpose of the PMU is to provide additional capacity and expertise to manage and implement the vision of the Adam Tas corridor. The establishment of the unit is currently being investigated and will be set up by 30 June 2024. The Council appointed the Economic Development Partnership (EDP) to help the municipality set up the PMU and Steering Committee.

Considering the capital infrastructure investment requirements for the ATC, the municipality and the landowners collectively agreed on the phasing of the corridor over the next 10 years. Over the short term (1–5 years), the first phase of the ATC was agreed to be Precincts 2–6, and a portion of Precinct 10, while the planning and infrastructure demand quantification for the rest of the precincts are considered in the CEF's capital expenditure programme (2023) and the capital infrastructure investment portfolio. The amendment of the CEF as part of the MSDF, 2023, and the review (2024) enable the municipality to strategically plan based on an understanding of the projects that are necessary to meet the needs of the municipality, including ensuring the allocation of resources is financially sustainable while also achieving the goals of the municipality.

4.7.1 Development of Klapmuts

The Greater Cape Metro Regional Spatial Implementation Framework (GCMRSIF) contains very specific policy directives related to Klapmuts, aimed at addressing pressing sub-regional and local space economy issues. Key policy objectives include:

- Using infrastructure assets (e.g., key movement routes) as "drivers" of economic development and job creation;
- Recognition that existing infrastructure in the area (i.e., N1, R101, R44, and the Paarl-Bellville railway line and station) dictates the location of certain transport, modal change, or break-of-



- bulk land uses:
- Recognition of the Klapmuts area as a significant new regional economic node within the metropolitan area and spatial target for developing a "consolidated platform for the export of processed agri-food products (e.g., inland packaging and containerisation port)" and "an intermunicipal growth management priority";
- The consolidation of and support for existing and emerging regional economic nodes as they offer the best prospects to generate jobs and stimulate innovation;
- † The clustering of economic infrastructure and facilities along public transport routes;
- Maintaining valuable agricultural and natural assets; and
- Providing work opportunities in proximity to living areas.

There is no doubt that Klapmuts is a potentially significant centre for economic activity and residence within the metropolitan region and SM, as it is located on the N1 transport corridor, which carries 93% of metropolitan freight traffic. To date, the settlement is characterised by residential use and limited commercial and work-related activity.

Public sector resource constraints have prevented the infrastructure investment required to enable and unlock the full potential of the area for private sector economic development, as envisaged in the GCM RSIF.

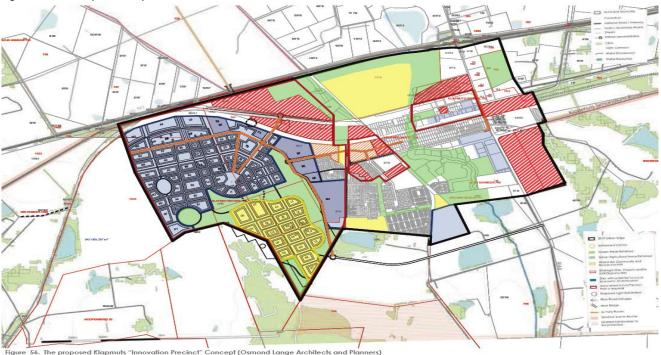
The decision by Distell Limited to relocate to and consolidate its operations in Klapmuts is critical to the more balanced development of the settlement. Distell Limited proposes to develop a beverage production, bottling, warehousing, and distribution facility on Paarl Farm 736/RE, located north of the N1, consolidating certain existing cellars, processing plants, and distribution centres in the Greater Cape Town area. The farm measures some 200 ha in extent. The beverage production, bottling, warehousing, and distribution facility will take up approximately 53 ha.

The project proposal includes commercial and mixed-use development on the remainder of the site, which is not environmentally sensitive, to provide opportunities for both Distell's suppliers to co-locate and for other business development in the Klapmuts North area. The site does not have municipal services, and the proposed development will therefore require the installation of bulk service infrastructure, including water, wastewater treatment, stormwater electricity, and internal roads.

Significant progress has been made in planning for an "Innovation Precinct" or "Smart City" district west of but contiguous to Klapmuts south. This includes a land agreement with the University of Stellenbosch to possibly establish university-related activities in this area. The urban edge has been adjusted in recognition of the opportunity associated with this initiative (see the figure below for the concept of the development framework).







Several issues require specific care in managing the development of Klapmuts over the short to medium term.

- The first is speculative applications for land use change on the back of the proposed Distell development. Already, a draft local plan prepared by DM has indicated very extensive development east of Farm 736/RE. Distell will not fund the extensive infrastructure required to unlock development here, and arguably, land use change to the east of Farm 736/RE could detract from the opportunity inherent in Farm 736/RE;
- The second is the linkages between Klapmuts north and south, specifically along Groenfontein Road, and a possible NMT crossing over the N1, linking residential areas south of the N1 directly with Farm 736/RE. Without these linkages, residents to the south of the N1 will not be able to benefit from the opportunities enabled north of the N1; and
- The third is a speculative higher-income residential development in the Klapmuts area, based on the area's regional vehicular accessibility. Higher-income development is not a problem in and of itself, but ideally, it should not be in the form of low-density gated communities.

Given that management of Klapmuts is split between DM and SM (respectively responsible for the area north and south of the N1), special arrangements will be required to ensure that the settlement as a whole develops responsibly in a manner that ensures thoughtful prioritisation, infrastructure investment, and opportunity for a range of income groups.

Arguably, recent LSDF planning work commissioned by DM for the area east of Farm 736/RE begins to illustrate the problem of insufficiently coordinated planning. The LSDF envisages a very significant extent of development for Klapmuts North. Specifically, in terms of a 20-year growth trajectory, commercial office development of 912 354m² is envisaged, commercial retail development of 187 839m², and general light industrial development of 370 120m². Several issues emerge:

Firstly, the realism of these land use projections within the context of the regional economy is questioned. To Illustrate:

Considering the envisaged commercial office allocation, it is noted that Cape Town CBD currently has some 940 000m² of office space, Sandton in Gauteng is larger at over 1,2m m² of commercial office space, Midrand at some 640 000m², and Century City (some 20 years in the making) at some 340 000m²;



- Concerning commercial retail space, it is noted that more of this use is envisaged for Klapmuts North than Century City's current 140 000m²;
- While 370 120m² is provided for general light industrial development, the proposed Distell distribution centre alone will comprise 125 000m², and many new logistic centres recently completed in the Kraaifontein / Brackenfell area range in size between 45 000m² and 120 000m². The master plan prepared as part of the acquisition process of Farm 736/RE foresees a significantly lighter industrial floor area than the 370 120m² indicated in the LSDF.

Secondly, these land use allocations need to be viewed against the policy context, which sees Klapmuts as a regional freight / logistics hub – with a focus on job creation – and establishing a balanced community. It would appear that the LSDF over-emphasises commercial office and retail development, "exploiting" the areas' access to regional vehicular routes, and private vehicular access, at the expense of job creation at scale – and establishing a regional light industrial hub – serving an existing poorer community in proximity to a freight movement corridor.

Thirdly, it is maintained that the infrastructure service requirements – and affordability – of the projected land use allocations are understated. For example, it is known that any development north of the N1 over and above the proposed Distell distribution centre of 125 000m² will involve very costly reconfiguration and augmentation of intersections with the N1. It would be irresponsible to create expectations around land use without these associated requirements being resolved to a fair degree of detail.

Finally, Farm 736/RE is remarkably unique; comprising some of the least valuable agricultural lands within the Paarl / Stellenbosch area. It would appear that the LSDF, given the development process for Farm 736/RE, assumes that adjacent land to the east, of higher agricultural value, should also be developed.

4.7.2 Alternative rail service along the Baden Powell Drive-Adam Tas-R304 corridor

As indicated above, it is critical, both for the Adam Tas Corridor and the broader Baden Powell-Adam Tas-R304 development corridor, to explore the feasibility of introducing a more frequent and reliable rail service along the Eerste River-Stellenbosch-Muldersvlei-Klapmuts rail line. The aim should be to have a more frequent passenger service along the corridor, connecting larger and smaller settlements. Lighter rail stock – possibly in the form of a "tram" system has been suggested - offering the advantage of safe at grade crossing of the rail line and other modes of transport, in turn, enabling "lighter" infrastructure support for settlement development and concomitant cost savings. Alternatively, the viability of regular bus service along this route should be explored. The SM should commence engagements with PRASA in this regard.

As argued elsewhere in this document, Stellenbosch town and Klapmuts should be the focus of significant settlement growth. It is here, by settlement location concerning broader regional networks and existing opportunities within settlements, that the needs of most people can be met, in a compact settlement form while protecting the municipality's natural and agricultural assets.

Over the longer term, Muldersvlei / Koelenhof and Vlottenburg along the Baden Powell-Adam Tas-R304 corridor could accommodate more growth and be established as inclusive settlements offering a range of opportunities. However, much work needs to be done to ensure the appropriate make-up of these settlements (including each providing opportunity for a range of income groups) and integration with the corridor in terms of public transport.

The smaller settlements are therefore not prioritised for significant development over the SDF period. Should significant development be enabled in these areas now, it is likely to be focused on private vehicular use and higher-income groups and will in all probability reduce the potential of initiatives to transform Stellenbosch town and Klapmuts.



4.8 Institutional Arrangements

The SM has dedicated staff resources for spatial planning, land use management, and environmental management organised as the Planning and Economic Development Directorate. Work occurs within the framework set by annually approved Service Delivery and Budget Implementation Plans (aligned with the IDP), decision-making processes and procedures set by the Council, and a suite of legislation and regulations guiding spatial planning, land use management, and environmental management (including SPLUMA, LUPA, and the National Environmental Management Act, 1998 (Act No. 107 of 1998)).

The Planning and Economic Development Directorate will facilitate the implementation of the SDF in terms of institutional alignment, including:

- The extent to which the main argument and strategies of the SDF are incorporated into the Capital Expenditure Framework, annual reports, annual IDP reviews, future municipal IDPs, and so on;
- The annual review of the SDF is part of the IDP review process.
- The extent to which the main argument and strategies of the SDF inform sector planning and resource allocation;
- The extent to which the main argument and strategies of the SDF inform land use management decision-making;
- Alignment with and progress in implementing the municipality's Human Settlement Plan and Comprehensive Integrated Transport Plan; and
- The mutual responsiveness of the SDF and national, provincial, and regional plans, programmes, and actions (including the extent to which SDF implementation can benefit from national and provincial programmes and funding).

Over and above the institutional arrangements in place, it appears that two aspects require specific focus in support of the SDF.

4.8.1 Inter-municipal planning

The first relates to inter-municipal planning. As indicated elsewhere in the SDF, SM (and other adjoining municipalities) appear to be experiencing increasing challenges related to development pressure in Cape Town. This pressure is of different kinds. The first is pressure on the agricultural edges of Stellenbosch through residential expansion within Cape Town. The second is migration to SM (whether in the form of corporate decentralisation, or both higher and lower-income home seekers), leading to pressure on available resources, service capacity, and land within and around the settlements of SM. While municipal planners do liaise on matters of common concern, there appears to be a need for greater high-level agreement on spatial planning for "both sides" of municipal boundaries. The spatial implications of pressure related to migration to SM could be managed locally, should there be an agreement to redevelop existing settlement footprints rather than enabling further greenfield development (as a general rule). However, the municipality's increased resource needs to accommodate new growth – a non-spatial issue – should be acknowledged and addressed.

4.8.2 Private Sector Joint Planning

The second relates to joint planning and action resourced by the private sector, increasingly needed for several reasons:

- The municipal human and financial resource base are simply too small to achieve the vision of the SDF or implement associated strategies and plans;
- Many matters critical to implementing the SDF fall outside the direct control or core business of the municipality. For example, the municipality does not necessarily own the land associated with projects critical to achieving SDF objectives;



- It is increasingly evident that individual landowners are finding it difficult to develop to make the most of what they have – individually. Specifically, the transport and movement implications of individual proposals require strong and dedicated integration;
- Individual landowners do not necessarily control the extent of land required to undertake inclusive development, focusing on opportunities for a range of income groups. Inclusive development often requires cross-subsidisation, in turn, enabled by larger land parcels and development yields; and
- The municipality's focus is often and understandably so on the "immediate", or shorter-term challenges. Much of what is needed to implement the SDF or catalytic projects requires a longer-term view, a committed focus on one challenge, and cushioning from the daily and considerable demands of municipal management.

Partnerships are needed, with different agencies and individuals working in concert with the municipality to implement agreed objectives. Further, partnerships are required between individual corporations and owners of the land. The Adam Tas corridor is a prime example: making the most of the disused sawmill site, Bergkelder complex, Van der Stel complex, Die Braak and Rhenish complex – in a manner which contributes to agreed objectives for developing Stellenbosch town – is only possible if various landowners, the municipality, the university, and investors work together, including undertaking joint planning, the "pooling" of land resources, sharing of professional costs, infrastructure investment, and so on. The municipality simply does not have the resources – and is overburdened with varied demands in different locations – to lead the work and investment involved.

4.8.3 Further Planning Work

As indicated above, over the longer term, Muldersvlei / Koelenhof, and Vlottenburg along the Baden Powell-Adam Tas-R304 corridor could accommodate more growth and be established as inclusive settlements offering a range of opportunities. However, these settlements are not prioritised for development at this stage. Critical pre-conditions for significant development include:

- The measures required to ensure that settlements provide for a range of housing types and income groups (in a balanced manner);
- Establishing regular public transport services between settlements, including services between the expanded smaller settlements and Stellenbosch town; and
- Understanding to what extent settlements can provide local employment and, in this way, minimising the need for transport to other settlements.

4.8.4 Other local planning initiatives

Ideally, each of the settlements in SM should have an LSDF, applying the principles of the SDF in more detail. The position and function of settlements in the SM settlement hierarchy should determine the priority for LSDFs. The municipality aims to procure the services of a service provider to compile a series of local community investment plans in the form of local spatial development frameworks over the next three years for ten of the priority nodes (both urban and rural). The aim is to compile localised planning and development outcomes that need to address the following:

- Spatial and design frameworks, plans, and strategies;
- Economic development intervention business plans;
- Social service delivery plans and interventions; and
- Innovative and interactive engagement and public participation processes.

In addition to the aforementioned, a number of precinct plans for specific areas as identified in the MSDF have been completed and are in the process of being finalised by initiatives driven by the municipality and private property owners. The Rhenish Complex and Surroundings Precinct Plan was initiated by the municipality and adopted by the Council on 29 November 2023. The precinct plan



includes an urban design framework that aims to guide the future utilisation, preservation, and development of the study area with a specific view to unlocking the potential of the area, which plays an important role as a key site of cultural and heritage significance.

The Franschhoek Development Framework contained in the MSDF further identified an area in Groendal for "strategic sites, projects, and / or infill opportunities", and the development of a precinct plan. A spatial and urban design framework for a specific area within the strategic site has been commissioned by the landowners of Klein La Provence. In the drafting of the proposed spatial and urban design framework, the municipality required that the precinct plan consider the relationship of the site to its broader context and setting while also being replicable across similar contexts. The precinct plan is currently being finalised and will be public participated in due course.

4.8.5 Checklists in Support of Decision-Making

To further assist in aligning day-to-day land use and building development management decision-making and detailed planning – public and private – with the SDF, it is proposed that a "checklist" of questions be employed.

If the initiators of development proposals, applicants, officials, and decision-makers all, in general terms, address the same questions in the conceptualisation, assessment, and decision-making related to proposals, a common, shared "culture" could be established where key tenets of the SDF are considered and followed continuously.

Although focused on the location, nature, and form of activities in space, the checklist incorporates questions addressing issues beyond space, including matters of resource management, finance, institutional sustainability, and so on.

It is not envisaged that the checklist be followed slavishly in considering every development proposal. Yet, its use is important in ensuring that relevant issues are addressed and discussed to enable decision-making in line with the SDF and broader provincial and national planning policies. If, in assessing a proposal or project, posing a question results in a negative answer, the proposal probably requires very careful consideration, further work, or change.

The checklist should not be viewed as static. Rather, it should be reviewed periodically and in parallel with the SDF review – perhaps under the leadership of the Municipal Planning Tribunal and with input from all stakeholders – to reflect the municipal spatial planning agenda and challenges.

It is proposed that the questions – together with the SPLUMA principles, and the key SDF strategies and policies, be packaged in an easy-to-use and accessible form to facilitate wide usage.

4.8.6 Partnerships

Arguably, the municipal budget is simply too small to achieve the vision of the SDFs or implement associated strategies and plans. Also, many matters critical to implementing the SDF, fall outside the direct control or core business of the municipality. For example, the municipality does not necessarily own the land associated with projects critical to achieving SDF objectives.

Even if the municipal budget is increased ten-fold, or its staff resources are significantly enhanced, it would still not have the control to do what is needed to drive critical projects. The municipality's focus is often – and understandably so – on the "immediate," or the shorter-term challenges. Much of what is needed requires a longer-term view, a committed focus on one challenge, and cushioning from the daily and considerable demands of municipal management.

Partnerships are needed, with different agencies and individuals working in concert with the municipality to implement agreed-upon objectives. Further, partnerships are required between individual corporations and owners of the land. It is increasingly evident that individual landowners are finding it increasingly difficult to develop and make the most of what they have – individually.



Specifically, the transport and movement implications of individual proposals require strong and dedicated integration. The Adam Tas corridor is a prime example: making the most of the disused sawmill site, Bergkelder complex, Van der Stel complex, Die Braak and Rhenish complex – in a manner that contributes to agreed objectives for developing Stellenbosch town – is only possible if various landowners, the municipality, the university, and investors work together, including undertaking joint planning, the "pooling" of land resources, sharing of professional costs, infrastructure investment, and so on.

The municipality simply does not have the resources – and is overburdened with varied demands in different locations – to lead the work and investment involved.

There appears to be an opportunity to establish a new partnership with businesses, on the side of the municipality to drive major integrated projects, specifically the Adam Tas Corridor. Fortunately, Stellenbosch has established (private sector) institutions with an astounding track record of achieving urban development / management objectives (e.g., Historiese Huise). Their work can be expanded to assist in meeting new challenges, in partnership with the municipality.

A formal Memorandum of Agreement exists between Stellenbosch municipality and the Stellenbosch Heritage Foundation to host the Heritage Inventory on the GIS system and to give free public access to the system until such a time that the municipality can do so. A tender was advertised in January 2024 for the updating of the Heritage Inventory on the GIS system and to assist Stellenbosch municipality to undertake heritage assessments in areas under severe development pressure.

To strengthen the ability of the Directorate: Planning and Economic Development to manage development taking place within the Franschhoek and Stellenbosch historical cores and along the scenic routes in the rural landscape, the Council appointed an advisory committee to evaluate, consider, and make recommendations to the directorate with respect to new developments and alterations to the existing built environment. This committee consists of registered architects and experts in the field of cultural and historic environments.

The municipality owns several significant historical properties in Stellenbosch that require proper maintenance and appropriate uses that should support and enhance the tourism sector. To assist the municipality in managing these assists, the Council is in the process of outsourcing the responsibility to maintain, manage, and lease some of the buildings to Historiese Huise of South Africa. His partnership will ensure the proper maintenance of historical landmarks and appropriate use that will ensure public access, and the support of the tourism sector will be obtained.



CHAPTER 5: Performance Summary of **Generation IDP 2022 – 2027**

5.1 Introduction

The performance reporting on the IDP deliverables for the period 2022 – 2027 of the 5th Generation IDP 2022 - 2027 covers the period from 01 July 2022 to 30 June 2027.

The reporting focuses on the implementation of the Municipal Manager, Mayoral, Mayoral Portfolio, and Sector Plans priorities encapsulated throughout the various sections in the IDP document, and the format reflects the IDP deliverables per priority area. The IDP deliverables were revised in January / February 2023 to allow for adequate planning and implementation in the 2024/25 financial year and the outer financial years.

The overall assessment of actual performance against targets set for the IDP deliverables as documented in the various sections of the IDP document is illustrated below:

5.2 IDP Performance Reporting: Municipal Manager IDP Priorities for 2022 - 2027

Thirteen (13) IDP deliverables are linked to the Municipal Manager's Priorities across directorates and will be measured for the period 2022 – 2027. In Year 1 (2022/23), 6 (85.71 per cent) of the seven (7) IDP deliverables were achieved, while 1 (14.29 per cent) were not achieved. Furthermore, in Year 2 (2023/24), four (100 per cent) IDP deliverables are in progress and will be reported on by 30 June 2024.

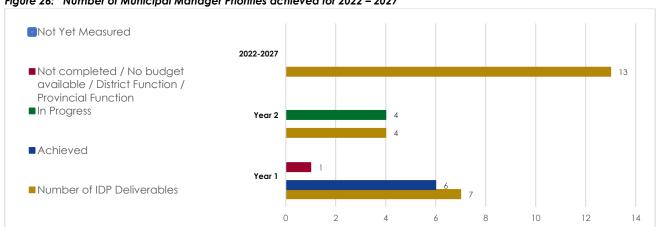


Figure 26: Number of Municipal Manager Priorities achieved for 2022 – 2027

5.3 IDP Performance Reporting: Executive Mayor Priorities for 2022 - 2027

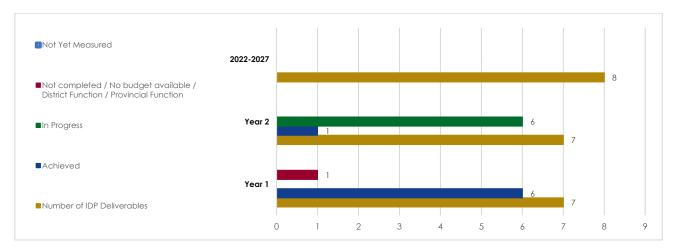
The Executive Mayoral 5 – year plan has a total of 68 IDP deliverables linked to nine (9) mayoral outcomes which are applicable for the 5th Generation IDP 2022 – 2027.

Executive Mayoral Outcome 1: Clean, accountable, and responsive local government has a total of 8 IDP deliverables for the period 2022 – 2027.

In Year 1 (2022/23), 6 (85.71 per cent) of the seven (7) IDP deliverables were achieved and 1 (14.29 per cent) was not met. In Year 2 (2023/24), 1 (14.29 per cent) of the seven (7) IDP deliverables were achieved, and 6 (85.71 per cent) was in progress and will be reported on by 30 June 2024.



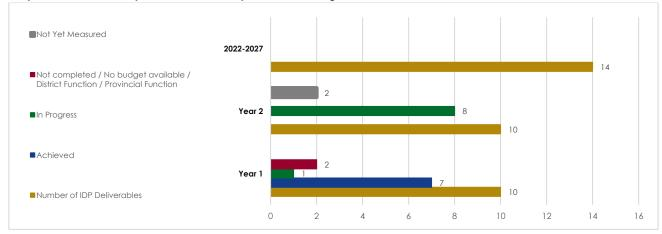
Graph 13: Executive Mayoral Outcome 1: Implementation Progress 2022 - 2027



Executive Mayoral Outcome 2: Excellent service delivery in all areas within the Greater Stellenbosch Municipal Area has a total of 14 IDP deliverables for the period 2022 – 2027.

In Year 1 (2022/23), 7 (70 per cent) of the ten (10) IDP deliverables were achieved, 1 (10 per cent) is in progress, and 2 (20 per cent) were not met. In Year 2 (2023/24), 8 (80 per cent) of the ten (10) IDP deliverables are in progress and will be reported on by 30 June 2024, and 2 (20 per cent) are not measured yet.

Graph 14: Executive Mayoral Outcome 2: Implementation Progress 2022 – 2027

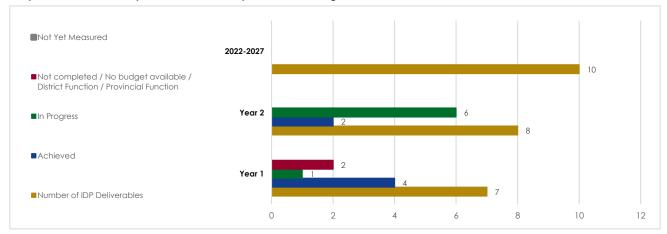


Executive Mayoral Outcome 3: LED post the COVID-19 Pandemic and transfer of land to new farmers has a total of 10 IDP deliverables for the period 2022 – 2027.

In Year 1 (2022/23), 4 (57.14 per cent) of the seven (7) IDP deliverables were achieved, 1 (14.29 per cent) is in progress, and 2 (28.57 per cent) were not met. In Year 2 (2023/24), 6 (75 per cent) of the eight (8) IDP deliverables are in progress and will be reported on by 30 June 2024, and 2 (25 per cent) were achieved.



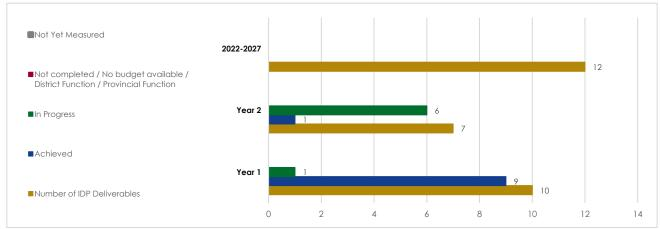
Graph 15: Executive Mayoral Outcome 3: Implementation Progress 2022 – 2027



Executive Mayoral Outcome 4: Provide housing opportunities for all residents in all housing categories (rental stock, BNG, GAP housing, upgrade of informal settlements, and mixed-use developments) has a total of 12 IDP deliverables for the period 2022 – 2027.

In Year 1 (2022/23), 9 (90 per cent) of the ten (10) IDP deliverables were achieved, and 1 (10 per cent) are in progress with anticipated completion by 30 June 2024. In Year 2 (2023/24), 6 (85.71 per cent) of the seven (7) IDP deliverables are in progress, and 1 (14.29 per cent) will be reported by 30 June 2024.

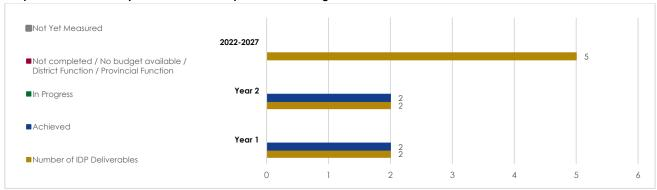
Graph 16: Executive Mayoral Outcome 4: Implementation Progress 2022 – 2027



Executive Mayoral Outcome 5: Development of the Adam Tas Corridor and town establishment of all ten dorpies across the municipality area has a total of 5 IDP deliverables for the period 2022 – 2027.

In Year 1 (2022/23), 2 (100 per cent) of the two (2) IDP deliverables were achieved. In Year 2 (2023/24), 2 (100 per cent) of the two (2) IDP deliverables were achieved.

Graph 17: Executive Mayoral Outcome 5: Implementation Progress 2022 – 2027





Executive Mayoral Outcome 6: Streamline planning systems and procedures to facilitate desirable growth has a total of 3 IDP deliverables for the period 2022 – 2027.

In Year 1 (2022/23), 2 (100 per cent) IDP deliverables were achieved. In Year 2 (2023/24), 1 (100 per cent) IDP deliverable was in progress and will be reported on by 30 June 2024.

Not Yet Measured

2022-2027

Not completed / No budget available / District Function / Provincial Function

In Progress

Year 2

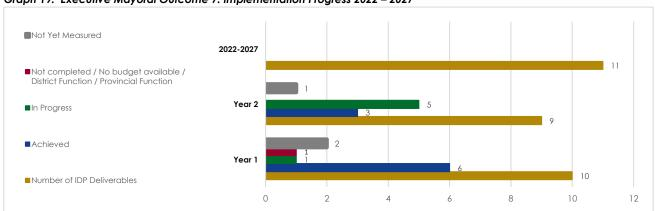
Number of IDP Deliverables

0 0,5 1,1,5 2 2,5 3 3,5

Graph 18: Executive Mayoral Outcome 6: Implementation Progress 2022 – 2027

Executive Mayoral Outcome 7: To create safer environments in our communities has a total of 11 IDP deliverables for the period 2022 – 2027.

In Year 1 (2022/23), 6 (60 per cent) of the ten (10) IDP deliverables were achieved, 1 (10 per cent) is in progress, 1 (10 per cent) was not met, and 1 (10 per cent) was not yet measured. In Year 2 (2023/24), 5 (55.56 per cent) of the nine (9) IDP deliverables are in progress and will be reported on by 30 June 2024, 3 (33.33 per cent) were achieved, and 1 (11.11 per cent) was not yet measured.



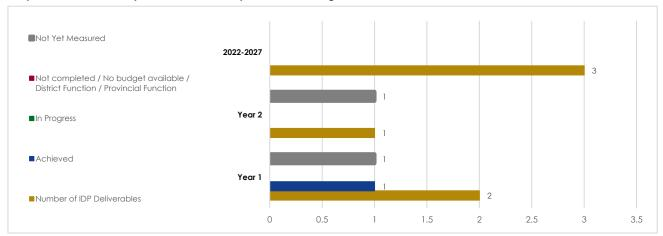
Graph 19: Executive Mayoral Outcome 7: Implementation Progress 2022 – 2027

Executive Mayoral Outcome 8: Expansion of the green economy with innovative projects, creating a new reality of service delivery and job creation has a total of 3 IDP deliverables for the period 2022 – 2027.

In Year 1 (2022/23), 1 (50 per cent) of the two (2) IDP deliverables were achieved, and 1 (50 per cent) were not yet measured. In Year 2 (2023/24), 1 (100 per cent) IDP deliverable was not yet measured.



Graph 20: Executive Mayoral Outcome 8: Implementation Progress 2022 – 2027



Executive Mayoral Outcome 9: Alternative Energy has a total of 10 IDP deliverables for the period 2022 - 2027.

In Year 1 (2022/23) and Year 2 (2023/24), 100 per cent of the IDP deliverables were not yet measured.

■Not Yet Measured 2022-2027 ■Not completed / No budget available / District Function / Provincial Function Year 2 ■In Progress Achieved Year 1 ■Number of IDP Deliverables 0 0.5 1.5 2.5

Graph 21: Executive Mayoral Outcome 9: Implementation Progress 2022 – 2027

5.4 IDP Performance Reporting: Mayoral Portfolios for 2022 - 2027

The 10 (ten) Mayoral Portfolio's each have a 5 – year plan with specific IDP deliverables and targets applicable for the period 2022 - 2027.

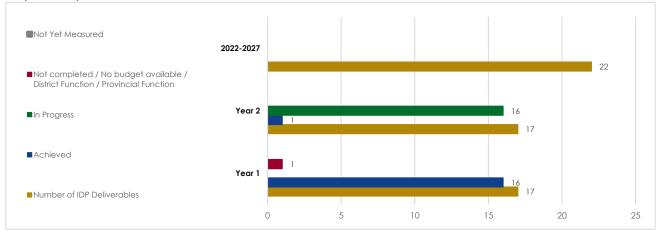
A total of 89 IDP deliverables are linked to ten (10) mayoral portfolios that were applicable for the 2022/23 financial year.

Mayoral Portfolio Human Settlements has a total of 22 IDP deliverables for the period 2022 – 2027.

In Year 1 (2022/23), 16 (94.12 per cent) of the seventeen (17) IDP deliverables were achieved, and 1 (5.88 per cent) were not met. In Year 2 (2023/24), 16 (94.12 per cent) of the seventeen (17) IDP deliverables are in progress and will be reported on by 30 June 2024 and 1 (5.88 per cent) were achieved.



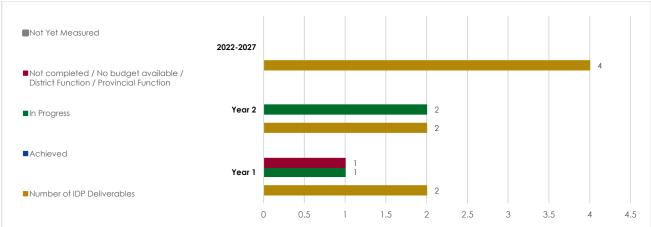
Graph 22: Mayoral Portfolio – Human Settlements 2022 – 2027



Mayoral Portfolio Rural Management has a total of 4 IDP deliverables for the period 2022 – 2027.

In Year 1 (2022/23), 1 (50 per cent) of the two (2) IDP deliverables were achieved, and 1 (50 per cent) were not met. In Year 2 (2023/24), 2 (100 per cent) of the two (2) IDP deliverables are in progress and will be reported on by 30 June 2024.

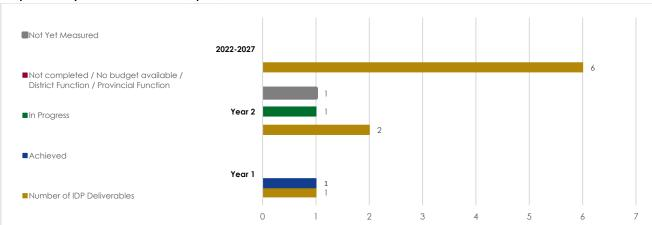
Graph 23: Mayoral Portfolio – Rural Management



Mayoral Portfolio Youth, Sport and Culture has a total of 6 IDP deliverables for the period 2022 – 2027.

In Year 1 (2022/23), 1 (100 per cent) of the IDP deliverables were achieved. In Year 2 (2023/24), 1 (50 per cent) of the two (2) IDP deliverables is in progress, and 1 (50 per cent) has yet to be measured.

Graph 24: Mayoral Portfolio - Youth, Sport, and Culture





Mayoral Portfolio Planning, LED and Tourism has a total of 38 IDP deliverables for the period 2022 – 2027.

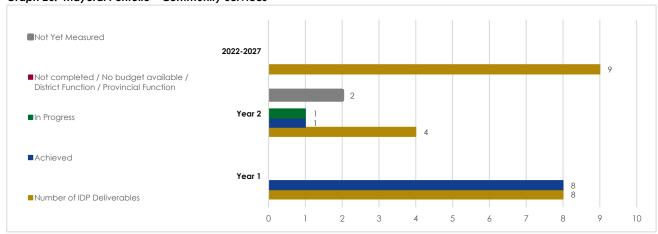
In Year 1 (2022/23), 22 (81.48 per cent) of the 27 IDP deliverables were achieved, 1 (3.70 per cent) is in progress, and 4 (14.82 per cent) were not met. In Year 2 (2023/24), 4 (16 per cent) of the 25 IDP deliverables were achieved, 13 (52 per cent) are in progress to be reported on by 30 June 2024 and 8 (32 per cent) has not yet been measured.

■Not Yet Measured 2022-2027 ■Not completed / No budget available / District Function / Provincial Function Year 2 ■In Progress 25 Achieved Year 1 ■Number of IDP Deliverables 10 1.5 25 30 35 40

Graph 25: Mayoral Portfolio – Planning, LED and Tourism

Mayoral Portfolio Community Services has a total of 9 IDP deliverables for the period 2022 – 2027.

In Year 1 (2022/23), 8 (100 per cent) of the 8 IDP deliverables were achieved. In Year 2 (2023/24), 1 (25 per cent) of the 4 IDP deliverables were achieved, 1 (25 per cent) are in progress to be reported on by 30 June 2024 and 2 (50 per cent) has not yet been measured.



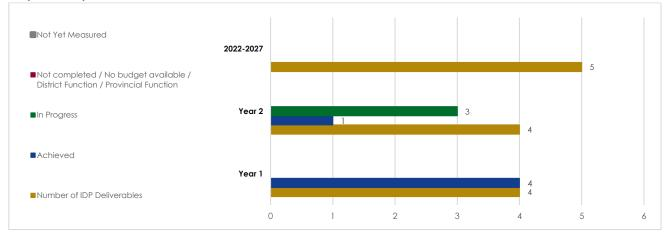
Graph 26: Mayoral Portfolio – Community Services

Mayoral Portfolio Financial Services has a total of 5 IDP deliverables for the period 2022 – 2027.

In Year 1 (2022/23), 4 (100 per cent) of the four (4) IDP deliverables were achieved. In Year 2 (2023/24), 3 (75 per cent) of the four (4) IDP deliverables are in progress and will be reported on by 30 June 2024, and 1 (25 per cent) were achieved.



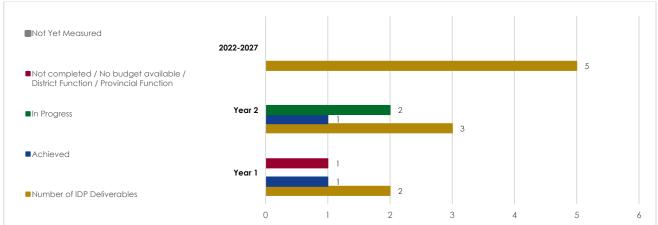
Graph 27: Mayoral Portfolio – Financial Services



Mayoral Portfolio Protection Services has a total of 5 IDP deliverables for the period 2022 – 2027.

In Year 1 (2022/23), 1 (50 per cent) of the two (2) IDP deliverables were achieved, and 1 (50 per cent) were not met. In Year 2 (2023/24), 2 (66.67 per cent) of the three (3) IDP deliverables are in progress and will be reported on by 30 June 2024, and 1 (33.33 per cent) were achieved.

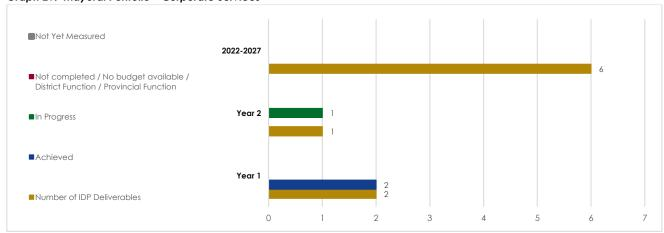
Graph 28: Mayoral Portfolio – Protection Services



Mayoral Portfolio Corporate Services has a total of 6 IDP deliverables for the period 2022 – 2027.

In Year 1 (2022/23), 2 (100 per cent) of the IDP deliverables were achieved. In Year 2 (2023/24), 1 (100 per cent) of the IDP deliverables are in progress and will be reported on by 30 June 2024.

Graph 29: Mayoral Portfolio – Corporate Services





Mayoral Portfolio Infrastructure Services has a total of 14 IDP deliverables for the period 2022 – 2027.

In Year 1 (2022/23), 2 (33.33 per cent) of the six (6) IDP deliverables were achieved, 1 (16.67 per cent) has not yet been measured, and 3 (50 per cent) were not met. In Year 2 (2023/24), 4 (50 per cent) of the eight (8) IDP deliverables are in progress and will be reported on by 30 June 2024, 2 (25 per cent) were achieved, and 2 (25 per cent) has not yet been measured.

Not Yet Measured

2022-2027

Not completed / No budget available / District Function / Provincial Function

Year 2

Achieved

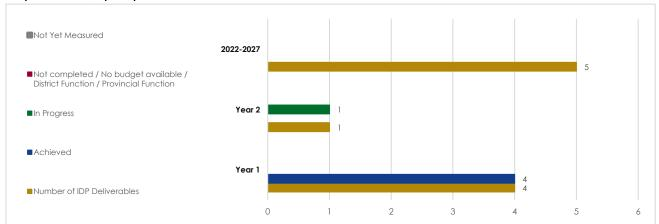
Number of IDP Deliverables

0 2 4 6 8 10 12 14 16

Graph 30: Mayoral Portfolio – Infrastructure Services

Mayoral Portfolio Parks, Open Spaces and Environment has a total of 5 IDP deliverables for the period 2022 – 2027.

In Year 1 (2022/23), 4 (100 per cent) of the four (4) IDP deliverables were achieved. In Year 2 (2023/24), 1 (100 per cent) of the IDP deliverables are in progress and will be reported on by 30 June 2024.



Graph 31: Parks, Open Spaces and Environment

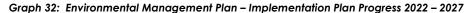
5.5 IDP Performance Reporting: Sector Plans Implementation for 2022 - 2027

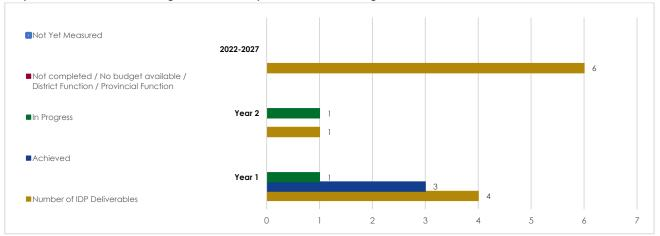
The seven (7) sector plans below each have a 5 – year implementation plan with specific IDP deliverables and targets for the period 2022 - 2027.

The Environmental Management Plan has a total of 6 IDP deliverables for the period 2022 – 2027.

In Year 1 (2022/23), 3 (75 per cent) of the four (4) IDP deliverables were achieved and 1 (25 per cent) is in progress to be completed by 30 June 2024. In Year 2 (2023/24), 1 (100 per cent) of the IDP deliverables are in progress and will be reported on by 30 June 2024.



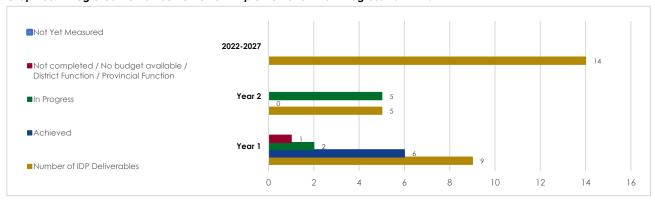




The section on **Integrated Human Settlements** that highlights priority housing projects and upgrading of informal settlements has a total of 14 IDP deliverables for the period 2022 – 2027.

In Year 1 (2022/23), 6 (66.67 per cent) of the nine (9) IDP deliverables were achieved, 2 (22.22 per cent) is in progress to be completed by 30 June 2024 and 1 (11.11 per cent) not achieved. In Year 2 (2023/24), 100 per cent of the five (5) IDP deliverables are in progress to be reported on by 30 June 2024.

Graph 33: Integrated Human Settlements – Implementation Plan Progress 2022 - 2027

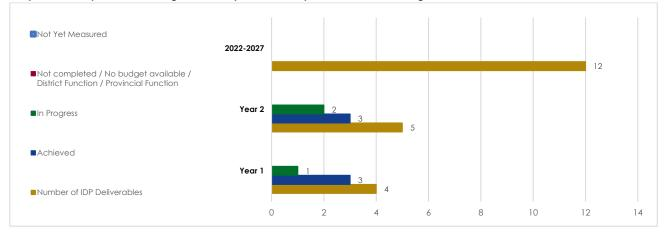


The Comprehensive Integrated Transport Plan has a total of 12 IDP deliverables for the period 2022 – 2027.

In Year 1 (2022/23), 3 (75 per cent) of the four (4) IDP deliverables were achieved, and 1 (25 per cent) is in progress to be completed by 30 June 2024. In Year 2 (2023/24), 2 (40 per cent) of the five (5) IDP deliverables are in progress to be reported on by 30 June 2024 and 3 (60 per cent) IDP deliverables were achieved.



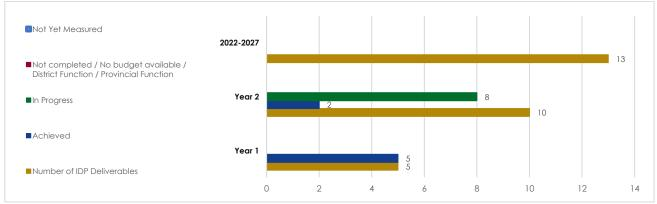
Graph 34: Comprehensive Integrated Transport Plan – Implementation Plan Progress 2022 - 2027



The Integrated Waste Management Plan (IWMP) has a total of 13 IDP deliverables for the period 2022 – 2027.

In Year 1 (2022/23), 5 (100 per cent) of the IDP deliverables were achieved. In Year 2 (2023/24), 8 (80 per cent) of the ten (10) IDP deliverables are in progress and will be reported on by 30 June 2024 and 2 (20 per cent) IDP deliverables were achieved.

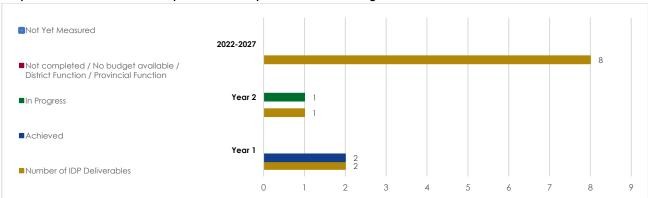
Graph 35: Integrated Waste Management Plan – Implementation Plan Progress 2022 – 2027



The Water Services Development Plan (IWMP) has a total of 8 IDP deliverables for the period 2022 – 2027.

In Year 1 (2022/23), 2 (100 per cent) of the IDP deliverables were achieved. In Year 2 (2023/24), 1 (100 per cent) of the IDP deliverables are in progress and will be reported on by 30 June 2024.

Graph 36: Water Services Development Plan – Implementation Plan Progress 2022 – 2027

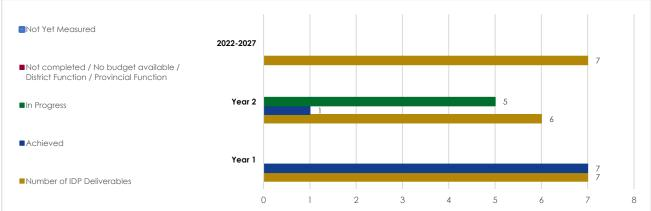




The Disaster Management Plan (DMP) has a total of 7 IDP deliverables for the period 2022 – 2027.

In Year 1 (2022/23), 7 (100 per cent) of the IDP deliverables were achieved. In Year 2 (2023/24), 5 (83.33 per cent) of the six (6) IDP deliverables are in progress and will be reported on by 30 June 2024 and 1(16.67 per cent) IDP deliverables were achieved.

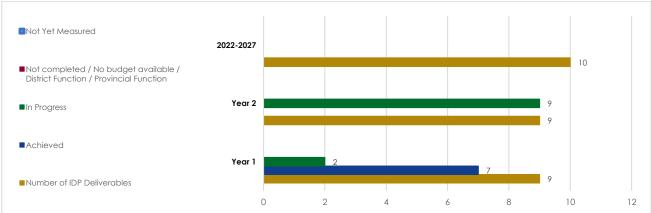
Graph 37: Disaster Management Plan – Implementation Plan 2022 – 2027



The Local Economic Development Strategy has a total of 10 IDP deliverables for the period 2022 – 2027.

In Year 1 (2022/23), 7 (77.78 per cent) of the nine (9) IDP deliverables were achieved and 2 (22.22 per cent) is in progress to be completed by 30 June 2024. In Year 2 (2023/24), 9 (100 per cent) of the IDP deliverables are in progress to be reported on by 30 June 2024.

Graph 38: Local Economic Development – Implementation Plan 2022 – 2027

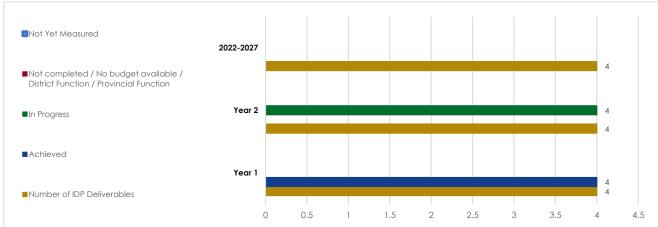




The Community Development Strategy has a total of 4 IDP deliverables for the period 2022 – 2027.

In Year 1 (2022/23), 4 (100 per cent) of the IDP deliverables were achieved. In Year 2 (2023/24), 4 (100 per cent) of the IDP deliverables are in progress and will be reported on by 30 June 2024.

Graph 39: Community Development – Implementation Plan 2022 – 2027





CHAPTER 6:

One Plan: Service delivery, budget, programmes, and projects

6.1 Introduction

Cabinet approved the District Development Model (DDM) as an All of Government and Society Approach, providing a method by which all three spheres of government and state entities work in unison in an impact-oriented way, where there is higher performance and accountability for coherent and effective service delivery and development outcomes.

The DDM is an intergovernmental approach focusing on 44 districts and 8 metropolitan spaces for more effective joint planning, budgeting, and implementation over multi-year planning and electoral cycles. Although each sphere, sector, or entity has its own distinct constitutional powers, functions, and responsibilities, they cooperate and undertake collaborative planning, budgeting, and implementation processes, converging developmental efforts at the district / metropolitan level.

It is acknowledged that the DDM introduces a new planning instrument in the form of the One Plan. This process comes into a planning environment where there are existing planning instruments at local, provincial, and national levels of government. However, the One Plan is not meant to replace any of the existing prescribed development, departmental strategic, and annual performance plans that each sphere, department, and state entity is responsible for or required to develop. The One Plan is rather informed by these plans, and once in place, it will guide the review of these plans and budgets.

The Western Cape Government-specific approach to the DDM is called the **Joint District and Metro Approach (JDMA)**. The JDMA envisages the three spheres of government to converge, using intergovernmental (IGR) engagements, to develop similar Western Cape strategic, development, and planning priorities with aligned budgets and accelerated implementation for service delivery.

The Joint District and Metro Approach (JDMA) -

- is a geographical (district) and team-based and citizen-focused approach;
- has the output of a single implementation plan to provide planning and strategic priorities, developmental initiatives, service delivery, and capacity building;
- has the desired outcome of improving the living conditions (lives) of citizens;
- has a horizontal interface (between provincial departments) and a vertical interface (national, provincial, and local government spheres);
- does not exclude local municipalities;
- is not a functions and power debate; and
- promotes collaboration using the District Coordinating Forum as the governance instrument for co-planning, co-budgeting, and co-implementation to strengthen service delivery to communities.

This chapter will provide details from all three spheres of government to give effect to the objectives and strategies contained in the 5th Generation Integrated Development Plan.

6.2 Relationship between the One Plan and Integrated Development Plan (IDP)

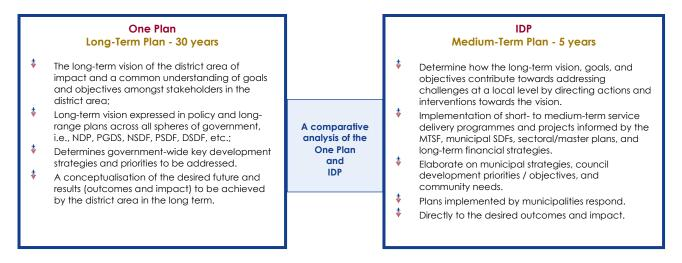
The One Plan does not replace the Integrated Development Plans of municipalities as the "single, inclusive, and strategic plan for the development of the municipality," but is meant to strengthen and enhance the IDPs and other plans of the municipalities. It is foreseen to provide greater certainty and



direction for the IDPs. The IDP will be the vehicle through which implementation of the One Plan will happen at the local government level.

Below is a comparative analysis of the One Plan and IDP:

Figure 27: Comparative analysis of the One Plan and IDP



6.3 National and Provincial Government Priorities

6.3.1 State of the Nation Address (SONA) 2024

President Cyril Ramaphosa presented the State of the Nation Address (SONA) on 08 February 2024. President Ramaphosa's SoNA 2024 highlighted both achievements and challenges, emphasising the need for continued efforts to build a stronger, more inclusive South Africa.

The following are key highlights from the SONA:

South Africa has had to:

- revitalise the economy after more than a decade of poor economic performance;
- rebuild public institutions after the era of state capture;
- * recover from a devastating global pandemic that caused great misery and hardship, closed businesses, and cost jobs; and
- confront and overcome a debilitating electricity crisis that, despite significant improvement in recent months, continues to hold back the economy.

South Africa has come a long way in the last five years. Government has:

- built on the achievements of the last three decades, and it has taken decisive measures to address the immediate challenges facing South Africans;
- restored the independence and capability of law enforcement agencies to tackle corruption and crime;
- worked to advance the rights of persons with disability;
- The government took great pride in making South African Sign Language, the 12th official language of the country;
- safeguarded and promoted the basic rights in the
- Constitution, such as the freedom of speech, association, and belief;
- defended media freedom and the independence of the judiciary;
- protected and advanced the rights of members of the lesbian, gay, bisexual, transgender, queer / questioning and intersex communities, and continue to combat all forms of prejudice and intolerance; and
- made significant progress on measures to grow the economy, create jobs, and reduce poverty.



While the government has set in motion the process of renewal and reform, there is more work to be done to see these reforms through to the end. Government will:

- see through the work underway with partners to end load-shedding and revive the performance of ports and rail network;
- * continue to strengthen law-enforcement institutions, tackle GBV, and fight corruption to make South Africa a safe place for all;
- * continue to strengthen local government, professionalise the public service, and ensure that public officials are held accountable for their actions;
- continue to position the economy to grow and compete in a fast-changing world, to support small businesses, to give young people economic opportunities, and to provide social protection to the vulnerable;
- continue the work to improve the country's fiscal position and hold firm to a sound macroeconomic trajectory;
- use the opportunities provided by the AfCFTA to increase trade and expand industries; and
- continue to build an inclusive economy, focusing on the empowerment of black and female South Africans, advancing workers' rights, intensifying land reform, and pursuing a just energy transition that leaves no one behind.

6.3.2 State of the Province Address (SOPA) 2024

Premier Alan Winde presented the State of the Province Address (SOPA) on 16 February 2023.

The following are key highlights from the SOPA:

Power of our People

- Ensure to create the space for diverse views to be shared and expressed and that the rule of law is adhered to.
- Focus on our residents' critical needs, like safety, growing the economy and enabling jobs, and ending load shedding.

The Western Cape Government "FOR YOU"

- The WCG is the first provincial government in the world to be awarded the Top Employer Certification.
- To serve with dignity and humility, placing the needs of our residents above everything.

Devolution of critical services for you our residents

- Fix Cape Town's central line and get trains back on track.
- * Attract private investors to the Port of Cape Town so it can again be an efficient logistics hub that helps create jobs and fuel our economic growth.

Looking after the most vulnerable citizens

* 365-day approach to addressing gender-based violence, and the aim is to do everything to ensure that survivors of violence get the support and assistance they need.

Feeding those in need

- Continued our school feeding schemes.
- School Nutrition Programme at Western Cape Government schools.
- Continued support for community nutrition and development centres and soup kitchens across the province.



Job Creation

- * Highlights the importance of job creation and economic growth in the Western Cape, emphasising the government's efforts to empower citizens through employment opportunities.
- The focus on building an enabling job ecosystem, as outlined in the Growth for Jobs (G4J) strategy, has led to a significant decrease in the unemployment rate in the province.
- The Western Cape Government's initiatives, such as the Red Tape Reduction Unit and the SMME Booster Fund, aim to support businesses and promote economic development.

Tourism

Introduced the G4J Tourism Challenge Fund which invests in the development of new tourism infrastructure and experiences to stimulate private sector investment.

Infrastructure – led economic growth

Infrastructure projects will be a key artery for many more jobs in the future.

Education

Exploring additional models of public-private partnerships and drawing private investment into the education sector through Edu Invest.

Agriculture

- Private sector involvement and more control of the port.
- High-quality support for emerging farmers.

Safety

- Safety cannot be achieved in isolation. Creating jobs has become as critical as fighting crime. A safe community is a prosperous one.
- Launched the Getting YOU to Work project, an exciting new initiative that offers jobseekers free travel to job interviews using Golden Arrow Bus Services.

Load shedding

- The ongoing crisis significantly hinders the economic development of the Western Cape, worsening unemployment rates and affecting the safety and dignity of our residents.
- The Western Cape is well on its way to becoming the first load shedding-free province in the country.
- Building an energy ecosystem to bring more private sector role players into the fold will help us overcome the power crisis.
- Handed out load shedding relief packs to vulnerable groups, starting with facilities funded by the Western Cape Department of Social Development.

Clean Governance and corruption

- The power of good governance has profound and far-reaching repercussions that help enable job creation. It is therefore a key building block of economic growth.
- Assisting struggling municipalities.



6.4 Investments

This section reflects on investment priorities within the Stellenbosch area for 2023/24.

6.4.1 Public Sector Investment

In the farming towns and tourist hubs of the CWD region, strategic investment by the provincial and local governments plays a significant role in maintaining a suitable environment for businesses to operate and communities to live in, ensuring social welfare and economic growth. In the short term, the injection of funds breathes life into the local economy, as communities reap the rewards of increased capital expenditure and prospects for new job opportunities. However, the true reward unfolds in the long run when the resultant operational activities of these investments stimulate growth that echoes across the district. Constraints on public sector investment have become more prevalent, with challenges such as load shedding, high poverty levels, and sluggish economic growth negatively affecting local governments' revenue-generating capabilities. However, in the face of adversity, the resolve of the local municipalities has proven to be unyielding, and investing in infrastructure remains a priority.

The pressing challenges presented by ageing water supply infrastructure and load shedding have significantly impacted sustainable water provision in the CWD. Given the District's economic reliance on agriculture and its growing population, the Witzenberg (R19.4 million) and Stellenbosch (R117.2 million) municipal areas have put water management as one of the priority items within their annual budgets. Moreover, wastewater management is under pressure throughout the district.

As load shedding continues and concerns about productivity and economic stability rise, many municipal areas are seeking alternative energy sources to minimise the effects of electricity constraints. The Stellenbosch municipal area has allocated much of its budget (R113.2 million) to energy infrastructure. Energy infrastructure projects in the Stellenbosch municipal area include high-voltage substations valued at R75.0 million provided for in the 2023/24 MTREF budget period and medium-voltage substations and networks valued at R72.8 million envisaged for the same period.

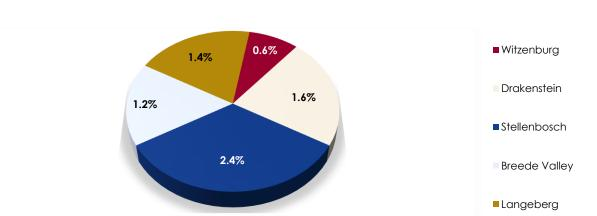


Figure 28: Infrastructure Spend as a % of GDPR

Source: Western Cape, MERO 2023/24 and Western Cape Provincial Treasury, 2023



6.5 Intergovernmental Budgetary Allocation

The infrastructure projects and related capital projects listed below are in various stages of implementation, with certain projects being in the planning phases, others in implementation with construction in progress, and some in the close-up phase of the project.

Table 31: Provincial Infrastructure Projects and Programmes MTEF period 2024/25 – 2026/27

			Value (all amount	s rounded to R'000)		MTREF Totals
IDP Ref No	Provincial Department (Sector)	Infrastructure Transfers - Capital	Maintenance and Repairs	Rehabilitation, Renovations and Refurbishment	Upgrading and Additions	(R'000)
TBC	Health	0	0	6 404	1 200	7 604
ТВС	Human Settlements	266 885	0	0	0	266 885
ТВС	Public Works	0	0	333 076	0	333 076
TBC	Transport	0	578 274	497 805	13 000	1 089 079
Total		266 885	578 274	837 285	14 200	1 696 644

Source: Department of Environmental Affairs and Development Planning – March 2024



Table 32: Provincial Infrastructure Investment Projects and Programmes in the Municipality for the MTEF period 2024/25 – 2026/27

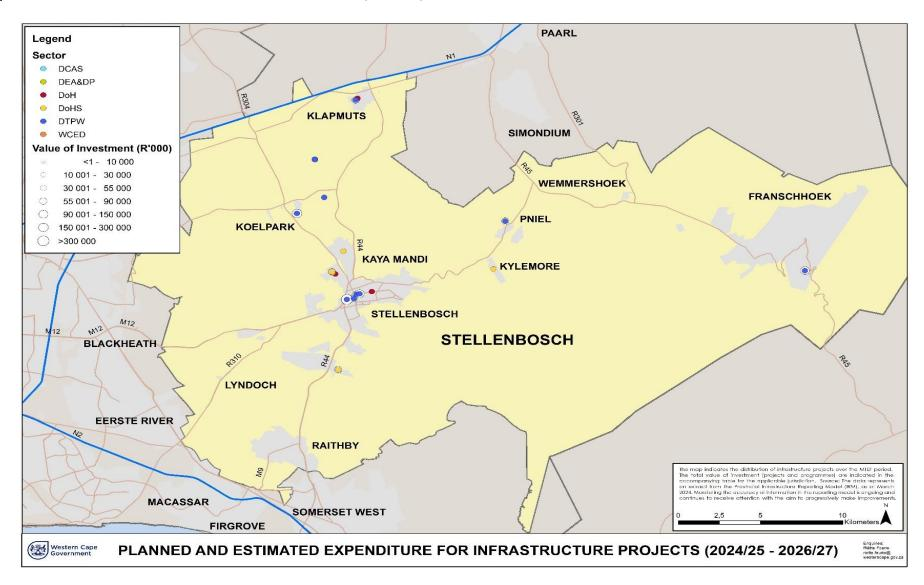
Department	cial Infrastructure Investme Project / Programme Name	Source of Funding	Nature of investment	Project Start Date	Project End Date	Total Project Cost	Total Expenditure to date from previous years	MTEF 2024/25	MTEF 2025/26	MTEF 2026/27	Total MTEF
Department of Infrastructure (DoI)	C1217 Stellenbosch - Pniël (Helshoogte Pass)	Provincial Roads Maintenance Grant	Rehabilitation, Renovations and Refurbishment	01 Apr 2024	31 Mar 2027	90 000 000	0	0	3 000 000	65 000 000	68 000 000
Department of Infrastructure (DoI)	C1225 Stellenbosch - N1 doubling	Equitable Share	Upgrading and Additions	01 Apr 2025	31 Mar 2027	25 000 000	0	0	0	13 000 000	13 000 000
Department of Infrastructure (DoI)	C1228 Old Paarl Road Klapmuts - Paarl	Provincial Roads Maintenance Grant	Rehabilitation, Renovations and Refurbishment	01 Apr 2024	31 Mar 2027	65 000 000	0	0	5 000 000	60 000 000	65 000 000
Department of Infrastructure (DoI)	C1270.6 Franschhoek Pass	Equitable Share	Rehabilitation, Renovations and Refurbishment	01 Apr 2023	31 Mar 2025	10 000 000	0	5 000 000	0	0	5 000 000
Department of Infrastructure (DoI)	C1270.6 Franschhoek Pass	Asset Finance Reserve	Rehabilitation, Renovations and Refurbishment	01 Apr 2023	31 Mar 2026	115 000 000	0	0	100 000 000	0	100 000 000
Department of Infrastructure (DoI)	C1292 Stellenbosch Arterial Road	Provincial Roads Maintenance Grant	Rehabilitation, Renovations and Refurbishment	01 Apr 2025	31 Mar 2027	60 000 000	0	0	5 000 000	5 500 0000	60 000 000
Department of Infrastructure (DoI)	C914 Spier Road Phase 3	Equitable Share	Rehabilitation, Renovations and Refurbishment	01 Apr 2021	01 Apr 2026	281 000 006	128 083 000	21 340 000	4 000 000	0	25 340 000
Department of Infrastructure (DoI)	C914 Spier Road Phase 3	Asset Finance Reserve	Rehabilitation, Renovations and Refurbishment	01 Apr 2024	31 Mar 2027	107 000 000	0	106 660 000	0	0	106 660 000
Department of Infrastructure (DoI)	C914.4 Vlaeberg Road	Other	Maintenance and Repairs	01 Apr 2024	31 Mar 2025	5 000 000	0	4 600 000	0	0	4 600 000
Department of Infrastructure (DoI)	Kromme Rhee Universal Access	Equitable Share	Rehabilitation, Renovations and Refurbishment	01 Jan 2022	31 Mar 2025	6 000 000	403 110	2 545 000	0	0	2 545 000
Department of Infrastructure (DoI)	CYCC-Lindelani	Equitable Share	Rehabilitation, Renovations and Refurbishment	01 Apr 2019	31 Mar 2027	265 056 339	12 387 339	62 393 000	105 727 000	84 549 000	252 669 000
Department of Infrastructure (DoI)	Elsenburg Main Building Mod Phase 2 (Labs)	Equitable Share	Rehabilitation, Renovations and Refurbishment	01 Oct 2019	30 Mar 2025	35 000 000	27 646 039	7 008 000	0	0	7 008 000
Department of Infrastructure (DoI)	Elsenburg Main Building Mod Phase 3 (Labs)	Equitable Share	Rehabilitation, Renovations and Refurbishment	01 Apr 2023	31 Mar 2027	42 335 696	481 696	12 639 000	27 955 000	1 260 000	41 854 000
Department of Infrastructure (DoI)	Elsenburg Main Building – Phase 4	Equitable Share	Rehabilitation, Renovations and Refurbishment	01 Jan 2024	31 Mar 2027	35 000 000	0	0	4 000 000	25 000 000	29 000 000
Department of Health and Wellness (DoH&W)	Stellenbosch - Kayamandi Clinic - Upgrade and additions (Alpha)	Health Facility Revitalisation Grant	Upgrading and Additions	02 Jun 2022	31 Jul 2029	50 655 000	843 131	349 000	300 000	1 000	650 000
Department of Health & Wellness (DoH&W)	Klapmuts - Klapmuts Clinic - Upgrade and Additions (Alpha)	Health Facility Revitalisation Grant	Upgrading and Additions	30 Dec 2024	31 May 2030	43 000 000	0	0	500 000	50 000	550 000
Department of Health & Wellness (DoH&W)	Stellenbosch - Stellenbosch Hospital - Hospital and stores repairs and renovation	Health Facility Revitalisation Grant	Rehabilitation, Renovations and Refurbishment	26 Oct 2017	30 May 2026	38 120 000	25 831 511	5 738 000	666 000	0	6 404 000
Department of Infrastructure (DoI)	Cloetesville Flips (Top Structures)	Human Settlements Development Grant	Infrastructure Transfers - Capital	01 Apr 2022	30 Mar 2028	17 000 000	0	0	8 000 000	8 000 000	16 000 000



Department	Project / Programme Name	Source of Funding	Nature of investment	Project Start Date	Project End Date	Total Project Cost	Total Expenditure to date from previous years	MTEF 2024/25	MTEF 2025/26	MTEF 2026/27	Total MTEF
Department of Infrastructure (DoI)	Droë Dyke (Serviced Sites Undre Construction)	Human Settlements Development Grant	Infrastructure Transfers - Capital	31 Mar 2020	01 Apr 2027	6 500 000	0	1 803 000	4 443 000	0	6 246 000
Department of Infrastructure (DoI)	ISSP Kayamandi Zone 0 (711)	Human Settlements Development Grant	Infrastructure Transfers - Capital	01 Apr 2023	01 Apr 2027	56 700 000	0	10 500 000	25 200 000	21 000 000	56 700 000
Department of Infrastructure (DoI)	Kayamandi Watergang Northern Extension (2000)	Human Settlements Development Grant	Infrastructure Transfers - Capital	01 Apr 2023	01 Apr 2027	16 000 000	0	0	16 000 000	16 000 000	32 000 000
Department of Infrastructure (DoI)	Klapmuts La Rochelle (100)	Human Settlements Development Grant	Infrastructure Transfers - Capital	01 Apr 2023	01 Apr 2027	21 000 000	0	0	0	21 000 000	21 000 000
Department of Infrastructure (DoI)	Kylemore (600 reduced to 438 sites)	Human Settlements Development Grant	Infrastructure Transfers - Capital	01 Apr 2023	01 Apr 2027	1 946 000	0	1 946 000	0	0	1 946 000
Department of Infrastructure (DoI)	ISSP Kayamandi Enkanini (IBS)	Informal Settlements Upgrading Partnership Grant	Infrastructure Transfers - Capital	01 Apr 2023	01 Apr 2027	6 000 000	0	2 000 000	2 000 000	1 000 000	5 000 000
Department of Infrastructure (DoI)	ISSP Kayamandi Town Centre (1000) UISP	Informal Settlements Upgrading Partnership Grant	Infrastructure Transfers - Capital	01 Apr 2023	01 Apr 2027	10 000 000	0	2 000 000	3 000 000	4 000 000	9 000 000
Department of Infrastructure (DoI)	ISSP Kayamandi Zone 0 (711) UISP	Informal Settlements Upgrading Partnership Grant	Infrastructure Transfers - Capital	01 Apr 2020	30 Mar 2028	19 350 000	0	1 750 000	8 000 000	8 000 000	17 750 000
Department of Infrastructure (DoI)	Klapmuts La Rochelle (100)	Informal Settlements Upgrading Partnership Grant	Infrastructure Transfers - Capital	01 Apr 2023	01 Apr 2027	10 000 000	0	2 000 000	3 000 000	3 000 000	8 000 000
Department of Infrastructure (DoI)	Langrug Franschhoek (Mooiwater) IBS	Informal Settlements Upgrading Partnership Grant	Infrastructure Transfers - Capital	01 Apr 2023	01 Apr 2027	10 800 000	0	10 800 000	0	0	10 800 000
Department of Infrastructure (DoI)	La Motte Forest (top structures)	Human Settlements Development Grant	Infrastructure Transfers - Capital	01 Apr 2021	30 Mar 2028	12 000 000	0	4 443 000	0	6 000 000	1 044 3000
Department of Infrastructure (DoI)	Maintenance - Cape Winelands	Equitable Share	Maintenance and Repairs	01 Apr 2015	01 Apr 2027	125 527 700 000	916 434 000	184 824 000	199 417 000	189 433 000	573 674 000
Department of Infrastructure (DoI)	CW DM Regravel	Equitable Share	Rehabilitation, Renovations and Refurbishment	01 Apr 2015	31 Mar 2028	348 000 000	198 791 000	0	33 075 000	34 730 000	67 805 000
Department of Infrastructure (DoI)	Jamestown Ph2, Ph3 and Ph4 (1044 sites) IRDP (top structures)	Human Settlements Development Grant	Infrastructure Transfers - Capital	01 Jun 2021	30 Mar 2028	7 7000 000	0	0	25 500 000	46 500 000	72 000 000
TOTAL		Bevelopment Graffi	Сарпа			127 413 163 041	1 310 900 826	450 338 000	583 783 000	662 523 000	1 696 644 000

Source: Department of Environmental Affairs and Development Planning – March 2024

Map 4: Spatial distribution of Provincial Infrastructure Investment in WCO24 2024/25 - 2026/27





6.6 Cape Winelands District (CWD) JDMA Implementation Plan

A **CWDM JDMA profile** was developed in 2020 and updated in September 2023. The Cape Winelands District Profile - 2020 Perspective is a first-generation knowledge product to provide information and evidence to government stakeholders and also to:

- Provide an information source that, at a glance, highlights what needs to be maintained, the strengths and challenges facing the Cape Winelands District (i.e., sets the context and provides the government with an intergovernmental understanding of key development trends and patterns within the District); and
- Assist in informing catalytic or strategic projects for the Joint District and Metro Approach Implementation Plan for the longer-term development of this geographical area that is both focused and targeted, but also implementation-ready, resilient, coordinated, and integrated.

Given the above, the following strategic priorities have been identified for inclusion in the CWD JDMA Implementation Plan and approved by the District Coordinating Forum (DCF).

- Waste minimisation and management solutions
 - Regional Landfill
 - Waste Minimisation Strategies
 - Integrated Waste Management Plan
 - Waste Workshop
- Resource Resilience
 - Climate Change, Water Management and Wildfire Urban Interphase Risks
 - Municipal Energy Resilience Programme
- Infrastructure management and development
 - N1 Eastern by-pass
 - ESKOM Infrastructure delays (Witzenberg)
- Economic Recovery and Unemployment
 - Economic Recovery Plan Implementation
- Urbanisation
 - Develop a guide to inform future developments
 - Monitor mega human settlement projects to inform the Guide
 - Address Land invasions
 - Provision of Basic Services for Prioritised Informal Settlements
- Community Safety
 - District Plan
 - Area-based Plan (Witzenberg)
 - SANTAM (fire and IT equipment, PPE and smoke alarms)
- Municipal Business Sustainability
 - Financial Sustainability
 - Revenue Collection: ESKOM



- Shared Services: Development of 4 Models
- External Stakeholder involvement
- Communication and IGR
- Data Governance and Profile update
 - The development of a dynamic profile to inform JDMA Implementation Plan developmental priorities and projects.
- Digital Transformation Strategy

6.6.1 The Municipal Energy Resilience Project and Small-Scale Embedded Generations

The Municipal Energy Resilience (MER) Project was developed following an amendment to Schedule 2 of the Electricity Regulation Act in 2020, allowing municipalities to generate electricity. The key objectives of the MER Project are development, support, and capacity building to implement renewable energy projects in municipalities across the province for municipalities, businesses, and households to generate, procure, and sell electricity. The project aims to secure reliable electricity supplies for the province and increase economic resilience. The project includes four approaches: creating space for small-scale embedded generation (SSEG), providing assistance in procurement processes for municipalities to source energy from independent power producers (IPPs), building a business case for utility–scale to-power generation, and finally, reforming the sector. The Stellenbosch Municipality and five other candidate municipalities are participating in the first phase of the MER Project.

This project will look at several innovative renewable energy technologies and scales, as well as cost options, the size of the investment needed, location issues, risks, municipal readiness needs, infrastructure needs, timelines for getting capacity onto the grid, transaction and procurement mechanisms, and regulatory issues.

SSEG enables solar photovoltaic (PV) systems to be grid-tied and feed in any excess electricity generated. Registering a feed-in system allows one to export excess electricity to the grid and receive credit based on the SSEG tariff. This is structured to support PV system owners while covering the cost of their electricity services.



6.6.2 Cape Winelands District Joint District Approach

The following Strategic Projects apply to the Stellenbosch municipal area:

Figure 29: Cape Winelands District Joint District Approach

		IMPLE	MENTATION PLAN: CAPE V	VINELANDS DISTRICT JOINT DISTR	RICT APPROACH	
Municipal Priority	Key Initiative (s)	Municipalities Involved	Project	Project lead and team ((link to existing technical structures and / or projects)	Action/s	Progress
			Provincial Priority (Visio	n Inspired Priority 2) – Growth a	nd Jobs	
Waste minimisation and management solutions (priority project)	Integrated Waste Management Plan	All municipalities	Review of Integrated Waste Management Plan		 Update the JDMA Implementation Plan in terms of DEADP lead on Waste. Western Cape Provincial 	Integrated Waste Management Plan Project has commenced.
Waste minimisation and management solutions (priority project)	Establishment of a Regional Waste Management Facility	All municipalities	Regional Waste Management Facility: Conduct a section 78 investigation and implement the recommendations	CWDM and DEADP	Government to assist with supply chain management challenges. A waste management conference will be arranged as soon as the new council is fully functional.	The project has commenced.
Resource Resilience	Water Governance and Water Service Development Plan Joint Strategy: Bulk Storage Facilities (to provide for drought) Local Economic Development / Growth and Development Strategy (for the District to address risks associated with Climate Change / Water Security)	All municipalities	Municipal Energy Resilience Programme	DLG, DEDAT, Stellenbosch Municipality and Drakenstein Municipality	 Specific pioneering projects for Drakenstein and Stellenbosch were identified. DEDAT did a proxy for the cost-supply studies required by NERSA. The next step is to compile a roadmap for the pioneering projects and their implementation thereof. DEDAT to establish a MER Fund to assist municipalities in preparing for the studies and enable them to look at new generation capacity specifically for renewable energy. Wheeling support for individual municipalities is in the process of being finalised. 	During the Municipal Energy Resilience Programme, Stellenbosch and Drakenstein progressed as per stakeholder agreements. Initial engagements facilitated with WESGRO / Invest SA and DEDAT: ESKOM infrastructure delays (Witzenberg).



		I/VII EE	MENIATION FEAT. CALL	VINELANDS DISTRICT JOINT DISTR		
Municipal Priority	Key Initiative (s)	Municipalities Involved	Project	Project lead and team ((link to existing technical structures and / or projects)	Action/s	Progress
			Provincial Priority (Visio	n Inspired Priority 2) – Growth a	nd Jobs	
Economic Recovery, long term unemployment and its consequences (priority project)	Address factors associated with Youth unemployment	All municipalities	Economic Recovery Plan	CWDM and all local municipalities; with WESGRO and DEDAT	Further offline discussions will be held regarding unemployment.	 Quarterly updates are done on projects in the Economic Recovery Plan. Implementation is ongoing while further discussions are underway to understand the address of long-term unemployment challenges.
Municipal Business Sustainability (priority project)	Saving costs across certain functions	All municipalities	Shared Service Model Development	CWDM and all local municipalities, DLG and IGNITE	Follow up on progress with the appointed service provider.	4 Audited completed.
Data Governance and JDMA Profile	Towards developing a Dynamic Profile and sharing data	All municipalities	Data Governance and JDMA Profile	DLG, CWDM and all local municipalities, DEADP, DotP, DSD	Data governance is a transversal JDMA Project. CEI is busy drawing up a Memorandum of Understanding (MOU) for Metros and non-Metros. Provincial governance structures are being set up and aligned with local government in the Western Cape. This is being done with support from the Department of the Premier and will address monitoring and evaluation.	 Municipal interface structures are being finalised. Data-sharing MoUs are being drafted, with consultations underway. The CWDM Data Management Plan was developed. Gaps in the 2020 profile were identified.



6.7 Agricultural Interventions

In support of the Western Cape Department of Agriculture Strategic Plan, the municipality has identified two priority interventions on which the municipality will embark in the **period 2022 – 2027**.

Table 33: Agricultural Interventions for 2022 – 2027

Project Rating												
©	Project completed.	<u></u>	Project in progress.	8	Not completed / No budget available / District Function / Provincial Function							

Table 34: Agricultural Interventions

Propose	d Municipal Action of the Western		of the Strategic F ent of Agricultur		Tare	get an	d Progi	ess Ra	ting	
Priority Area	Desired Municipal Deliverable	Status Quo within Municipality	Proposed Local Intervention (appropriate municipal action)	Timeframe to deliver (Short / medium / long term or ongoing)	2022/23	2023/24	2024/25	2025/26	2026/27	Performance Comment
Farmer	Lease agreement for use of commonage land (e.g. Terms of the lease, roles and	In 2020, two (2) land parcels were identified and	Through the Municipal Agricultural Land Policy, the municipality aims to	Medium /	2	4	2	2	2	Sixteen (16) farming applications have been received. Assessments of farming applications have been completed. Four applications
Farmer Support	and responsibilities of each party, preference for individual agreements, and need for longer leases)	advertised for emerging farmers. The process is to be finalised.	identify and allocate an additional 10 parcels of land for emerging farmers	long term	=	@	n/a	n/a	n/a	were shortlisted for potential allocation on the two portions of available land. An item was prepared for the council, and the four portions of land were
	Infrastructural development that supports	nfrastructural Land Policy, vibrant development the equital			2	4	2	2	2	approved and allocated to the successful applicants. In the first quarter of 2024, the Executive Mayor
Market Access	agriculture development value chain and market access	aims to identify and allocate an additional 10 parcels of land for emerging farmers.	sustainable rural communities with food security for all	Medium / long term	=	©	n/a	n/a	n/a	and a representative from the Office of the Minister will conduct an officion handover.

6.8 Stellenbosch Municipality Operational Support Plan

The projects listed in the table below were identified as projects / programmes / initiatives that would require assistance and funding from other spheres of government:



Table 35: Stellenbosch Municipality Operational Support Plan

Project / Programme / Initiative	Responsible Internal Department / Agency	Action/s	Estimated Funds
Climate Change Adaptation Strategy (Alien Clearing, River Management and Wildfire Management	Department Community Service	Implementation of Alien Clearing, River Management and Wildfire Management Plans.	R2 000 000
		Kayamandi Town Centre: To obtain development rights/township establishment.	R2 000 000
Mega-human settlement project monitoring	Department: Housing Development	Jamestown: Housing (Phase 2, 3 and 4): To obtain development rights / township establishment.	R1 500 000
		Erf 7001 and other possible sites for mix-used development in Cloetesville: To obtain development rights / township establishment.	R1 000 000
Stellenbosch Municipality: Resource Resilience: Municipal Energy Resilience	Municipality / DLG / Water Services	Financial support is required for the development of pico hydropower units.	n/a
Stellenbosch Municipality: Resource Management Resilience: Water Management Resilience	Stellenbosch Municipality and DLG	Financial support is required for the development of real-time management control centres.	n/a
Improvements to public transport facilities in rural and semi-rural areas within the Stellenbosch Municipal area	Department: Roads, Stormwater and Transport	Upgrading and implementing new Taxi and Bus stops in rural and semi-rural areas within the Stellenbosch municipal area.	n/a
Improvements to the NMT network in rural and semi- rural residential settlements located within the Stellenbosch Municipal area	Department: Roads, Stormwater and Transport	Construction of Sidewalks and NMT facilities in rural and semi-rural residential settlements located within the Stellenbosch Municipal area.	n/a
Compilation of the Adam Tas Corridor Local Spatial	Department: Development	Compilation of a Local SDF for the Adam Tas Corridor Study Area.	n/a
Development Framework	Planning (Spatial Planning)	The Compilation of a Land Use Framework to develop a Development Incentive Overlay Zone (Urban Development Zone).	Tiya
Compilation of a Klapmuts Local Spatial Development Framework	Department: Development Planning (Spatial Planning)	Inclusion of Klapmuts within the Cape Metro Regional Spatial Implementation Framework ("RSIF") in partnership with WCG; CoCT; Cape Winelands District and Drakenstein Municipality which focuses on the following themes: \$\displaystrict{\text{Smart City Concept;}}{\text{Economic Development and Job}}{\text{Creation; and}}\$	n/a
Other Projects, policies, frameworks, programmes, and housing pipeline projects outside of the priority areas	Department: Development Planning (Spatial Planning)	Draft Economic Development Strategy (an Approach to Stimulate Economic Growth). Inclusionary Housing Policy. Jamestown Housing Project. De Novo. Vaaldraai. Jonkershoek. Erf 7001, Stellenbosch (Soekmekaar).	n/a



6.9 Gender Mainstreaming

Gender mainstreaming is the process of assessing the impact on women and men of any planned development projects, including policies and programmes. It is a strategy for making women's as well as men's concerns and experiences an integral dimension in the planning, implementation, monitoring, and evaluation of projects and programmes in all areas of governance, economics, basic services, and social spheres. The ultimate goal of gender mainstreaming in the municipality is to achieve gender equality at all levels of service delivery. The United Nations Organisation defines gender equality as equal rights, responsibilities, and opportunities for women and men. It implies that the interests, needs, and priorities of both women and men are taken into consideration in the planning, decision-making, and performance of organisational functions.

Gender mainstreaming is one of the SDGs and District Development Model (DDM) objectives. The SDG (Gaol 5) and DDM advocate that the government should aim for gender equality, empower all women and girls, and ensure inclusivity through gender-responsive budgeting based on the needs and aspirations of our people and communities at a local level. In support of the SDG and DDM objectives, the Stellenbosch Municipality aims to establish an environment that encourages gender mainstreaming interventions at the municipal level. Although priority issues identified by the different segments of the community cannot be addressed at once due to sufficient resources, the municipality is implementing interventions as a start to address gender and gender mainstreaming.

Gender mainstreaming will require the municipality to shift in organisational cultures and ways of thinking, as well as in the goals, structures, and allocation of resources. Through the IDP and in support of the SDG and DDM objectives, the Stellenbosch Municipality will make an effort to incorporate gender into each phase of planning. As a stepping stone to incorporating gender in municipal planning, it will take the form of identifying key gender indicators linked to the projects and programmes encapsulated in the 5th Generation IDP 2022 – 2027. The table below on the gender matrix will be revised during the 3rd Review of the 5th Generation IDP 2022 – 2027 to allow directorates the opportunity to shift to a level of implementing projects, programmes, and policies that take into account the principles of gender mainstreaming as stipulated below:

- Gender-sensitive language;
- Gender-specific data collection and analysis;
- Equal access to and utilisation of services;
- Women and men are equally involved in decision-making; and
- Equal treatment is integrated into steering processes.

The benefits of incorporating gender outcomes into the IDP will be:

- Positive impact on individuals, organisations, and at a societal level;
- Acceleration of implementation of Sustainable Development Goals (SDGs);
- Higher rate of growth and development;
- Improved resource management;
- Improved productivity; and
- By examining the overall situation of women and men across municipalities, a stronger analysis could provide a basis for identifying their specific needs and assessing whether certain groups of women and men could be adversely affected by development programmes and projects.

6.9.1 Gender Interventions

In terms of integrated planning and streamlining governance processes, the Department: Community Development and the Provincial Department: Social Development signed an MOU to collectively focus on various programmes with gender as one of the focal points. This includes the implementation



of empowering programmes for women, reaching out to single mothers, hosting the 16 Days of Activism / Gender-Based Violence, and establishing a Gender-Based Violence Forum.

The implementation of gender-specific programmes is depicted in the table below:

Table 36: Gender-Based Interventions

Key Activity / Project / Programme / Initiative (measurable action)	Description of Unit of Measurement	Performance Comment
Establishment of the Greater Stellenbosch GBV Forum	Number of Greater Stellenbosch GBV Forums established by 30 June 2024	The IDP deliverable was omitted from the DSD MOU. However, DSD is to establish a GBV Forum. This will be included in an addendum to the MOU.
Hosting of 16 days of activism event	Number of 16 days of activism events hosted by 30 November	The 16 days of activism event will be hosted each financial year for the period 2022 – 2027. This programme is linked to the Mayoral Outcome, to create safer environments for communities. Implementation and monitoring of the programme will be on a departmental level.



6.9.2 Gender Disaggregated Matrix¹

Disaggregating information by gender, count males and females separately when gathering information on projects and programmes. Gender-disaggregated data is important because it will assist the municipality to see whether an initiative is successful at targeting and benefiting women and men. The indicators specify that all data about target groups and beneficiaries will be gender disaggregated.

Table 37: Gender Disaggregated Matrix

			In dia stay Description		Target - 2027		get 2/23	Target 2023/24		Tar 2024		Tar:			get 6/27
Directorate	Department		Indicator Description	M	F	M	F	м	F	M	F	M	F	M	F
		1.		Gov	ernance	and Inst	itutional	Structure							
Corporate Services	Human Resource Management	1.1	Percentage of seats held by males and females in the Council	53%	48%	53%	48%	53%	48%	53%	48%	53%	48%	53%	48%
Corporate Services	Council Support	1.2	Percentage of ward committee members, disaggregated by gender	61%	39%	61%	39%	61%	39%	61%	39%	61%	39%	61%	39%
Corporate Services	Human Resource Management	1.3	Percentage of males and females in top management	66.7%	33.3%	66.7%	33.3%	66.7%	33.3%	66.7%	33.3%	66.7%	33.3%	66.7%	33.3%
Corporate Services	Human Resource Management	1.4	Percentage of males and females in management	80%	20%	80%	20%	80%	20%	80%	20%	80%	20%	80%	20%
Corporate Services	Human Resource Management	1.5	Percentage of male and female employees in Stellenbosch Municipality (permanent)	63.3%	36.7%	63.3%	36.7%	63.3%	36.7%	63.3%	36.7%	63.3%	36.7%	63.3%	36.7%
Corporate Services	Human Resource Management	1.6	Percentage of professionally qualified and experienced specialists and mid-management, disaggregated by gender	53.4%	46.6%	53.4%	46.6%	53.4%	46.6%	53.4%	46.6%	53.4%	46.6%	53.4%	46.6%
Corporate Services	Human Resource Management	1.7	Percentage of skilled technical and academically qualified workers, junior management, supervisors, foremen, and superintendents, disaggregated by gender	52.9%	47.1%	52.9%	47.1%	52.9%	47.1%	52.9%	47.1%	52.9%	47.1%	52.9%	47.1%
Corporate Services	Human Resource Management	1.8	Percentage of semi-skilled and discretionary decision-making employees, disaggregated by gender	63.2%	36.8%	63.2%	36.8%	63.2%	36.8%	63.2%	36.8%	63.2%	36.8%	63.2%	36.8%

¹ The 5-year and outer-year targets will be revised during the public participation period in April 2024.



			Indicator Description		Target – 2027		get 2/23		get 3/24	Tar 2024	get 4/25	Tar. 2025		Tar <u>.</u> 2026	get 6/27
Directorate	Department			М	F	М	F	M	F	M	F	M	F	M	F
Corporate Services	Human Resource Management	1.9	Percentage of unskilled and defined decision- making employees, disaggregated by gender	80.2%	19.8%	80.2%	19.8%	80.2%	19.8%	80.2%	19.8%	80.2%	19.8%	80.2%	19.8%
Corporate Services	Human Resource Management	1.10	Percentage of non-permanent employees (incl. EPWP, conditional grants, and provincial grants) disaggregated by gender	60%	40%	60%	40%	60%	40%	60%	40%	60%	40%	60%	40%
Municipal Manager	IDP / PMS / PP	1.11	Percentage of IDP public participation meeting attendance, disaggregated by gender	50%	50%	50%	50%	50%	50%	50%	50%	50%	50%	50%	50%
		2.			Acc	ess to Re	sources								
Corporate Services	Human Resource Management	2.1	Number of employees receiving training, disaggregated by gender	699	327	219	67	120	65	120	65	120	65	120	65
Corporate Services	Human Resource Management	2.2	Number of employees awarded municipal bursaries, disaggregated by gender	73	75	13	15	15	15	15	15	15	15	15	15
		3.			Acce	ss to Basi	c Service	es							
Planning and Economic Development	Informal Settlements	3.1	Percentage of males and females that benefit from the installation of toilets in informal settlements*	100%	100%	100%	100%	100%	100%	100%	100%	100%	100%	100%	100%
Planning and Economic Development	Informal Settlements	3.2	Percentage of males and females that benefit from the installation of stand-alone water tapes in informal settlements*	100%	100%	100%	100%	100%	100%	100%	100%	100%	100%	100%	100%
		4.			Ec	onomic (Growth								
Planning and Economic Development	Development Planning	4.1	Percentage of Municipal Jobseekers Database Registrations, disaggregated by gender	40%	60%	37%	63%	44%	56%	40%	60%	40%	60%	40%	60%
Planning and Economic Development	Development Planning	4.2	Percentage of business licences approved, disaggregated by gender	70%	30%	81%	19%	76%	24%	70%	30%	70%	30%	70%	30%
Planning and Economic Development	Development Planning	4.4	Percentage of lease agreements for use of commonage land signed, disaggregated by gender	60%	40%	84%	16%	75%	25%	70%	30%	70%	30%	70%	30%
Financial Services	Supply Chain Management	4.5	Number 100% male and female-owned service providers registered on the SCM database	ТВС	ТВС	ТВС	TBC	ТВС	ТВС	ТВС	TBC	ТВС	TBC	ТВС	ТВС

Draft 2nd Review of the 5th Generation Integrated Development Plan 2022 – 2027



					r Target – 2027		get 2/23		get 3/24		get 4/25	Tar 2025			get 6/27
Directorate	Department		Indicator Description	M	F	M	F	м	F	м	F	M	F	M	F
Financial Services	Supply Chain Management	4.6	Number of 100% male and women-owned service providers appointed as service providers	ТВС	TBC	TBC	ТВС	ТВС	ТВС	TBC	TBC	ТВС	TBC	TBC	ТВС
		5.			Econo	mic Emp	owerme	nt							
Planning and Economic Development	Housing Administration	5.1	Number of registered applicants on the housing demand database, disaggregated by gender	8378	10011	8378	10011	8378	10011	8378	10011	8378	10011	8378	10011
Planning and Economic Development	Housing Administration	5.2	Number of title deeds handover to beneficiaries, disaggregated by gender	60%	40%	60%	40%	60%	40%	n/a	n/a	n/a	n/a	n/a	n/a
Planning and Economic Development	Housing Administration	5.3	Number of male and female-headed household beneficiaries in new housing developments	68	87	68	87	n/a	n/a	n/a	n/a	n/a	n/a	n/a	n/a
Planning and Economic Development	Housing Administration	5.4	Number of disabled male and female-headed household beneficiaries in new housing developments	1	4	1	0	1	1	1	1	1	1	1	1
Planning and Economic Development	Housing Administration	5.5	Number of Housing Consumer Education (HCE) attendees, disaggregated by gender	100	100	20	20	20	20	20	20	20	20	20	20
Planning and Economic Development	Development Planning	5.6	Percentage of attendees at SMME workshop, disaggregated by gender	60%	40%	60%	40%	60%	40%	60%	40%	60%	40%	60%	40%
Community and Protection Services	Community Development	5.7	Number of participants in accredited training programmes, disaggregated by gender	99	93	19	13	20	20	20	20	20	20	20	20
Community and Protection Services	Community Development	5.8	Number of participants in programmes for vulnerable groups (Youth, Elderly and Disability)	1287	3061	807	2581	120	120	120	120	120	120	120	120

Note: All residents, regardless of gender, benefit from the installation of ablution facilities and water points in an informal settlement. The facilities are gender-neutral and hence 100% beneficial to all genders.



CHAPTER 7:

Sector Plans and Implementation

7.1 Introduction

The municipality has several medium- and longer-term sector plans that direct the implementation of the different functional areas. These plans form an integral part of the Integrated Development Plan (IDP).

Although the time periods for sector plans and the IDP differ (e.g., the mSDF has a 20-year horizon, the IDP has a 5-year horizon, and sector plans can be revised annually), the IDP and sector plans inform each other mutually. Like the IDP, sector plans are subject to periodic review. Alignment between sector plans and the IDP allows for more effective budgeting integration.

Other service delivery implementation processes include:

Figure 30: Service Delivery Implementation Plans





7.2 The relationship between the Sector Plans and Strategies

Sector plans need to support and reinforce each other to have meaning and assist in the sustainable development of the municipal area. The table below illustrates how different key sector plans inform and direct each other.

Table 38: The relationship between sector plans

Sector Plan	Spatial Development Framework	Human Settlements Plan	Integrated Transport Plan	Infrastructure Master Plans
Municipal Spatial Development Framework (mSDF)		 Identifies areas for the satisfaction of human settlement needs Designates areas for developmental needs. Indicates areas desirable for a specific nature and form of urban development. Indicates areas desirable for conservation. Spatially, it reflects the distribution of community facilities. Identifies areas to be protected from the settlement (e.g., heritage, agriculture, and natural). Designates housing priority / restructuring areas. Integrates settlement patterns with infrastructure plans. 	 Identifies areas for the satisfaction of human settlement needs. Indicates areas desirable for conservation. Spatially, it reflects the distribution of community facilities. Identifies areas to be protected from the settlement (e.g., heritage, agriculture, and natural). Designates housing priority / restructuring areas. Indicates areas desirable for densification / specific land use / integrated networks. Spatially, it reflects the Council's approved nature and form of urban development. 	 Identifies municipal growth direction Identifies areas to be protected from development (e.g. heritage, agriculture and natural) Identifies priority development areas Identifies infrastructure priority areas
Human Settlements Plan	 Identifies current settlements and interventions that should be accommodated in future planning. Determines settlement needs. Quantifies the extent of demand for various housing typologies. 		 Identifies current settlements and interventions that should be accommodated in future planning. Determines settlement needs. Quantifies the extent of demand for various housing typologies. 	 Identifies current settlements and interventions which should be accommodated in future planning Determines settlement infrastructure needs Quantifies the extent of demand for services according to various housing typologies
Integrated Transport Plan	 Determines the most efficient responses to transport challenges. Identifies transport and traffic priority areas. Shapes future planning according to the most appropriate modal changes and challenges. 	 Identifies transport and road priority areas. Determines development parameters, e.g., parking ratios, access, and standards Shapes settlement planning according to the most appropriate modal changes and challenges. 		 Determines most efficient responses to transport challenges. Identifies transport and traffic priority areas. Shapes future planning according to the most appropriate modal changes and challenges.



Sector Plan	Spatial Development Framework	Human Settlements Plan	Integrated Transport Plan	Infrastructure Master Plans
	Identifies the need for services not provided by the municipality, e.g., SANRAL, Provincial Roads, PRASA, and Transnet.			
Infrastructure Master Plans	 Identifies existing infrastructure capacity / constraints. Identifies interventions required to support growth / infill. Designates priority infrastructure development areas / corridors. Provides for services not provided by the municipality, e.g., Telkom, Eskom, and raw water supply. 	 Identifies existing infrastructure capacity or / constraints. Identifies interventions required to support growth / infill. Provides for services not provided by the municipality, e.g. Telkom, Eskom, raw water supply. 	 Identifies existing infrastructure capacity or / constraints. Identifies interventions required to support growth / infill. Provides for services not provided by the municipality, e.g., SANRAL, Provincial Roads, PRASA, and Transnet. 	



7.3 Sector Plans and Implementation Strategies

7.3.1 Air Quality Management Plan

Stellenbosch Municipality's 3rd Generation Air Quality Management Plan (AQMP) has been approved by the Council in 2022. This document follows the adoption of the original document approved in 2013 and its first revision in 2018.

7.3.1.1 Vision, Mission, and Goals

Aligned with the Cape Winelands District Municipality's (CWDM) vision for air quality management, the vision for the Stellenbosch Municipality, as defined in the AQMP, is that air quality in the Stellenbosch Municipality is clean and healthy.

The mission statement for achieving the stated vision is:

Air quality in the Stellenbosch Municipality is co-operatively managed for the benefit of present and future generations according to the principles of sustainable development to safeguard health and quality of life, promoting economic and social development.

The goals to achieve the mission of the AQMP are listed below and their linkages to the Western Cape Provincial AQMP (DEA&DP, 2010) and the CWDM AQMP (CWDM, 2012) are highlighted. The three goals for the Stellenbosch Municipality AQMP are:

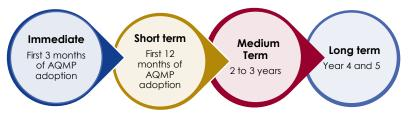
- Goal 1: Air quality governance meets the requirements to effectively implement the AQMP: This goal addresses the regulatory framework and the institutional capacity required in the Stellenbosch Municipality to carry out the air quality function. This links directly to the goal of the AQMP for the Western Cape to 'Ensure effective and consistent air quality management and the goal in the CWDM AQMP of 'Effective air quality management;
- Goal 2: Reduce atmospheric emissions of harmful pollutants: This goal aims to manage activities that impact air quality to reduce the emissions of harmful pollutants and associated impacts on human health and well-being. This links directly to the provincial AQMP goal to 'Ensure effective and consistent compliance monitoring and enforcement and 'To ensure that health-based air quality standards are attained and continually met'. It also links to the CWDMAQMP goal of 'Effective air quality management through an 'Emission reduction strategy; and
- Goal 3: Systems and tools are established to effectively implement the AQMP: This goal refers to the systems and tools required for effective AQMP implementation, the cornerstone of which is an Air Quality Management System (AQMS). The development of AQMS links directly to the provincial AQMP goal, 'To ensure effective and consistent air quality management through the development of AQM systems. It also links to the CWDM AQMP goal of developing an AQMS. An AQMS is a fundamental unit in the management of air quality in an area, incorporating the necessary technical elements that provide information on the status of air quality (D: EA&DP, 2010). Included in this goal is the need for stakeholders to actively participate in AQM in the Stellenbosch Municipality, which links to the provincial AQMP goal 'To continually engage with stakeholders to raise awareness concerning air quality. It also links to the CWDM AQMP goal to 'Promote communication concerning air quality management.
- Goal 4: This goal aims to improve the understanding of the impact that climate change is likely to have on the municipality and to implement measures to mitigate such an impact.



7.3.1.2 Time frames

The timeframes defined for the Implementation of the AQMP are:

Figure 31: AQMP Time frames



The following immediate items were included in the AQMP:

Table 39: Items in AQMP

Objective	Activity	Responsibility
Sufficient capacity and competence exist to perform the air quality management function.	Identify capacity and competency needs.	Council
The AQMP is included in the IDP.	Prepare air quality input for inclusion in the IDP. Ensure adequate funding in the IDP for AQMP implementation.	Air Quality Officer, Council
A regulatory framework exists in the municipality for air quality management.	Develop an air quality by-law.	Air Quality Officer, Council
Emissions from waste burning are reduced.	Enforcement of the by-law.	Air Quality Officer
An Air Quality Management System exists in Stellenbosch Municipality, including an emission inventory, ambient air quality monitoring, and reporting.	Prepare an annual report on progress with AQMP implementation and the state of air quality, including emissions, ambient data, and complaints.	Air Quality Officer
Stakeholders participate in AQ management	Participate and provide input / comment on development planning (e.g. EIA, SDF, SEMF).	Air Quality Officer
Dust management	Respond to and attend to odour and dust complaints.	Air Quality Officer
Noise pollution management	Respond and attend to noise complaints.	Air Quality Officer

Stellenbosch Municipality relies on data from the province's monitoring station situated at CWDM in Stellenbosch town to determine air quality or atmospheric emissions. This data is reported on by the relevant Environmental Health Official from CWDM.

7.3.2 Environmental Management Plan

Stellenbosch Municipality is continuously developing its capacity to protect the environment within its boundaries and to strive towards a municipality and communities that recognise the vital importance of their rich natural capital and manage these in a manner that ensures sustainability and fulfils the needs of all concerned.

To this effect, Stellenbosch Municipality has developed the Stellenbosch Environmental Management Framework (SEMF), approved by the Council as a sector plan for the Municipal Spatial Development Framework. The SEMF is a municipal strategic environmental management policy that responds to and complies with the relevant statutes and directives.



Stellenbosch Municipality also implemented its Invasive Alien Plant Management Plan (IAP Management Plan), prepared in terms of the National Environmental Management: Biodiversity Act, 2004 (Act No. 10 of 2004), completed during the 2017/18 financial year. This document has been reviewed and adopted by the Council in 2022 and the Department of Forestry, Fisheries, and the Environment (DFFE). Stellenbosch Municipality reports annually to DFFE on the implementation of its IAP Management Plan.

The Stellenbosch Municipality owns various properties regarded as nature areas. Three of these areas have formally been designated as conservation areas. These are Mont Rochelle Nature Reserve, Jan Marais Park (a nature reserve), and Papegaaiberg Nature Reserve. The Stellenbosch Municipality is in the process of putting environmental management plans (EMPs) in place for all these areas, including areas that are not formally declared as protected areas. The status of these is as follows:

- Mont Rochelle Nature Reserve: approved by the Council in 2022 and will be reviewed in 2026;
- Papegaaiberg Nature Reserve: An approved EMP is in place and is currently up for a 5-year review;
- Jan Marais Nature Reserve: Final draft EMP prepared;
- Paradyskloof Nature Area: approved by the Council in 2019 and will be reviewed in 2024; and
- \$ Ida's Valley / Botmaskop Nature Area: Approved by Council in 2023, to be reviewed in 2027.



7.3.2.1 Implementation Plan: Environmental Management Plan

Table 40: Summary Results: EMP - IDP Deliverables 2022 - 2027

Rating	Progress Description	2022/23	2023/24
©	Project completed	3	0
(2)	Project in progress.	1	1
8	Not completed / No budget available / District Function / Provincial Function	0	0
N/A	IDP Deliverable Not Yet Measured (outer financial years)	0	0
Total IDP Deliverabl	es es	4	1

Table 41: Implementation: Environmental Management Plan

			Fundin	g Type	е							P	roject Rating
A	Municipal Funding	•	Grant Funding		External Loan / Funding	×	No funding required	©	Project completed.	=	Project in progress.	8	Not completed / No budget available / District Function / Provincial Function

		IMPLE	MENT	ATION PLAN:	ENVIRONMEN [®]	TAL MANAGI	MENT								
IDP	Var Askirika / Praiask /		get	Year 1 Target	Year 2 Target	Year 3 Target	Year 4 Target	Year 5 Target	Туре		Prog	gress Ro	ating		Performance
Ref No	Key Activity / Project / Programme / Initiative (measurable action)	Description of Unit of Measurement	5-year target	2022/23	2023/24	2024/25	2025/26	2026/27	Funding 1	2022/23	2023/24	2024/25	2025/26	2026/27	Comment
ТВС	Review the Stellenbosch Invasive Alien Plant Management Plan	Number of Stellenbosch Invasive Alien Plant Management Plans reviewed by 31 March	1	1	n/a	n/a	n/a	n/a	A	©	n/a	n/a	n/a	n/a	Target achieved.
ТВС	Submit the Mont Rochelle Nature Reserve EMP to the Municipal Manager	Number of Mont Rochelle Nature Reserve EMP submitted to the Municipal Manager by 31 March	1	1	n/a	n/a	n/a	n/a	A	©	n/a	n/a	n/a	n/a	Target achieved.
ТВС	Review the Papegaaiberg Nature Reserve EMP	Number of Papegaaiberg Nature Reserve EMPs reviewed by 30 June	1	n/a	1	n/a	n/a	n/a	•	n/a	:	n/a	n/a	n/a	A review of the Papegaaiberg Nature Reserve EMP is in progress and is to be completed by 30 June 2024. Cape Nature to provide input on the revised document.



		IMPLE	MENTA	ATION PLAN:	ENVIRONMEN1	AL MANAG	EMENT								
IDD	Mars Andreits (Duntant)		get	Year 1 Target	Year 2 Target	Year 3 Target	Year 4 Target	Year 5 Target	Туре		Prog	gress Ro	ating		Performance
IDP Ref No	Key Activity / Project / Programme / Initiative (measurable action)	Description of Unit of Measurement	5-year target	2022/23	2023/24	2024/25	2025/26	2026/27	Funding T	2022/23	2023/24	2024/25	2025/26	2026/27	Comment
TBC	Submit the Jan Marais Nature Reserve EMP to the Municipal Manager	Number of Jan Marais Nature Reserve EMPs submitted to the Municipal Manager by 30 June	1	1	n/a	n/a	n/a	n/a	A	(2)	n/a	n/a	n/a	n/a	The existing plan remains relevant to the Nature Reserve's status. Reference documents that have not been approved yet will also be cited in the documents. The management authority provides input in the review and revision of the policy, and based on the priority list, Jan Marais is rated as a P2.
ТВС	Review the Paradyskloof Nature Area EMP	Number of Paradyskloof Nature Area EMPs reviewed by 30 June	1	n/a	n/a	1	100	n/a	A	n/a	n/a	n/a	n/a	n/a	
ТВС	Submit the Ida's Valley / Botmaskop Nature Area EMP to the Municipal Manager	Number of Ida's Valley / Botmaskop Nature Area EMPs submitted to the Municipal Manager by 30 June	1	1	n/a	n/a	n/a	n/a	A	©	n/a	n/a	n/a	n/a	Target achieved. Submitted to the Municipal Manager on 28 February 2023.



7.3.3 Integrated Human Settlement

7.3.3.1 Overview

An Integrated Human Settlement Plan (IHSP) is the road map for the provision of all forms of housing within a municipal area. This plan is closely linked to the municipal IDP and the Municipal SDF.

The aim of the Integrated Human Settlements Plan (IHSP) is therefore to:

- To outline the municipality's implementation plan for providing for the housing needs of its steadily growing and increasing population.
- To enable the municipality to prepare funding applications for submission to the Provincial Department of Infrastructure (branch Human Settlements) (PDoI) that are consistent with funding conditions and included in the municipal IDP and Housing Pipeline as per Provincial Department of Infrastructure guidelines is a requirement; and
- To inform the municipal Housing Pipeline spanning over ten years, reflected in five-year periods, the funding required in the Provincial Department of Infrastructure's Business Plan.

The IHSP will therefore not only comply with the requirements of the National Housing Act, whereby the municipality is obliged to facilitate the delivery of housing opportunities as part of their municipal function but will also develop a credible Housing Pipeline and operational models for human settlement development within the WC024.

7.3.3.2 Housing Pipeline

The PDoI requires that every municipality must have a Housing Pipeline. The Housing Pipeline is premised on a **five-year horizon** and serves as the planning and budgeting tool for the implementation of Human Settlements initiatives. Each municipality's Housing Pipeline is an integral component of the Provincial Department of Human Settlements' Business Plan.

It is required that the Housing Pipeline must be reviewed annually. The latest review of the Housing Pipeline was approved by the Council in March 2023. This revision includes the following:



Figure 32: Housing Pipeline Time Frame, Objective and Estimate Cost

The objective of the Housing Pipeline is to place more emphasis on the following housing types or programmes:

- Social housing (the National Minister of Human Settlements approved Stellenbosch as a restructuring town and restructuring zones in November 2016);
- Provision of serviced sites;
- Access to affordable housing (GAP housing);
- Upgrading of Informal settlements; and



Mixed-use housing (which includes formalised homeownership especially employer housing).

The estimated cost of this programme will be approximately R10 billion over 15 years.

- Upgrading of informal settlements, (La Rochelle, Klapmuts, Langrug, and Franschhoek);
- Access to basic services (ABS);
- Jamestown, Farm 527 (phases 2, 3, and 4);
- Upgrading of Zone O, Kayamandi;
- Enumeration of people on farms and backyarders;
- Rectification of Cloetesville subsidy houses at The Steps and Orlean Lounge;
- Frf 7001, Cloetesville (known as "Soek-mekaar");
- Upgrade of the Kayamandi CBD; and
- Northern Extension.

7.3.3.3 Upgrading of Informal Settlements

The municipality manages and coordinates the upgrading of informal settlements through the following broad objectives:

- In-situ upgrading of informal settlements;
- Upgrade informal settlements through the provision of basic services;
- Develop emergency housing sites geared to accommodate evictees;
- Enumerate / undertake demographic surveys of identified informal settlements;
- Facilitate tenure security in informal settlements;
- Assist in short-term job creation through linkages with the Expanded Public Works Programme (EPWP) and longer-term job creation through upgrading programmes;
- Facilitate capacity-building and training for residents and stakeholders through direct service provision and partnerships with outside agencies; and
- Manage the provision of services and development programmes to informal settlements.

7.3.3.4 Informal backyard dwellings

The municipality, through the Housing Pipeline is actively attempting to address the needs and plight of backyard dwellers within the municipal area. Currently, it is required to be registered on the Housing Demand Database, and hopefully, this will result in a permanent dwelling in one of the Council's housing projects. This process is long and tedious, and the chance of actually obtaining a formal house is very slim. Therefore, the Council is actively researching ways in which the service (and basic services) to backyard dwellers can be improved through its various housing programmes, (especially Social Housing (affordable rental)).

7.3.3.5 Social Housing

Stellenbosch Municipality was approved as a Restructuring Town in March 2017 by the National Minister of Human Settlements. This approval included the confirmation of the various Restructuring Zones within the municipality, and the latter culminated in a Council decision instructing the administration to attract social housing institutions (SHIs) and / or other development agencies (ODAs) to effect the municipality's social housing programme.

This programme aims to ensure improved quality of life for communities through a rental housing programme. This process of integration speaks to the importance of:

- Economic sustainability: affordability, access to economic opportunities, and promoting job creation via the multiplier effect associated with building medium-density housing stock, etc.;
- Social sustainability: social integration between various income groups, access to educational, recreational, and health facilities, etc.; and



Ecological sustainability: conservation of scarce resources.

The figure below depicts areas that have been declared **restructuring zones** for Stellenbosch Municipality.

Figure 33: Restructuring Zones as indicated in green



7.3.3.6 The Western Cape Housing Delivery Model

In 2020, the National Department of Human Settlements (NDoHS) issued a letter to the Provincial Department of Human Settlements (PDoHS) regarding the new directives for human settlement projects. The letter stated that the delivery of top structures was fiscally unsustainable, and therefore there is a need to downscale the delivery of top structures to prioritise the delivery of enhanced service sites. The four newly prioritised categories for the top structure of the letter were:

- The elderly;
- Military veterans;
- Persons with disabilities: and
- Child-headed households.

Considering the correspondence received from the NDoHS, the PDoHS added it to the above-existing priority categories:

- Backyard residents; and
- Person, longest on the waiting list.

After consultation with the National Department, the PDoHS confirmed that all new project applications received from municipalities, which include top structures, must adhere to the above criteria. All the supporting applicable beneficiary approval information must be attached to the top structure project application.



7.3.3.7 Priority Human Settlements and Housing Development Areas (PDSHDA)

In 2020, the Minister of Human Settlements Gazetted the declaration of Priority Human Settlements and Housing Development Areas (PHSHDAs). The PHSHDAs intend to advance Human Settlements Spatial Transformation and Consolidation by ensuring that the delivery of housing is used to restructure and revitalise towns and cities, strengthen the livelihood prospects of households, and overcome apartheid spatial patterns by fostering integrated urban forms.

The PHSHDAs are underpinned by the principles of the National Development Plan (NDP) and the allied objectives of the National Spatial Development Framework (NSDF) and the Integrated Urban Development Framework (IUDF), which include:

- Spatial Justice: reversing segregated development and creating poverty pockets in the peripheral areas, integrating previously excluded groups, and resuscitating declining areas;
- Spatial efficiency: consolidating spaces and promoting densification and efficient communication patterns;
- * Access to connectivity, economic and social infrastructure: ensure the attainment of basic services, job opportunities, transport networks, education, recreation, health, and welfare to facilitate and catalyse increased investment and productivity;
- * Access to adequate accommodation: the emphasis is on the provision of affordable and fiscally sustainable shelter in areas of high need; and
- Provision of quality housing options: ensure that different housing typologies are delivered to attract different market segments of appropriate quality and innovation.

The emphasis is placed on synchronising national housing programmes in these priority human settlements and housing development areas, namely:

- Integrated Residential Development Programme provides a tool to plan, fund, and develop integrated settlements that include all the necessary land uses, housing types, and price categories to create integrated communities. It provides for subsidised as well as finance-linked housing, social and rental housing, and commercial, institutional, and other land use to be developed.
- Social Housing Programme in Restructuring Zones provides for social housing located in specific, defined localities (mostly urban), which have been identified as areas of opportunity (largely economic) where the poor have limited or inadequate access to accommodation and where the provision of social housing can contribute to redressing structural, economic, social, and spatial dysfunctionalities. It is also aimed at improving and contributing to the overall functioning of the housing sector, and particularly the rental sub-component thereof, especially insofar as social housing can contribute to widening the range of housing options available to the poor.
- Informal Settlements Upgrading Programme provides for the structured in situ upgrading of informal settlements to address the social and economic exclusion of communities. It remains evident that informal settlements provide new migrants and the urban poor with an affordable point of access to towns and cities, although they are also associated with high degrees of physical and social vulnerability.
- Finance Linked Individual Subsidy Programme provides for the creation of an inclusive and vibrant residential property market that can provide state assistance to households who are unable to independently access housing credit to become upwardly mobile and progress up the housing ladder.
- The Special Presidential Package (SPP) Programme on Revitalisation of Distressed Mining Communities by developing and implementing human settlement spatial transformation plans for identified mining areas.



- Enhanced People's Housing Process provides for a process in which beneficiaries actively participate in decision-making over the housing process and housing product and make a contribution in such a way that:
 - o Beneficiaries are empowered individually and collectively;
 - o Various partnerships are created;
 - Social capital is retained and expanded upon, and 4) housing is valued as an asset far beyond its monetary value; and
 - o Housing is valued as an asset far beyond its monetary value.

The current status of the PHSHDA for Stellenbosch Municipality, namely:

- The "Stellenbosch Urban Core Priority Human Settlements and Housing Development Area (PHSHDA) was formally gazetted on 15 May 2020 (Government Gazette No. 43316) and consists of the neighbourhoods of Jamestown, Kayamandi, and Central Stellenbosch;
- To date, the Housing Development Agency (HDA), with assistance from the Provincial Department of Human Settlements (PDoHS), has undertaken a Status Quo Analysis in preparation for the drafting of the Stellenbosch PHSHDA Development Plan. The Status Quo Analysis has been completed and will inform the drafting of the Development Plan going forward; and
- The PDoHS, Stellenbosch Municipality, and the HDA will proceed with the drafting of the Stellenbosch PHSHDA Development Plan shortly.

The figure below depicts areas that have been declared as Priority Human Settlements and Housing Development Areas (PDSHDA):

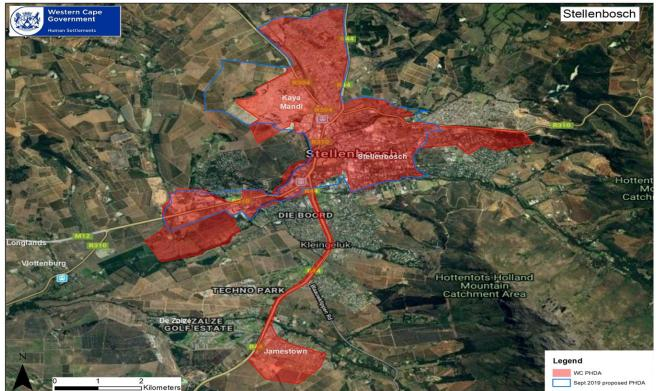


Figure 34: Priority Human Settlements and Housing Development Areas (PDSHDA)

The approved Housing Pipeline is available on request at the Directorate: Planning and Economic Development, on 021 808 8462 or via email at: lester.vanstavel@stellenbosch.gov.za.



7.3.3.8 Implementation Plan: Priority Housing Projects and Upgrading of Informal Settlements

Table 42: Summary Results: Housing Pipeline - IDP Deliverables 2022 - 2027

Rating	Progress Description	2022/23	2023/24
©	Project completed	6	0
(4)	Project in progress.	2	5
8	Not completed / No budget available / District Function / Provincial Function	1	0
N/A	IDP Deliverable Not Yet Measured	0	0
Total IDP Deliverat	oles	9	5

Table 43: Priority Housing Projects and Upgrading of Informal Settlements

	,,		J	9								
		Funding	Type							Project Ratir	ng	
A	Municipal Funding	Grant Funding (CCR / HSDG)	•	External Loan / Funding	×	No funding required	©	Project completed.	(2)	Project in progress.	8	Not completed / No budget available / District Function / Provincial Function

				DIR	ECTORATE: INFRA	ASTRUC1	URE SERVI	CES										
IDP		Key Activity / Project /	Description of		Number of	rget	Year 1 Target	Year 2 Target	Year 3 Target	Year 4 Target	Year 5 Target	уре		Prog	gress Ro	ating		Performance
Ref No	Responsible Department	Programme / Initiative (measurable action)	Unit of Measurement	Project Phase	Housing Opportunities	5-year ta	2022/23	2023/24	2024/25	2025/26	2026/27	Funding 1	2022/23	2023/24	2024/25	2025/26	2026/27	Comment
ТВС	PMU	Construction of Longlands, Vlottenburg (144 Serviced sites)	Percentage of the Longlands, Vlottenburg Capital Budget actually spent by 30 June	Construction	144	90%	90%	n/a	n/a	n/a	n/a	•	©	n/a	n/a	n/a	n/a	Target achieved.



				DIR	ECTORATE: INFRA	ASTRUCT	TURE SERVI	CES										
IDP		Key Activity / Project /	Description of		Number of	rget	Year 1 Target	Year 2 Target	Year 3 Target	Year 4 Target	Year 5 Target	Туре		Prog	gress Ro	ating		Performance
Ref No	Responsible Department	Programme / Initiative (measurable action)	Unit of Measurement	Project Phase	Housing Opportunities	5-year target	2022/23	2023/24	2024/25	2025/26	2026/27	Funding	2022/23	2023/24	2024/25	2025/26	2026/27	Comment
ТВС	PMU	Rectification of Cloetesville: The Steps / Orlean Lounge Houses (Temporary units with toilets erected for temporary relocation of occupants during rectification unit	Percentage of Cloetesville: The Steps / Orlean Lounge Houses rectification Capital Budget actually spent by 30 June	Construction	161	90%	90%	n/a	n/a	n/a	n/a	•	@	n/a	n/a	n/a	n/a	Project to be completed by 30 June 2024.
TBC	PMU	Upgrading of Zone O in Kayamandi	Percentage of the Zone O (in Kayamandi) Capital Budget actually spent by 30 June	Construction will be dealt with in phases	711	90%	90%	n/a	90%	90%	90%	•	8	n/a	n/a	n/a	n/a	Installation of services has commenced. 22 families need to be relocated to enable the completion of phase 1 service sites (178 services).



				DIR	ECTORATE: INFRA	ASTRUCT	TURE SERVI	CES										
IDP		Key Activity / Project /	Description of		Number of	target	Year 1 Target	Year 2 Target	Year 3 Target	Year 4 Target	Year 5 Target	Туре		Prog	gress Ro	ating		Performance
Ref No	Responsible Department	Programme / Initiative (measurable action)	Unit of Measurement	Project Phase	Housing Opportunities	5-year ta	2022/23	2023/24	2024/25	2025/26	2026/27	Funding 1	2022/23	2023/24	2024/25	2025/26	2026/27	Comment
TBC	PMU	Development of the Kayamandi Town Centre	Percentage of the Kayamandi Town Centre development Capital Budget actually spent by 30 June	Implementation	±1 854	90%	n/a	n/a	n/a	n/a	90%	•	n/a	n/a	n/a	n/a	n/a	
TBC	PMU	Development of Erf 64 Kylemore	Percentage of the Erf 64 Kylemore Development Capital Budget actually spent by 30 June	Implementation	±171	90%	n/a	n/a	n/a	90%	90%	•	n/a	n/a	n/a	n/a	n/a	
TBC	PMU	Development of Erf 2183, La Rochelle, Klapmuts	Percentage of Erf 2183, La Rochelle, Klapmuts Development Capital Budget actually spent by 30 June	Planning (service sites)	±100	n/a	n/a	n/a	n/a	n/a	n/a	•	n/a	n/a	n/a	n/a	n/a	There is no budget allocation for the MTREF period 2023/24. The planning processes have all been concluded.
ТВС	PMU and Department: Housing Development	Development of the Northern Extension, Kayamandi	Percentage of Northern Extension, Kayamandi Development Capital Budget actually spent by 30 June	Planning (Mix-used development)	± 5 000 - 6 000	90%	n/a	n/a	n/a	n/a	90%	•	n/a	n/a	n/a	n/a	n/a	



				DIRE	CTORATE: PLANNING	S AND I	CONOM	IC DEVEL	OPMENT									
		Key Activity / Project /				get	Year 1 Target	Year 2 Target	Year 3 Target	Year 4 Target	Year 5 Target	Туре		Pro	gress Ro	ting		
IDP Ref	Responsible Department	Programme / Initiative (measurable action)	Description of Unit of Measurement	Project Phase	Number of Housing Opportunities	5-year target	2022/23	2023/24	2024/25	2025/26	2026/27	Funding Ty	2022/23	2023/24	2024/25	2025/26	2026/27	Performance Comment
ТВС	Housing Development	To obtain development rights on Erf 7001, Cloetesville to establish GAP housing	Percentage of the Erf 7001, Cloetesville annual capital budget actually spent by 30 June	Planning	360 GAP housing	90%	90%	90%	n/a*	n/a*	n/a*	•	©	©	n/a	n/a	n/a	100% of the capital budget was actually spent by 30 June 2023. The land use application was advertised for public comments and concluded on 25 February 2024.
ТВС	Housing Development	Finalise the sub- division plan for Jamestown (Phases 2 and 3)	Percentage of the Jamestown, Phase 2 and 3 annual capital budget actually spent by 30 June	Planning	±2 000 housing opportunities (to	90%	90%	n/a*	n/a*	n/a*	n/a*	•	©	n/a	n/a	n/a	n/a	100% of the capital budget was actually spent by 30 June 2023. The Land Use Application was submitted to MPT for a decision.
ТВС	Housing Development	Obtain development rights for mixed-use development for Jamestown Phase 4	Percentage of the Jamestown, Phase 4 annual capital budget actually spent by 30 June	Planning	be determined per phase)	90%	n/a	90%	n/a	n/a*	n/a*	•	n/a	\(\text{\ti}\text{\texi{\text{\texi{\text{\ti}}}\\ \text{\text{\text{\text{\text{\text{\text{\text{\text{\tex{\tex	n/a	n/a	n/a	PDol approved additional funding for the 2023/24 financial year. This was acknowledged in the mid-year adjustment budget of the municipality.



				DIRE	CTORATE: PLANNING	S AND I	CONOM	IC DEVEL	.OPMENT									
		Key Activity / Project /				rget	Year 1 Target	Year 2 Target	Year 3 Target	Year 4 Target	Year 5 Target	Туре		Prog	gress Ro	iting		
IDP Ref	Responsible Department	Programme / Initiative (measurable action)	Description of Unit of Measurement	Project Phase	Number of Housing Opportunities	5-year target	2022/23	2023/24	2024/25	2025/26	2026/27	Funding Ty	2022/23	2023/24	2024/25	2025/26	2026/27	Performance Comment
TBC	Housing Development	Submit status reports on Social Housing (affordable rental accommodation) on Farms 81/2 and 81/9, Stellenbosch to the Executive Mayor	Number of quarterly status reports on Social Housing submitted to the Executive Mayor	Planning (SHIs and / or ODAs attract)	±250	20	4	4	4	4	4	•	☺	(2)	n/a	n/a	n/a	4 reports submitted by 30 June 2023. Two reports have been submitted by 28 February 2024.
ТВС	Housing Development	To obtain development rights for the Northern Extension, Kayamandi	Percentage of the Northern Extension Kayamandi Development Annual Capital Budget actually spent by 30 June	Planning (Mix-used development)	± 5 000 - 6 000	90%	90%	90%	90%	90%	90%	•	©	©	n/a	n/a	n/a	The land use application was advertised for public comments and concluded on 25 February 2024.
TBC	Housing Development	To obtain development rights for Kayamandi Town Centre	Percentage of the Kayamandi Town Centre annual capital budget actually spent by 30 June	Planning (Mix -used development)	±1 854	90%	90%	n/a*	90%	90%	90%	•	©	n/a	n/a	n/a	n/a	100% of the capital budget was actually spent by 30 June 2023. There are no available funds on the MTREF for 2023/24 financial year.



				DIRE	CTORATE: PLANNING	G AND I	ECONON	IC DEVE	LOPMENT									
		Key Activity / Project /				get	Year 1 Target	Year 2 Target	Year 3 Target	Year 4 Target	Year 5 Target	Туре		Pro	gress Ro	ating		
IDP Ref	Responsible Department	Programme / Initiative (measurable action)	Description of Unit of Measurement	Project Phase	Number of Housing Opportunities	5-year target	2022/23	2023/24	2024/25	2025/26	2026/27	Funding Ty	2022/23	2023/24	2024/25	2025/26	2026/27	Performance Comment
TBC	Housing Development	To obtain development rights for Erf 64 Kylemore	Percentage of the Erf 64 Kylemore annual capital budget actually spent by 30 June	Planning	±171	90%	90%	90%	90%	90%	n/a*	•	©	•	n/a	n/a	n/a	99.20% of the capital budget was actually spent by 30 June 2023. 95% of the capital budget was actually spent by 28 February 2024. The consultants are in the process of concluding the land use application for submission to the Section: Land Use Management. Expenditure will occur as per cashflow and programme.



				DIRE	CTORATE: PLANNING	G AND I	ECONON	IC DEVE	.OPMENT									
		Key Activity / Project /				get	Year 1 Target	Year 2 Target	Year 3 Target	Year 4 Target	Year 5 Target	Туре		Pro	gress Ro	iting		
IDP Ref	Responsible Department	Programme / Initiative (measurable action)	Description of Unit of Measurement	Project Phase	Number of Housing Opportunities	5-year target	2022/23	2023/24	2024/25	2025/26	2026/27	Funding Ty	2022/23	2023/24	2024/25	2025/26	2026/27	Performance Comment
TBC	Housing Development	To obtain development rights La Motte: Farm 1339, Farm 1158 and Farm 1158/1	Percentage of the La Motte: Farm 1339, Farm 1158 and Farm 1158/1 annual capital budget actually spent by 30 June	Planning (Mix-used development)	±1 100	90%	n/a	n/a	90%	90%	n/a*	•	n/a	n/a	n/a	n/a	n/a	An application was submitted to NDoPW&I for a PoA in favour of Stellenbosch Municipality to obtain development rights. There has been no confirmation with regards to the POA; therefore, funding has been removed from the 2023/24 budget.
TBC	Housing Development	To obtain development rights Erf 2183, La Rochelle, Klapmuts	Percentage of the Erf 2183, La Rochelle, Klapmuts annual capital budget actually spent by 30 June	Planning (service sites)	±100	n/a	n/a	n/a*	n/a*	n/a*	n/a*	•	n/a	n/a	n/a	n/a	n/a	There is no budget allocation for the MTREF period 2023/24. The planning processes have all been concluded.

 n/a^* - After obtaining development rights, implementation of the project is dealt with by the Department: Project Management Unit.



7.3.4 Comprehensive Integrated Transport Plan

The National Land Transport Act, 2009 (Act No. 5 of 2009) (NLTA) requires "Type 1" planning authorities (the country's major cities and towns (including Stellenbosch Municipality)) to prepare a Comprehensive Integrated Transport Plan (CITP). Generally, a CITP is considered a mechanism by which planning authorities can plan for, develop, manage, integrate, and provide for all modes of transport in their areas of jurisdiction.

The vision for the municipality's 2023–2028 CITP is as follows: Stellenbosch Municipality has an integrated, effective, and sustainable transport system that unlocks economic opportunities and is accessible, safe, reliable, and affordable to all communities serviced by the municipality.

Pursuant to achieving the vision and addressing user needs, issues, and gaps, the objectives for the transport system for Stellenbosch Municipality over the next 5 years and beyond are as follows (Chapters 2.3 and 2.4 of the CITP):

Figure 35: Objectives for the Stellenbosch Municipality Comprehensive Integrated Transport Plan (CITP)

Sustainable Mobility for All

- Adequate mobility and inclusion of all communities, road users, and pedestrian groups: commuters, scholars, students, tourists, mobility impaired, and persons with disabilities.
 - All mobility options available to travellers are safe, accessible, protect the environment, and preserve heritage.

Land Use and Transport Integration

- Densification at public transport nodes and along key transport corridors.
- Higher-density housing developments within or close to the core and nodes are well served by public transport.
- Diversify types of land use at new nodes to reduce travel, and
- 4. Mixed-use developments are well served by NM³

Road Infrastructure & Parking

- Provides adequate capacity and safe mobility for all modes of transport on all routes, roads, and streets.
- 2. Reduced congestion.
- 3. Minimise the impact of through traffic
- Reduce the impact of extensive on-street parking for private vehicles
- 5. Parking developments that tie in with and promote the use of public transport.
- 6. Acceptable maintenance
- 7. Include universal design principles and
- 8. Maintains the character and heritage of the Stellenbosch and Franschhoek towns.

Public and Non-motorised Transport

- Affordable, safe, secure, and attractive public transport services.
- Access to all communities and areas within the municipal boundary.
- Enhance the role of commuter rail.
 Safe and convenient first- and last-mile (1LM) travel for public transport users.
- Safe and convenient infrastructure and facilities for travellers using NMT as a primary mode, and
- 6. Promote car-free living in the Stellenbosch Municipal area.

Freight Transport

- Designated, controlled, and policed freight route through the Municipal Area.
- through the Municipal Area.

 2. Routes for the transportation of hazardous freight.

Efficient over-load control

Safety and Security

- . Prioritise safety and security of all users
- 2. Monitored, controlled, and executed:
- . Behaviour change programmes to improve mutual consideration of different road users, and

A gendered lens on safe mobility.

Institutional, Funding and Communication

- Integrated planning has broad buy-in and is achievable, understandable, and communicable.
- 2. Transport budget allocations are in line with the future vision for the municipal transportation system.
- 3. Inter-governmental collaboration and coordination.
- 4. Partnerships with the private sector.
- Programmes, projects, and plans include innovation, the introduction of technologies that will promote efficiency and sustainability, and
- Communication strategy and responsive and accountable feedback loops between users and the municipality.



7.3.4.1 Implementation Plan: Comprehensive Integrated Transport Plan (CITP)

Table 44: Summary Results: CITP - IDP Deliverables 2022-2027

Rating	Progress Description	2022/23	2023/24
©	Project completed	3	3
©	Project in progress.	1	2
8	Not completed / No budget available / District Function / Provincial Function	0	0
N/A	IDP Deliverable Not Yet Measured	0	0
Total IDP Deliverable	les control of the second of t	4	5

Table 45: CITP Strategic Interventions

			Fund	ing Ty	pe								Project Rating
4	Municipal Funding	•	Grant Funding	•	External Loan/ Funding	×	No funding required	©	Project completed.	(2)	Project in progress.	8	Not completed / No budget available / District Function / Provincial Function

			IMPLEMENTAT	ION PLA	N: COMPI	REHENSIVE	INTEGRAT	ED TRANS	PORT PLAN	I (CITP)					
	Key Activity/ Project/			target	Year 1 Target	Year 2 Target	Year 3 Target	Year 4 Target	Year 5 Target	Туре		Pro	ogress Ra	ting		
II R	Programme/ Initiative	Description of Unit of Measurement	Project Phase	5-year tc	2022/23	2023/24	2024/25	2025/26	2026/27	Funding	2022/23	2023/24	2024/25	2025/26	2026/27	Performance Comment
TE	Investigations and feasibility reports for a mechanism for the Internal Transport Feeder System from park and ride areas to the CDB	Number of assessment reports for the Internal Transport Feeder System completed by 30 June	Inception / Feasibility	1	n/a	n/a	n/a	1	n/a	^	n/a	n/a	n/a	n/a	n/a	The target has been moved to the 2025/26 financial year. Park and ride feasibility studies are currently underway to establish the type of facility and location. On the conclusion of this study, the municipality will commence with the park and ride study.



			IMPLEMENTAT	ION PLA	N: COMPI	REHENSIVE	INTEGRAT	ED TRANS	PORT PLAN	I (CITP	2)					
	Key Activity/ Project/			target	Year 1 Target	Year 2 Target	Year 3 Target	Year 4 Target	Year 5 Target	Туре		Pro	ogress Ra	ting		
IDP Ref	Programme/ Initiative (measurable action)	Description of Unit of Measurement	Project Phase	5-year ta	2022/23	2023/24	2024/25	2025/26	2026/27	Funding 1	2022/23	2023/24	2024/25	2025/26	2026/27	Performance Comment
ТВС	Facilitating the implementation and optimisation engagements of the Public Transport System	Number of implementation and optimisation engagements of the Public Transport System facilitated by 30 June	Ongoing, forming part of the internal operational programme	5	1	1	1	1	1	A	©	©	n/a	n/a	n/a	Target achieved.
ТВС	Submission of assessments reports for management of park and ride facilities to the Municipal Manager	Number of assessments reports for management of park and ride facilities submitted to the Municipal Manager by 30 June	Inception / Feasibility	2	n/a	n/a	1	1	n/a	A	n/a	n/a	n/a	n/a	n/a	
ТВС	Develop a Congestion Charge Strategy	Number of Congestion Charge Strategies developed by 30 June	Inception / Feasibility	n/a	n/a	n/a	n/a	n/a	n/a	A	n/a	n/a	n/a	n/a	n/a	The implementation of an efficient public transportation system is the first milestone before considering a congestion charge strategy.
ТВС	Conduct investigations for the pedestrianisation of streets	Number of investigations for the pedestrianisation of streets conducted by 30 June	Inception / Feasibility	1	n/a	1	n/a	n/a	n/a	A	n/a	©	n/a	n/a	n/a	Dennesig development. Investigation completed. Target achieved.
ТВС	Completion of Tour Bus facilities in Stellenbosch and Franschhoek Towns	Number of Tour Bus facilities in Stellenbosch and Franschhoek Towns completed by 30 June	Design / Implementation (Included in CEF)	2	n/a	n/a	1	1	n/a	A	n/a	n/a	n/a	n/a	n/a	



			IMPLEMENTA	TION PLA	N: COMP	REHENSIVE	INTEGRAT	ED TRANS	PORT PLAN	N (CITP)					
	K. A.P. 7. (D. 1)			target	Year 1 Target	Year 2 Target	Year 3 Target	Year 4 Target	Year 5 Target	/pe		Pro	gress Rai	ling		
IDP Ref	Key Activity/ Project/ Programme/ Initiative (measurable action)	Description of Unit of Measurement	Project Phase	5-year tar	2022/23	2023/24	2024/25	2025/26	2026/27	Funding Type	2022/23	2023/24	2024/25	2025/26	2026/27	Performance Comment
ТВС	Submission of an assessment report to the Provincial Department of Transport on the implementation of public transport lanes on the R44 (from both directions Stellenbosch – Somerset West)	Number of assessment reports submitted to the Provincial Department of Transport on the implementation of public transport lanes on the R44 (from both directions Stellenbosch – Somerset West) completed by 30 June	Feasibility	1	n/a	n/a	1	n/a	n/a	•	n/a	n/a	n/a	n/a	n/a	
ТВС	Engagements with the University to collaborate on the implementation and improvement of parkand-ride facilities and shuttle services for students	Number of engagements held to collaborate on the implementation and improvement of park and ride facilities by 30 June	Ongoing, forming part of the internal operational programme	n/a	n/a	n/a	n/a	n/a	n/a	A	n/a	n/a	n/a	n/a	n/a	Linked to the park and ride deliverable in the CITP.
TBC	Completion of the Kayamandi Pedestrian Bridge	Number of Kayamandi Pedestrian Bridges completed by 30 June	Implementation (Included in CEF)	1	n/a	n/a	1	n/a	n/a	A	n/a	n/a	n/a	n/a	n/a	Due to budget prioritisation, only the Distillery Road bridge could be budgeted for in the 2022/23 financial year.
ТВС	Completion of the Lanquedoc Access Road and Bridge	Number of Lanquedoc Access Roads and Bridges completed by 30 June	Implementation(I ncluded in CEF)	1	n/a	n/a	1	n/a	n/a	A	n/a	n/a	n/a	n/a	n/a	Due to budget prioritisation, only the Distillery Road bridge could be budgeted for in the 2022/23 financial year.
ТВС	Completion of the expansion of the NMT projects	Number of expansion of the NMT projects completed by 30 June	Implementation (Included in CEF)	1	1	n/a	n/a	n/a	n/a	A	©	n/a	n/a	n/a	n/a	



			IMPLEMENTAT	ION PLA	N: COMPI	REHENSIVE	INTEGRAT	ED TRANSI	PORT PLAN	I (CITP	²)					
	Mars Andrick (Paris at)			target	Year 1 Target	Year 2 Target	Year 3 Target	Year 4 Target	Year 5 Target	Type		Pro	gress Ra	ting		
IDP Ref	Key Activity/ Project/ Programme/ Initiative (measurable action)	Description of Unit of Measurement	Project Phase	5-year tar	2022/23	2023/24	2024/25	2025/26	2026/27	Funding I	2022/23	2023/24	2024/25	2025/26	2026/27	Performance Comment
TBC	Spent the Traffic Signal Synchronisation programme	Percentage of the Traffic Signal Synchronisation programme capital budget actually spent by 30 June	Implementation (Included in CEF)	90%	90%	90%	90%	90%	90%	A	<u> </u>	©	n/a	n/a	n/a	22.50% achieved by February 2023.
TBC	Complete the improvements on the Main Road intersections (R44, Alexander Street; R44, Merriman Lane; R45 Le Roux, Franschhoek; and R45, Helshoogte Road Realignment)	Percentage of the Main Road Intersection Improvements capital budget actually spent by 30 June	Implementation (Included in CEF)	90%	90%	90%	90%	90%	90%	A	٥	☺	n/a	n/a	n/a	51.26% achieved by 30 June 2023. Target achieved for 2023/24 financial year.
ТВС	Conduct Transport Studies for the Adam Tas Corridor (ATC)	Number of Transport Studies for the ATC conducted by 30 June	Designs	1	n/a	1	n/a	n/a	n/a	A	n/a	(2)	n/a	n/a	n/a	The project is in progress and will be completed by 30 June 2024.



7.3.5 Integrated Waste Management Plan (IWMP)

This third-generation IWMP was developed in 2020. The development of the IWMP is necessary, as it is an integral tool to identify current needs and act as a guide towards sustainable waste management. With regular updates to this document, changing needs and progress in the waste management sector can be tracked, and strategies can be adjusted as needed.

Figure 36: Integrated Waste Management (IWMP) Purpose, Scope, and Status Quo

Purpose of the IWMP

Provides a framework for the budgeting process

Shows alignment of its goals with the Western Cape IWMP, the District Municipality IWMP and the National Waste Management Strategy (NWMS)

Scope of IWMP

Investigation into the current state of the solid waste management system of the Stellenbosch Local Municipality

Investigation aims to include all the various aspects of the solid waste management system which ranges from legislation, waste types and generation, waste facilities and infrastructure

Status quo of IWMP

To determine the gaps and needs of the system

Scope also includes goals and objectives to improve the system where required but is limited to implementation on the local authority level

Monitoring and Evaluation

To improve the waste management system and to achieve goals are coupled with a monitoring and review programme to ensure that the IWMP is up to date and is implemented.



7.3.5.1 Implementation Plan: Integrated Waste Management Plan (IWMP)

Based on the gaps and needs identified, the aligned goals of the IWMP, and planned projects by the municipality, the plan contains the objectives, timeline, and resources required for the implementation of the IWMP. The gaps and needs identified are linked to the main goals contained in the Western Cape Provincial IWMP.

Table 46: Summary Results: IWMP - IDP Deliverables 2022 - 2027

Rating	Progress Description	2022/23	2023/24
©	Project completed	5	3
©	Project in progress.	0	7
8	Not completed / No budget available / District Function / Provincial Function	0	0
N/A	IDP Deliverable Not Yet Measured	0	0
Total IDP Deliverab	oles	5	10

Table 47: Integrated Waste Management Plan Interventions

			Fundi	ng Typ	е								Project Rating
4	Municipal Funding	•	Grant Funding		External Loan / Funding	×	No funding required	©	Project completed.	(4)	Project in progress.	8	Not completed / No budget available / District Function / Provincial Function

			IM	PLEMENTATION PLAN: II	NTEGRATE	D WASTE M	ANAGEMEN	NT PLAN (IW	MP)								
			Key Activity / Project /		target	Year 1 Target	Year 2 Target	Year 3 Target	Year 4 Target	Year 5 Target	Type		Pro	ogress R	ating		Performance
IDP Ref	Goal	Objective	Programme / Initiative (measurable action)	Description of Unit of Measurement	5-year to	2022/23	2023/24	2024/25	2025/26	2026/27	Funding	2022/23	2023/24	2024/25	2025/26	2026/27	Comment
TBC	Goal 1: Strengthened education, capacity, and advocacy towards Integrated	Facilitate consumer and industry responsibility in Integrated Waste Management	Conduct follow- up visits to the special and hazardous waste generators in the Stellenbosch Municipality	Number of follow-up visits conducted at the special and hazardous waste generators in the Stellenbosch Municipality by 30 June	1	n/a	1	n/a	n/a	n/a	A	n/a	©	n/a	n/a	n/a	Target achieved.



			IM	PLEMENTATION PLAN: II	NTEGRATE	ED WASTE MA	ANAGEMEN	NT PLAN (IW	MP)								
			Key Activity / Project /		ırget	Year 1 Target	Year 2 Target	Year 3 Target	Year 4 Target	Year 5 Target	Туре		Pro	ogress Ro	ating		Performance
IDP Ref	Goal	Objective	Programme / Initiative (measurable action)	Description of Unit of Measurement	5-year target	2022/23	2023/24	2024/25	2025/26	2026/27	Funding	2022/23	2023/24	2024/25	2025/26	2026/27	Comment
	Waste Management	Promote and ensure awareness and education of integrated waste management	Conduct educational awareness campaigns	Number of educational awareness campaigns conducted by 30 June	10	2	2	2	2	2	A	☺	=	n/a	n/a	n/a	One education campaign was completed. The second education campaign is to be completed by 30 June 2024.
		Build and strengthen waste management capacity	Attend waste management seminars and / or forums	Number of waste management seminars and / or forums attended by 30 June	15	3	3	3	3	3	A	©	=	n/a	n/a	n/a	Five seminars / workshops were attended in 2022/23 financial year. Two seminars / forums have been attended. One to be attended by 30 March 2024.
ТВС	Goal 2: Improved Integrated Waste Management Planning and implementation	Facilitate municipal waste management	Review of the Integrated Waste Management Plan (IWMP)	Number of IWMP reviewed by 31 March	4	n/a	1	1	1	1	A	n/a	=	n/a	n/a	n/a	Review the IWMP as part of the development of the 4th Generation IWMP to be submitted to the Section 80 Committee by 28 February 2024.
	for efficient waste services and infrastructure	planning	Submit the 4 th Generation IWMP to MayCo	Number of 4 th Generation IWMPs submitted to MayCo by 30 June	1	n/a	1	n/a	n/a	n/a	A	n/a	(2)	n/a	n/a	n/a	The 4 th Generation IWMP is to be submitted to the Section 80 Committee by 28 February 2024.



			IM	PLEMENTATION PLAN: II	NTEGRATE	D WASTE M	ANAGEMEI	NT PLAN (IW	MP)									
100			Key Activity / Project /		arge†	Year 1 Target	Year 2 Target	Year 3 Target	Year 4 Target	Year 5 Target	Туре		Pro	ogress Ro	ating		Performance	
IDP Ref	Goal	Objective	Programme / Initiative (measurable action)	Measurement	Description of Unit of Measurement	5-year target	2022/23	2023/24	2024/25	2025/26	2026/27	Funding	2022/23	2023/24	2024/25	2025/26	2026/27	Comment
		Promote industry waste management planning	Conduct engagements with industries to reduce waste generation	Number of engagements conducted with industries to reduce waste generation by 30 June	1	n/a	n/a	n/a	n/a	1	A	n/a	n/a	n/a	n/a	n/a		
		Promote the establishment	Carry out vehicle assessments	Number of vehicle assessments carried out by 30 June	4	n/a	1	1	1	1	A	n/a	@	n/a	n/a	n/a	The vehicle assessments are in progress.	
		of Integrated Waste Management Infrastructure and Services	Develop a mechanical biological treatment (MBT) facility	Number of MBT facilities developed by 31 March	n/a	n/a	n/a	n/a	n/a	n/a	A	n/a	n/a	n/a	n/a	n/a	A feasibility study was conducted, and the project was found to be unfeasible.	
TBC	Goal 2: Improved Integrated Waste Management Planning and implementation for efficient waste services and infrastructure	Ensure effective and efficient waste information management	Conduct system improvement waste data	Number of systems improvements conducted on waste data by 30 June	4	n/a	1	1	1	1	A	n/a	©	n/a	n/a	n/a	Target achieved.	
	Goal 3: Effective and efficient utilisation of resources Minimise the consumption of natural resources Stimulate job	consumption of natural	Linked to Goal 1		n/a	n/a	n/a	n/a	n/a	n/a	A	n/a	n/a	n/a	n/a	n/a		
TBC		creation within the waste	Create job opportunities in the waste management sector	Number of job opportunities created in the waste management sector by 30 June	2000	400	400	400	400	400	•	©	©	n/a	n/a	n/a	608 jobs created in the 2022/23 financial year. 619 jobs created by 28 February 2024	



	IMPLEMENTATION PLAN: INTEGRATED WASTE MANAGEMENT PLAN (IWMP)																
		Objective	Key Activity / Project / Programme /		arget	Year 1 Target	Year 2 Target	Year 3 Target	Year 4 Target	Year 5 Target	Туре		Progress Rating				Performance
IDP Ref	Goal		Initiative (measurable action)	Description of Unit of Measurement	5-year target	2022/23	2023/24	2024/25	2025/26	2026/27	Funding	2022/23	2023/24	2024/25	2025/26	2026/27	Comment
		Increase waste diversion through reuse, recovery and recycling	Develop identified waste diversion infrastructure to increase diversion	Number of waste diversions infrastructure developed to increase diversion by 30 June	1	n/a	n/a	n/a	n/a	1	A	n/a	n/a	n/a	n/a	n/a	
TBC	Goal 4: Improved compliance with the environmental regulatory	Strengthen compliance monitoring and enforcement	Conduct internal and external compliance audits at all waste management facilities	Number of internal and external compliance audits conducted at all waste management facilities by 30 June	25	5	5	5	5	5	A	©	@	n/a	n/a	n/a	Four (4) internal audits of the Stellenbosch Municipal Waste Disposal Facilities were completed in the 2022/23 financial year. Two (2) internal audits completed by 28 February 2024
	framework		Attend to illegal dumping complaints	Percentage of illegal dumping complaints attended to within 48 hours	80% per annum	80%	80%	80%	80%	80%	A	©	@	n/a	n/a	n/a	Target was amended to align with the SDBIP.
	1	Remediate and rehabilitate contaminated land	Rehabilitation of the unused cell at the landfill site	Number of unused cells at the landfill site rehabilitated by 31 March	1	n/a	n/a	n/a	n/a	1	A	n/a	n/a	n/a	n/a	n/a	



7.3.6 Electrical Master Plan

With the approval of the SDF in November 2019, which was almost within the time that the Master Plan was due for an update, the review was not done. The complete update was planned for September 2020, but due to the COVID-19 pandemic, the updating of the Masterplan was delayed.

In October 2020, the Minister of DME announced that municipalities would be allowed to purchase electricity from other sources and also generate their own electricity in the future. This drastically changed the whole concept of the Stellenbosch Municipality's Masterplan. Where the municipality previously had one supplier of electricity, it would have major intake points from this one supplier. As networks flow from these points to consumers, the size of the cables will depend on the demands of these consumers for electricity. Because the municipality may now receive electricity from multiple sources, the municipal network design will no longer be compatible with this new policy. The entire Master Plan must now change, as cables in certain areas may now be too big and in a few places too small. The whole system of intake points must first be established, and once that is known, the network itself must be redesigned with the knowledge of existing and future intake points and methods of energy acquisition.

To understand what the energy sources for electricity would look like, an **Energy Masterplan** has been launched and conducted by the Council for Scientific and Industrial Research (CSIR), which forms the basis for how electricity is likely to be generated or purchased. The Energy Master Plan was finalised in December 2022 and the **Electricity Masterplan** by June 2023.

The plans aim to provide the Stellenbosch Municipality with a clear view and a long-term plan for the development of the electrical infrastructure required to support the envisaged demand growth in Stellenbosch and surrounding areas. The municipality also evaluated the long-term viability of existing infrastructure and the expansion and refurbishment requirements thereof, where new infrastructure should be located, and which components, either existing or new, will be required.

Apart from spatial changes, the Electrical Masterplan is to contain the following main elements:

- Documented assessments of primary equipment at all 66/11 kV substations and 11 kV switching substations within the municipal area;
- Site-specific assessments to provide a systematic estimate of the life remaining in substation facilities and planning to extend the life of facilities to meet future needs;
- Development of a geographical load forecast based on regional demographic and historical load growth patterns, as informed by the SDF. (The anticipated long-term load forecast was directly used as input to the expansion plan.);
- Development of network strengthening and expansion options and technical evaluations to ensure that load and performance criteria are met over the short, medium, and term (2028);
- Preparation of cost estimates for the technically viable expansion and strengthening options; and
- The Electrical Master Plan is updated every five years and is used in medium-term project planning, prioritisation, and budgeting.



7.3.7 Water Services Development Plan

As a Water Services Authority (WSA), the Stellenbosch Municipality has a duty, in terms of sections 12 and 13 of the Water Services Act, 1997 (Act No. 108 of 1997), to prepare and maintain a Water Services Development Plan (WSDP). The municipality prepared a comprehensive WSDP in 2007, 2012, and 2019 that is valid for a period of five years. The revision and updating of the WSDP commenced in the 2022/23 financial year and will be completed in the 2023/24 financial year.

The Department of Water and Sanitation is responsible for looking after South Africa's water resources. Stellenbosch Municipality's Water Services sees itself as an extension of this caretaking. Water Services is responsible for acting in line with the Water Services Act and the implementation of municipal bylaws, policies, and procedures.

As part of the WSDP package, the municipality maintains:

- Water and Sewer Master Plans;
- Water Resources Study;
- Annual water audit;
- A Water Safety Plan;
- A drinking water quality sampling programme;
- Water and sewer pipe replacement prioritisation programme; and
- A Water Demand Management (WDM) Strategy.

The Water Master Plan, Sanitation Master Plan, Bulk Water Resources / Drought Intervention Plan, Asset Register, and Pipe Replacement Prioritised Programme were updated in 2019.

A new master plan has commenced and will be completed in the 2023/24 financial year. Since water management has drastically changed with the advent of drought, the use of greywater, and the increasing cleansing of rivers, it needed to be redone. It will also align the Water Master Plan with the latest changes to the SDF.

The Water Conservation and Water Demand Management (WC and WDM) strategy is a comprehensive study that includes a 10-year financial plan. The strategy has two goals: the municipality will prioritise the implementation of WC and WDM and will ensure ongoing planning, management, monitoring, and an enabling environment. The WC and WDM initiatives include a water pipe replacement programme, indigent domestic leak repair and meter replacement programme, Stellenbosch water meter audit, and Stellenbosch in-house water services operation and maintenance.

Poverty reduction and improved water management are closely linked. Section 4B of the Constitution lists water and sanitation services, limited to potable water supply systems and domestic wastewater and sewerage disposal systems, as a local government function.

Access to basic water is defined as 25 liters of potable water per day supplied within 200 meters of a household.

Due to the severe drought experienced recently and the very low rainfall recorded in recent years, the municipalities in the Western Cape had to enforce water restrictions that were lifted in recent years. The Western Cape has been fortunate in the last two years with above-average rainfall, and thus no water restrictions have needed to be implemented since the previous drought ended. No water restrictions are currently envisioned for 2024.

Stellenbosch Municipality supplies water to its consumers through the following water supply systems:

- Stellenbosch (Jonkershoek and Theewaterskloof Tunnel);
- Franschhoek;
- Wemmershoek (treated water imported from the City of Cape Town);



- Blackheath (treated water imported from the City of Cape Town);
- Faure (treated water imported from the City of Cape Town); and
- Other sources (boreholes).

The total population supplied with water in the Stellenbosch Municipal Area amounts to approximately 186 094 residents. Water is also supplied to a fairly extensive industrial area.

Emergency water is supplied to farm communities that do not get water from the farms that they stay on.

Stellenbosch Municipality manages three water treatment works, namely Ida's Valley, Paradyskloof, and Franschhoek. The potable water supply from these works amounts to 20.0 MI/d on average, and a further 9.6 MI/d was obtained from the City of Cape Town during the 2022/23 financial year, ensuring a supply of approximately 29.6 MI/d to the municipal area.

Areas supplied by the Wemmershoek Water Treatment Works include half of Franschhoek town, La Motte, Wemmershoek, Pniël, Boschendal, Johannesdal, Kylemore, Lanquedoc, Klapmuts, Koelenhof, Elsenburg, Devon Valley, and Muldersvlei. Areas supplied by Blackheath water treatment works include Polkadraai, Spier, and Vlottenburg. Areas supplied by the Faure Water Treatment Works are Faure, Jamestown, De Zalze, Raithby, and Lynedoch. Although these water treatment works fall within the sphere of responsibility of the City of Cape Town, their impact on water quality and quantity needs to be monitored and considered by Stellenbosch Municipality.

Stellenbosch Municipality supplies potable water to the entire municipal area through a network and infrastructure consisting of 48 reservoirs / holding tanks, and water towers, 36 water pump stations, 44 pressure-reducing valve installations; 734 kilometers of pipeline; and 84 water supply zones. The network is fully controlled and operated by a telemetry system.

The bulk water input into the water network for 2022/2023 was 10 801 183 kl, with an annual average daily demand of 29.592 kl/day. About 36% of the water supplied is purified from its water sources at the Ida's Valley and Franschhoek water treatment plants. The balance is supplied by the City of Cape Town and the Paradyskloof Water Treatment Plant, where raw water supplied by the Department of Water and Sanitation is purified. Potable water supplied by the City of Cape Town is analysed every month by the City of Cape Town.

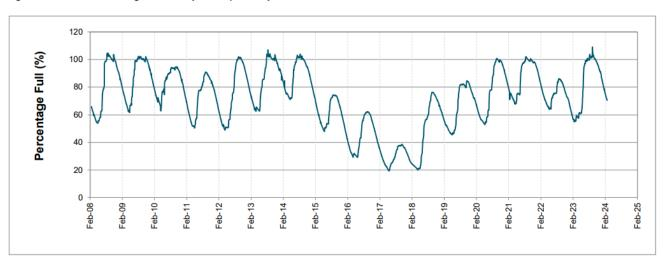


Figure 37: WCWSS Storage Record (2008 – present)

Ida's Valley and Paradyskloof Water Treatment Works are equipped with some analytical capabilities, and routine plant analyses are performed in-house. A full water quality monitoring programme is further performed for the municipality by an accredited external laboratory / contractor. Maintenance of equipment is performed in-house and by specialist contractors.



7.3.7.1 Basic Services and Level of Services

- There is no backlog of basic water and sanitation services in the urban areas of the municipality.

 A small number of households on farms are still without basic water and sanitation services.
- † The clinics, hospitals, and schools in the municipal area have adequate and safe water supply and sanitation services.
- All indigent households receive free basic water (the first six kilolitres of water) and sanitation services.
- All the formal households in urban areas of the municipality are provided with water connections and waterborne sanitation facilities inside the houses (higher level of service). Communal standpipes and ablution facilities are provided in the informal areas as a temporary emergency service. Communal standpipes represent the weakest part of a network's water supply services. Standpipes are often constructed in ways that cannot withstand excessive use (and abuse) and are often neglected in terms of operation and maintenance, adversely affecting the health of their already vulnerable and poor users.
- A sustainable type of water and sanitation facility needs to be provided to the households on those farms with current services below the minimum service level standard. Stellenbosch Municipality is committed to supporting the private landowners as far as possible concerning addressing the current service backlog on farms, as identified through the Cape Winelands Rural Survey of Service Levels.
- From a water services perspective, the most significant challenges are the augmentation of the existing water sources, the replacement and upgrading of old infrastructure to accommodate development, the provision of sustainable basic services to informal settlements, and ensuring the provision of basic services to rural communities located on private farms.

7.3.7.2 Maintenance of Infrastructure

Both water infrastructure and sanitation infrastructure require serious remedial investment. About a third of the water supply infrastructure is in poor or very poor condition, and the condition backlog is more than R300 million. The bulk of the backlog is made up of the old Asbestos Cement (AC) water reticulation pipeline assets. The update to the Pipe Replacement Prioritisation study will indicate what percentage of sanitation infrastructure is in poor or very poor condition and what the condition backlog is. The bulk of the backlog consists of the old Asbestos Cement (AC) and Pic Fibre sewer reticulation assets in the Stellenbosch area.

Wastewater Treatment Works

An Infrastructure Asset Register is in place for all water and sanitation infrastructure. An Infrastructure Asset Management Plan must be developed and implemented, based on the principle of preventative maintenance to ensure that damage to assets is prevented before it occurs. Assets must be rehabilitated and / or replaced before the end of their economic life and the necessary capital funds must be allocated for this purpose. Maintenance activities have been increasingly focused on reactive maintenance as opposed to preventative maintenance.



7.3.7.3 Implementation Plan: Water Services Development Plan

Table 48: Summary Results: WSDP - IDP Deliverables 2022 - 2027

Rating	Progress Description	2022/23	2023/24
©	Project completed	2	0
@	Project in progress.	0	1
8	Not completed / No budget available / District Function / Provincial Function	0	0
N/A	IDP Deliverable Not Yet Measured	0	0
Total IDP Deliverat	oles	2	1

Table 49: Water Services Development Interventions

Funding Type									Project Rating								
A	Municipal Funding	•	Grant Funding	•	External Loan/ Funding	×	No funding required	©	Project completed.	©	Project in progress.	8	Not completed / No budget available / District Function / Provincial Function				

			IMPLEMENTATION PLAN:	WATER SE	RVICES DE	VELOPMEN	IT PLAN									
IDP	Key Activity / Project / Programme / Initiative (measurable action)	Description of Unit of Measurement		ırget	Year 1 Target	Year 2 Target	Year 3 Target	Year 4 Target	Year 5 Target	Type		Pro	Performance			
Ref No			Current Infrastructure Projects	5-year target	2022/23	2023/24	2024/25	2025/26	2026/27	Funding	2022/23	2023/24	2024/25	2025/26	2026/27	Comment
TBC	Upgrading of the Wemmershoek WWTW	Number of Wemmershoek WWTWs upgraded by 31 March	Wemmershoek WWTW Upgrade will increase capacity and improve the quality of effluent discharged into the Berg River.	1	n/a	n/a	n/a	1	n/a	•	n/a	n/a	n/a	n/a	n/a	Phase 1 is completed. The Phase 2 design has been finalised. The construction period will be over the 2024/25 and 2025/26 financial years.



IMPLEMENTATION PLAN: WATER SERVICES DEVELOPMENT PLAN																
IDP	Key Activity / Project /			ırget	Year 1 Target	Year 2 Target	Year 3 Target	Year 4 Target	Year 5 Target	Type		Pro	Performance			
Ref No	Programme / Initiative (measurable action)	Description of Unit of Measurement	Current Infrastructure Projects	5-year target	2022/23	2023/24	2024/25	2025/26	2026/27	Funding	2022/23	2023/24	2024/25	2025/26	2026/27	Comment
ТВС	Upgrading of the Pniël WWTW	Number of Pniël WWTWs upgraded by 31 December	Pniël WWTW upgrade will increase the capacity and the quality of effluent	1	1	n/a	n/a	n/a	n/a	A	©	n/a	n/a	n/a	n/a	Project has been completed.
TBC	Complete the Vlottenburg / Polkadraai Bulk Water Supply Pipeline	Number of Vlottenburg / Polkadraai Bulk Water Supply Pipeline completed by 30 June	The upgrading of the Vlottenburg / Polkadraai Bulk Water Scheme is a 60-week construction phase	1	n/a	n/a	1	n/a	n/a	•	n/a	n/a	n/a	n/a	n/a	Phase 1 was completed in the 2023/24 financial year. Phase 2 will commence in the 2024/25 financial year.
TBC	Upgrading of the Uniepark (Rosendal Reservoir) Bulk Water Supply Pipeline	Number of Uniepark (Rosendal Reservoir) Bulk Water Supply Pipelines upgraded by 30 June	Uniepark (Rosendal Reservoir) Bulk Water Upgrade consists of multiple phases.	1	1	n/a	n/a	n/a	n/a	•	©	n/a	n/a	n/a	n/a	Target achieved in 2022/23. Phase 1 is complete. Phase 2 is budget- dependent and earmarked for 2025/26.
ТВС	Upgrading of the Kayamandi and Northern Extension Bulk Water Supply Pipeline	Number of Kayamandi and Northern Extension Bulk Water Supply Pipelines upgraded by 30 June	Kayamandi and Northern Extension Bulk Water Upgrade is in the final design stage and will include a 10ML Reservoir, 4km of Bulk Supply Pipelines and a water transfer pumpstation (Onder Papagaai).	1	n/a	n/a	n/a	1	n/a	A	n/a	n/a	n/a	n/a	n/a	The budget is allocated for implementation to start the 2024/25 financial year.
ТВС	Construction of the new Jamestown Reservoir	Number of new Jamestown Reservoirs constructed by 30 June	New Jamestown 5ML Reservoir and Bulk Pipeline	1	n/a	1	n/a	n/a	n/a	A	n/a	@	n/a	n/a	n/a	Project to be completed by 31 December 2024.



	IMPLEMENTATION PLAN: WATER SERVICES DEVELOPMENT PLAN															
IDP	Key Activity / Project /	Description of Unit of Measurement		target			Year 3 Target	Year 4 Target	Year 5 Target	уре	Progress Rating					Performance
Ref No	Programme / Initiative (measurable action)		Current Infrastructure Projects	5-year ta	2022/23	2023/24	2024/25	2025/26	2026/27	Funding 1	2022/23	2023/24	2024/25	2025/26	2026/27	Comment
TBC	Construction of the new Jonkershoek WTP	Number of new Jonkershoek WTPs to be constructed by 30 June	The new Jonkershoek WTP Project consists of a new 15 l/s water filtration plant, complete with disinfection and stabilisation.	1	n/a	n/a	n/a	1	n/a	A	n/a	n/a	n/a	n/a	n/a	The project is budget dependent and earmarked for 2025/26 financial year.
ТВС	Upgrading of the Ida's Valley WTP	Number of Ida's Valley WTPs upgraded by 30 June	Ida's Valley WTP Upgrade is in the planning phase with funding to be secured in the CEF.	1	n/a	n/a	n/a	n/a	1	A	n/a	n/a	n/a	n/a	n/a	



7.3.8 Water Demand Management (WDM)

Stellenbosch Municipality is actively implementing their adopted WDM Strategy to reduce the current percentage of non-revenue water and to keep future water demand as low as possible. The municipality has a block-step tariff system that discourages wasteful or inefficient use of water. The restriction of water use by indigent households and non-payers was prioritised with the implementation of the Leak Repair Programme, which includes repairs to private leaks and the installation of water demand management vices. These devices restrict users to 400 litres of water per day. More than 1 753 devices have been installed, saving over 493 084 litres of water per day.

7.3.8.1 Climate Change

In terms of adapting to climate change, water systems will need to be more robust, and newer or alternative sources of supply may need to be found. Increased skills will be required from water managers, and long-term water projections are required. Although an overall decrease in rainfall is not generally forecast, increased variability in the climate and frequency of extreme events, as well as increased temperature and wind, could have an impact on water sources, particularly surface waters. It is, therefore, advisable for the municipality to maintain a conservative approach to the management of water sources, including the following actions:

- **Establish assurance of the supply levels of all water sources;**
- Increase assurance of the supply of water resources by ensuring that there is at least 10% additional capacity (headroom) when considering the maximum 24-hour demand in the peak month of the year;
- Do not undertake new developments unless a proper investigation of the implications for water sources and sustainability in the long term has been undertaken.
- Vigorous implementation of WDM measures, especially in terms of increased water efficiency, frequent monitoring of the water supply system from the sources to the consumers, and regular and adequate system maintenance and repairs; and
- The IRIS monitoring system, including the Blue Drop Awards system, is active in the municipality. The municipality did not receive a Blue Drop Award for the recent Blue Drop assessment period.

7.3.8.2 Level of Service

In the rural area, the responsibility lies with the landowner to manage stormwater over his land. In the urban area, the responsibility lies with the local municipality. The objective in stormwater management is to be able to accommodate a 1:5-year storm in the residential areas and 1: 2 in the urban areas as contemplated in the Guideline for Human Settlements Planning and Design. The Water Act, 1998 (Act No. 36 of 1998) determines that flood lines should be indicated on development plans.

Flood line determination has been done in the past, but this information is outdated. The municipality is currently busy compiling a hydrological model to determine the latest flood lines on the rivers in Stellenbosch and Franschhoek for the urban area. It is a development condition for all future developments to do a flood-line determination.

7.3.8.3 Risk Mitigation – Drought Response Plan

Water is probably the most fundamental and indispensable of all natural resources—fundamental to life, the environment, food production, hygiene, and power generation.

Due to the threat of re-occurring droughts and the very low rainfall recorded in recent years, the municipalities in the Western Cape had to enforce water restrictions. Stellenbosch Municipality implemented water restrictions to lower water consumption.



The success of this initiative is largely dependent on the consumer's cooperation in taking ownership of the new smart meter. The use of the water demand management device (smart meter) has been implemented nationally with huge success and a reduction in water losses.

The project is currently underway and has received a positive reaction from the community.

An update to the Water Services By-Laws will be undertaken in the 2024/25 financial year to be approved by the Council and promulgated. This will contribute to increasing the management and control of water and sanitation-related aspects within the municipality.

The following planning documents are continuously updated to include the latest planning: the Water Master Plan, Water Services Audit Report, and the Pipe Replacement Study and Model, and all projects and daily operations are done in line with the aforementioned studies and guidelines.

7.3.8.4 Backlogs in Water and Sanitation Services

A municipality as a Water Services Authority (WSA) has a duty to all its customers or potential customers in its area of jurisdiction to progressively ensure efficient, affordable, economical, and sustainable access to water and sanitation services to promote sustainable livelihoods and economic development. To ensure this, it is important that the backlogs within the water and sanitation infrastructure be addressed. Backlogs could be defined in three broad categories:

- Backlogs regarding access to basic water and sanitation services. (Basic water and sanitation services in terms of national norms and standards);
- Conditional backlogs (lack of maintenance); and
- Capacity backlogs (increase in consumers).

7.3.8.5 Backlogs – Access to Basic Levels of Services

All indigent households receive free basic water (the first six kilolitres of water) and sanitation services.

All the formal households in urban areas of the municipality are provided with water connections and waterborne sanitation facilities inside the houses (higher level of service). Communal standpipes and ablution facilities are provided in the informal areas as a temporary emergency service. Communal standpipes represent the weakest part of a network's water supply services. Standpipes are often constructed in ways that cannot withstand excessive use (and abuse) and are often neglected in terms of operation and maintenance, adversely affecting the health of their already vulnerable and poor users.

A sustainable type of water and sanitation facility needs to be provided to households with current service levels below RDP standards. Stellenbosch Municipality is committed to supporting private landowners as far as possible in addressing the current service backlog on farms.

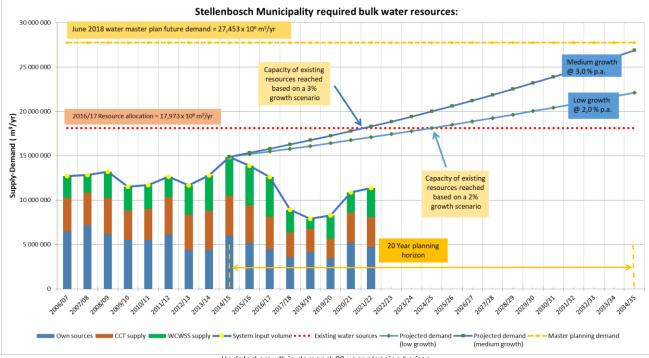


Figure 38: Water supply and accommodating growth (Total for WCO24)

Updated growth in demand: 20-year planning horizon

Detailed water balance and future water demand projection models were developed as part of the WSDP process to adequately plan for the augmentation of the existing water sources.

Groundwater is now seen as a potential water source and will be investigated and evaluated after the new water resources study is completed.

Based on the municipality's IWA Water Balance Sheet for the 2022/23 financial year, the municipality recorded 28.2% for "non-revenue" water, which is a decrease of 1.5% from the previous financial year, and 13.3% for real network losses. The no-revenue water for the 2022/23 financial year is 28.2%, which is above the target set of 25%. The real physical network losses are 13.3%, which is below the best practice value of 15%.



1 441 361

13.3%

Figure 39: Water Losses from July 2022 to June 2023

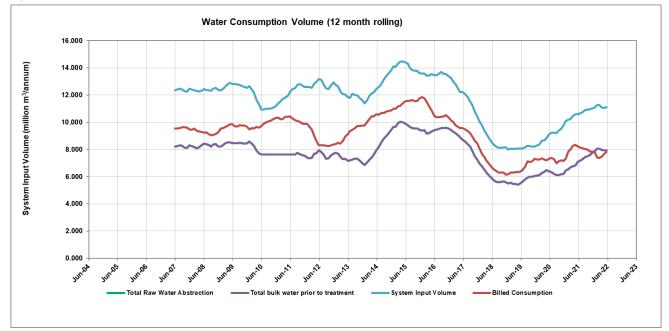
System input volume (SIV): Jul 2023 to Jun 2024; kL 10 862 620 100% (water demand in reticulation system) Billed metered 7 795 404 71.8% Revenue water Authorised 71.8% Billed unmetered 0 0.0% consumption Unbilled metered 0 0.0% 84.0% **Potable** Non-revenue water Unbilled unmetered 1 330 637 12.2% water 295 218 2.7% Water losses 28.2% **Apparent losses** 16.0% Real network losses 1 441 361 13.3% 3 067 216 28.2% Non-revenue water (NRW); kL

7.3.8.6 Borehole Drilling in WCO24

Real network losses; kL

Part of the drought mitigation plan was to manufacture and install water purification plants in the Stellenbosch Municipality water networks at strategic positions. The containerised water purification plants treat water up to SANS 241 standards before it is included in the water supply networks. This water is, however, more expensive compared to our lda's Valley WTP supply and is not used unless necessary.

Figure 40: Stellenbosch Bulk Water Consumption





7.3.9 Long-Term Water Conservation and Water Demand Management Strategy

A comprehensive Water Conservation and Water Demand Management (WC and WDM) Strategy which includes a 10-year financial plan, has been developed. The strategy has two goals. The municipality will:

- Prioritise the implementation of the WC and WDM Strategy; and
- Ensure ongoing planning, management, monitoring, and enabling environment.

This long-term WC and WDM Strategy was approved by the Council on Tuesday, 25 February 2014 and has since been implemented. Water Conservation and Water Demand Management (WC/WDM) are more cost-effective and have a lower environmental impact when compared with developing new sources of supply, provided there is scope for implementing WC / WDM measures. The payback period for the implementation of WC / WDM in this municipality is 3 years, which is considerably less than the 20 years that one would expect with major infrastructure projects. The updating of the long-term plan is underway.

The results of the successful implementation of the strategy are evident, with declining input volumes and lower water losses recorded since implementation started. The active Leak Repair Programme, the installation of the Water Demand Management Device, the active replacement of faulty water meters and the replacement of asbestos cement pipelines all contributed to below-average Real Network Losses and non-revenue water losses. It is, therefore, an effective way of delaying the development of infrastructure for new water resources and reducing the need to upgrade or construct new bulk water infrastructure.

WC / WDM involves measures which:

Figure 41: WC / WDM Measures

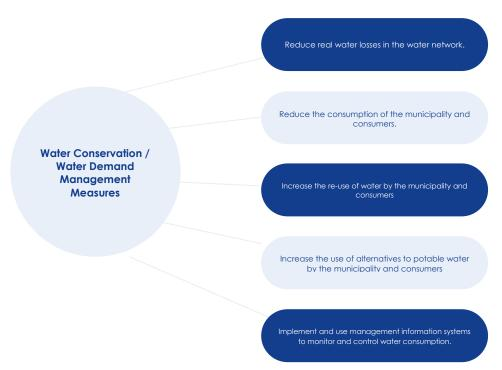




Figure 42: Stellenbosch Bulk Water input volumes

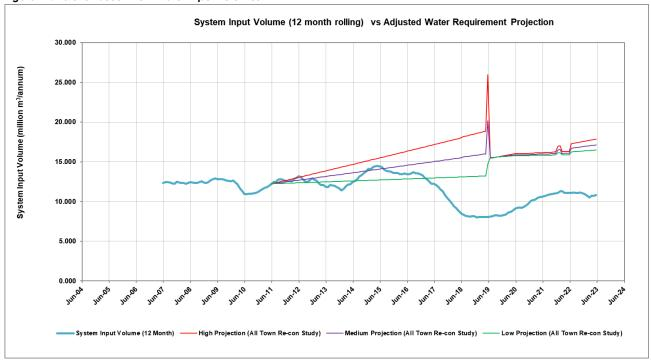
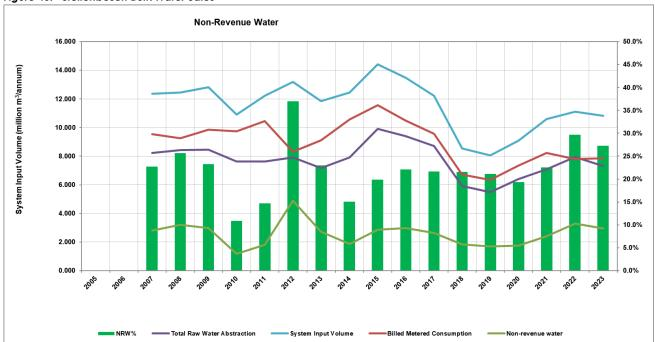
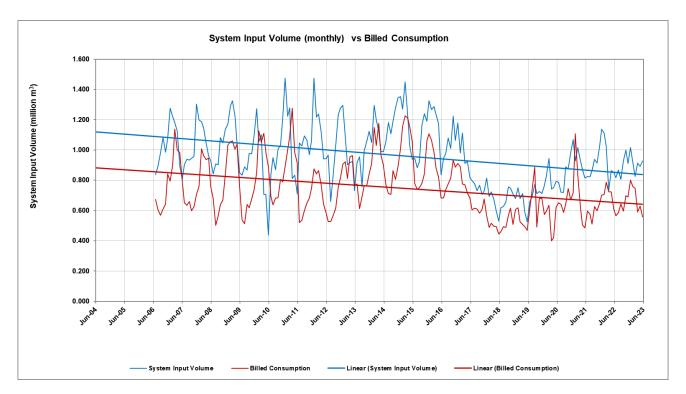


Figure 43: Stellenbosch Bulk Water Sales

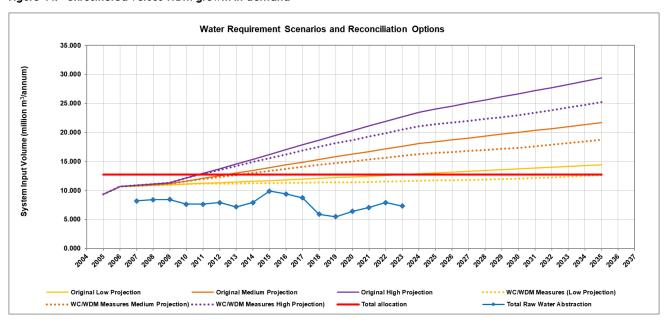






The unrestricted growth in water demand versus the growth in water demand assuming WC and WDM are implemented as shown in the figure below.

Figure 44: Unrestricted versus WDM growth in demand

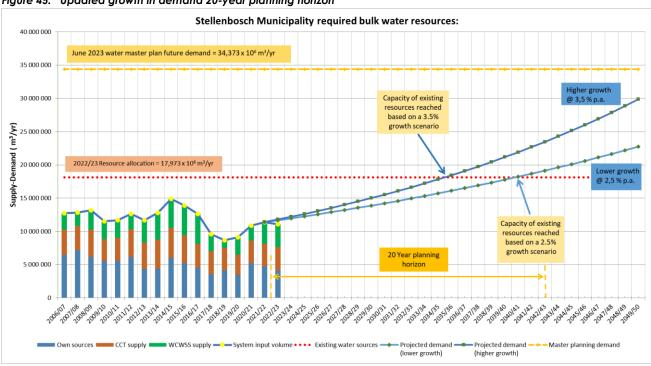


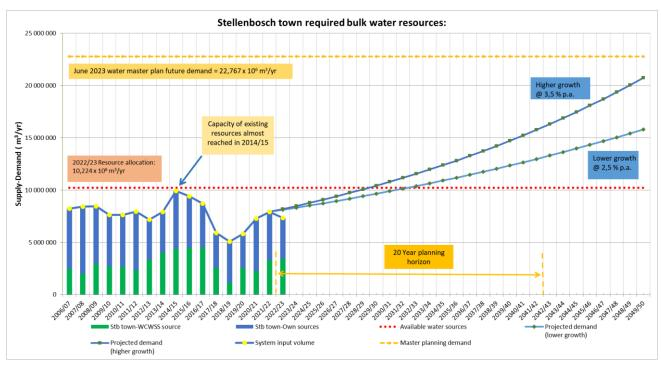


Note that each town in the municipality has water supplies independent of each other. When implementing WC / WDM in the municipality, it is critical to implement it in those towns where the existing supply will become inadequate for the demand as soon as possible. This will enable the municipality to delay the implementation of expensive infrastructure. The estimated budget required is about R80 million over 10 years.

The municipality embarked on a Drought Intervention Programme that accelerated and expanded some of the WC / WDM plans and programmes.

Figure 45: Updated growth in demand 20-year planning horizon







7.3.10 Safety and Security Strategy

The purpose of the Safety and Security Strategy is thus to reduce crime and increase safety through an integrated, multi-pronged approach. The strategy is revised annually to ensure that it remains relevant to the real challenges of the day. To this end, the municipality partners with a range of stakeholders ranging from the Western Cape Government, the Cape Winelands District Municipality, SAPS, and Stellenbosch University, as well as various private, public, and community-based safety and security organisations and institutions.

The Stellenbosch Safety Partnership (SSP) serves as an operational platform for safety and security entities to plan and operationalise enforcement plans. It's very important to break down barriers between departments and private organisations that have similar goals. Without an integrated, multidisciplinary approach that includes everyone, no strategy will work. This method has been shown to work in reducing crime. The SSP is open to any registered entity that contributes towards safety and security initiatives in the Stellenbosch Municipality.

The Stellenbosch Municipality has and continues to invest in and support neighbourhood watches (NHWs) and mobilise communities to support them. This includes direct assistance to NHWs to formalise their registration with the Department of Police Oversight and Community Safety (DPOCS) so that they can qualify for financial support and participate in sanctioned safety projects. The NHWs form a critical part of the community-based safety focus of the municipality in that they are located in the communities and understand the particular challenges faced by those communities. In addition to the support received from DOCS, the municipality continues to provide training for under-resourced neighbourhood watches and provides them with radios for swift and effective communication with the municipal control room as and when required. To achieve this, the following role players have been identified as key stakeholders and partners for success:

- South African Police Services (SAPS);
- Department of Community Safety (DOCS);
- Cape Winelands District Municipality (CWDM);
- Neighbourhood watches and farm watches;
- Community Policing Forums (CPFs);
- Private and corporate businesses;
- Private security companies;
- Winelands Safety Initiative (WSI);
- Department of Correctional Services (DCS);
- Department of Justice (DoJ);
- University of Stellenbosch (Campus Control); and
- Stellenbosch Municipality
 - Law Enforcement
 - Traffic Services
 - Fire and Rescue
 - Disaster Management.

Building collaborative relationships with our community stakeholders and highlighting the Council's commitment to maintaining strong partnerships with primary law enforcement agencies remains the foundation of ensuring safety throughout the Greater Stellenbosch.

The control room is fully functional and situated at the Stellenbosch Fire Department. The municipality still strives and will continue to, as part of the strategy, to provide a space where all safety and security stakeholders can jointly monitor and communicate with each other on safety and security matters. This includes the monitoring of municipal bylaw transgressions, criminal activity, emergency response in case of disasters, emergencies, and a range of other safety and security-related incidents.



One dedicated emergency number is available to residents within the municipal boundaries, which will mobilise all relevant units in response to alerts received on this number: 021 808 8999. Additionally, the control room also monitors a dedicated WhatsApp number for general and safety complaints within the municipal boundaries of Stellenbosch. The WhatsApp number is 079 622 4722.

All registered NHWs and security companies registered with the SSP have been and are in the process of being allocated space in the control centre.

Awareness initiatives have been and will continue to be launched as they contribute to making communities aware of crime prevention tips and other preventative tips, for example, fire safety and what to do in case of disasters. This will be a joint approach between role-players, supplemented based on crime patterns and situations experienced. Training will also be provided to enhance safety initiatives, for example, road safety (crossing of roads).

The Community Safety Forum (CSF) was approved by the Council on 30 March 2022. The CSF is a multi-stakeholder forum that will address matters of community safety and security in the WC024 area. The purpose of the CSF is to promote the development of communities in a safe environment and provide access to high-quality services at the local government level through multi-agency collaboration between the different spheres of government and communities. The CSF, as a multi-sectoral structure, would champion the coordination, integration, and implementation of crime and violence prevention and community safety initiatives. The CSF has three clusters, namely: Law Enforcement, Social Cohesion and Crime Prevention through Environmental Design.

Fire Services

The Stellenbosch Municipal Fire and Rescue section is dedicated to the provision of services that seek to safeguard the public against fire and other natural and man-made disasters and emergencies.

The role of the Fire and Rescue Services is to deal proactively and reactively with the following:

- The proactive provision of general fire safety guidance and assistance with respect to venues and their users;
- Protection and rescue of life and property from any threatening danger;
- Prevent the outbreak or spread of fire;
- Extinguish fire;
- Any other duties as stipulated in the Fire Brigade Services Act;
- † Through the Department of Planning and Development and Building Department, consolidate initial structural damage assessments from other departments, conduct evaluations of structures, and support the efforts of property owners to address structural issues;
- Assist SAPS with inspections at licensed premises to combat illegal activities identified by crime intelligence;
- Determine slide (land) danger areas of informal settlements, oversee the direction, management, and cordoning off identified slopes, and stabilise;
- Activate the Disaster Management Unit in case of any life-threatening incident, for example, flooding, loss of residence due to fire, etc; and
- Conduct annual evacuation drills at designated buildings and premises.

Traffic Services

Stellenbosch Municipality has a legislative mandate to provide traffic services to the general public and its community and to ensure safe road usage in the municipal area. Traffic Services is committed to managing, controlling, and improving road safety in the municipal area by providing effective Traffic Administration and Traffic Law Enforcement services.



This will be achieved through the implementation of specific operational activities throughout the year, which focus on enforcement and education. The enforcement of public transport violations, speed violations, and sustained education at schools will be a specific focus for this year.

Another focus is also to improve the smart policing concept by optimally utilising technology for our officers, fine devices, and other policing techniques to provide effective and efficient services at our Motor Vehicle Registration and Licensing, Driver License Testing Centre, and our Vehicle Testing Centre.

The Traffic Management Plan contains the full spectrum of road safety programmes and projects across all functions, stakeholders, and users in WC024. The plan describes the various challenges to road safety and presents a range of action plans to address or mitigate these challenges.

Traffic Services is committed to:

- Ensure the road safety of all members of the community by providing quality traffic services in all its divisions (Traffic Administration, Traffic Law Enforcement, Licensing, Education and Accident Statistics):
- Reducing the accident rate, which will result in fewer fatalities and injuries;
- Increase the voluntary compliance of road users with respect to the rules, legislation, and regulations of the road;
- Improve management practises throughout all traffic services divisions; and
- Provide a safe environment by integrating best practices with internal and external agencies and role-players.

Traffic Services will focus on,

- Ensure the constant free flow of traffic:
- Enforcement of the National Road Traffic Act and the National Land Transport Act;
- To achieve a measurable improvement in road user behaviour, including the skill level of drivers, safer decision-making, and better regard for other road users;
- To reduce the incidence of traffic offences, including speeding, dangerous driving, drunkdriving, driving under the influence of a narcotic substance, dangerous overtaking, moving violations, etc;
- Parking enforcement / management;
- To ensure that un-roadworthy (including overloaded) vehicles are removed from the road;
- Point duty during the morning, midday, and evening peak at critical locations, during loadshedding, as well as school points;
- Special operations team to focus on driving under the influence of alcohol or drugs, illegal racing, and transportation of illegal substances;
- Road safety training and education are provided for crèches, nurseries, schools, primary / high schools, colleges, and universities, as well as for pedestrians, cyclists, farm workers, rehabilitation centres and youth groups. Training also includes learner's license programmes for youth and scholar patrol and level-crossing awareness;
- Events (road closures, escort duties);
- Public transport activities and checking of roadworthy status buses and minibuses;
- ANPR (automatic number-plate recognition) focusing on offenders with outstanding fines;
- Conducting driving and learner's license testing;
- Conducting driver's license conversions / renewals;
- Accepting and processing Professional Driving Permit (PrDP) applications;
- Conducting vehicle testing (all classes of vehicles); and
- Vehicle registration and licensing.



Law Enforcement

With the review of the Safety Strategy, the municipality has had to adapt to the changing environment of crime in its area and actively pursue closer working relationships with SAPS, private security, and neighbourhood watches active in the WC024 area to be able to make an impact. It is common knowledge that criminals become smarter and migrate from neighbourhood municipalities, which means that the municipality has to think smarter to always be one step ahead.

The municipality has completed all three phases of the action plan as identified during the previous review. This includes the installation of License Plate Recognition cameras (LPR) at all the main entrances and exits to Stellenbosch and Franschhoek towns. These LPR cameras are supplemented with additional LPR cameras within residential areas, which make it possible to track the direction of suspect vehicles linked to crimes picked up by these. The municipality continuously invests in CCTV to enhance safety. The municipality also has a CCTV Masterplan, which is a "living" document and is frequently updated based on needs identified concerning safety.

The use of neighbourhood watches to enhance public safety within the CBD's under the auspice of the "eyes and ears" project has assisted with crime prevention and is deemed to be a successful project.

The focus of Law Enforcement

- Fifective monitoring and surveillance of CCTV cameras with reaction units to respond immediately;
- Establishment and implementation of the CBD Safety Project—a zero tolerance approach;
- Weekly operational planning with SAPS and safety partners;
- Amendment of the structure of Law Enforcement to accommodate identified needs;
- Establishment of a Tactical Response Unit (TRU);
- Strengthening coordination of communication strategies between neighbouring municipalities;
- Social Crime Prevention Strategies in conjunction with the Section: Community Development in terms of the Council's Street People Policy and Social Justice SOP;
- Consult with the CWDM in terms of sharing resources and information flow;
- Use of innovative technology to improve enforcement strategies;
- Compile a Security and Safety Camera Master Plan for WC024;
- Completion of the municipal control room, Joint Operating Centre (JOC);
- Issuing of radios to all neighbourhood watches to be able to communicate with and through the Stellenbosch Municipality control room (JOC);
- Provide training to neighbourhood watches;
- Implementation of the externally funded Law Enforcement (Rent-a-Cop) Policy; and
- Implementation of the Reservist policy.

7.3.11 Disaster Management Plan

The National Disaster Management Centre (NDMC) provided a set of guidelines, developed in terms of Section 19(a) of the Disaster Management Act, 2002 (Act No. 57 of 2002) (DMA) and Section 3.6 of the National Disaster Management Framework, 2005 (NDMF), that provide a uniform structure and checklist to organs of state to develop a Disaster Management Plan.

This plan confirms the arrangements for managing disaster risks and for preparing for and responding to disasters within the Greater Stellenbosch Municipality as required by the Disaster Management Act, 2002 (Act 57 of 2002).



SECTION 53(1) DISASTER MANAGEMENT ACT, 2002 (ACT NO. 57 OF 2002)

- a) Prepare a disaster management plan for its area according to the circumstances prevailing in the area:
- b) Coordinate and align the implementation of its plan with those of other organs of state and institutional role-players; and
- c) Regularly review and update its plan; and through appropriate mechanisms, processes, and procedures established in terms of Chapter 4 of the Local Government: Municipal Systems Act, 2000 (Act No. 32 of 2000), consult the local community on the preparation or amendment of its plan.

7.3.11.1 The Key Outcome of the Disaster Management Plan

The Disaster Management Plan (DMP) seeks to achieve the following key outcomes:

- integration of Disaster Risk Management into the strategic and operational planning and project implementation of all line functions and role-players within the municipality;
- resilient communities; and
- an integrated, fast, and efficient response to emergencies and disasters by all role-players.

7.3.11.2 Linkage to Stellenbosch Municipality's IDP

The MSA and the Disaster Management Act require the inclusion of the Disaster Management Plan into the Integrated Development Plan (IDP) of the Stellenbosch Municipality as a core component of the IDP document. However, it is not practical to include the entire Disaster Management Plan with annexures within the IDP of the Stellenbosch Municipality. Therefore, a summary of the key points is encapsulated in the IDP.

7.3.11.3 Linkage to the Disaster Management Framework of the CWDM

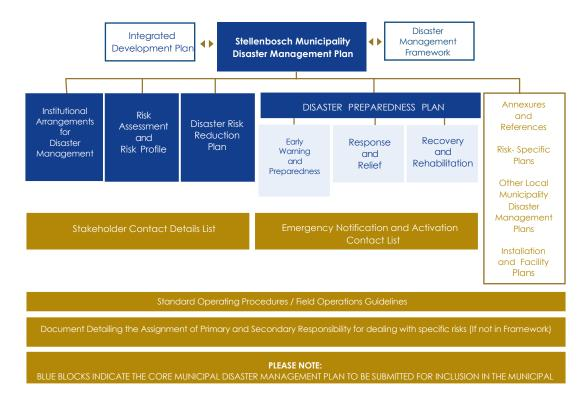
The Stellenbosch Municipality must prepare and execute its Disaster Management Plan within the Disaster Management Framework of the Cape Winelands District Municipality. The National, Western Cape Provincial, and Cape Winelands' frameworks guide the development of the municipal Disaster Management Plan and future versions of this plan.

7.3.11.4 Structure of the Disaster Management Plan

The municipal Disaster Management Plan of Stellenbosch Municipality consists of the components as indicated in the figure below:



Figure 46: Structure of Disaster Management Plan



7.3.11.5 The Purpose of the Stellenbosch Municipality Disaster Management

The purpose of Stellenbosch Municipality Disaster Management is to ensure coordination of multidisciplinary and multi-sectorial risk reduction through the integrated institutional capacity for disaster risk management, risk assessment, response and recovery, and implementation of measures aimed at:

- Preventing or reducing the risk of disasters;
- Mitigating the severity or consequences of disasters;
- Emergency preparedness;
- Rapid and effective response to disasters; and
- Post-disaster recovery and rehabilitation.

7.3.11.6 Risk assessment throughout WCO24

An all-ward-based Disaster Risk Assessment was conducted in collaboration with the Cape Winelands District Municipality to identify all possible hazards that could impact the community and environment of Greater Stellenbosch was undertaken and completed. As the environment is dynamic and constantly changing, so are the risks that affect our communities. In the period since the risk assessments took place, some of these risks would have been addressed by projects implemented by municipalities; however, new risks might have also emerged. Therefore, it is necessary to regularly review the risk assessments. Several risks were identified; however, six were identified as high-priority risks.



High-priority risks identified that pose a risk to the WCO24 are listed in the table below.

Table 50: High-Priority Risks Identified

High Priority Risks	Description of risks
A. Inability to control urbanisation	 "Urbanisation: the increase in the number of people living in towns and cities, resulting in the growth of urban populations." Several disadvantages occur with rapid and unplanned urban growth. These disadvantages include, but are not limited to, poor infrastructure / inadequate housing, water and sanitation, waste disposal and pollution, and transport and healthcare services.
B. Increased poverty and unemployment	 Poverty and unemployment directly correlate with the quality of life of the members of the community. The risk is exacerbated by the expansion of the informal sector and a low-skilled population.
C. Access to basic services	 The lack of basic services results in major personal and environmental health concerns. Lack of formal electrical infrastructure results in structural fire risks within informal settlements.
D. Safety and Security	Human-induced hazards such as crime (which includes theft, robbery, rape, and murder), gangsterism, and alcohol and drug abuse remain one of the top hazards in most wards within the Stellenbosch municipal area.
E. Poor / no electricity	 Inadequate electricity supply is not only a result of cable theft but also of continuing population growth, specifically within the informal settlements. Increased population growth leads to the increased erection of informal structures that require electricity. In most cases, electricity is obtained illegally through illegal electrical connections. Cable theft is becoming more common in larger parts of South Africa, and the Stellenbosch municipal area is not excluded from this phenomenon. This hinders the operations of businesses, households, and transportation systems.
F. Illegal dumping	Illegal dumping poses great environmental and health risks. Not only are these locations where infectious diseases spread, but they also attract unwanted pests such as cockroaches, mice, and rats. In most cases, illegal dumping occurs in highly populated informal settlements due to a lack of proper and frequent waste disposal.

The figure below illustrates the types of disasters that pose the highest risks within the area of the Stellenbosch Municipality, the disaster risk reduction plans, and stakeholders in the event of a disaster. The municipality engages on numerous platforms by partnering with stakeholders to gain access to new resources, information, expertise, and skills to facilitate service delivery.

Figure 47: Highest Risk, Disaster Risk Reduction Plans and Stakeholders

Risks Aircraft incidents Chemical spills: Hazmat incidents Chlorine stations Climate change (high/strong winds, heatwaves, cold Communicable disease: COVID-19 pandemic, (H1N1 influenza, ebola) Dam wall failure Drought Environmental pollution (air, water, ground contamination, pest infestation) Erosion Explosive storage (fuel, gas) Fire – veld and runaway fires Floods Infrastructure decay Insufficient hydrants IT – Failure of system: access to info Poverty Power failure Rock falls Seismic hazards Service disruption (electricity, sewerage and drainage, solid waste management, water supply) Strikes / social conflict Transport incidents (road, railway accidents) Tree fell

	Disaster Risks Reduction Plans
‡	Disaster Preparedness Plan: Fire
‡	Disaster Preparedness Plan: Flooding
*	Disaster Preparedness Plan: Earthquake
\$	Disaster Preparedness Plan: Infrastructure Failure
‡	Disaster Preparedness Plan: Transport Incidents
\$	Disaster Preparedness Plan: Hazardous Materials Incidents
‡	Disaster Preparedness Plan: Drought – 90-day action plan
‡	Disaster Preparedness Plan: Prolonged Electricity Interruptions
\$	Disaster Preparedness Plan: Ida's Valley dam wall failure

Stakeholders

- Internal municipal departments
- Local ward councillors
- Provincial departments: Social Development
- Provincial Department: Disaster Management
- \$ASSA (local and regional offices)



7.3.11.7 Implementation Plan: Disaster Management

Table 51: Summary Results: Disaster Management Plan - IDP Deliverables 2022 - 2027

Rating	Progress Description	2022/23	2023/24
©	Project completed	7	1
e	Project in progress.	0	5
8	Not completed / No budget available / District Function / Provincial Function	0	0
N/A	IDP Deliverable Not Yet Measured	0	0
Total IDP Deliverable	es	7	6

Table 52: Disaster Management Interventions

-													
				Funding	Туре								Project Rating
	A	Municipal Funding	•	Grant Funding	External Loan / Funding	×	No funding required	©	Project completed.	(2)	Project in progress.	8	Not completed / No budget available / District Function / Provincial Function

				IMPLEMENTATI	ON PLAI	N: DISASTER	R MANAGE	MENT									
IDP	Key Activity / Project /	Description of			target	Year 1 Target	Year 2 Target	Year 3 Target	Year 4 Target	Year 5 Target	Type		Pro	gress Ro	ating		Performance Comment
Ref No	Programme / Initiative (measurable action)	Unit of Measurement	Project description	Stakeholders	5-year tc	2022/23	2023/24	2024/25	2025/26	2026/27	Funding .	2022/23	2023/24	2024/25	2025/26	2026/27	
ТВС	Conduct fire awareness sessions	Number of fire awareness sessions conducted by 30 June	Safer Communities Project Plan (For implementation throughout the year: Fire Resilient Communities)	Disaster Management and other internal stakeholders	240	48	48	48	48	48	A	©	(4)	n/a	n/a	n/a	59 fire awareness sessions had been conducted by 30 June 2023. 52 fire awareness sessions will be conducted by 28 February 2024.



				IMPLEMENTAT	ON PLAI	N: DISASTEI	R MANAGE	MENT									
IDP	Key Activity / Project /	Description of			arget	Year 1 Target	Year 2 Target	Year 3 Target	Year 4 Target	Year 5 Target	Туре		Pro	gress Ro	ating		Performance Comment
Ref No	Programme / Initiative (measurable action)	Unit of Measurement	Project description	Stakeholders	5-year target	2022/23	2023/24	2024/25	2025/26	2026/27	Funding Type	2022/23	2023/24	2024/25	2025/26	2026/27	
TBC	Facilitate COVID-19 vaccination drives in WCO24	Number of COVID-19 vaccination drives facilitated by 30 June	COVID-19 is a respiratory illness similar to the flu (cough, fever, fatigue and aching body / muscles). More commonly than the flu, it can become severe causing viral pneumonia (difficulty breathing).	Department of Health, Disaster Management and all relevant Stakeholders	5	5	n/a	n/a	n/a	n/a	A	©	n/a	n/a	n/a	n/a	This IDP deliverable was completed in collaboration with the DoH.
ТВС	Respond to fire incidents within 14 minutes	Percentage of fire incidents responded to within 14 minutes	Flood / Fire Response	Disaster Management	85%	85%	85%	85%	85%	85%	A	©	©	n/a	n/a	n/a	Target achieved with 93.92%. 15 calls were attended to within 14 minutes. The target achieved for the 2023/24 financial year by 28 February 2024 is 76.60%.
ТВС	Installation of smoke alarms	Number of smoke alarms installed by 30 June	Fire Prevention / Safety	Disaster Management	1 500	300	300	300	300	300	A	©	(2)	n/a	n/a	n/a	Target achieved. 777 smoke alarm detectors were installed in the 2022/23 financial year. 366 smoke detectors had been installed by 28 February 2024.
ТВС	Implement water safety programmes within WCO24	Number of water safety programmes implemented within WCO24 by 30 June	Water Safety Programmes	Disaster Management Santam / NSRI	10	2	2	2	2	2	A	©	=	n/a	n/a	n/a	Two (2) water safety programmes were implemented by 30 June 2023. One (1) water safety programme will be implemented by 28 February 2024.



				IMPLEMENTATI	ON PLAI	N: DISASTER	R MANAGE	MENT									
IDP	Key Activity / Project /	Description of			arget	Year 1 Target	Year 2 Target	Year 3 Target	Year 4 Target	Year 5 Target	Туре		Pro	gress Ro	ating		Performance Comment
Ref No	Programme / Initiative (measurable action)	Unit of Measurement	Project description	Stakeholders	5-year target	2022/23	2023/24	2024/25	2025/26	2026/27	Funding	2022/23	2023/24	2024/25	2025/26	2026/27	
ТВС	Create EPWP job opportunities within the Department: Fire and Disaster Management	Number of EPWP jobs created within the Department: Fire and Disaster Management by 30 June	EPWP – job creation initiative across all departments	EPWP Project- holders	50	10	10	10	10	10	A	©	•	n/a	n/a	n/a	Target achieved. 16 jobs were created in the 2022/23 financial year. 16 appointments for the 2023/24 financial year by 28 February 2024. Appointments are dependent on the availability of EPWP grant funds.
TBC	Conduct disaster risk assessments in WCO24	Number of disaster risk assessments conducted in WCO24 by 30 June	Disaster Risk Assessments conducted to determine the increase in vulnerability: Croydon Jamestown Lanquedoc Langrug Kayamandi Jonkershoek Groot Drakenstein Backsberg	Disaster Management	10	2	2	2	2	2	•	©	©	n/a	n/a	n/a	Target achieved. Three (3) risk assessments were completed in the 2022/23 financial year. One (1) risk assessment to be completed by 28 February 2024.



7.3.12 Local Economic Development Strategy

Local Economic Development (LED) is not an explicit municipal function as defined in the Constitution of the Republic of South Africa, 1996. Instead, it is an obligation imposed on local government in terms of sections 152 and 153 of the Constitution that stipulates the objectives of local government are to promote social and economic development within its financial and administrative capacity.

Stellenbosch Municipality is thus legally compelled to promote social and economic development in its area of jurisdiction and should play the leading role in municipal sector planning.

The focus on individual economic sectors and spatial planning as the key focus areas, rather than on social and economic development results tends to delink economic growth benefits (increase in indicators like GDP, per capita income, etc.) into local economic development benefits (improvement in the life expectancy rate, infant mortality rate, literacy rate, and poverty rate).

Local economic development is the means of systematic identification, development, and utilisation of economic opportunity to benefit local businesses and create opportunities for local communities to improve the lives of residents.

The growth of the informal economy reduces the demand for jobs while increasing the number of entrepreneurs and potential contributors to private sector demand.

The health of the entire economy is important. The economy does not divide neatly into the 'formal sector' and the 'informal sector'. Rather, the different sectors, such as manufacturing, tourism, services, and construction, are on a continuum that has a more formal and a more informal end.

The great challenge to local government, in its support for economic development, is to enable job opportunities at different points along the continuum while ensuring health and safety, orderly planning, and management. All work, whether on the more formal or more informal ends of the continuum, has to be valued, especially when unemployment is high and when there is a highly probable link between unemployment and crime. The number of people relying on the informal economy for work can and will increase, while the formal economy struggles to grow and make meaningful progress in global markets.

Given the above, local economic development is therefore a multi-stakeholder effort in support of creating economic opportunities for both the private sector and the local community.

7.3.12.1 Strategic approach

The strategic approach to LED in general is to create economic opportunities for all citizens residing in the Stellenbosch Municipal Area. It is imperative that the municipality, in partnership with role players in society, review its strategy going forward to ensure better resilience in its economy to deal with future challenges and contribute towards better livelihoods for all.

Technology changes, especially connectivity, have become more important for businesses and the government to do business. This was highlighted by the lockdown experience that forced the municipalities to work remotely.

The following ways of doing business must be seen within the context of the "new normal":

To maximise prospects for sustained economic growth, stakeholders must be permitted to strengthen their competitiveness and collaboration within the local business environment.



- Networking, local government responsiveness to business needs, effective service delivery, and business-oriented organisational structuring will be used to address this aspect;
- New business development or investment and expansion of existing businesses will be actively promoted, as the consequence of increased investment more often than not resulting in new jobs and local economic growth. Spatial development framework planning, the Integrated Zoning Scheme, aligned municipal infrastructure services provision, and municipal financial management tools will be used to address this aspect;
- It appears that the formal economy is rapidly becoming more informal, as seen in the increase in the number of occupational practices and businesses run from residential premises. The informal economy offers diverse opportunities for absorbing those who have lost their jobs and for new entrants into the economy. The integrated zoning scheme, aligned municipal infrastructure services provision, and municipal financial management tools will be used to address this aspect;
- Create an enabling environment. An enabling environment refers to "a set of policies, institutions, support services, and other conditions that collectively improve or create a general business setting where enterprises and business activities can start, develop, and thrive." Spatial Development Framework planning, the integrated zoning scheme, aligned municipal infrastructure services provision, and municipal financial management tools will be used to address this aspect; and
- The formal and informal parts of the economy are mutually interdependent. The good health of one depends on the good health of the other. It is difficult to promote the growth of smaller enterprises if the overall rate of economic growth is slow. Dedicated networking projects to create opportunities for the informal economy to contribute to the demands of the formal economy will be used to address this aspect.



7.3.12.2 Implementation Plan: Local Economic Development (LED)

Table 53: Summary Results: Local Economic Development (LED) - IDP Deliverables 2022 - 2027

	Account 1004: 1004: 1004: 1004: (112)		
Rating	Progress Description	2022/23	2023/24
©	Project completed	7	0
@	Project in progress.	2	9
8	Not completed / No budget available / District Function / Provincial Function	0	0
N/A	IDP Deliverable Not Yet Measured	0	0
Total IDP Deliverab	les	9	9

Table 54: Local Economic Development Interventions

			Fundi	ng Typ	е								Project Rating
A	Municipal Funding	•	Grant Funding		External Loan / Funding	×	No funding required	©	Project completed.	(2)	Project in progress.	8	Not completed / No budget available / District Function / Provincial Function

				IMPLEMENTATION	PLAN: LO	OCAL ECON	IOMIC DEVI	ELOPMENT (LED)								
IDP		Key Activity / Project /	Description of		target	Year 1 Target	Year 2 Target	Year 3 Target	Year 4 Target	Year 5 Target	уре		Pro	gress R	ating		Performance
Ref No	Strategy	Programme / Initiative (measurable action)	Unit of Measurement	Description	5-year to	2022/23	2023/24	2024/25	2025/26	2026/27	Funding 1	2022/23	2023/24	2024/25	2025/26	2026/27	Comment
ТВС	Strategy 1: Ensure effective local business networking and sector consultation to improve the municipality's responsiveness to local businesses, entrepreneurs and the economic environment	Facilitate sector meetings	Number of sector meetings facilitated by 30 June	Design and maintain institutional arrangements with all dominant sector players to ensure alignment and information sharing	10	2	2	2	2	2	A	©	@	n/a	n/a	n/a	Target achieved. One (1) economic sector meeting / engagement facilitated for 2023/24 financial year.



	IMPLEMENTATION PLAN: LOCAL ECONOMIC DEVELOPMENT (LED)																
IDP		Key Activity / Project /	Description of		ırget	Year 1 Target	Year 2 Target	Year 3 Target	Year 4 Target	Year 5 Target	Туре		Pro	gress R	ating		Performance
Ref No	Strategy	Programme / Initiative (measurable action)	Unit of Measurement	Description	5-year target	2022/23	2023/24	2024/25	2025/26	2026/27	Funding 1	2022/23	2023/24	2024/25	2025/26	2026/27	Comment
TBC	Strategy 2: Establish a networking and mentoring system to ensure SMME development	Conduct business outreach sessions	Number of business outreach sessions conducted by 30 June	Regular seminars and workshops for SMMEs facilitated by the municipality and Private Sector Partners	20	4	4	4	4	4	A	©	©	n/a	n/a	n/a	Target achieved. 6 business outreach sessions were completed by 30 June 2023.
TBC	Strategy 2: Establish a networking and mentoring system to ensure SMME development	Facilitate sector meetings	Number of sector meetings facilitated by 30 June	An annual mentorship programme in collaboration with a Non-Profitable Organisation the University and Industry players in the municipal area.	20	4	4	4	4	4	A	©	\(\text{\ti}\text{\texi{\text{\texi\text{\texi}}\text{\text{\text{\text{\text{\text{\text{\text{\text{\text{\texi}\text{\text{\text{\text{\texi}\text{\text{\text{\text{\texi}\titt{\text{\text{\text{\text{\texi}\text{\text{\texi}\tint{\text{\text{\text{\text{\text{\text{\texi}\tint{\text{\texi}\	n/a	n/a	n/a	1 mentorship programme facilitated in September 2022. 4 training initiatives were held in the 4th quarter of the 2022/23 financial year.
ТВС	Strategy 3: Proactively identify opportunities for new investment and expansion	Alignment of the Red Tape Reduction Strategy to the SDF	Number of Red Tape Reduction Strategies aligned to the SDF by 31 May	Align Economic Development Strategies with the SDF of the municipality and ensure service standards are maintained to fast-track land development approvals and authorisations to reduce turnaround time for investors.	1	1	n/a	n/a	n/a	n/a	A	©	n/a	n/a	n/a	n/a	The target was achieved in the 2022/23 financial year.



	IMPLEMENTATION PLAN: LOCAL ECONOMIC DEVELOPMENT (LED)																
IDP		Key Activity / Project /	Description of		arget	Year 1 Target	Year 2 Target	Year 3 Target	Year 4 Target	Year 5 Target	Туре		Pro	gress R	ating		Performance
Ref No	Strategy	Programme / Initiative (measurable action)	Unit of Measurement	Description	5-year target	2022/23	2023/24	2024/25	2025/26	2026/27	Funding Type	2022/23	2023/24	2024/25	2025/26	2026/27	Comment
TBC	Strategy 3: Proactively identify opportunities for new investment and expansion	Review the Local Economic Development Strategy	Number of Local Economic Development Strategies reviewed by 30 June	Inclusion of new economic opportunities in the IDP and Economic Development Strategy identified during the municipal public engagement processes for evaluation of feasibility and implementation with stakeholders.	5	1	1	1	1	1	A	©	=	n/a	n/a	n/a	Target achieved.
ТВС	Strategy 4: Manage and develop tourism as one of the key economic sectors	Submission of quarterly LTO reports to the Municipal Manager	Number of quarterly LTO reports submitted to the Municipal Manager	Facilitate the development of tourism attractions, as contained in the Local Economic Development Strategy, in all sectors and at all levels of the local economy.	120	24	24	24	24	24	A	=	@	n/a	n/a	n/a	Target was amended for the outer financial years.
TBC	Strategy 5: Manage and develop tourism as one of the key economic sectors	Develop a Tourism Policy	Number of Tourism Policies developed by 31 March	Ensure implementation of strategies in partnership with Local Tourism bodies to ensure the sustainably of the sector and the creation of more job opportunities while transforming the tourism sector to become more inclusive.	n/a	n/a	n/a	n/a	n/a	n/a	A	n/a	n/a	n/a	n/a	n/a	The Tourism Policy forms part of the LED Strategy.



				IMPLEMENTATION	PLAN: L	OCAL ECON	NOMIC DEV	ELOPMENT (LED)								
IDP		Key Activity / Project /	Description of		ırget	Year 1 Target	Year 2 Target	Year 3 Target	Year 4 Target	Year 5 Target	Туре		Pro	gress R	ating		Performance
Ref No	Strategy	Programme / Initiative (measurable action)	Unit of Measurement	Description	5-year target	2022/23	2023/24	2024/25	2025/26	2026/27	Funding	2022/23	2023/24	2024/25	2025/26	2026/27	Comment
TBC	Strategy 5: Manage and develop tourism as one of the key economic sectors	Review the Tourism Policy	Number of Tourism Policies reviewed by 31 March	Ensure implementation of strategies in partnership with Local Tourism bodies to ensure the sustainably of the sector and the creation of more job opportunities while transforming the tourism sector to become more inclusive.	4	n/a	1	1	1	1	A	n/a	=	n/a	n/a	n/a	The Tourism Policy forms part of the LED Strategy. A review of the Tourism Strategic Plan is to be completed by 31 March 2024.
TBC	Strategy 6: Facilitate rural development and farmer support	Allocation of Municipal Agricultural Land to emerging farmers	Number of municipal agricultural land allocated to emerging farmers by 30 June	Facilitate the development of new farming operations for emerging farmers on municipal land and through cooperation with existing farms.	10	2	2	2	2	2	A	©	=	n/a	n/a	n/a	16 farming applications have been received. An item was prepared for the Council and the four portions were approved, and the land was allocated to the successful applicants. An official handover will be done in the first quarter of 2024.
TBC	Strategy 6: Facilitate rural development and farmer support	Review the Municipal Agricultural Land Policy	Number of Municipal Agricultural Land Policies reviewed by 30 June	Collaborate with the Departments of Agriculture, Rural Development and Land Affairs around land and farming matters.	5	1	1	1	1	1	A	©	(2)	n/a	n/a	n/a	Review to be completed by June 30, 2024.



				IMPLEMENTATION	PLAN: L	OCAL ECON	NOMIC DEVI	ELOPMENT (LED)								
IDP		Key Activity / Project /	Description of	Year 1 Year 2 Year 3 Year 4 Year 5 Target Target Target Target Target		уре		Pro	gress R	ating		Performance					
Ref No	Strategy	Programme / Initiative (measurable action)	Unit of Measurement	Description	5-year to	2022/23	2023/24	2024/25	2025/26	2026/27	Funding 1	2022/23	2023/24	2024/25	2025/26	2026/27	Comment
ТВС	Strategy 7: Facilitate income- generating opportunities for the unemployed.	Create job opportunities through the EPWP	Number of job opportunities created through the EPWP by 30 June	The implementation and expansion of the EPWP programme in the municipality by providing income opportunities and skills for the unemployed in Stellenbosch fairly and transparently.	5800	1 400	1 100	1100	1100	1100	A	©	=	n/a	n/a	n/a	Linked to LED Strategy, Mayoral Outcome, and Top Layer SDBIP 1 449 job opportunities were created by 30 June 2023. 857 job opportunities were created for 2023/24 financial year, by 28 February 2024.



7.3.13 Community Development Strategy

Moreover, Schedules 4b and 5b list the functions of local government to include the following, which have relevance to community development functions:

- Childcare facilities;
- Building regulations (concerning SANS 10400S);
- Municipal Planning (concerning ECD registration applications and provisions to be made for social infrastructure, inclusive of education and health services);
- Municipal public works (accessibility);
- Local amenities (concerning the contribution to social development);
- Local sports fields (regarding their contribution to social development);
- Municipal parks and recreation (regarding the contribution to social development); and
- Municipal roads (accessibility).

INTERGOVERNMENTAL RELATIONS FRAMEWORK ACT, 2005 (ACT NO. 13 OF 2005) (IGRFA)

The IGRFA, which defines the relationship between the three spheres of government and facilitates coordination in the implementation of policy and legislation, includes coherent government, effective provision of services, monitoring implementation of policy and legislation, and realisation of national policies. Because these services are primarily provided by the national and provincial spheres of government but significantly affect local communities and residents, this department / function plays a pivotal role.

LOCAL GOVERNMENT: MUNICIPAL SYSTEMS ACT, 2000 (ACT NO. 32 OF 2000) (MSA)

The MSA further demonstrates in Chapter 4 the mandate of the municipality to develop a culture of community participation (16(1)(b)) in order to contribute to building the capacity of— (i) the local community to enable it to participate in the affairs of the municipality (networks and forums) and must do so with specific emphasis on the inclusion of (17(2)) the specific needs of (a) people who cannot read or write; (b) people with disabilities; (c) women; and (d) other disadvantaged groups.

The White Paper on Local Government (1998:23–26) identifies four interrelated characteristics of the role and function of local government related to community development:

- Maximising social development and economic growth: The role and function of the local government are to promote the development of communities so that the basic needs of the poor and vulnerable are met. It involves the regulation of service delivery. This means that the local government is not directly responsible for services but rather takes steps (i.e., strategies) to encourage good service delivery that addresses the specific needs of the specific community. It could therefore be viewed as a facilitation role. Partnerships between organisations could be encouraged, training opportunities could be provided, and facilities could be developed to support existing service providers in the community;
- Integrating and coordinating: Coordination should include national and provincial departments, trade unions, community groups, and private sector institutions. "Developmental local government must provide a vision and leadership for all those who have a role to play in achieving local prosperity." An IDP could contribute to proper coordination;
- Democratising Development: Local Government practices should be aimed at the involvement of "...citizens and community groups in the design and delivery of municipal programmes".



- Coordination should lead to democratic "...leadership, encouragement, practical support, and resources for community action." Another key aspect is that democratic development should aim to involve all community groups; and
- Leading and learning: Community development should lead to networks, partnerships, and coalitions. To this extent, a Memorandum of Understanding (MOU) was signed with DSD.
- It includes training opportunities and awareness programmes. The ultimate aim is to empower communities and create opportunities for sustainable change and growth. The emphasis is therefore on capacity building within communities.

The above characteristics are aimed at improving service delivery within the constraints of available resources. As mentioned before, partnerships with businesses and non-profit organisations (NGOs) become a key aspect of this developmental model (White Paper on Local Government, 1998:35). These services are aimed at specific vulnerable groups, and social issues are also highlighted in policy documents.

Further to the above, the department gives effect to the strategic goal of Dignified Living in the IDP of Stellenbosch Municipality through:

- The implementation of critical key performance areas and processes associated with the creation of a conducive environment for community / social development, forging relations with national, provincial, and local stakeholders, and the generation of current social data; and
- The development of six vulnerable groups (youth, gender, children, elderly, people who are homeless, and people living with disabilities) within the municipal area through strategy and policy development and monitoring and reporting on the intended goals of the department's key performance areas.



7.3.13.1 Implementation Plan: Community Development Strategy

Table 55: Summary Results: Community Development - IDP Deliverables 2022 - 2027

Rating	Progress Description	2022/23	2023/24
©	Project completed	4	0
©	Project in progress.	0	4
8	Not completed / No budget available / District Function / Provincial Function	0	0
N/A	IDP Deliverable Not Yet Measured	0	0
Total IDP Deliverat	oles	4	4

Table 56: Community development projects / programmes / initiatives

		Fundi	ng Typ	е				Project Rating							
A	Municipal Funding	• Grant Funding		External Loan / Funding	×	No funding required	©	Project completed.	<u></u>	Project in progress.	8	Not completed / No budget available / District Function / Provincial Function			

			IMPLEMENTA	ION PLA	N: COMM	UNITY DEV	ELOPMENT	STRATEGY								
IDP	Key Activity / Project /		Partnerships / IGR	target	Year 1 Target	Year 2 Target	Year 3 Target	Year 4 Target	Year 5 Target	Туре		Pro	ogress R	ating		Performance Comment
Ref No	Programme / Initiative (measurable action)	Description of Unit of Measurement	Structure / Interdepartmental	5-year to	2022/23	2023/24	2024/25	2025/26	2026/27	Funding	2022/23	2023/24	2024/25	2025/26	2026/27	
TBC	Training of youth through the Mayoral Youth Skills Development Programme	Number of Youth trained through the Mayoral Youth Skills Development Programme by 30 June	Approved service providers	300	60	60	60	60	60	A	©	©	n/a	n/a	n/a	Target achieved. 62 youth trained through the Mayoral Youth Skills Development Programme in the 2022/23 financial year. 38 youth had been trained by 28 February 2024.
ТВС	Conduct Youth Job Readiness Training	Number of Youth Job Readiness training conducted by 30 June	Department of Social Development (DSD)	600	120	120	120	120	120	A	©	(2)	n/a	n/a	n/a	127 youth trained by 30 June 2023. 52 youth attended the Youth Job Readiness by 28 February 2024.
ТВС	Host quarterly Registration of Early Childhood Development Centres capacity building workshops	Number of quarterly Registration of Early Childhood Development Centres capacity building workshops hosted	DSD, Cape Winelands District Municipality, Department of Education, Internal Municipal Departments, NGOs	20	4	4	4	4	4	A	©	=	n/a	n/a	n/a	4 workshops were completed by 30 June 2023. 2 workshops are to be conducted by 28 February 2024.



			IMPLEMENTA	TION PLA	N: COMM	UNITY DEV	ELOPMENT	STRATEGY								
IDP	Key Activity / Project /		Partnerships / IGR	target	Year 1 Target	Year 2 Target	Year 3 Target	Year 4 Target	Year 5 Target	Туре		Pro	ogress R	ating		Performance Comment
Ref No	Programme / Initiative (measurable action)	Description of Unit of Measurement	Structure / Interdepartmental	5-year tc	2022/23	2023/24	2024/25	2025/26	2026/27	Funding	2022/23	2023/24	2024/25	2025/26	2026/27	
TBC	Establishment of the Greater Stellenbosch GBV Forum	Number of Greater Stellenbosch GBV Forums established by 30 June	DSD, SAPS, NGOs	1	0	1	0	0	0	A	n/a	n/a	n/a	n/a	n/a	DSD indicated that DSD would be the driver of these structures. To be included in the 23/24 implementation plan of the MOU between two government entities. The IDP deliverable was omitted from the DSD MOU. Discussions did, however, include that DSD is to establish a GBV Forum. Will be included in an addendum to the MOU.
ТВС	Facilitate network meetings with collaborative structures	Number of network meetings with collaborative structures held by 30 June	SCAN, DSD, ECD Forums	60	12	12	12	12	12	A	©	(2)	n/a	n/a	n/a	Target achieved. 22 network meetings were facilitated by 30 June 2023. 8 network meetings were facilitated by 28 February 2024.



7.3.14 Human Resource Strategy

High quality and a responsive Stellenbosch Municipality, with a focus on skills identification, supply, demand, retention, employability, and social mobility, is essential if the municipality is to realise its IDP ambitions. As such, Stellenbosch Municipality needs to be pre-emptive in terms of its human resource requirements and more responsive to service delivery improvement and best practices. The strategic role of Human Resource Management and Development (HRM&D) is ultimately to facilitate performance improvement through people. The table below provides a clarification of roles and involves the following:

- Understanding the business environment within which HRM&D operates;
- Partnering with management in effective people practices;
- Enabling change and transition;
- Engaging constructively with internal and external stakeholders' groups; and
- Delivering service-level commitments.

Table 57: Clarifying the role of HRM&D vis-à-vis Manager and employees

HRM	Line Managers	Employees
 Develops HRM&D strategies, principles, policies, and procedures in line with business requirements. Ensures consistency and standardisation of processes and practices across the municipality. Provides expert advisory services. Ensure the application of appropriate best practice HRM&D service. Partners line management in effective people practices Enables change and transition. Facilitates the assimilation of culture and values. Build the capacity of line managers to effectively manage people. Ensure good corporate governance around HRM&D practices. Delivers on service level agreements. Measures and reports on the effectiveness of HRM&D services within the municipality. Interaction and negotiations with trade unions and feedback. 	 Partners with HRM&D in developing and implementing HRM&D strategies to achieve results. Manage people according to HRM&D principles, policies, and procedures. Complies with HRM&D legal requirements. Proactively engages and partners with HRM&D around business and people challenges and solutions. Initiate and lead change. Drives the organisational values. Takes responsibility for being informed of HRM&D matters and building their own people management skills. Follows fair and procedural HRM&D practices and processes. Ensures high performance through effective performance management and retention practices. Communicates and gives feedback on service level expectations. Tracks and measures the impact of HRM&D strategies in functional areas. Measure and report on the effectiveness of people management within functional areas. 	Partners with line and HRM&D to: Remain relevant to local; government by taking responsibility for own performance development and career planning; Taking advantage of appropriate opportunities for development; Remain informed of HRM&D policy and procedure; Discuss expectations; Take personal accountability for and support change initiatives; Live the organisational values; Participate in HRM&D surveys and feedback mechanisms; and Provides feedback to / and liaises with Unions and relevant employee forums.

This HRM&D Framework provides Stellenbosch Municipality with the structure to plan, implement, monitor, and improve its HRM&D standards. This framework does not operate in isolation and will be central to all activities involving the human resources of Stellenbosch Municipality. It is, therefore, not an HR document but must be "owned" by the Council, management, staff, and trade unions. Since the field of HR management is a dynamic discipline, it is envisaged that this framework will change and develop over time to reflect the realities of the municipality's environment.



Table 58: Key Strategies

Strategic Focus Area (SFA)	Key strategies	Alignment with HR Standards
SFA 1: Valley of Possibility	Ensuring that infrastructure and service planning and resourcing occur sustainably over the long term and draw on the expertise of other service delivery agencies, the private sector, and the university.	\$ Strategic HR Management.
SFA 2: Green and Sustainable Valley	Focusing more strongly on the environmental planning and management function, including appropriate resourcing.	 Strategic HR Management. Talent Management. Learning and Development.
SFA3: Safe Valley	Securing adequate permanently employed HR, facilities, and equipment (specifically fleet) to undertake the specialist functions of traffic management, fire and rescue services, and disaster and event management on a 24/7 basis and to comply with legal standards. Establishing adequate, integrated law enforcement capacity is present in every ward of the municipality.	Strategic HR Management.Learning and
SFA 4: Dignified Living	Ensuring the delivery of a comprehensive range of services to vulnerable groups and the coordinated cooperation of service providers at all levels in the delivery and management of services to these groups.	Development. Learning and Development.
SFA 5: Good Governance and Compliance	Ensuring that functional areas have the capacity and readiness to deliver services in terms of short-, medium-, and long-term objectives and targets. Ensuring that all staff have the opportunity for leadership development within their functional areas and municipal management generally. Ensuring regular performance management of staff at all levels within the organisation. Undertaking strategic planning for the longer and shorter terms, the municipality, and local areas Implementing regular auditing of processes. Celebrating excellence in service delivery, both external and internal to the municipality. Renewing intergovernmental efforts to establish a municipal court in Stellenbosch.	 Strategic HR Management. Talent Management. Learning and Development. Performance Management/ Reward and Recognition. Strategic HR Management. HR Risk Management. Reward and Recognition. Talent Management.

7.3.15 ICT Strategy

7.3.15.1 Background

Information and Communication Technology (ICT) Systems and Services are playing an ever-increasing role as a strategic enabler of organisational transformation and service delivery in the public sector. There is also a growing acknowledgement at the corporate governance level that ICT services and systems form an integral part of the municipal service delivery value chain.

The continuous alignment of ICT services and systems with the strategic goals and objectives of the municipality, as well as statements of direction from the National Government and the Western Cape Provincial Government, impose major challenges on the Department: ICT and its resources.

This document aims to articulate and describe changes in the Stellenbosch Municipality's ICT Strategy with the view of ensuring alignment with the municipality's strategy. The emphasis is placed on identifying the municipality's new requirements and opportunities for information and communication technology to move towards meeting the ICT-related requirements of the municipality and management. The municipality intends to review and update the ICT Strategy for approval in the 2023/24 financial year.



The successful implementation of the municipality's IDP and the achievement of its strategic objectives are highly dependent on several critical enabling resources to be managed effectively to support the IDP, including finances, human resources, and information technology.

The achievement of the strategic objectives of the municipality's IDP is indirectly dependent on various information technology services, without which the core and supporting functions of the municipality will not be able to operate. The vital ICT-related services include:

- Provisioning of Municipal Financial Management and Payroll Management software applications;
- Hosting of the municipal website;
- E-mail and internet services;
- Data storage;
- Data recovery;
- ICT planning;
- Provisioning of the network, wireless networks, and telephony services;
- End-user support for the ICT environment;
- Disaster Recovery Management;
- Business Continuity;
- ICT Risk Management;
- ICT contract management; and
- Public Wi-Fi.

7.3.15.2 The Mission and Vision of ICT

ICT's mission is to deliver cost-effective ICT infrastructure and ICT business solution services that will provide the most enabling environment to assist the Stellenbosch Municipality in delivering sustainable services that are operationally efficient and cost-effective to all its stakeholders and communities, which includes:

- Cost-effective solutions;
- Quality Service Delivery;
- Ongoing performance monitoring; and
- Aligned to business processes.

The vision of the ICT Department is to become a trusted and reliable information and communication technology partner to enable Stellenbosch Municipality's management and end-users to build a better town using cutting-edge ICT technology solutions.

7.3.15.3 Success Factors to Adopt in getting closer to the community

The Department: ICT will continue to strive to achieve its goals of closing the gap between the municipality and the community by improving services and engagement. These goals include:

- Understanding the needs of the community;
- Always deliver a consistent and quality service; and
- Manage the relationships with vendors and stakeholders providing a service to the public.



7.3.15.4 Implementation Plan: ICT Strategy

Table 59: ICT Interventions

		Fundin	д Туре								Project Rating
A	Municipal Funding	Grant Funding	Externa Loan Fundin	×	No funding required	©	Project completed.	@	Project in progress.	8	Not completed / No budget available / District Function / Provincial Function

		IMPLEMENTATION PLAN: ICT ST	RATEG	Υ						
IDP			target	Year 1 Target	Year 2 Target	Year 3 Target	Year 4 Target	Year 5 Target	Туре	
Ref No	Key Activity / Project / Programme / Initiative (measurable action)	Description of Unit of Measurement	5-year to	2022/23	2023/24	2024/25	2025/26	2026/27	Funding	Performance Comment
TBC	Implementation of a Desktop Refreshment Policy and Hardware Standardisation over 3 years	Number of desktop refreshment policies and hardware standardisation implemented by 30 June	1	n/a	n/a	n/a	n/a	n/a	A	
ТВС	Completion of a Business Case for System Integration (Collaborator, Ignite, SAMRAS, IMQS, and GIS etc.)	Number of Business Cases for System Integration completed by 30 June	1	n/a	n/a	n/a	n/a	n/a	A	
TBC	Drafting of a Smart City Framework*	Number of Smart City Frameworks drafted by 31 May	1	n/a	n/a	n/a	n/a	n/a	A	
TBC	Development of a 3-year Public Wi-Fi Strategy*	Number of 3-year Public Wi-Fi Strategies developed by 31 May	1	n/a	n/a	n/a	n/a	n/a	A	
TBC	Upgrading of the ICT Infrastructure Network (Cameras and High sites and Hardware Replacement)*	Number of the ICT Infrastructure Networks (Cameras and High sites and Hardware Replacement) upgraded by 30 June	1	n/a	n/a	n/a	n/a	n/a	A	The implementation plan for the ICT Strategy will be monitored on a departmental level.
TBC	Implementation of the Corporate GIS modules plus aerial photography (Customer Care, Asset Management etc)	Number of Corporate GIS modules plus aerial photography (Customer Care, Asset Management etc) implemented by 30 June	1	n/a	n/a	n/a	n/a	n/a	•	departmentarievei.
ТВС	Development of a 3-year Fibre Strategy for the Stellenbosch Municipality*	Number of 3-year Fibre Strategies for the Stellenbosch Municipality developed by 30 June	1	n/a	n/a	n/a	n/a	n/a	A	
ТВС	Implement a 3-year Cabling Maintenance Solution for all ICT needs.*	Number of Cabling Maintenance Solutions implementation reports submitted to the Director: Corporate Services	3	n/a	n/a	n/a	n/a	n/a	A	
TBC	Upgrading of the audio and visual equipment in the Council Chambers, Stellenbosch*	Number of audio and visual equipment in the Council Chambers, Stellenbosch upgraded by 30 June	1	n/a	n/a	n/a	n/a	n/a	A	



		IMPLEMENTATION PLAN: ICT ST	RATEG	Υ						
IDP			ırget	Year 1 Target	Year 2 Target	Year 3 Target	Year 4 Target	Year 5 Target	lype	
Ref No	Key Activity / Project / Programme / Initiative (measurable action)	Description of Unit of Measurement	5-year to	2022/23	2023/24	2024/25	2025/26	2026/27	Funding	Performance Comment
ТВС	Implementation of a Digital Employee Management Solution*	Number of Digital Employee Management Solutions implemented by 30 June	1	n/a	n/a	n/a	n/a	n/a	A	



CHAPTER 8: Council Term Projects 2022 – 2027

8.1 Smart City

As cities compete for global investment and talent in efficient cities with fewer red tape barriers, ICT competitiveness comes centre stage. A smart city is adaptable to change and demands that emanate from growth and, in response, applies information and communication technologies to enhance performance and urban services to respond to demand while reducing consumption, waste, and costs. Smart cities need to capitalise on digital technology to facilitate the speed of information, support more efficient delivery of goods and services, and contribute to the greater vibrancy of cities.

A smart city is a municipality that uses information and communication technologies to increase operational efficiency, share information with the public, and improve both the quality of government services and citizen welfare.

8.1.1 Guiding Principles to create inclusive smart cities

For a smart city to be inclusive, it should adhere to six interdependent principles. The principles provide guidance when decisions must be made regarding the identification, planning, and implementation of smart initiatives and technologies.

Decisions on the nature and purpose of a smart initiative or technology should be guided by the following principles:

- 1. It should be smart for all;
- 2. It should use technology as an enabler rather than a driver;
- 3. It should be shaped by and respond to the local context;
- 4. It should be informed by the real needs of the community;
- 5. It should embrace innovation, partnership, and collaboration; and
- 6. It should be sustainable, resilient, and safe.

8.1.2 A smart city as a holistic ecosystem

Global best practices recommend three primary categories when determining the benefits and priorities for the design and implementation of the smart city roadmap. The smart city roadmap includes the following:

Smart Governance

Transform the institutional systems, processes, and organisational structure into one of the high-performance organisations to effectively deliver basic services.

Smart Livelihood

Implementation and integration of innovative digital platforms to enable social upliftment.



Smart Economy

Grow and diversify the local economy through the attraction of new investment, skills development, and facilitation of an enabling environment for small business growth and job creation.

8.1.3 The Nature and Purpose of a proposed smart city initiative

The implementation of smart city initiatives should be guided by a clear understanding of the nature and purpose of the proposed interventions. These initiatives could be focussed on benefitting different target services in municipal-driven smart city initiatives, addressing the needs of the entire city (municipal area). Smart City initiatives should be aimed at improving the lives of the people residing in the city, especially in the different services that are delivered to the residents in the municipal area.

Smart city initiatives can be placed within a specific smart city theme, the figure below indicates the different smart city themes:

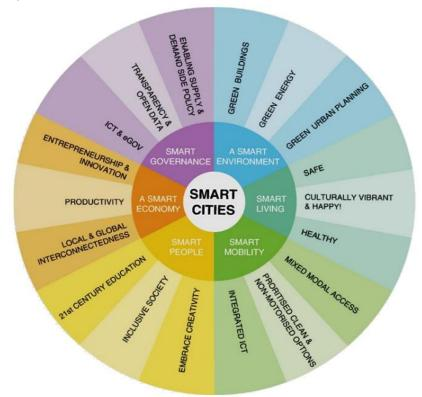


Figure 48: Smart City components and initiatives

Source: A South African Smart Cities Framework

Realising the goal and implementation of smart city initiatives will require the collaboration of internal and external stakeholders. Within the next five years (2022 – 2027), Stellenbosch Municipality will emphasise smart governance with a focus on e-governance. The aim is to formulate a Smart City Framework for approval by the Council in the 2023/24 financial year.

The purpose of the Smart City Framework will be to guide decision-making and provide internal stakeholders with a structured framework when identifying, planning, and implementing smart city initiatives that are appropriate to the theme of smart governance.



The legacy projects will be undertaken by the administration and political leadership, which will remain applicable for the duration of the political term under the leadership of the Executive Mayor and the respective portfolios of the Mayoral Committee Members.

8.2 Political Leadership: Five–Year Plans

8.2.1 Executive Mayor

In developing the proposed 2nd Amendment of the 5th Generation IDP 2022 – 2027, the Stellenbosch Municipality ensured proper alignment and integration with the IDP, Budget, SDF and sector plans. There is no fundamental shift in the outstanding projects / programmes and initiatives that were planned in the 5th Generation IDP 2022 - 2027.

The 5^{th} Generation IDP 2022 – 2027 will be the Municipality's road map for the next five years and track the progress on the implementation of projects / programmes and initiatives. It is an exciting journey in working together with the administration, communities, and other spheres of government in making greater Stellenbosch a valley of opportunity. For this to happen, the following mayoral outcomes for the period 2022 – 2027 have been set and are reviewed on an annual basis.

Mayoral Outcome 1: Clean, accountable, and responsive local government;

Mayoral Outcome 2: Excellent service delivery in all areas within the Greater Stellenbosch Municipal Area;

Mayoral Outcome 3: LED post the COVID-19 Pandemic and transfer of land to new farmers;

Mayoral Outcome 4: Provide housing opportunities for all residents in all housing categories (rental stock, BNG, GAP housing, upgrade of informal settlements and mixed-use developments);

Mayoral Outcome 5: Development of the Adam Tas Corridor and town establishment of all ten dorpies across the municipality area;

Mayoral Outcome 6: Streamline planning systems and procedures to facilitate desirable growth;

Mayoral Outcome 7: To create safer environments in our communities;

Mayoral Outcome 8: Expansion of the green economy with innovative projects, creating a new reality of service delivery and job creation;

Mayoral Outcome 9: Alternative Energy.



8.2.1.1 Mayoral Outcome 1: Clean, accountable and responsive local government

Table 60: Summary of Results: Mayoral Outcome 1 - Clean, accountable and responsive local government

Rating	Progress Description	2022/23	2023/24
©	Project completed	6	1
©	Project in progress.	0	6
8	Not completed / No budget available / District Function / Provincial Function	1	0
N/A	IDP Deliverable Not Yet Measured	0	0
Total IDP Deliverab	les	7	7

Table 61: Executive Mayor 5-Year Plan 2022 – 2027

Project Rating										
©	Project completed.	(4)	Project in progress.	8	Not completed / No budget available / District Function / Provincial Function					

Table 62: Mayoral Outcome 1: Clean, accountable, and responsive local government

	EXECUTIVE MAYOR 5-YEAR PLAN 2022 – 2027																		
	Mayoral Outcome 1: Clean, accountable, and responsive local government																		
IDP Ref No	Responsible Directorate	Responsible Department	National KPA	Municipal SFA	KPI Name	Description of Unit of Measurement	Ward	5-Year Target	Target					Progress Rating					Performance Comment
									2022/23	2023/24	2024/25	2025/26	2026/27	2022/23	2023/24	2024/25	2025/26	2026/27	Comment
TBC	Office of the Municipal Manager	Department: Governance	NKPA 5	SFA 5	Investigate all reported fraud and corruption cases	Percentage of all fraud and corruption cases initiated by 30 June	WCO24	100%	100%	100%	100%	100%	100%	©	=	n/a	n/a	n/a	The Fraud Register is updated and discussed with the Municipal Manager monthly. Submitted to the Risk and Fraud Committee as well as the Audit and Performance Audit Committee (APAC).



EXECUTIVE MAYOR 5-YEAR PLAN 2022 – 2027 Mayoral Outcome 1: Clean, accountable, and responsive local government Target **Progress Rating Performance** Municipal SFA 5-Year Target National KPA Comment IDP **Description of** Ward Responsible Responsible Ref **KPI Name** Unit of 2022/23 2023/24 2025/26 2026/27 2022/23 2023/24 2024/25 2025/26 2026/27 Directorate Department No Measurement Number of Linked to the Top Revised Risk-Revised Risk-Based Audit Plan **Based Audit** Layer SDBIP. NKPA 5 WCO24 Office of the 2 Department: (RBAP) Plan (RBAP) Target achieved in TBC SFA 5 1 1 Municipal n/a n/a n/a 0 **(2)** submitted to the submitted to Internal Audit March 2023 for the Manager **Audit** the Audit 2022/23 financial Committee Committee by vear. 30 June Progress report submitted to APAC Percentage of Implement the WCO24 and Municipal Office of the 2 the Annual SFA 5 NKPA Risk-Based Department: Manager. **TBC** Municipal **RBAP** actions 80% 80% 80% 80% 80% 80% n/a n/a n/a Annual Audit Internal Audit **©** implemented Manager Target achieved by Plan (RBAP) by 30 June 85% for the 2022/23 financial year. Number of AGSA Audit AGSA Audit Action Plan WCO24 Office of the Action Plan 1 AAP submitted to 2 NKPA Department: (AAP) SFA **TBC** Municipal (AAP) submitted 5 1 1 **(2)** n/a the Audit Committee 0 n/a n/a Internal Audit submitted to to the Audit by March 2023. Manager the Audit Committee Committee by 30 June Percentage of the Implementation Directorate's of the WCO24 Office of the actions as per 2 Department: NKPA Directorate's 0 **TBC** Municipal the AGSA 100% 100% 100% 100% 100% 100% n/a Target achieved. n/a n/a Internal Audit actions as per Audit Action Manager the AGSA Audit Plan Action Plan implemented by 30 June



EXECUTIVE MAYOR 5-YEAR PLAN 2022 – 2027 Mayoral Outcome 1: Clean, accountable, and responsive local government Target **Progress Rating** Performance **Municipal SFA** 5-Year Target National KPA Comment IDP Description of Ward Responsible Responsible Ref **KPI Name** Unit of 2022/23 2023/24 2025/26 2026/27 2022/23 2023/24 2024/25 2025/26 2026/27 Directorate Department No Measurement Number of combined Submission of a WCO24 NKPA 5 Office of the Target achieved for 2 assurance Department: combined 8 0 TBC Municipal SFA 5 1 1 1 the 2023/24 financial reports n/a n/a n/a Internal Audit assurance report submitted to Manager to the Council Council by 30 September Number of Establishment of disciplinary a Disciplinary boards in line NKPA 5 WC024 Office of the SFA 5 Department: Board in line with with the TBC Municipal n/a Internal Audit the financial financial Manager misconduct misconducts regulations established by 30 June 10 newsletters were Number of distributed by June NKPA 5 WCO24 external Office of the Distribution of 2 2023. Department: newsletters TBC Municipal SFA external 48 8 10 10 10 10 0 (2) n/a n/a n/a Internal Audit 5 newsletters Manager newsletters distributed by distributed by 28 30 June February 2024.



8.2.1.2 Mayoral Outcome 2: Excellent service delivery in all areas within the Greater Stellenbosch Municipal Area

Table 63: Summary Results: Mayoral Outcome 2 - Excellent service delivery in all areas within the Greater Stellenbosch Municipal Area

Rating	Progress Description	2022/23	2023/24
©	Project completed	7	0
@	Project in progress.	1	8
8	Not completed / No budget available / District Function / Provincial Function	2	0
N/A	IDP Deliverable Not Yet Measured	0	2
Total IDP Deliverab	les established to the second of the second	10	10

Table 64: Mayoral Outcome 2: Excellent service delivery in all areas within the Greater Stellenbosch

					E	XECUTIVE MAYOR	5-YEAR	PLAN 202	2 – 2027										
			Mayo	oral O	utcome 2: Excellent s	ervice delivery in	all area	ıs within th	e Greater	Stellenbo	osch Muni	cipal Ar	ea						
			∢	⋖							Target				Pro	gress Ro	ating		Performance
IDP Ref No	Responsible Directorate	Responsible Department	National KPA	Municipal SFA	KPI Name	Description of Unit of Measurement	Ward	5-Year Target	2022/23	2023/24	2024/25	2025/26	2026/27	2022/23	2023/24	2024/25	2025/26	2026/27	Comment
ТВС	Directorate: Financial Services	Department: Financial Management Services	NKPA 4	SFA 5	Actual expenditure on the approved Capital Budget for the Municipality by 30 June (NKPI - MSA, Reg. \$10(c))	Percentage of the approved Capital Budget for the municipality actually spent by 30 June	WC024	90%	90%	90%	90%	90%	90%	©	©	n/a	n/a	n/a	84.79% achieved by 30 June 2023 A detailed performance assessment was conducted during the Mid-Year Adjustment Budget, and projects were shifted to the outer years for which tenders are not yet in place.
ТВС	Directorate: Financial Services	Department: Revenue and Expenditure	NKPA 4	SFA 5	Payment of SMMEs within 14 days after receipt of invoice	Percentage of SMMEs invoices paid within 14 days after receipt of invoice	WCO24	90%	90%	90%	90%	90%	90%	©	=	n/a	n/a	n/a	90% achieved by 30 June 2023 SMMEs are paid each week.



					E	XECUTIVE MAYOR	5-YEAR	PLAN 202	2 – 2027										
			Mayo	ral O	utcome 2: Excellent s	ervice delivery in	all area	ıs within th	e Greater	Stellenbo	sch Muni	cipal Ar	ea						
			4	<							Target				Pro	gress Ro	iting		Performance
IDP Ref No	Responsible Directorate	Responsible Department	National KPA	Municipal SFA	KPI Name	Description of Unit of Measurement	Ward	5-Year Target	2022/23	2023/24	2024/25	2025/26	2026/27	2022/23	2023/24	2024/25	2025/26	2026/27	Comment
TBC	Directorate: Financial Services	Department: Revenue and Expenditure	NKPA 4	SFA 5	Held Supply Chain Management Good Governance Workshop	Number of Supply Chain Management Good Governance Workshops held by 31 July	WC024	5	1	1	1	1	1	8	©	n/a	n/a	n/a	Workshop to be held before 28 February 2024 for the 2023/24 financial year.
TBC	Directorate: Planning and Economic Development	Department: Development Planning	NKPA 3	SFA 1	Finalised Business License Applications within 30 days	Percentage of Business License Applications finalised within 30 days of the receipt of a completed application	WCO24	90%	90%	90%	90%	90%	90%	©	©	n/a	n/a	n/a	172.50% achieved by 30 June 2023. In certain months, no business licence applications were received.
TBC	Directorate: Community and Protection Services	Department: Protection Services	NKPA 3	SFA 1	Finalised Filming and Events Applications within 30 days	Percentage of Filming and Events Applications finalised within 30 days of receipt of a completed application	WCO24	75%	75%	75%	75%	75%	75%	©	©	n/a	n/a	n/a	
TBC	Directorate: Community and Protection Services	Section: Community Development	NKPA 3	SFA 5	Develop an SOP for the registration of ECD Centres	Number of SOPs developed for the registration of ECD Centres 28 February	WCO24	1	1	n/a	n/a	n/a	n/a	©	n/a	n/a	n/a	n/a	Target achieved.
TBC	Directorate: Infrastructure Services	Department: Waste Management	NKPA 3	SFA 2	Develop a Service Level Charter	Number of Service Level Charters developed by 30 June	WCO24	1	n/a	1	n/a	n/a	n/a	n/a	n/a	n/a	n/a	n/a	Target to be reported on by 30 June 2024.
ТВС	Directorate: Infrastructure Services	Department: Waste Management	NKPA 5	SFA 2	Review the Service Level Charter	Number of Service Level Charters reviewed by 31 March	WCO24	3	n/a	n/a	1	1	1	n/a	n/a	n/a	n/a	n/a	



					E	XECUTIVE MAYOR	5-YEAR	PLAN 202	2 – 2027										
			Mayo	oral O	utcome 2: Excellent s	ervice delivery in	all arec	ıs within th	e Greater	Stellenbo	sch Muni	cipal Ar	ea						
			_	∢							Target				Pro	gress Ro	ating		Performance
IDP Ref No	Responsible Directorate	Responsible Department	National KPA	Municipal SFA	KPI Name	Description of Unit of Measurement	Ward	5-Year Target	2022/23	2023/24	2024/25	2025/26	2026/27	2022/23	2023/24	2024/25	2025/26	2026/27	Comment
TBC	Directorate: Infrastructure Services	Department: Electrical Services	NKPA 1	SFA 4	Limit unaccounted electricity to less than 9% annually {(Number of Electricity Units Purchased and / or Generated - Number of Electricity Units Sold (incl. Free basic electricity)) / Number of Electricity Units Purchased and / or generated) x 100}	Percentage of average electricity losses, measured by 30 June	WCO24	<9	<9	<9	<9	<9	<9	©	n/a	n/a	n/a	n/a	4.24% achieved by 30 June 2023 0% achieved by 28 February 2024.
ТВС	Directorate: Infrastructure Services	Department: Development Services, Asset Management and Systems and Project Management Unit (PMU)	NKPA 1	SFA 4	Submit quarterly reports on development charges contributions	Number of reports submitted to the Financial Services by 30 June	WCO24	4 per annum	4	4	4	4	4	©	@	n/a	n/a	n/a	
ТВС	Directorate: Infrastructure Services	Department: Water and Wastewater Services	NKPA 1	SFA 1	Upgrading of the Ida's Valley WTP	Number of Ida's Valley WTP upgraded by 30 June	WCO24	1	n/a	n/a	n/a	n/a	1	n/a	n/a	n/a	n/a	n/a	
ТВС	Directorate: Infrastructure Services	Department: Water and Wastewater Services	NKPA 1	SFA 1	Upgrading of the Kayamandi Bulk Water infrastructure	Number of Kayamandi Bulk Water infrastructures upgraded by 30 June	WCO24	1	n/a	n/a	n/a	n/a	1	n/a	n/a	n/a	n/a	n/a	



EXECUTIVE MAYOR 5-YEAR PLAN 2022 – 2027 Mayoral Outcome 2: Excellent service delivery in all areas within the Greater Stellenbosch Municipal Area **Target Progress Rating Performance Municipal SFA** National KPA Comment **Description of** IDP Ward 5-Year Target Responsible Responsible **KPI Name** Unit of 2022/23 2023/24 2024/25 2025/26 2023/24 2024/25 2025/26 2026/27 Ref Directorate Department No Measurement Linked to the Top Layer SDBIP. Target adjusted for the period 2022 -2027. Number of 26 standpipes were standpipes installed in the Department: NKPA 1 WCO24 Directorate: Installation of SFA 4 Water and installed in 2022/23 financial TBC standpipes in 100 20 20 20 20 20 **©** Infrastructure n/a n/a n/a Wastewater informal year. Services informal settlements A new SOP is being Services settlements by 30 June developed so that the Informal Settlements Department can apply for funding on time. Target adjusted for Number of the period 2022 -Department: ablution facilities 2027. NKPA 1 WCO24 Directorate: Water and Construction of constructed in Ablution facilities 8 **TBC** Infrastructure 150 50 50 50 50 50 n/a n/a n/a Wastewater Ablution facilities informal are earmarked for Services Services settlements by installation in the 30 June 2024/25 financial year.



8.2.1.3 Mayoral Outcome 3: LED post the COVID-19 Pandemic

Table 65: Summary Results: Mayoral Outcome 3 - LED post the COVID-19 Pandemic and transfer of land to new farmers

Rating	Progress Description	2022/23	2023/24
©	Project completed	4	2
©	Project in progress.	1	6
8	Not completed / No budget available / District Function / Provincial Function	2	0
N/A	IDP Deliverable Not Yet Measured	0	0
Total IDP Deliverab	les es estate de la constant de la c	7	8

Table 66: Mayoral Outcome 3: LED post the COVID-19 Pandemic

					EXE	CUTIVE MAYOR 5-YEAR PL	AN 20)22 – 20	27										
					LED post the CO	VID-19 Pandemic and tra	nsfer (of land t	o new	/ farme	ers								
IDP			KPA	II SFA			_	arget			Target	•			Pr	ogress Ro	ating		Performance Comment
Ref No	Responsible Directorate	Responsible Department	National KPA	Municipal SFA	KPI Name	Description of Unit of Measurement	Ward	5-Year Target	2022/23	2023/24	2024/25	2025/26	2026/27	2022/23	2023/24	2024/25	2025/26	2026/27	
ТВС	Directorate: Planning and Economic Development	Department: Development Planning	NKPA 3	SFA 1	Review the Economic Development Strategy	Number of Economic Development Strategies reviewed by 30 June	WC024	5	1	1	1	1	1	©	@	n/a	n/a	n/a	Linked to the LED Strategy outcome.
ТВС	Directorate: Planning and Economic Development	Department: Development Planning	NKPA 3	SFA 1	Develop the Economic Intelligence Report	Number of economic intelligence reports developed by 30 June	WCO24	12	4	2	2	2	2	©	©	n/a	n/a	n/a	Five (5) reports submitted by 30 June 2023 2 reports developed by 28 February 2024
ТВС	Directorate: Planning and Economic Development	Department: Development Planning	NKPA 3	SFA 1	Develop an Annual Events Calendar for Stellenbosch Municipality	Number of Annual Events Calendars developed for the Stellenbosch Municipality by 31 December	WCO24	1	1	n/a	n/a	n/a	n/a	©	n/a	n/a	n/a	n/a	Target achieved.



					EXEC	CUTIVE MAYOR 5-YEAR PL	AN 20)22 – 20	27										
					LED post the COV	ID-19 Pandemic and tra	nsfer o	of land	to new	/ farme	ers								
			4	<							Target				Pi	ogress Ro	ating		Performance
IDP Ref No	Responsible Directorate	Responsible Department	National KPA	Municipal SFA	KPI Name	Description of Unit of Measurement	Ward	5-Year Target	2022/23	2023/24	2024/25	2025/26	2026/27	2022/23	2023/24	2024/25	2025/26	2026/27	Comment
TBC	Directorate: Planning and Economic Development	Department: Development Planning	NKPA 3	SFA 1	Update the Annual Events Calendar for Stellenbosch Municipality	Number of Annual Events Calendars updated for Stellenbosch Municipality by 31 December	WCO24	4	n/a	1	1	1	1	n/a	©	n/a	n/a	n/a	One (1) event calendar updated and submitted to the Municipal Manager by 30 November 2023
ТВС	Directorate: Planning and Economic Development	Department: Development Planning	NKPA 3	SFA 1	Establishment of a Municipal Investment Desk	Number of Municipal Investment Desks established by 30 June	WCO24	1	1	n/a	n/a	n/a	n/a	=	n/a	n/a	n/a	n/a	
TBC	Directorate: Planning and Economic Development	Department: Development Planning	NKPA 3	SFA I	Review the Tourism Policy	Number of Tourism Policies reviewed by 31 March	WCO24	4	n/a	1	1	1	1	n/a	©	n/a	n/a	n/a	Linked to the LED Strategy outcome (Tourism Policy). The Tourism Policy forms part of the LED Strategy. A review of the Tourism Strategic Plan to be completed by 31 March 2024.
ТВС	Directorate: Planning and Economic Development	Department: Development Planning	NKPA 3	SFA 1	Review the Municipal Agricultural Land Policy	Number of Municipal Agricultural Land Policies by 30 June	WCO24	5	1	1	1	1	1	8	=	n/a	n/a	n/a	Linked to the LED Strategy Outcome. Review to be completed in the 2023/24 financial year.



					EXE	CUTIVE MAYOR 5-YEAR PL	AN 20)22 – 20	27										
					LED post the CO	VID-19 Pandemic and tra	nsfer	of land	to new	farme	ers								
			_	∢				*			Target				Pi	ogress Ro	iting		Performance
IDP Ref No	Responsible Directorate	Responsible Department	National KPA	Municipal SFA	KPI Name	Description of Unit of Measurement	Ward	5-Year Target	2022/23	2023/24	2024/25	2025/26	2026/27	2022/23	2023/24	2024/25	2025/26	2026/27	Comment
ТВС	Directorate: Community and Protection Services	Department: Protection Services	NKPA 3	SFA 1	Develop a Filming and Events Policy	Number of Filming and Events Policies developed by 31 March	WC024	1	n/a	1	n/a	n/a	n/a	n/a	=	n/a	n/a	n/a	A draft Film Policy has been developed and workshopped internally. This will be presented to Council in the 2023/24 financial year.
ТВС	Directorate: Planning and Economic Development	Department: Development Planning	NKPA 3	SFA 1	Compilation of an annual report on the policy / guideline / SOP needs assessment for Economic Development	Number of annual reports on the policy / guideline / SOP needs assessments compiled for Economic Development by 31 March	WCO24	5	1	1	1	1	1	©	@	n/a	n/a	n/a	
ТВС	Directorate: Planning and Economic Development	Department: Development Planning	NKPA 5	SFA 4	Allocation of municipal agricultural land units to emerging farmers	Number of municipal agricultural land units allocated to emerging farmers by 30 June	WCO24	10	2	2	2	2	2	8	<u> </u>	n/a	n/a	n/a	Linked to the LED Strategy Outcome. Four applications were shortlisted for potential allocation on the two portions of available land. An official handover is planned in the first quarter of 2024.



8.2.1.4 Mayoral Outcome 4: Provide housing opportunities for all residents in all housing categories

Table 67: Summary Results: Mayoral Outcome 4 - Provide housing opportunities for all residents in all housing categories

Rating	Progress Description	2022/23	2023/24
©	Project completed	9	1
e	Project in progress.	1	6
8	Not completed / No budget available / District Function / Provincial Function	0	0
N/A	IDP Deliverable Not Yet Measured	0	0
IDP Deliverables		10	7

Table 68: Mayoral Outcome 4: Provide housing opportunities for all residents in all housing categories

					E	XECUTIVE MAYOR 5-YE	AR PLAN	2022 – 2	027										
	Mayoral Outco	me 4: Provide h	ousing	орро	rtunities for all resident	s in all housing catego develop	•	al stock,	BNG, G	AP hou	sing, upg	rade of ir	formal se	ettleme	nts an	d mixe	ed-use		
			(PA	SFA				get			Target				Pro	gress Ro	ting		Performance Comment
IDP Ref No	Responsible Directorate	Responsible Department	National	Municipal SFA	KPI Name	Description of Unit of Measurement	Ward	5-Year Targ	2022/23	2023/24	2024/25	2025/26	2026/27	2022/23	2023/24	2024/25	2025/26	2026/27	
ТВС	Directorate: Planning and Economic Development	Department: Integrated Human Settlements	NKPA 1	SFA 4	Obtaining development rights for mixed-use development for Northern Extension, Kayamandi	Percentage of the Northern Extension, Kayamandi Capital Budget actually spent 30 June	12, 13, 14, 15	90%	90%	90%	90%	90%	90%	©	©	n/a	n/a	n/a	The Land Use Application was advertised for public comments which, closed on 25 February 2024.
TBC	Directorate: Planning and Economic Development	Department: Integrated Human Settlements	NKPA 1	SFA 4	Submission of quarterly Integrated Human Settlement status reports	Number of quarterly Integrated Human Settlement status reports submitted to the Executive Mayor	WC024	20	4	4	4	4	4	©	@	n/a	n/a	n/a	



EXECUTIVE MAYOR 5-YEAR PLAN 2022 – 2027

Mayoral Outcome 4: Provide housing opportunities for all residents in all housing categories (rental stock, BNG, GAP housing, upgrade of informal settlements and mixed-use developments)

	•			•••		developr	ments)		·		O								
IDD			(PA	SFA				,det			Target				Pro	gress Ra	ting		Performance Comment
IDP Ref No	Responsible Directorate	Responsible Department	National KPA	Municipal SFA	KPI Name	Description of Unit of Measurement	Ward	5-Year Target	2022/23	2023/24	2024/25	2025/26	2026/27	2022/23	2023/24	2024/25	2025/26	2026/27	
TBC	Directorate: Planning and Economic Development	Department: Integrated Human Settlements	NKPA 1	SFA 4	Obtaining development rights on Erf 7001, Cloetesville to establish GAP housing	Percentage of the Erf 7001, Cloetesville Capital Budget annual actually spent by 30 June	16, 17, 19	90%	90%	90%	n/a*	n/a*	n/a*	©	=	n/a	n/a	n/a	Linked to the Housing Pipeline Outcome. 100% of the capital budget was actually spent by June 2023. The land use application was advertised for public comments and closed on 25 February 2024.
TBC	Directorate: Planning and Economic Development	Department: Integrated Human Settlements	NKPA 1	SFA 4	Finalising the sub- division plan and obtaining approval for Jamestown (Phases 2 and 3)	Percentage of the Jamestown (Phases 2 and 3) Capital Budget actually spent by 30 June	21	90%	90%	n/a*	n/a*	n/a*	n/a*	☺	n/a	n/a	n/a	n/a	Linked to the Housing Pipeline Outcome. 100% of the capital budget was actually spent by 30 June 2023. The land use application was submitted to MPT for a decision.



EXECUTIVE MAYOR 5-YEAR PLAN 2022 – 2027

Mayoral Outcome 4: Provide housing opportunities for all residents in all housing categories (rental stock, BNG, GAP housing, upgrade of informal settlements and mixed-use

	mayorar corco	ille 4. Hovide i	ioosiiig	Oppo	Tormes for all residering	developn		ai siock,	DIVO, C	JAI 11003	mig, opg	rade of in	ioiiiiai se	,,,,,,,,,,,,,,,,,,,,,,,,,,,,,,,,,,,,,,,	, iii 3 (iii	u IIIX	.u-03C		
IDP			KPA	SFA				rget			Target				Pro	gress Ra	ting		Performance Comment
Ref No	Responsible Directorate	Responsible Department	National KPA	Municipal SFA	KPI Name	Description of Unit of Measurement	Ward	5-Year Target	2022/23	2023/24	2024/25	2025/26	2026/27	2022/23	2023/24	2024/25	2025/26	2026/27	
TBC	Directorate: Planning and Economic Development	Department: Integrated Human Settlements	NKPA 1	SFA 4	To obtain development rights for mixed-use development for Jamestown Phase 4	Percentage of the Jamestown Phase 4 Capital Budget actually spent by 30 June	21	90%	n/a	90%	n/a	n/a*	n/a*	n/a	n/a	n/a	n/a	n/a	Linked to the Housing Pipeline Outcome. PDol allocated additional funding in their adjustment budget for the 2023/24 financial year, which was acknowledged by the municipality in the mid-year adjustment budget.
TBC	Directorate: Planning and Economic Development	Department: Integrated Human Settlements	NKPA 1	SFA 4	Obtaining planning approvals for the redevelopment of the Kayamandi Town Centre	Percentage of the Kayamandi Town Centre Capital Budget actually spent by 30 June	12,13,14,15	90%	90%	n/a*	90%	90%	90%	©	n/a	n/a	n/a	n/a	Linked to the Housing Pipeline Outcome. 100% of the capital budget was spent by 30 June 2023. PDol allocated additional funding in the municipal adjustment budget for the 2023/24 financial year for further studies.



EXECUTIVE MAYOR 5-YEAR PLAN 2022 – 2027

Mayoral Outcome 4: Provide housing opportunities for all residents in all housing categories (rental stock, BNG, GAP housing, upgrade of informal settlements and mixed-use developments)

							developi	ments)												
ır	OP.			KPA	I SFA			_	Target			Target				Pro	gress Ro	ting		Performance Comment
R	ef lo	Responsible Directorate	Responsible Department	National KPA	Municipal SFA	KPI Name	Description of Unit of Measurement	Ward	5-Year To	2022/23	2023/24	2024/25	2025/26	2026/27	2022/23	2023/24	2024/25	2025/26	2026/27	
TE	3C	Directorate: Planning and Economic Development	Department: Integrated Human Settlements	NKPA 1	SFA 4	To obtain development rights for township establishment for Erf 64, Kylemore	Percentage of the Erf 64, Kylemore Capital Budget annual actually spent by 30 June	4	90%	90%	90%	90%	90%	n/a*	•	©	n/a	n/a	n/a	Linked to the Housing Pipeline Outcome. 99.92% of the capital budget spent by 30 June 2023. The consultants are concluding the land use application for submission to the Section: Land Use Management. Expenditure will occur as per cashflow and programme.



EXECUTIVE MAYOR 5-YEAR PLAN 2022 - 2027 Mayoral Outcome 4: Provide housing opportunities for all residents in all housing categories (rental stock, BNG, GAP housing, upgrade of informal settlements and mixed-use developments) Performance SFA Target Target **Progress Rating** National KPA Comment IDP Municipal Ward Responsible Responsible **Description of Unit of** Ref 2022/23 2023/24 **KPI Name** 2025/26 2026/27 2025/26 5-Year 2022/23 2024/25 2026/27 Directorate **Department** Measurement No Linked to the Housing Pipeline Outcome. An application was submitted to NDoPW&I for a PoA in favour of Stellenbosch To obtain Percentage of the La Municipality to Directorate: Department: NKPA 1 $^{\circ}$ development rights Motte, Franschhoek obtain 4 Planning and 2 and Integrated TBC SFA and planning Capital Budget 90% n/a n/a 90% 90% n/a development n/a n/a n/a n/a n/a Economic Human approvals for La actually spent by rights. Development Settlements Motte, Franschhoek 30 June There has been no confirmation received with regards to the PoA, therefore, funding has been removed from the 2023/24 budget. Linked to the Housing Pipeline Submit quarterly Outcome on status reports on Social Housina Social Housing Number of quarterly Reports Directorate: Department: NKPA 1 (affordable rental status reports on 10 4 Planning and Integrated Four (4) reports SFA 0 TBC accommodation) on social housing and 20 4 4 4 4 4 n/a n/a n/a Economic Human had been Farms 81/2 and 81/9 submitted to the 13 Development Settlements submitted by 30 and LAP - rental **Executive Mayor** June 2023. stock Stellenbosch to Two (2) have the Executive Mayor been submitted

by 28 February 2024.



EXECUTIVE MAYOR 5-YEAR PLAN 2022 - 2027 Mayoral Outcome 4: Provide housing opportunities for all residents in all housing categories (rental stock, BNG, GAP housing, upgrade of informal settlements and mixed-use developments) Performance SFA Target **Progress Rating** National KPA Comment IDP Municipal Ward Responsible Responsible **Description of Unit of** Ref 2022/23 2023/24 **KPI Name** 2025/26 2026/27 5-Year 2022/23 2024/25 2025/26 2026/27 Directorate Department Measurement No Two (2) reports had been submitted by 30 June 2023. Number of bi-annual Submission of bi-A decision was Housing annual Housing taken by the Directorate: Department: Development status NKPA 1 Development status 4 Council in May Planning and Integrated reports on the rural SFA TBC reports on the rural 19 2 2 n/a n/a n/a n/a 0 n/a n/a n/a n/a 2023 to remove Economic Human nodes (De Novo and nodes (De Novo and Vaaldraai and Vaaldraai) submitted Development Settlements Vaaldraai) to the De Novo from to the Executive Executive Mayor the Mayor Stellenbosch Municipality Housing Pipeline. Four (4) reports had been Submission of bi-Number of bi-annual Directorate: Department: NKPA 1 WCO24 submitted by 30 annual status reports status reports on Planning and Integrated 0 June 2023. SFA TBC on backyard dwellers backyard dwellers 20 4 4 4 n/a n/a n/a 4 4 Economic Human to the Executive submitted to the One (1) report Development Settlements **Executive Mayor** Mayor submitted by 28 February 2024. In the 2022/23 financial 190 title deeds were transferred. The number of title Directorate: Department: The 5-year deeds to approved WCO24 Transferring title 4 NKPA | Integrated Planning and target has SFA beneficiaries 0 TBC deeds to approved 750 150 150 150 150 150 n/a n/a n/a Economic Human been adjusted beneficiaries transferred by Development Settlements downwards 30 June due to the challenges experienced with resolving

n/a* -After obtaining development rights, implementation of projects dealt with by the Department: Project Management Unit

late estates.



8.2.1.5 Mayoral Outcome 5: Development of the Adam Tas Corridor and town establishment of all ten dorpies across the municipality area

Table 69: Summary Results: Mayoral Outcome 5 - Development of the Adam Tas Corridor and town establishment of all ten dorpies across the municipality area

Rating	Progress Description	2022/23	2023/24
©	Project completed	2	2
©	Project in progress.	0	0
8	Not completed / No budget available / District Function / Provincial Function	0	0
N/A	IDP Deliverable Not Yet Measured	0	0
Total IDP Deliverab	les es estate de la companya del companya de la companya del companya de la compa	2	2

Table 70: Mayoral Outcome 5: Development of the Adam Tas Corridor and town establishment of all ten dorpies in WCO24

						EXECUTIVE MAYOR 5-YE	AR PLAN 2	022 – 2027	7										
		Mayoral Out	come	5: De	evelopment of the A	Adam Tas Corridor and to	own estab	lishmen	t of all ten	dorpies	across	the mur	icipali	ly area	נ				
			∀	ξĀ						1	Target .				Pro	gress Ro	ıting		Performance
IDP Ref No	Responsible Directorate	Responsible Department	National KPA	Municipal SFA	KPI Name	Description of Unit of Measurement	Ward	5-Year Target	2022/23	2023/24	2024/25	2025/26	2026/27	2022/23	2023/24	2024/25	2025/26	2026/27	Comment
TBC	Directorate: Planning and Economic Development	Department: Development Planning	NKPA 5	SFA 4	Development of an ATC Local Spatial Development Framework	Number of ATC Local Spatial Development Frameworks developed by 30 September	WCO24	1	1	n/a	n/a	n/a	n/a	©	n/a	n/a	n/a	n/a	Target achieved.
TBC	Directorate: Planning and Economic Development	Department: Development Planning	NKPA 5	SFA 4	Establishment of an Adam Tas Corridor Governance Structure	Number of Adam Tas Corridor Governance Structures established by 30 June	WC024	1	n/a	1	n/a	n/a	n/a	n/a	©	n/a	n/a	n/a	Target will be reported on by 30 June 2024.
TBC	Directorate: Planning and Economic Development	Department: Development Planning	NKPA 5	SFA 4	Development of an Adam Tas Corridor Overlay Zone	Number of Adam Tas Corridor Overlay Zones developed by 30 June	WC024	1	1	n/a	n/a	n/a	n/a	©	n/a	n/a	n/a	n/a	
ТВС	Directorate: Planning and Economic Development	Department: Development Management	NKPA 5	SFA 4	Amendment of the Integrated Zoning Scheme By-Law for the inclusion of an overlay zone for ATC	Number of Integrated Zoning Scheme By-Laws for the inclusion of an overlay zone for ATC amended by 31 March	WC024	1	n/a	1	n/a	n/a	n/a	n/a	©	n/a	n/a	n/a	Target achieved.



		Mayoral Out	come	5: De	evelopment of the A	EXECUTIVE MAYOR 5-YE				dorpies	across	the mun	icipali	ty area	2				
		,	<	⋖							[arget				Pro	gress R	ating		Performance
IDP Ref No	Responsible Directorate	Responsible Department	National KPA	Municipal SFA	KPI Name	Description of Unit of Measurement	Ward	5-Year Target	2022/23	2023/24	2024/25	2025/26	2026/27	2022/23	2023/24	2024/25	2025/26	2026/27	Comment
ТВС	Directorate: Planning and Economic Development	Department: Development Planning	NKPA 5	SFA 4	Development of Local Spatial Development Frameworks for the 10 small towns	Number of Local Spatial Development Frameworks developed for all 10 small towns by 30 September	WC024	10	n/a	n/a	3	4	4	n/a	n/a	n/a	n/a	n/a	Targets adjusted. The bid specification was submitted to the BSC to appoint consultants. It is anticipated that the consultants will be appointed by 30 June 2024.



8.2.1.6 Mayoral Outcome 6: Streamline planning systems and procedures to facilitate desirable growth

Table 71: Summary Results: Mayoral Outcome 6 - Streamline planning systems and procedures to facilitate desirable growth

Rating	Progress Description	2022/23	2023/24
©	Project completed	2	1
©	Project in progress.	0	1
8	Not completed / No budget available / District Function / Provincial Function		0
N/A	IDP Deliverable Not Yet Measured	0	0
Total IDP Deliveral	ples	2	1

Table 72: Mayoral Outcome 6: Streamline planning systems and procedures to facilitate desirable growth

						EXECUTIVE MA	AYOR 5	-YEAR PL	AN 2022 – 2	2027									
				May	oral Outcome 6: St	reamline plannir	ng syste	ems and p	orocedure	s to facilitat	e desirabl	le growth							
			(PA	SFA							Target				Pro	gress Ro	ating		Performance Comment
IDP Ref No	Responsible Directorate	Responsible Department	National KPA	Municipal SFA	KPI Name	Description of Unit of Measurement	Ward	5-Year Target	2022/23	2023/24	2024/25	2025/26	2026/27	2022/23	2023/24	2024/25	2025/26	2026/27	Commen
TBC	Directorate: Planning and Economic Development	Department: Development Planning	NKPA 5	SFA 4	Review the Municipal Spatial Development Framework	Number of Municipal Spatial Development Frameworks reviewed by 30 June	WCO24	5	1	1	1	1	1	©	©	n/a	n/a	n/a	Linked to TL SDBIP Review of the mSDF in progress for the 2023/24 financial year.
TBC	Directorate: Planning and Economic Development	Department: Development Planning	NKPA 5	SFA 4	Implementation of a Spatial Information Performance Management System	Number of Spatial Information Performance Management Systems implemented by 31 March	WC024	1	n/a	n/a	n/a	n/a	1	n/a	n/a	n/a	n/a	n/a	
TBC	Directorate: Planning and Economic Development	Department: Development Planning	NKPA 5	SFA 4	Development of an Inclusionary Zoning Policy	Number of Inclusionary Zoning Policies developed by 30 June	WCO24	1	1	n/a	n/a	n/a	n/a	©	n/a	n/a	n/a	n/a	Linked to TL SDBIP Target achieved by 27 June 2023.



8.2.1.7 Mayoral Outcome 7: To create safer environments in our communities

Table 73: Summary Result: Mayoral Outcome 7 - To create safer environments in our communities

Rating	Progress Description	2022/23	2023/24
©	Project completed	6	3
@	Project in progress.	1	5
8	Not completed / No budget available / District Function / Provincial Function	1	0
N/A	IDP Deliverable Not Yet Measured	2	1
Total IDP Deliverat	oles	10	9

Table 74: Mayoral Outcome 7: To create safer environments in our communities

						EXECUTIVE MAYOR 5-Y	EAR PL	AN 2022	2 – 2027										
					Mayoral O	utcome 7: To create safe	r enviro	nment	s in our co	ommunitie	es								
IDP			KPA	SFA				rget			Target				Pro	gress Ro	iting		Performance Comment
Ref No	Responsible Directorate	Responsible Department	National KPA	Municipal SFA	KPI Name	Description of Unit of Measurement	Ward	5-Year Target	2022/23	2023/24	2024/25	2025/26	2026/27	2022/23	2023/24	2024/25	2025/26	2026/27	
TBC	Directorate: Community and Protection Services	Section: Community Development	NKPA 5	SFA 3	Facilitation of ECD new and re- registration processes	Number of ECD new and re-registration processes facilitated by 30 June	WC024	30	5	10	5	5	5	©	@	n/a	n/a	n/a	37 ECDs were registered in the 2022/23 financial year.
TBC	Directorate: Community and Protection Services	Section: Community Development	NKPA 5	SFA 3	Hosting a child protection event	Number of child protection events hosted by 30 June	WC024	5	1	1	1	1	1	©	@	n/a	n/a	n/a	Target will be reported on by 30 June 2024.
ТВС	Directorate: Community and Protection Services	Section: Community Development	NKPA 5	SFA 3	Hosting of 16 days of activism event	Number of 16 days of activism events hosted by 30 November	WC024	5	1	1	1	1	1	©	©	n/a	n/a	n/a	Target achieved.
TBC	Directorate: Community and Protection Services	Section: Community Development	NKPA 5	SFA 3	Hosting the prevention of elderly abuse event	Number of prevention of elderly abuse events hosted by 30 June	WCO24	5	1	1	1	1	1	©	©	n/a	n/a	n/a	The target will be reported on by 30 June 2024.



EXECUTIVE MAYOR 5-YEAR PLAN 2022 - 2027 Mayoral Outcome 7: To create safer environments in our communities Performance **Municipal SFA** Target **Progress Rating** National KPA Comment IDP Ward Responsible Responsible **Description of Unit of** Ref **KPI Name** 2022/23 2024/25 2025/26 2022/23 2024/25 2025/26 2026/27 2023/24 2026/27 2023/24 Directorate **Department** Measurement No Directorate: WCO24 2 Community Section: Hostina of Number of International 3 NKPA Target 0 0 5 TBC Community SFA International Day Days of Disability hosted 1 1 1 n/a n/a n/a and achieved. Development of Disability by 31 December Protection Services Directorate: Facilitation of Number of ward-based There were 23 NKPA 1 Department: WCO24 ward-based community safety Community 3 ward meetings TBC 23 23 SFA community engagements (0) n/a and Protection n/a n/a n/a n/a n/a n/a n/a held from 2022 safety facilitated by Protection Services to 2023. 30 June engagements Services Actual spending was 0.22% for 2023/24 due to the tender not being finalised. 0.00% capital Spending of the spending. The Capital Budget Percentage of the tender is Directorate: on CCTV Capital Budget on CCTV NKPA 1 WCO24 Department: currently being SFA 3 Community cameras and cameras and TBC 90% 90% 90% 90% 90% 90% advertised. and Protection n/a n/a n/a equipment for the equipment for Protection Services The ongoing the Department: Department: Protection Services process of Protection Services by 30 June expenditure on Services CCTV cameras as per Masterplan. This will include **UPS** solar power for the batteries.



						EXECUTIVE MAYOR 5-Y	EAR PL	AN 2022	2 – 2027										
					Mayoral O	utcome 7: To create safe	er envir	onment	s in our co	ommuniti	es								
IDB			(PA	SFA				rget			Target				Pro	gress Ro	iting		Performance Comment
IDP Ref No	Responsible Directorate	Responsible Department	National KPA	Municipal SFA	KPI Name	Description of Unit of Measurement	Ward	5-Year Target	2022/23	2023/24	2024/25	2025/26	2026/27	2022/23	2023/24	2024/25	2025/26	2026/27	
TBC	Directorate: Community and Protection Services	Department: Protection Services	NKPA 1	SFA 3	Appointment of Law Enforcement Officers (Tactical Reaction Unit (TRU))	Number of Law Enforcement Officers (TRU) appointed by 30 June	WCO24	48	n/a	n/a	n/a	n/a	n/a	n/a	n/a	n/a	n/a	n/a	The establishment of a TRU needs to be finalised before appointments can be made. There are no available funds on the MTREF.
ТВС	Directorate: Community and Protection Services	Department: Protection Services	NKPA 1	SFA 3	Spending of the Registered Neighbourhood Watches capital budget	Percentage of the Registered Neighbourhood Watches capital budget actually spent by 30 June	WCO24	90%	90%	90%	90%	90%	90%	@	(4)	n/a	n/a	n/a	
TBC	Directorate: Community and Protection Services	Department: Protection Services	NKPA 1	SFA 3	Spending of the vehicle and equipment Capital Budget for the Department: Protection Services	Percentage of the vehicle and equipment Capital Budget actually spent for the Department: Protection Services by 30 June	WCO24	90%	90%	90%	90%	90%	90%	n/a	©	n/a	n/a	n/a	The target will be reported by 30 June 2024 The Incident Command Vehicle will be delivered by 28 February 2024.
TBC	Directorate: Infrastructure Services	Office of the Director: Infrastructure Services	NKPA 1	SFA 2	Spending of the vehicle and equipment Capital Budget for the Directorate: Infrastructure Services	Percentage of the vehicle and equipment Capital Budget actually spent for the Directorate: Infrastructure Services by 30 June	WCO24	90%	90%	90%	90%	90%	90%	n/a	n/a	n/a	n/a	n/a	The target will be reported on by 30 June 2024.



8.2.1.8 Mayoral Outcome 8: Expansion of the green economy with innovative projects, creating a new reality of service delivery and job creation

Table 75: Summary Results: Mayoral Outcome 8 - Expansion of the green economy with innovative projects, creating a new reality of service delivery and job creation

Rating	Progress Description	2022/23	2023/24
©	Project completed	1	0
@	Project in progress.	0	0
8	Not completed / No budget available / District Function / Provincial Function	0	0
N/A	IDP Deliverable Not Yet Measured	1	1
Total IDP Deliverable	les es estate de la companya della companya della companya de la companya della c	2	1

Table 76: Mayoral Outcome 8: Expansion of the green economy with innovative projects, creating a new reality of service delivery and job creation

						EXECUTIVE MAYOR	5-YEA	AR PLAN	2022 – 2027	7									
		Mayoral Out	come 8:	Expan	sion of the green	economy with innove	ative p	orojects,	creating a	new realit	y of servic	e delivery	and job	creatio	n				
			_	ď							Target				Pro	gress Ro	ating		Performance
IDP Ref No	Responsible Directorate	Responsible Department	National KPA	Municipal SFA	KPI Name	Description of Unit of Measurement	Ward	5-Year Target	2022/23	2023/24	2024/25	2025/26	2026/27	2022/23	2023/24	2024/25	2025/26	2026/27	Comment
TBC	Directorate: Infrastructure Services	Department: Waste Management	NKPA 5	SFA 2	Develop a Waste Reclaimers Strategy	Number of Waste Reclaimer Strategies developed by 30 June	WCO24	1	n/a	n/a	1	n/a	n/a	n/a	n/a	n/a	n/a	n/a	
TBC	Directorate: Infrastructure Services	Office of the Director: Infrastructure Services	NKPA 5	SFA 2	Submission of a Green Energy Strategy to the MayCo	Number of Green Energy Strategies submitted to the MayCo by 31 March	WCO24	1	1	n/a	n/a	n/a	n/a	©	n/a	n/a	n/a	n/a	Linked to the Energy Master Plan. The Energy Masterplan was presented to the Municipal Manager and Directors on 08 November 2022 by CSIR. Target achieved.



EXECUTIVE MAYOR 5-YEAR PLAN 2022 – 2027 Mayoral Outcome 8: Expansion of the green economy with innovative projects, creating a new reality of service delivery and job creation Progress Rating Target **Performance** Municipal SFA National KPA Comment IDP 5-Year Target Ward Responsible Responsible **Description of Unit of** 2022/23 2023/24 2024/25 2022/23 2024/25 2025/26 2026/27 2023/24 2026/27 Ref **KPI Name** Directorate Department Measurement No Number of bulk Invest in new infrastructure and / or projects Office of the upgrade bulk NKPA 5 WCO24 Directorate: implemented The target will Director: infrastructure TBC Infrastructure through the use of 5 1 1 1 be reported by n/a n/a n/a n/a n/a Infrastructure through the use Services development 30 June 2024. Services of development charges charges contributions by contributions 30 June



8.2.1.9 Mayoral Outcome 9: Alternative Energy

Table 77: Summary Results: Mayoral Outcome 9 - Alternative Energy

Rating	Progress Description	2022/23	2023/24
©	Project completed	0	0
©	Project in progress.	0	0
8	Not completed / No budget available / District Function / Provincial Function	0	0
N/A	IDP Deliverable Not Yet Measured	1	1
Total IDP Delivera	bles	1	1

Table 78: Mayoral Outcome 9: Alternative Energy

					EXE	CUTIVE MAYOR 5-	/EAR I	PLAN 20	22 – 2027	7									
					N	layoral Outcome S	: Alte	rnative I	nergy										
			4	∢							Target				Pro	gress Ra	ling		Performance
IDP Ref No	Responsible Directorate	Responsible Department	National KPA	Municipal SFA	KPI Name	Description of Unit of Measurement	Ward	5-Year Target	2022/23	2023/24	2024/25	2025/26	2026/27	2022/23	2023/24	2024/25	2025/26	2026/27	Comment
ТВС	Directorate: Infrastructure Services	Department: Electrical Services	NKPA 1	SFA 1	Develop a policy to allow purchasing of electricity from the public	Number of policies to be developed to allow purchasing of electricity from the public by 30 June	WCO24	1	n/a	n/a	1	n/a	n/a	n/a	n/a	n/a	n/a	n/a	The purchase of electricity is already done by customers in the form of credits.
TBC	Directorate: Infrastructure Services	Department: Waste Management	NKPA 1	SFA 1	Generate Landfill gas to energy (MW/H) per day	Number of Landfill gas to energy (MW/H) generated per day	WCO24	0,5	0,5	0,5	0,5	0,5	0,5	n/a	n/a	n/a	n/a	n/a	



8.3 Mayoral Portfolios

The mayoral portfolios are a tool for the Executive Mayor to use to reach the mayoral goals for 2022 – 2027. In support of the mayoral outcomes, each portfolio has set performance-based strategic priorities that are aligned and will give effect to the mayoral outcomes. The performance-based strategic priorities for the 1st Review of the 5th Generation IDP 2022 – 2027, have a focused approach on the implementation of the strategic projects / programmes and initiatives with set targets and time frames.

The following portfolio performance-based implementation plans are listed below:

- 1. Portfolio: Human Settlements;
- 2. Portfolio: Rural Management;
- 3. Portfolio: Youth, Sport, and Culture;
- 4. Portfolio: Planning, LED, and Tourism;
- 5. Portfolio: Community Services;
- 6. Portfolio: Financial Services;
- 7. Portfolio: Protection Services:
- 8. Portfolio: Corporate Services;
- 9. Portfolio: Infrastructure Services; and
- 10. Portfolio: Parks, Open Spaces and Environment.



8.3.1 Portfolio: Human Settlements

Table 79: Summary Results: Mayoral Portfolio Human Settlements - IDP Deliverables 2022 - 2027

Rating	Progress Description	2022/23	2023/24
©	Project completed	16	1
©	Project in progress.	0	16
8	Not completed / No budget available / District Function / Provincial Function	1	0
N/A	IDP Deliverable Not Yet Measured	0	0
Total IDP Deliverable	es	17	17

Table 80: Portfolio Human Settlements: 5-Year Plan 2022 – 2027

					Project Rating
©	Project completed.	(2)	Project in progress.	8	Not completed / No budget available / District Function / Provincial Function

					ı	ORTFOLIO HUMAN	I SETTLEMENTS: 5-YEA	R PLAN	l 2022 –	2027										
IDP			KPA	I SFA				_	Target		ī	arget				Pro	gress Ro	iting		Performance
Ref No	Responsible Directorate	Responsible Department	National KPA	Municipal SFA	Priority	KPI Name	Description of Unit of Measurement	Ward	5-Year To	2022/23	2023/24	2024/25	2025/26	2026/27	2022/23	2023/24	2024/25	2025/26	2026/27	Comment
TBC	Directorate: Planning and Economic Development	Department: Integrated Human Settlements	NKPA 5	SFA 5	Implement and Annually Review the Housing Administration and Allocation Policy	Review the Housing Administration and Allocation Policy	Number of Housing Administration and Allocation Policy by 30 June	WCO24	5	1	1	1	1	1	©	(2)	n/a	n/a	n/a	The target will be reported by 30 June 2024.
TBC	Directorate: Planning and Economic Development	Department: Integrated Human Settlements	NKPA 5	SFA 5	Implement an annual Housing Policy and Guideline and SOP Needs Assessment Review.	Compilation of an annual report on the policy / guideline / SOP needs assessment for Integrated Human Settlements	Number of annual reports on the Integrated Human Settlements policy / guideline / SOP needs assessment compiled by 31 March	WCO24	5	1	1	1	1	1	©	©	n/a	n/a	n/a	The target will be reported on by 31 March 2024.
TBC	Directorate: Planning and Economic Development	Department: Integrated Human Settlements	NKPA 5	SFA 5	Implement and Annually Review of Stellenbosch staff rental housing policy	Review the Staff Rental Housing Policy	Number of Staff Rental Housing Policy by 30 June	WCO24	2	n/a	n/a	1	n/a	1	n/a	n/a	n/a	n/a	n/a	The Staff Rental Housing Policy served at Mayco during February 2024.



					F	PORTFOLIO HUMAN	SETTLEMENTS: 5-YEA	R PLAN	l 2022 –	2027										
IDP			KPA	ISFA					Target		1	arget				Prog	gress Ra	iting		Performance
Ref No	Responsible Directorate	Responsible Department	National KPA	Municipal SFA	Priority	KPI Name	Description of Unit of Measurement	Ward	5-Year Ta	2022/23	2023/24	2024/25	2025/26	2026/27	2022/23	2023/24	2024/25	2025/26	2026/27	Comment
TBC	Directorate: Planning and Economic Development	Department: Integrated Human Settlements	NKPA 1	SFA 4	Enable Transfer and registration of Title Deeds at the Deeds Offices of State Subsidy Houses to approved beneficiaries	Transferring title deeds to approved beneficiaries	The number of title deeds to approved beneficiaries transferred by 30 June	WCO24	750	150	150	150	150	150	©	=	n/a	n/a	n/a	Linked to the Mayoral Outcome. In the 2022/23 financial 190 title deeds were transferred. The 5-year target has been adjusted downwards due to the challenges experienced with resolving late estates.
TBC	Directorate: Planning and Economic Development	Department: Integrated Human Settlements	NKPA 5	SFA 4	Percentage of responding to minor maintenance and anti-social behavioral complaints received from the Municipal rental stock	Minor maintenance complaints of municipal rental stock were responded to within 72 hours	Percentage of minor maintenance complaints of municipal rental stock responded to within 72 hours	WCO24	80%	80%	80%	80%	80%	80%	©	=	n/a	n/a	n/a	92.50% of housing rental stock maintenance and anti-social behavioural complaints responded. This is measured and reported on a quarterly basis.
TBC	Directorate: Planning and Economic Development	Department: Integrated Human Settlements	NKPA 5	SFA 5	Ensure implementation of Electronic Management Systems for the Management of the Housing Demand Database	Review the electronic housing demand database	Number of electronic housing demand databases reviewed by 31 March	WCO24	n/a	n/a	n/a	n/a	n/a	n/a	n/a	n/a	n/a	n/a	n/a	The Section: Housing Administration has reverted to using the Western Cape Housing Database.



					F	PORTFOLIO HUMAN	I SETTLEMENTS: 5-YEA	R PLAI	l 2022 –	2027										
IDP			KPA	I SFA				_	Target		1	arget				Prog	gress Ro	iting		Performance
Ref No	Responsible Directorate	Responsible Department	National	Municipal	Priority	KPI Name	Description of Unit of Measurement	Ward	5-Year Ta	2022/23	2023/24	2024/25	2025/26	2026/27	2022/23	2023/24	2024/25	2025/26	2026/27	Comment
ТВС	Directorate: Planning and Economic Development	Department: Integrated Human Settlements	NKPA 5	SFA 4	Facilitate and conduct Housing Consumer Education Workshops	Conduct quarterly Housing Consumer education workshops		WC024	20	4	4	4	4	4	©	©	n/a	n/a	n/a	6 workshops completed by 30 June 2023, 4 workshops have been conducted by 28 February 2024.
TBC	Directorate: Planning and Economic Development	Department: Integrated Human Settlements	NKPA 5	SFA 5	Ensure the Management and Regular update of the Housing Demand Database	Compile a monthly report of the housing demand database updates	Number of monthly housing demand database update reports compiled	WC024	60	12	12	12	12	12	8	@	n/a	n/a	n/a	4 reports for the 2022/23 financial year. 3 reports to be compiled by 28 February 2024.
ТВС	Directorate: Planning and Economic Development	Department: Integrated Human Settlements	NKPA 5	SFA 5	Ensure annual internal audit review of amendments made to the Housing Demand Database	Conduct an annual audit on the amendments made to the housing demand database	Number of annual audits on the amendments made to the housing demand database by 30 June	WC024	n/a	n/a	n/a	n/a	n/a	n/a	n/a	n/a	n/a	n/a	n/a	The Department: Housing Administration has reverted to using the Western Cape Housing Database.
TBC	Directorate: Planning and Economic Development	Department: Integrated Human Settlements	NKPA 5	SFA 5	Ensure implementation of annually reviewed Housing Communication Plan	Compilation of a communication plan for Integrated Human Settlements	Number of communication plans compiled for Integrated Human Settlements by 30 June	WC024	1	n/a	1	n/a	n/a	n/a	n/a	@	n/a	n/a	n/a	The Communication Plan target will be reported on and concluded by 30 June 2024.
TBC	Directorate: Planning and Economic Development	Department: Integrated Human Settlements	NKPA 5	SFA 5	Ensure implementation of annually reviewed Housing Communication Plan	Review of the communication plan for Integrated Human Settlements	Number of reviews of the communication plan for Integrated Human Settlements by 31 March	WCO24	3	n/a	n/a	1	1	1	n/a	n/a	n/a	n/a	n/a	
TBC	Directorate: Planning and Economic Development	Department: Integrated Human Settlements	NKPA 5	SFA 4	Ensure the obtaining of development rights for proposed Housing Projects: Erf 2183, Klapmuts	To obtain development rights Erf 2183, La Rochelle, Klapmuts	Percentage of the Eff 2183, La Rochelle, Klapmuts annual Capital Budget actually spent by 30 June	WCO24	n/a	n/a	n/a	n/a	n/a	n/a	n/a	n/a	n/a	n/a	n/a	There is no budget allocation for the MTREF period 2023/24. The planning processes have all been concluded.



					F	ORTFOLIO HUMAN	N SETTLEMENTS: 5-YEA	R PLAI	N 2022 –	2027										
IDP			KPA	II SFA				70	Target		1	arget				Prog	gress Ro	iting		Performance
Ref No	Responsible Directorate	Responsible Department	National KPA	Municipal SFA	Priority	KPI Name	Description of Unit of Measurement	Ward	5-Year Tc	2022/23	2023/24	2024/25	2025/26	2026/27	2022/23	2023/24	2024/25	2025/26	2026/27	Comment
TBC	Directorate: Planning and Economic Development	Department: Integrated Human Settlements	NKPA 5	SFA 4	Ensure the obtaining of development rights for proposed Housing Projects	To obtain development rights La Motte: Farm 1339, Farm 1158 and Farm 1158/1	Percentage of the La Motte: Farm 1339, Farm 1158 and Farm 1158/1 annual capital budget actually spent by 30 June	1 and 2	90%	n/a	n/a	90%	90%	n/a*	n/a	n/a	n/a	n/a	n/a	Linked to the Housing Pipeline and Mayoral Outcomes. An application was submitted to NDoPW&I for a PoA in favour of Stellenbosch Municipality to obtain development rights. There has been no confirmation with regards to the PoA, therefore, funding has been removed from the 2023/24 budget.
TBC	Directorate: Planning and Economic Development	Department: Integrated Human Settlements	NKPA 5	SFA 4	Housing Projects for Kayamandi Town Centre	Obtaining planning approvals for the redevelopment of Kayamandi Town Centre	Percentage of the Kayamandi Town Centre Capital Budget annual actually spent by 30 June	12, 13, 14 and 15	90%	90%	n/a*	90%	90%	90%	©	n/a	n/a	n/a	n/a	Linked to the Housing Pipeline and Mayoral Outcomes. 100% of the capital budget was actually spent by February 2023. There are no available funds on the MTREF for 2023/24 financial year.



							PORTFOLIO HUMAI	N SETTLEMENTS: 5-YEA	R PLAI	N 2022 –	2027										
II	DP			KPA	II SFA				70	Target		1	Target				Prog	gress Ra	ting		Performance
	Ref No	Responsible Directorate	Responsible Department	National KPA	Municipal	Priority	KPI Name	Description of Unit of Measurement	Ward	5-Year To	2022/23	2023/24	2024/25	2025/26	2026/27	2022/23	2023/24	2024/25	2025/26	2026/27	Comment
ТІ	BC	Directorate: Planning and Economic Development	Department: Integrated Human Settlements	NKPA 5	SFA 4	Ensure the obtaining of development rights for existing Housing Projects in Kayamandi.	Obtain development rights for the rectification of 5 existing housing projects in Kayamandi	Percentage spent on Operational Budget by 30 June	12, 13, 14 and 15	90%	90%	n/a	n/a	n/a	n/a	©	n/a	n/a	n/a	n/a	No power of attorney can be obtained for Project 5B due to the fact that Erf 66 within Project 5B is private property. Therefore, the said matter has been referred to the Directorate: Corporate Services and awaits an outcome. Township establishment was obtained for the other projects, and all diagrams were submitted to the Surveyor General Office for registration.
TI	вС	Directorate: Planning and Economic Development	Department: Integrated Human Settlements	NKPA 5	SFA 4	Ensure the obtaining of development rights for proposed Housing Projects. Jamestown Phases 2 and 3	Finalise the sub- division plan for Jamestown (Phases 2 and 3)	Percentage of the Jamestown, Phases 2 and 3 capital budget actually spent by 30 June	21	90%	90%	90%	n/a*	n/a*	n/a*	©	=	n/a	n/a	n/a	Linked to the Housing Pipeline. This is a multi- year project. 100% achieved by 30 June 2023. The land use application was submitted to the MPT for a decision.



						F	ORTFOLIO HUMA	N SETTLEMENTS: 5-YEA	R PLAI	1 2022 –	2027										
ı	DP			KPA	II SFA				7	arget		т	arget				Pro	gress Ro	ating		Performance
	Ref No	Responsible Directorate	Responsible Department	National KPA	Municipal SFA	Priority	KPI Name	Description of Unit of Measurement	Ward	5-Year Target	2022/23	2023/24	2024/25	2025/26	2026/27	2022/23	2023/24	2024/25	2025/26	2026/27	Comment
Т	ВС	Directorate: Planning and Economic Development	Department: Integrated Human Settlements	NKPA 5	SFA 4	Ensure the obtaining of development rights for proposed Housing Projects. Erf 64 - Kylemore	To obtain development rights for Erf 64 Kylemore	Percentage of the Erf 64 Kylemore annual capital budget actually spent by 30 June	4	90%	90%	90%	90%	90%	n/a*	©	②	n/a	n/a	n/a	Linked to the Housing Pipeline. 99.20% of the capital budget was actually spent by 30 June 2023. 95% of the capital budget was actually spent by 28 February 2024 for the 2023/24 financial year. The consultants are in the process of concluding the land use application for submission to the Section: Land Use Management. Expenditure will occur as per cashflow and programme.



					P	ORTFOLIO HUMAN	I SETTLEMENTS: 5-YEA	R PLAN	N 2022 –	2027										
IDP			KPA	I SFA				_	Target		1	arget				Pro	gress Ra	ting		Performance
Ref No	Responsible Directorate	Responsible Department	National KPA	Municipal SFA	Priority	KPI Name	Description of Unit of Measurement	Ward	5-Year Tc	2022/23	2023/24	2024/25	2025/26	2026/27	2022/23	2023/24	2024/25	2025/26	2026/27	Comment
TBC	Directorate: Planning and Economic Development	Department: Integrated Human Settlements	NKPA 5	SFA 4	Ensure the obtaining of development rights for proposed Housing Projects, Jamestown Phase 4	Obtain development rights for mixed- use development for Jamestown Phase 4	Percentage of the Jamestown, Phase 4 annual capital budget actually spent by 30 June	21	90%	n/a	90%	n/a	n/a*	n/a*	n/a	=	n/a	n/a	n/a	Linked to the Housing Pipeline and Mayoral Outcome. PDol allocated additional funding in their adjustment budget for the 2023/24 financial year, which was acknowledged by the municipality in the mid-year adjustment budget.
TBC	Directorate: Planning and Economic Development	Department: Integrated Human Settlements	NKPA 5	SFA 4	Ensure the obtaining of development rights for proposed Housing Projects, Erf 7001, Cloetesville	To obtain development rights on Erf 7001, Cloetesville to establish GAP housing	Percentage of the Erf 7001, Cloetesville annual capital budget actually spent by 30 June	16 and 17	90%	90%	90%	n/a*	n/a*	n/a*	☺	=	n/a	n/a	n/a	Linked to the Housing Pipeline. 100% of the capital budget was actually spent by 30 June 2023. The land use application was advertised for public comments and will conclude on 25 February 2024.
ТВС	Directorate: Planning and Economic Development	Department: Integrated Human Settlements	NKPA 5	SFA 4	Ensure implementation of the Social Housing Programme (Obtain development rights). Farms 81/2 and 81/9 and Lapland Precinct	Submit quarterly status reports on Social Housing (affordable rental accommodation) on Farms 81/2 and 81/9 and LAP - rental stock Stellenbosch to the Portfolio Chairperson	Number of quarterly status reports on Social Housing (affordable rental accommodation) on Farms 81/2 and 81/9 and LAP - rental stock Stellenbosch submitted to the Portfolio Chairperson	WCO24	20	4	4	4	4	4	©	=	n/a	n/a	n/a	Linked to the Housing Pipeline. 4 reports had been submitted by 30 June 2023. 2 reports submitted by 28 February 2024.



					ı	ORTFOLIO HUMAN	N SETTLEMENTS: 5-YEA	R PLAI	N 2022 –	2027										
IDP			KPA	ISFA					Targe†		1	arget				Pro	gress Ro	iting		Performance
Ref No	Responsible Directorate	Responsible Department	National	Municipal	Priority	KPI Name	Description of Unit of Measurement	Ward	5-Year Ta	2022/23	2023/24	2024/25	2025/26	2026/27	2022/23	2023/24	2024/25	2025/26	2026/27	Comment
ТВС	Directorate: Planning and Economic Development	Department: Integrated Human Settlements	NKPA 5	SFA 5	Ensure annual submission of housing pipeline to MayCo for approval	Submission of the Housing pipeline to the MayCo	Number of Housing Pipelines submitted to the MayCo by 31 May	WCO24	5	1	1	1	1	1	©	(4)	n/a	n/a	n/a	Linked to the TL SDBIP.
ТВС	Directorate: Planning and Economic Development	Department: Integrated Human Settlements	NKPA 5	SFA 5	Ensure Quarterly Reports on the updated Demographics and Service Levels in all Informal Settlements	Updated bi- annually reports submitted to the MayCo on the demographics and Service Levels in all Informal Settlements	Number of bi- annually reports submitted to MayCo on the demographics and Service Levels in all Informal Settlements	WCO24	10	2	2	2	2	2	©	(4)	n/a	n/a	n/a	4 reports submitted by 30 June 2023.
ТВС	Directorate: Planning and Economic Development	Department: Integrated Human Settlements	NKPA 1	SFA 4	Ensure Informal Settlement administrative support services in response to disasters within 24 hours	Compilation of a draft verification report of disaster incidents within 24 hours	Percentage of draft verification reports of disaster incidents submitted to Disaster Management within 24 hours	WCO24	80%	80%	80%	80%	80%	80%	©	(2)	n/a	n/a	n/a	80% of draft verification reports were submitted within 24 hours by 30 June 2023.
ТВС	Directorate: Planning and Economic Development	Department: Integrated Human Settlements	NKPA 5	SFA 5	Ensure Informal Settlement administrative support service in response to court- related eviction matters within agreed timeframes.	Informal settlement service in response to court-related eviction matters within agreed timeframes	Percentage of informal settlements administrative services provided with in court agreed on timeframes	WC024	70%	70%	70%	70%	70%	70%	©	=	n/a	n/a	n/a	80% achieved by February 2023.
ТВС	Directorate: Planning and Economic Development	Department: Integrated Human Settlements	NKPA 1	SFA 4	Ensure monitoring of each of the 29 Informal Settlements at least once per week.	Conduct site inspections in all informal settlements at least once per month	Number of site inspections conducted in all informal settlements at least once per month	WCO24	1740	348	348	348	348	348	©	(3)	n/a	n/a	n/a	341 site inspections were completed by 30 June 2023.



8.3.2 Portfolio: Rural Management

Table 81: Summary Results: Mayoral Portfolio Rural Management - IDP Deliverables 2022/23

Rating	Progress Description	2022/23	2023/24
©	Project completed	0	0
@	Project in progress.	1	2
8	Not completed / No budget available / District Function / Provincial Function	1	0
N/A	IDP Deliverable Not Yet Measured	0	0
Total IDP Deliverable	es	2	2

Table 82: Portfolio Rural Management: 5-Year Plan 2022 – 2027

					Project Rating
©	Project completed.	(2)	Project in progress.	8	Not completed / No budget available / District Function / Provincial Function

					P	ORTFOLIO RURA	L MANAGEMENT	: 5-YE	AR PLAN	2022 – 2	2027									
IDP			KPA	SFA			Description of			Target						Progress Rating				Performance
Ref No	Responsible Directorate	Responsible Department	National KPA	Municipal SFA	Priority	KPI Name	Unit of Measurement		5-Year Target	2022/23	2023/24	2024/25	2025/26	2026/27	2022/23	2023/24	2024/25	2025/26	2026/27	Comment
ТВС	Directorate: Planning and Economic Development	Department: Development Planning	NKPA 3	SFA 1	Annual Review of the Municipal Agricultural Land Policy	Review the Municipal Agricultural Land Policy	Number of Municipal Agricultural Land Policies reviewed by 30 June	WCO24	5	1	1	1	1	1	8	©	n/a	n/a	n/a	Linked to the LED Strategy Outcome. Review to be completed in the 2023/24 financial year.
ТВС	Directorate: Planning and Economic Development	Department: Development Planning	NKPA 3	SFA 1	Facilitate the allocation of municipal agricultural land to emerging farmers	Allocation of Municipal Agricultural Land to emerging farmers	Number of municipal agricultural land allocated to emerging farmers by 30 June	WCO24	10	2	2	2	2	2	@	(2)	n/a	n/a	n/a	Linked to the LED Strategy Outcome. 4 applications were shortlisted for potential allocation on the two portions of available land. An official handover is planned in the first quarter of 2024.



	PORTFOLIO RURAL MANAGEMENT: 5-YEAR PLAN 2022 – 2027																			
IDP			KPA	SFA			B	Ward		Target						Pro		Performance		
Ref No	Responsible Directorate	Responsible Department	National	Municipal	Priority	KPI Name	Description of Unit of Measurement		5-Year Target	2022/23	2023/24	2024/25	2025/26	2026/27	2022/23	2023/24	2024/25	2025/26	2026/27	Comment
ТВС	Directorate: Planning and Economic Development	Department: Development Planning	NKPA 3	SFA 1	Develop a Rural Economic Development Strategy	Develop a Rural Economic Development Strategy	Number of Rural Economic Development Strategies developed by 30 June	WCO24	1	n/a	n/a	1	n/a	n/a	n/a	n/a	n/a	n/a	n/a	The revised target date has been adjusted from 2023/24 to 2024/25.
TBC	Directorate: Planning and Economic Development	Department: Development Planning	NKPA 3	SFA 1	Review of a Rural Economic Development Strategy	Review of a Rural Economic Development Strategy	Number of Rural Economic Development Strategies reviewed by	WCO24	2	n/a	n/a	n/a	1	1	n/a	n/a	n/a	n/a	n/a	The targets were adjusted for the outer financial years and the 5-year target.



8.3.3 Portfolio: Youth, Sport, and Culture

Table 83: Summary Results: Mayoral Portfolio Youth, Sport, and Culture - IDP Deliverables 2022/23

Compile a list of

facilities.

outstanding / upgrades

to be done at Sports

Compilation of

report for Sports

a status quo

Facilities and

Community

Halls

Manager

Manager by

Sports Facilities

and Community

Halls status quo

compiled by

30 June Number of

reports

30 June

Rating	Progress Description	2022/23	2023/24
©	Project completed	1	0
©	Project in progress.	0	1
8	Not completed / No budget available / District Function / Provincial Function	0	0
N/A	IDP Deliverable Not Yet Measured	0	1
Total IDP Deliverable	es	1	2

Table 84: Portfolio Youth, Sport and Culture: 5-Year Plan 2022 – 2027

Services

Directorate:

Community

and

Protection

Services

TBC

Department:

Community

Services

							F	roject I	Rating											
0		Project complet	ed.		Project in	progress.	8 Not c	omplet	ed / No b	oudget av	ailable ,	/ Distric	t Functio	on / Prov	vincial F	unction				
	PORTFOLIO YOUTH, SPORT AND CULTURE: 5-YEAR PLAN 2022 – 2027																			
			(P.A	SFA						Target						Performance				
IDP Ref No	Responsible Directorate	Responsible Department	National	Municipal	Priority	KPI Name Unit	Description of Unit of Measurement	Ward	5-Year Target	2022/23	2023/24	2024/25	2025/26	2026/27	2022/23	2023/24	2024/25	2025/26	2026/27	Comment
ТВС	Directorate: Community and Protection Services	Department: Community Services	NKPA 5	SFA 5	Revise the agreements with each Sports Council	Submission of revised agreements with each Sports Council to the Municipal Manager	Number of revised agreements with each Sports Council submitted to the Municipal Manager by 30 June	WCO24	15	n/a	15	n/a	n/a	n/a	n/a	e	n/a	n/a	n/a	The total number of agreements signed will be confirmed by 14 May 2024.
ТВС	Directorate: Community and Protection	Department: Community Services	NKPA 5	SFA 5	Compilation of a Sports Facilities Master Plan	Submission of a Sports Facilities Master Plan to the Municipal	Number of Sports Facilities Master Plans submitted to the Municipal	WCO24	1	n/a	n/a	1	n/a	n/a	n/a	n/a	n/a	n/a	n/a	Target was adjusted to the 2024/25 financial

WCO24

5

The target will be

reported on by 30

June 2024.

n/a

n/a

n/a

n/a



	PORTFOLIO YOUTH, SPORT AND CULTURE: 5-YEAR PLAN 2022 – 2027																			
IDP			KPA	SFA			Description of		5 +	Target							Performance			
Ref No	Responsible Directorate	Responsible Department	National	Municipal	Priority	KPI Name	Unit of Measurement	Ward	5-Year Target	2022/23	2023/24	2024/25	2025/26	2026/27	2022/23	2023/24	2024/25	2025/26	2026/27	Comment
TBC	Directorate: Community and Protection Services	Department: Community Development	NKPA 5	SFA 5	Establishment of a Junior Town Council (JTC)	Establishment of a Junior Town Council (JTC)	Number of Junior Town Council (JTC) established by 30 June	WCO24	1	n/a	n/a	n/a								
TBC	Directorate: Community and Protection Services	Department: Community Development	NKPA 5	SFA 5	Capacity Building for Junior Town Council (JTC)	Facilitate Capacity Building workshops for the Junior Town Council (JTC)	Number of Capacity Building workshops facilitated for the Junior Town Council (JTC) by 30 June	WCO24	1	n/a	n/a	n/a	1	n/a	n/a	n/a	n/a	n/a	n/a	The target date will be confirmed by 1 May 2024.
TBC	Directorate: Community and Protection Services	Department: Community Development	NKPA 5	SFA 5	Drafting of Youth Policy Approximate.	Submission of a Youth Policy to the MayCo	Number of Youth Policies submitted to the MayCo by 30 June	WCO24	1	n/a	n/a	n/a	1	n/a	n/a	n/a	n/a	n/a	n/a	



8.3.4 Portfolio: Planning, LED, and Tourism

Table 85: Summary Results: Mayoral Portfolio Planning, LED, and Tourism- IDP Deliverables 2022/23

Rating	Progress Description	2022/23	2023/24
©	Project completed	22	4
©	Project in progress.	1	13
8	Not completed / No budget available / District Function / Provincial Function	4	0
N/A	IDP Deliverable Not Yet Measured	0	8
Total IDP Deliverable	es	27	25

Table 86: Portfolio Planning, LED, and Tourism: 5-Year Plan 2022 – 2027

					Project Rating
©	Project completed.	(2)	Project in progress.	8	Not completed / No budget available / District Function / Provincial Function

					PC	ORTFOLIO PLANNIN	NG, LED, and Tourism	n: 5-YEA	R PLAN 2	2022 – 2	027									
			4	∢								Target				Pro	gress Ra	ting		
IDP Ref No	Responsible Directorate	Responsible Department	National KPA	Municipal SFA	Priority	KPI Name	Description of Unit of Measurement	Ward	5-Year Target	2022/23	2023/24	2024/25	2025/26	2026/27	2022/23	2023/24	2024/25	2025/26	2026/27	Performance Comment
ТВС	Directorate: Planning and Economic Development	Department: Development Management	NKPA 5	SFA 1	Review the SBM Municipal Planning By-law Annually	Review of SBM Municipal Planning By-Law	Number of SBM Planning By-Laws reviewed by 30 June	WC024	1	1	n/a	n/a	n/a	n/a	©	n/a	n/a	n/a	n/a	Target achieved.
ТВС	Directorate: Planning and Economic Development	Department: Development Management	NKPA 5	SFA 1	SBM Municipal Planning By-law	Amendment of the Zoning Scheme By- Law	Number of amendments of the Zoning Scheme By- Law by 30 June	WC024	1	n/a	1	n/a	n/a	n/a	n/a	@	n/a	n/a	n/a	To be submitted to MayCo by 30 June 2024 for public participation purposes.
ТВС	Directorate: Planning and Economic Development	Department: Development Management	NKPA 5	SFA 5	Implement and Annually Review SBM Integrated Zoning Scheme	Review SBM Zoning Scheme By-law	Number of SBM Zoning Schemes By- law reviewed by 30 June	WCO24	1	1	n/a	n/a	n/a	n/a	©	n/a	n/a	n/a	n/a	Target achieved.
ТВС	Directorate: Planning and Economic Development	Department: Development Management	NKPA 5	SFA 5	Develop and Update SBM Zoning Scheme Register and Zoning Map	Updating the SBM Zoning Scheme Register and Zoning Map	Number of SBM Zoning Scheme Registers and Zoning Maps updated by 30 June	WC024	1	1	n/a	n/a	n/a	n/a	©	n/a	n/a	n/a	n/a	The Zoning Scheme Register, and maps are updated daily.



					PC	ORTFOLIO PLANNIN	NG, LED, and Tourism	n: 5-YEA	R PLAN 2	2022 – 2	027									
			4	∢								Target				Pro	gress Ra	ting		
IDP Ref No	Responsible Directorate	Responsible Department	National KPA	Municipal SFA	Priority	KPI Name	Description of Unit of Measurement	Ward	5-Year Target	2022/23	2023/24	2024/25	2025/26	2026/27	2022/23	2023/24	2024/25	2025/26	2026/27	Performance Comment
ТВС	Directorate: Planning and Economic Development	Department: Development Management	NKPA 5	SFA 5	Ensure Implementation of Land Use Management Electronic Application Management System)	Conduct an Annual Performance Assessment of the implementation of the Land Use Management Electronic Application Management System	Number of annual performance assessments of the Land Use Management Electronic Application Management System conducted by 30 June	WCO24	5	1	1	1	1	1	©	(4)	n/a	n/a	n/a	The target will be reported on by 30 June 2024.
ТВС	Directorate: Planning and Economic Development	Department: Development Management	NKPA 5	SFA 5	Implement annually approved LUM and BDM Client Communication and Consultation Plan.	Compilation of a communication plan for the Department: Development Management	Number of communication plans compiled for Department: Development Management by 31 March	WC024	n/a	n/a	n/a	n/a	n/a	n/a	n/a	n/a	n/a	n/a	n/a	
ТВС	Directorate: Planning and Economic Development	Department: Development Management	NKPA 5	SFA 5	Perform a LUM and BDM Policy and Guideline and SOP Review and Needs Assessment Annually.	Compilation of an annual report on the policy / guideline / SOP needs assessment for the Department: Development Management	Number of annual reports compiled on the policy / guideline / SOP needs assessment for the Department: Development Management by 31 March	WCO24	5	1	1	1	1	1	©	©	n/a	n/a	n/a	Linked to the Municipal Manager Outcome. Target will be reported on by 31 March 2024.
ТВС	Directorate: Planning and Economic Development	Department: Development Management	NKPA 5	SFA 1	Percentage of Land-use applications considered by the Municipal Planning Tribunal (MPT) within 120 days from the conclusion of the administrative processing of the application	Land-use applications considered by the Municipal Planning Tribunal (MPT) within 120 days from the conclusion of the administrative processing of the application	Land-use applications considered by the Municipal Planning Tribunal (MPT) within 120 days from the conclusion of the administrative processing of the application	WCO24	75%	75%	75%	75%	75%	75%	©	©	n/a	n/a	n/a	Linked to the Top Layer SDBIP. 100% achieved by 30 June 2023.



					PC	ORTFOLIO PLANNII	NG, LED, and Tourism	n: 5-YEA	R PLAN 2	2022 – 2	027									
			⋖									Target				Prog	gress Ro	ting		
IDP Ref No	Responsible Directorate	Responsible Department	National KPA	Municipal SFA	Priority	KPI Name	Description of Unit of Measurement	Ward	5-Year Target	2022/23	2023/24	2024/25	2025/26	2026/27	2022/23	2023/24	2024/25	2025/26	2026/27	Performance Comment
ТВС	Directorate: Planning and Economic Development	Department: Development Management	NKPA 5	SFA 1	Percentage of land-use applications considered by the Authorised Official within 120 days after having a complete land- use application submission	Land-use applications considered by the Authorised Official within 60 days after a complete land- use application submission	Percentage of land- use applications considered by an Authorised Official within 60 days after a complete land-use application submission	WC024	60%	60%	60%	60%	60%	60%	8	⊕	n/a	n/a	n/a	37.25% achieved by 30 June 2023. Resources are not adequate to address the workload effectively. Motivation for the continued appointment of student interns and the appointment of additional capacity.
ТВС	Directorate: Planning and Economic Development	Department: Development Management	NKPA 5	SFA 5	Implement Annually approved LUM and BD, Client Charter.	Development of a Client Charter for the Department: Development Management	Number of Client Charters for the Department: Development Management developed by 31 March	WC024	1	1	n/a	n/a	n/a	n/a	©	n/a	n/a	n/a	n/a	Target achieved.
ТВС	Directorate: Planning and Economic Development	Department: Development Management	NKPA 5	SFA 5	Implement Annually approved LUM and BD, Client Charter.	Review the Client Charter for the Department: Development Management	Number of Client Charters for the Department: Development Management reviewed by 31 March	WC024	4	n/a	1	1	1	1	n/a	n/a	n/a	n/a	n/a	
ТВС	Directorate: Planning and Economic Development	Department: Development Management	NKPA 5	SFA 1	Percentage of building plan applications of <500sqm processed within 30 days after the date of receipt	Building plan applications of <500sqm decided on within 30 days	Building plan applications of <500sqm decided on within 30 days	WC024	60%	60%	60%	60%	60%	60%	8	@	n/a	n/a	n/a	Linked to the Top Layer SDBIP. 46.55% achieved by 30 June 2023.



					PC	RTFOLIO PLANNII	NG, LED, and Tourism	: 5-YEA	R PLAN 2	2022 – 2	027									
			_	4								Target				Pro	gress Ra	ting		
IDP Ref No	Responsible Directorate	Responsible Department	National KPA	Municipal SFA	Priority	KPI Name	Description of Unit of Measurement	Ward	5-Year Target	2022/23	2023/24	2024/25	2025/26	2026/27	2022/23	2023/24	2024/25	2025/26	2026/27	Performance Comment
TBC	Directorate: Planning and Economic Development	Department: Development Planning	NKPA 5	SFA 1	Review, Amend and Update the Municipal Spatial Development Framework Annually	Review the Municipal Spatial Development Framework	Number of Municipal Spatial Development Frameworks reviewed by 30 June	WC024	1	1	1	1	1	1	©	n/a	n/a	n/a	n/a	Linked to TL SDBIP and Mayoral Outcome Target achieved.
TBC	Directorate: Planning and Economic Development	Department: Development Planning	NKPA 5	SFA 1	Development of Local Spatial Development Frameworks for the 10 small towns	Development of Local Spatial Development Frameworks for the 10 small towns	Number of Local Spatial Development Frameworks developed for all 10 small towns by 30 September	WC024	10	n/a	n/a	3	4	3	n/a	n/a	n/a	n/a	n/a	Linked to the Mayoral Outcome Targets adjusted. It is anticipated that the consultants will be appointed by 30 June 2024.
ТВС	Directorate: Planning and Economic Development	Department: Development Planning	NKPA 5	SFA 5	Development of a Spatial Information Performance Management System	Implementation of a Spatial Information Performance Management System	Number of Spatial Information Performance Management Systems implemented by 31 March	WCO24	1	n/a	n/a	n/a	n/a	1	n/a	n/a	n/a	n/a	n/a	Linked to the Mayoral Outcome.
ТВС	Directorate: Planning and Economic Development	Department: Development Planning	NKPA 5	SFA 5	Submission of Feasibility Report for possible Land Banking (Including buildings)	Submission of Feasibility Report for possible Land Banking (Including buildings)	Number of Feasibility Reports for possible Land Banking (Including buildings) submitted by 30 June	WCO24	10	2	2	2	2	2	©	n/a	n/a	n/a	n/a	Linked to the Mayoral Outcome. The target will be reported on by 30 June 2024.
ТВС	Directorate: Planning and Economic Development	Department: Development Planning	NKPA 5	SFA 1	Facilitate, and coordinate the enablement of approved Catalytic Initiatives	Development of an ATC Local Spatial Development Framework	Number of ATC Local Spatial Development Frameworks developed by 30 September	WC024	1	1	n/a	n/a	n/a	n/a	©	n/a	n/a	n/a	n/a	Target achieved. Linked to the Mayoral Outcome.



					PC	ORTFOLIO PLANNII	NG, LED, and Tourism	n: 5-YEA	R PLAN 2	2022 – 2	027									
			4	⋖								Target				Pro	gress Ra	ting		
IDP Ref No	Responsible Directorate	Responsible Department	National KPA	Municipal SFA	Priority	KPI Name	Description of Unit of Measurement	Ward	5-Year Target	2022/23	2023/24	2024/25	2025/26	2026/27	2022/23	2023/24	2024/25	2025/26	2026/27	Performance Comment
TBC	Directorate: Planning and Economic Development	Department: Development Planning	NKPA 5	SFA 1	Develop and review the Inclusionary Zoning Policy	Development of an Inclusionary Zoning Policy	Number of Inclusionary Zoning Policies developed by 30 June	WCO24	1	1	n/a	n/a	n/a	n/a	©	n/a	n/a	n/a	n/a	Linked to the TL SDBIP and Mayoral Outcome. Target achieved.
ТВС	Directorate: Planning and Economic Development	Department: Development Planning	NKPA 5	SFA 5	Review and Update the Heritage Resource Inventory for Stellenbosch Municipality	Review the Heritage Resource Inventory of the Stellenbosch Municipality	Number of Heritage Resource Inventories of the Stellenbosch Municipality reviewed by 31 March	WC024	4	n/a	1	1	1	1	n/a	n/a	n/a	n/a	n/a	Revised Tender Specifications to be submitted by 25 January 2024.
TBC	Directorate: Planning and Economic Development	Department: Development Planning	NKPA 5	SFA 5	Provision of comments i.r.o. land use applications and building plans within 30 days	Provision of comments i.r.o. land use applications and building plans within 7 calendar days	Percentage of plans commented on i.r.o land use applications and building plans within 7 calendar days	WCO24	80%	80%	80%	80%	80%	80%	8	=	n/a	n/a	n/a	achieved by 30 June 2023. Approvals are dependent on interdepartmen tal comments as well as internal capacity constraints with historic backlogs.
TBC	Directorate: Planning and Economic Development	Department: Development Planning	NKPA 5	SFA 5	Establish and Convene the Conservation Advisory Committee monthly	Establish the Conservation Advisory Committee	Number of Conservation Advisory Committees established by 30 September	WC024	1	1	n/a	n/a	n/a	n/a	©	n/a	n/a	n/a	n/a	Target achieved.
ТВС	Directorate: Planning and Economic Development	Department: Development Planning	NKPA 5	SFA 5	Develop and review the Outdoor advertising, Poster and Signage Bylaw Annually	Develop an Outdoor advertising, Poster and Signage By- law	Number of Outdoor advertising, Poster and Signage By-laws developed by 31 December	WC024	1	1	n/a	n/a	n/a	n/a	©	n/a	n/a	n/a	n/a	Target achieved.



					PC	ORTFOLIO PLANNII	NG, LED, and Tourism	n: 5-YEA	R PLAN 2	2022 – 2	027									
			4	∢								Target				Pro	gress Ra	ting		
IDP Ref No	Responsible Directorate	Responsible Department	National KPA	Municipal SFA	Priority	KPI Name	Description of Unit of Measurement	Ward	5-Year Target	2022/23	2023/24	2024/25	2025/26	2026/27	2022/23	2023/24	2024/25	2025/26	2026/27	Performance Comment
TBC	Directorate: Planning and Economic Development	Department: Development Planning	NKPA 5	SFA 5	Develop and review the Outdoor advertising, Poster and Signage Bylaw Annually	Review the Outdoor advertising, Poster and Signage By- law	Number of Outdoor advertising, Poster and Signage By-laws reviewed by 31 March	WCO24	4	n/a	1	1	1	1	n/a	n/a	n/a	n/a	n/a	
TBC	Directorate: Planning and Economic Development	Department: Development Planning	NKPA 5	SFA 5	Develop a GIS and Spatial Information Policy	Development of a GIS and Spatial Information Policy	Develop a GIS and Spatial Information Policies developed by 30 June	WCO24	1	1	n/a	n/a	n/a	n/a	©	n/a	n/a	n/a	n/a	Target achieved.
ТВС	Directorate: Planning and Economic Development	Department: Development Planning	NKPA 5	SFA 5	Update the Municipality's cadastral dataset quarterly	Updating of the municipality's cadastral dataset	Number of quarterly updates of the municipality's cadastral datasets	WCO24	20	4	4	4	4	4	©	©	n/a	n/a	n/a	12 updates completed by 30 June 2023. 17 updates were completed by 28 February 2024.
ТВС	Directorate: Planning and Economic Development	Department: Development Planning	NKPA 5	SFA 5	Update the Municipality's Property Register quarterly	Updating of the municipality's Property Register	Number of quarterly updates of the municipality's Property Registers	WCO24	20	4	4	4	4	4	©	©	n/a	n/a	n/a	12 updates were completed by 30 June 2023. 19 updates were completed by 28 February 2024.
ТВС	Directorate: Planning and Economic Development	Department: Development Planning	NKPA 5	SFA 5	Update the Electronic Metadata Catalogue Quarterly	Updating of the Electronic Metadata Catalogue	Number of quarterly updates of the Electronic Metadata Catalogue	WCO24	20	4	4	4	4	4	©	©	n/a	n/a	n/a	4 updates were completed by 30 June 2023. 2 updates were completed by 28 February 2024.



					PC	ORTFOLIO PLANNI	NG, LED, and Tourisn	n: 5-YEA	R PLAN	2022 – 2	027									
			<	SFA								Target				Pro	gress Ro	iting		
ID Re N	ef Responsible	Responsible Department	National KP	Municipal SI	Priority	KPI Name	Description of Unit of Measurement	Ward	5-Year Target	2022/23	2023/24	2024/25	2025/26	2026/27	2022/23	2023/24	2024/25	2025/26	2026/27	Performance Comment
ТВ	Directorate: Planning and Economic Development	Department: Development Planning	NKPA 5	SFA 5	Facilitate Municipal GIS Forum Meetings	Facilitate Municipal GIS Forum Meetings	Number of Municipal GIS Forum Meetings facilitated by 30 June	WCO24	20	4	4	4	4	4	©	\(\text{\ti}\text{\texi{\text{\texi{\text{\ti}\}\tittt{\text{\texi}\text{\text{\text{\texi}\text{\text{\text{\ti}\tittt{\text{\text{\text{\texi}\text{\text{\texi}\tintt{\text{\texi}\tittt{\texi}\text{\texit{\texi}\text{\texi}\text{\texi}\t	n/a	n/a	n/a	4 meetings were attended by 30 June 2023. 2 meetings were attended by 28 February 2024.



					POR	TFOLIO PLANNIN	G, LED, AND TOU	RISM: 5-	YEAR PLA	N 2022 -	- 2027									
IDP			KPA	I SFA			Description of		5+			Target				Pro	gress Rat	ing		Performance
Ref No	Responsible Directorate	Responsible Department	National KPA	Municipal SFA	Priority	KPI Name	Unit of Measurement	Ward	5-Year Target	2022/23	2023/24	2024/25	2025/26	2026/27	2022/23	2023/24	2024/25	2025/26	2026/27	Comment
ТВС	Directorate: Planning and Economic Development	Department: Development Planning	NKPA 3	SFA 1	Develop and review the Economic Development Strategy Annually	Review of the Economic Development Strategy	Number of Economic Development Strategies reviewed by 31 May	WCO24	4	n/a	1	1	1	1	n/a	n/a	n/a	n/a	n/a	Linked to the LED Strategy and Mayoral Outcome. The target will be reported on by 31 March 2024.
TBC	Directorate: Planning and Economic Development	Department: Development Planning	NKPA 3	SFA 1	Develop and review a Tourism Development policy annually	Review the Tourism Policy	Number of Tourism Policies reviewed by 31 March	WCO24	4	n/a	1	1	1	1	n/a	n/a	n/a	n/a	n/a	The Tourism Policy forms part of the LED Strategy. A review of the Tourism Strategic Plan to be completed by 31 March 2024.
TBC	Directorate: Community and Protection Services	Department: Protection Services	NKPA 3	SFA 1	Functional and Efficient Economic Development and Tourism System Develop a Filming and Events Policy	Develop a Filming and Events Policy	Number of Filming and Events Policies developed by 31 March	WCO24	1	n/a	1	n/a	n/a	n/a	n/a	©	n/a	n/a	n/a	Policy to be completed by 30 June 2024.
TBC	Directorate: Community and Protection Services	Department: Protection Services	NKPA 3	SFA 1	Develop and review a Filming and Events Policy annually	Review the Filming and Events Policy	Number of Filming and Events Policies reviewed by 31 March	WC024	3	n/a	n/a	1	1	1	n/a	n/a	n/a	n/a	n/a	
TBC	Directorate: Planning and Economic Development	Department: Development Planning	NKPA 3	SFA 1	Develop and update the Annual Events Calendar for Stellenbosch Municipality	Develop an Annual Events Calendar for Stellenbosch Municipality	Number of Annual Events Calendars developed for the Stellenbosch Municipality by 31 December	WC024	1	1	n/a	n/a	n/a	n/a	©	n/a	n/a	n/a	n/a	Linked to the Mayoral Outcome. Target achieved.



					POR	TFOLIO PLANNIN	G, LED, AND TOU	RISM: 5-	YEAR PLA	N 2022 -	- 2027									
IDP			KPA	I SFA			Description of		= + :			Target				Prog	gress Rai	ing		Performance
Ref No	Responsible Directorate	Responsible Department	National KPA	Municipal SFA	Priority	KPI Name	Unit of Measurement	Ward	5-Year Target	2022/23	2023/24	2024/25	2025/26	2026/27	2022/23	2023/24	2024/25	2025/26	2026/27	Comment
ТВС	Directorate: Planning and Economic Development	Department: Development Planning	NKPA 3	SFA 1	Develop and update the Annual Events Calendar for Stellenbosch Municipality Update the Economic Intelligence Report	Update the Annual Events Calendar for Stellenbosch Municipality	Number of Annual Events Calendars updated for Stellenbosch Municipality by 31 December	WCO24	4	n/a	1	1	1	1	n/a	©	n/a	n/a	n/a	Target achieved.
ТВС	Directorate: Planning and Economic Development	Department: Development Planning	NKPA 3	SFA 1	Perform an annual Economic Development Policy and Guideline and SOP Review and Needs Assessment. Compilation of an annual report on the policy / guideline / SOP needs assessment for Economic Development	Compilation of an annual report on the policy / guideline / SOP needs assessment for Economic Development	Number of annual reports on the policy / guideline / SOP needs assessments compiled for Economic Development by 31 March	WC024	5	1	1	1	1	1	8	n/a	n/a	n/a	n/a	Linked to the Mayoral Outcome. The target will be reported on by 31 March 2024.
ТВС	Directorate: Planning and Economic Development	Department: Development Planning	NKPA 3	SFA 1	Percentage of Business License Applications processed within 30 days.	Finalised Business License Application within 30 days	Percentage of Business License Applications finalised within 30 days of the receipt of a completed application	WCO24	90%	90%	90%	90%	90%	90%	©	=	n/a	n/a	n/a	172.50% achieved by 30 June 2023. In certain months, no business licence applications were received. Linked to the Mayoral Outcome.



					POR	TFOLIO PLANNIN	G, LED, AND TOU	RISM: 5-	YEAR PLA	N 2022 -	- 2027									
IDB			KPA	SFA			Description of					Target				Prog	gress Rai	ing		Performance
IDP Ref No	Responsible Directorate	Responsible Department	National KPA	Municipal SFA	Priority	KPI Name	Unit of Measurement	Ward	5-Year Target	2022/23	2023/24	2024/25	2025/26	2026/27	2022/23	2023/24	2024/25	2025/26	2026/27	Comment
ТВС	Directorate: Community and Protection Services	Department: Protection Services	NKPA 3	SFA 1	Processing of filming and events applications within 30 days	Finalised Filming and Events Applications within 30 days	Percentage of Filming and Events Applications finalised within 30 days of receipt of a completed application	WCO24	75% per annum	75%	75%	75%	75%	75%	©	©	n/a	n/a	n/a	46.67% achieved by 28 February 2023.
ТВС	Directorate: Planning and Economic Development	Department: Development Planning	NKPA 3	SFA 1	Facilitate the provision of training opportunities to Entrepreneurs and SMMEs	Training opportunities are provided for entrepreneurs and Small, Medium and Micro Enterprises	Number of training opportunities provided for entrepreneurs and Small, Medium and Micro Enterprises by 30 June	WCO24	20	4	4	4	4	4	©	©	n/a	n/a	n/a	22 training opportunities were provided by 30 June 2023. 3 training opportunities were provided by 28 February 2024.
TBC	Directorate: Planning and Economic Development	Department: Development Planning	NKPA 3	SFA 1	Number of jobs created through the Municipality's EPWP (public and / or private)	The number of jobs created through the municipality's local economic development initiatives including capital projects (NKPI Proxy - MSA, Reg. S10(d))	Number of job opportunities created through the municipality's local economic development initiatives including capital projects by 30 June	WCO24	5800	1400	1100	1100	1100	1100	٥	(2)	n/a	n/a	n/a	Linked to LED Strategy, Mayoral Outcome, and Top Layer SDBIP. 1 449 job opportunities were created by 30 June 2023. 857 job opportunities were created by 28 February 2024.



8.3.5 Portfolio: Financial Services

Table 87: Summary Results: Mayoral Portfolio Financial Services - IDP Deliverables 2022/23

Rating	Progress Description	2022/23	2023/24
©	Project completed	4	1
©	Project in progress.	0	3
8	Not completed / No budget available / District Function / Provincial Function	0	0
N/A	IDP Deliverable Not Yet Measured	0	0
Total IDP Deliverable	es es	4	4

Table 88: Portfolio Financial Services: 5-Year Plan 2022 – 2027

					Project Rating						
©	Project completed.	<u> </u>	Project in progress.	8	Not completed / No budget available / District Function / Provincial Function						
	• •				, ,						
PORTFOLIO FINANCIAL SERVICES: 5-YEAR PLAN 2022 – 2027											

						PORTFOLIO F	INANCIAL SERVIC	CES: 5	-YEAR	PLAN 2022 -	- 2027									
IDP			KPA	II SFA			Description of	_	arget			Target				Pro	gress Ro	ıting		Performance
Ref No	Responsible Directorate	Responsible Department	National	Municipal	Priority	KPI Name	Unit of Measurement	Ward	5-Year Targ	2022/23	2023/24	2024/25	2025/26	2026/27	2022/23	2023/24	2024/25	2025/26	2026/27	Comment
TBC	Directorate: Financial Services	Department: Financial Management Services	NKPA 3	SFA 1	Maintain a Clean Audit from the AG each financial year	Receive an unqualified audit opinion from the AGSA	Number of unqualified audit opinions from AGSA received by 30 November	WCO24	5	1	1	1	1	1	©	©	n/a	n/a	n/a	Target achieved.
ТВС	Directorate: Financial Services	Department: Financial Management Services	NKPA 4	SFA 5	Importance of \$71 engagements	Conduct monthly section 71 engagements with Directorates	Number of monthly section 71 engagements conducted with Directorates	WCO24	170	10	40	40	40	40	©	©	n/a	n/a	n/a	12 Section 71 engagements conducted by 30 June 2023. 7 Section 71 engagements completed by 28 February 2024.



						PORTFOLIO F	INANCIAL SERVI	CES: 5	5-YEAR	R PLAN 2022 -	- 2027									
IDP			KPA	SFA			Description of		ırget			Target				Pro	gress Ro	ating		Performance
Ref No	Responsible Directorate	Responsible Department	National KPA	Municipal SFA	Priority	KPI Name	Unit of Measurement	Ward	5-Year Target	2022/23	2023/24	2024/25	2025/26	2026/27	2022/23	2023/24	2024/25	2025/26	2026/27	Comment
TBC	Directorate: Financial Services	Department: Financial Management Services	NKPA 4	SFA 5	Specifically ensuring that the status of Capital projects that were recorded as work in progress in the previous financial year per directorate are being completed on time Doing site visits when needed	Manage and Administer the Capital Prioritisation Platform for Stellenbosch Municipality	Number of quarterly reports regarding the management and implementation of the Prioritisation Platform submitted to the Management Forum	WC024	12	n/a	n/a	4	4	4	n/a	n/a	n/a	n/a	n/a	Capital Prioritisation Platform / System to be implemented.
TBC	Directorate: Financial Services	Department: Revenue and Expenditure	NKPA 4	SFA 5	Revenue Enhancement strategy	Implementation of the adopted Revenue Enhancement Strategy	Number of actions implemented as identified in the Revenue Enhancement Strategy by 30 June	WCO24	18	2	4	4	4	4	©	©	n/a	n/a	n/a	4 actions implemented by 30 June 2023. 2 actions implemented by 28 February 2024.
ТВС	Directorate: Financial Services	Department: Financial Management Services	NKPA 4	SFA 5	Existing Policies and By-laws are reviewed regularly and implemented	Submit a report on policies and by-laws to the MayCo	Number of reports submitted to the MayCo on policies and by- laws by 30 June	WCO24	5	1	1	1	1	1	©	\(\theta\)	n/a	n/a	n/a	



8.3.6 Portfolio: Protection Services

Table 89: Summary Results: Mayoral Portfolio Protection Services - IDP Deliverables 2022/23

Rating	Progress Description	2022/23	2023/24
©	Project completed	1	1
©	Project in progress.	0	2
8	Not completed / No budget available / District Function / Provincial Function	1	0
N/A	IDP Deliverable Not Yet Measured	0	0
Total IDP Deliverable	es es	2	3

Table 90: Portfolio Protection Services: 5-Year Plan 2022 – 2027

					Project Rating
©	Project completed.	<u>@</u>	Project in progress.	8	Not completed / No budget available / District Function / Provincial Function

						PORTFOLIO P	ROTECTION SERVI	CES:	5-YEAR P	LAN 2022	- 2027									
IDP			KPA	ISFA			Description of	_	h ts			Target				Pro	gress Ro	ating		Performance
IDP Ref No	Responsible Directorate	Responsible Department	National	Municipa	Priority	KPI Name	Unit of Measurement	Ward	5-Year Target	2022/23	2023/24	2024/25	2025/26	2026/27	2022/23	2023/24	2024/25	2025/26	2026/27	Comment
TBC	Directorate: Community and Protection Services	Department: Protection Services	NKPA 1	SFA 3	Satellite Fire Station - South (Major Fire Pumper with CAFS)	Completion of the Satellite Fire Station in Jamestown	Number of the Satellite Fire Station in Jamestown completed by 30 June	WCO24	1	n/a	n/a	n/a	n/a	1	n/a	n/a	n/a	n/a	n/a	This is part of the project of the PMU. The new target date is set for 2025/26.
ТВС	Directorate: Community and Protection Services	Department: Protection Services	NKPA 1	SFA 3	Incident Command Vehicle - DM	Procurement of a Major Fire Pumper with CAFS	Number of Major Fire Pumpers with CAFS procured by 31 March	WCO24	1	n/a	1	n/a	n/a	n/a	n/a	©	n/a	n/a	n/a	The incident command vehicle will be delivered by 28 February 2024.



						PORTFOLIO P	ROTECTION SERVI	CES:	5-YEAR P	LAN 2022	- 2027									
IDP			KPA	I SFA			Description of		5+			Target				Prog	gress Ro	ıting		Performance
Ref No	Responsible Directorate	Responsible Department	National	Municipal SFA	Priority	KPI Name	Unit of Measurement	Ward	5-Year Target	2022/23	2023/24	2024/25	2025/26	2026/27	2022/23	2023/24	2024/25	2025/26	2026/27	Comment
TBC	Directorate: Community and Protection Services	Department: Protection Services	NKPA 1	SFA 3	Camera Master Plan (CCTV / LPR)	Spending of the Capital Budget on CCTV cameras and equipment for the Department: Protection Services	Percentage of the Capital Budget on CCTV cameras and equipment for the Department: Protection Services by	WCO24	90%	90%	90%	90%	90%	90%	8	=	n/a	n/a	n/a	Linked to the Mayoral Outcome. Actual spending was 0.22% for 2023/24 due to the tender not being finclised. 0.00% capital spending. The tender is currently being advertised. An ongoing process of expenditure on CCTV cameras as per the Masterplan. This will include UPS solar power for batteries.
ТВС	Directorate: Community and Protection Services	Department: Protection Services	NKPA 1	SFA 3	Tactical Reaction Unit (TRU)	Appointment of Law Enforcement Officers (Tactical Reaction Unit (TRU)))	Number of Law Enforcement Officers (TRU) appointed by 30 June	WC024	n/a	n/a	n/a	n/a	n/a	n/a	n/a	n/a	n/a	n/a	n/a	Linked to the Mayoral and Municipal Manager's Outcomes The establishment of a TRU needs to be finalised before appointments can be made.
ТВС	Directorate: Community and Protection Services	Department: Protection Services	NKPA 1	SFA 3	Traffic Pound	Completion of the Traffic Pound registration process	Number of Traffic Pound registration processes completed by 30 June	WCO24	1	n/a	n/a	n/a	1	n/a	n/a	n/a	n/a	n/a	n/a	The Department: Protection Services is in the process of looking for property.



						PORTFOLIO P	ROTECTION SERVI	CES:	5-YEAR P	LAN 2022	- 2027									
IDP			KPA	I SFA			Description of					Target				Pro	gress Ro	ıting		Performance
Ref No	Responsible Directorate	Responsible Department	National	Municipal SFA	Priority	KPI Name	Unit of Measurement	Ward	5-Year Target	2022/23	2023/24	2024/25	2025/26	2026/27	2022/23	2023/24	2024/25	2025/26	2026/27	Comment
TBC	Directorate: Community and Protection Services	Department: Protection Services	NKPA 1	SFA 3	Neighbourhood Watch Support	Spending of the Registered Neighbourhood Watches capital budget	Percentage of the Registered Neighbourhood Watches capital budget actually spent by 30 June	WC024	90%	90%	90%	90%	90%	90%	٥	©	n/a	n/a	n/a	The funds could not be converted to the operating budget. The purchase of equipment for NHWs is to be confirmed and processed.
ТВС	Directorate: Community and Protection Services	Department: Protection Services	NKPA 1	SFA 3	Rent a Cop Implementation	Not Applicable	Not Applicable	WCO24	n/a	n/a	n/a	n/a	n/a	n/a	n/a	n/a	n/a	n/a	n/a	The Rent a Cop Programme is dependent on business buy-in.
ТВС	Directorate: Community and Protection Services	Department: Protection Services	NKPA 1	SFA 3	Auxiliary (Reservist) Peace Officer Implementation	Not Applicable	Not Applicable	WCO24	n/a	n/a	n/a	n/a	n/a	n/a	n/a	n/a	n/a	n/a	n/a	A policy is in place. Individuals need to sign up for the programme.



8.3.7 Portfolio: Corporate Services

Table 91: Summary Results: Mayoral Portfolio Corporate Services - IDP Deliverables 2022/23

Rating	Progress Description	2022/23	2023/24
©	Project completed	2	0
©	Project in progress.	0	1
8	Not completed / No budget available / District Function / Provincial Function	0	0
N/A	IDP Deliverable Not Yet Measured	0	0
Total IDP Deliverable	es es	2	1

Table 92: Portfolio Corporate Services: 5-Year Plan 2022 – 2027

					Project Rating
©	Project completed.	(4)	Project in progress.	8	Not completed / No budget available / District Function / Provincial Function

						PORTFOLIC	CORPORATE SI	ERVIC	ES: 5-YE	AR PLAN 2	022 – 2027	,								
IDP			KPA	ISFA			Description of		5 +-			Target				Prog	gress Ra	ting		Performance
Ref No	Responsible Directorate	Responsible Department	National KPA	Municipal	Priority	KPI Name	Unit of Measurement	Ward	5-Year Target	2022/23	2023/24	2024/25	2025/26	2026/27	2022/23	2023/24	2024/25	2025/26	2026/27	Comment
TBC	Directorate: Corporate Services	Section: Properties Management and Municipal Building Maintenance	NKPA 5	SFA 5	Review the Property Management Policy, especially the outdoor dining aspect	Submission of revised Draft Property Management Policy to the Municipal Manager	Number of new Draft Property Management Policies submitted to the Municipal Manager by 31 May	WCO24	1	n/a	1	n/a	n/a	n/a	n/a	©	n/a	n/a	n/a	The draft policy was submitted to the Director: Corporate Services.
TBC	Directorate: Corporate Services	Section: Properties Management and Municipal Building Maintenance	NKPA 5	SFA 5	Upgrade Makupula Community Hall	Completion of the Makupula Community Hall	Number of community halls completed by 30 June	15	1	n/a	n/a	1	n/a	n/a	n/a	n/a	n/a	n/a	n/a	The planning of the project is in progress. In the process of draftling the tender specifications to appoint a service provider.



						PORTFOLIO	CORPORATE SE	RVIC	ES: 5-YEA	AR PLAN 2	022 – 2027	7								
			KP A	SFA								Target				Prog	gress Ra	ting		Performance
IDP Ref No	Responsible Directorate	Responsible Department	National KPA	Municipal SFA	Priority	KPI Name	Description of Unit of Measurement	Ward	5-Year Target	2022/23	2023/24	2024/25	2025/26	2026/27	2022/23	2023/24	2024/25	2025/26	2026/27	Comment
TBC	Directorate: Corporate Services	Section: Properties Management and Municipal Building Maintenance	NKPA 5	SFA 5	Structural improvement of Van Der Stel Sports Ground	Completion of the structural improvements of the Van De Stel Sports Ground	Number of Van der Stel Sports grounds improvements completed by 30 June	11	1	n/a	n/a	1	n/a	n/a	n/a	n/a	n/a	n/a	n/a	
TBC	Directorate: Corporate Services	Section: Properties Management and Municipal Building Maintenance	NKPA 5	SFA 5	Structural upgrade of the Jamestown ward office	Completion of the structural upgrade of the Jamestown ward office	Number of Jamestown Ward Offices upgraded by 30 June	21	1	n/a	n/a	1	n/a	n/a	n/a	n/a	n/a	n/a	n/a	
TBC	Directorate: Corporate Services	Section: Properties Management and Municipal Building Maintenance	NKPA 5	SFA 5	Corridor structural upgrade	Completion of Kayamandi Corridor structural upgrade	Number of Kayamandi Corridors upgraded by 30 June	12	1	1	n/a	n/a	n/a	n/a	©	n/a	n/a	n/a	n/a	Target achieved.
TBC	Directorate: Corporate Services	Section: Properties Management and Municipal Building Maintenance	NKPA 1	SFA 1	Upgrade of the New Space on Ryneveld Street	Complete the upgrade of the New Office Space in Ryneveld Street	Number of new office spaces upgraded in Ryneveld Street by 30 June	8	1	1	n/a	n/a	n/a	n/a	③	n/a	n/a	n/a	n/a	Target achieved.



8.3.8 Portfolio: Infrastructure Services

Table 93: Summary Results: Mayoral Portfolio Infrastructure Services - IDP Deliverables 2022/23

Rating	Progress Description	2022/23	2023/24
©	Project completed	2	2
(2)	Project in progress.	0	4
8	Not completed / No budget available / District Function / Provincial Function	3	0
N/A	IDP Deliverable Not Yet Measured	1	2
Total IDP Deliverable	es es	6	8

Table 94: Portfolio Infrastructure Services: 5-Year Plan 2022 – 2027

					Project Rating
©	Project completed.	(2)	Project in progress.	8	Not completed / No budget available / District Function / Provincial Function

						PORTFOLIO INFR	ASTRUCTURESER	VICES	: 5-YEAI	R PLAN 20	22 – 2027									
IDD			KPA	SFA			Description of		rget			Target				Pro	gress Ro	iting		Performance
IDP Ref No	Responsible Directorate	Responsible Department	National	Municipal SFA	Priority	KPI Name	Description of Unit of Measurement	Ward	5-Year Target	2022/23	2023/24	2024/25	2025/26	2026/27	2022/23	2023/24	2024/25	2025/26	2026/27	Comment
ТВС	Directorate: Infrastructure Services	Department: Electrical Services	NKPA 1	SFA 2	Alternative energy supply: Purchasing Electricity from the Public	Develop a policy to allow purchasing of electricity from the public	Number of policies to be developed to allow purchasing of electricity from the public by 30 June	WC024	1	n/a	n/a	1	n/a	n/a	n/a	n/a	n/a	n/a	n/a	Linked to the Municipal Manager outcome. The purchase of electricity is already done by customers in the form of credits.
ТВС	Directorate: Infrastructure Services	Department: Electrical Services	NKPA 1	SFA 2	Alternative energy supply: Purchasing Electricity from the Public	Purchasing electricity (Kwh) from the public	Percentage of Energy Kwh Purchased from Public/ [Energy(kWh) purchased from Public / Total energy (kWh) sold to consumers] x 100	WCO24	0.34%	n/a	0.34%	0.34%	0.34%	0.34%	n/a	n/a	n/a	n/a	n/a	Linked to the IDP deliverable for the development of the policy. Department: Electrical Services to confirm the calculation and target.



						PORTFOLIO INFR	ASTRUCTURESER	VICES	: 5-YEAI	R PLAN 20	22 – 2027									
100			KPA	SFA			Barrel Barrel		rget			Target				Pro	gress Ro	iting		Performance
IDP Ref No	Responsible Directorate	Responsible Department	National KPA	Municipal SFA	Priority	KPI Name	Description of Unit of Measurement	Ward	5-Year Target	2022/23	2023/24	2024/25	2025/26	2026/27	2022/23	2023/24	2024/25	2025/26	2026/27	Comment
ТВС	Directorate: Infrastructure Services	Department: Electrical Services	NKPA 1	SFA 2	Alternative energy supply: Purchasing Electricity from Internal IPPs	Advertisement of an IPP tender	Number of IPP tenders advertised by 31 March	WCO24	2	n/a	1	1	n/a	n/a	n/a	(2)	n/a	n/a	n/a	
ТВС	Directorate: Infrastructure Services	Department: Electrical Services	NKPA 1	SFA 2	Alternative energy supply: Purchasing Electricity from external IPPs	Purchasing of Energy from external IPPs	Percentage of Energy Purchased from IPP / (Total energy purchased)	WCO24	30%	n/a	n/a	10%	20%	30%	n/a	n/a	n/a	n/a	n/a	Linked to the IPP SCM Process.
TBC	Directorate: Infrastructure Services	Department: Waste Management	NKPA 1	SFA 2	Alternative energy supply: Methane Mining	Appointment of a service provider for the Extraction of Methane from Cell 3 for the generation of electricity	Number of service providers appointed for the Extraction of Methane from Cell 3 for the generation of electricity by 31 March	WCO24	1	n/a	1	n/a	n/a	n/a	n/a	©	n/a	n/a	n/a	Awaiting the finalisation of the SCM process.
TBC	Directorate: Infrastructure Services	Department: Waste Management	NKPA 1	SFA 2	Alternative energy supply: Wet Waste Anaerobic Digestion (AD) Plant	Conclusion of a contract for diverting 50% of Organic Waste and generating electricity	Number of contracts concluded for diverting 50% of Organic Waste and generating electricity by 30 June	WCO24	n/a	n/a	n/a	n/a	n/a	n/a	n/a	n/a	n/a	n/a	n/a	The feasibility study was conducted, and the project was found not to be feasible.



						PORTFOLIO INFR	ASTRUCTURESE	RVICES	: 5-YEA	R PLAN 20	22 – 2027									
			(PA	SFA					Target			Target				Pro	gress Ro	ating		Performance
IDP Ref No	Responsible Directorate	Responsible Department	National KPA	Municipal SFA	Priority	KPI Name	Description of Unit of Measurement	Ward	5-Year Ta	2022/23	2023/24	2024/25	2025/26	2026/27	2022/23	2023/24	2024/25	2025/26	2026/27	Comment
TBC	Directorate: Infrastructure Services	Department: Waste Management	NKPA 1	SFA 2	Recycling from source: Stellenbosch municipality to provide residents with bins and bags to collect and separate organic waste and recyclable material to be collected by Municipality.	Expansion of the recycling programme	Number of recycling programmes expanded by 30 June	WC024	10	2	2	2	2	2	8	e	n/a	n/a	n/a	Target will be reported on by 30 June2024. Implementation is in progress. A service provider has been appointed.
TBC	Directorate: Infrastructure Services	Department: Waste Management	NKPA 1	SFA 2	Recycling from source: Stellenbosch municipality to provide residents with bins and bags to collect and separate organic waste and recyclable material to be collected by the Municipality.	Implementation of an organic waste diversion initiative	Number of organic waste diversion initiatives implemented by 30 June	WCO24	4	n/a	1	1	1	1	n/a	=	n/a	n/a	n/a	The Tee project is in progress and will be reported on by 30 June 2024.



						PORTFOLIO INF	RASTRUCTURESER	RVICES	: 5-YEAF	R PLAN 202	22 – 2027									
			KPA	SFA					Target			Target				Pro	gress Ro	iting		Performance
IDP Ref No	Responsible Directorate	Responsible Department	National	Municipal SFA	Priority	KPI Name	Description of Unit of Measurement	Ward	5-Year Ta	2022/23	2023/24	2024/25	2025/26	2026/27	2022/23	2023/24	2024/25	2025/26	2026/27	Comment
TBC	Directorate: Infrastructure Services	Department: Water and Wastewater Services	NKPA 1	SFA 4	Pre-paid or "capped" water meters: Households are to be fitted with pre-paid water meters to reduce and prevent water wastage.	Installation of water management devices	Number of water management devices installed by 30 June	WC024	500	300	50	50	50	50	ෙ	©	n/a	n/a	n/a	The devices are being rolled out to non-paying or high-usage water customers. 175 water management devices were installed by 30 June 2023. The devices are installed when required. 100 water management devices had been installed by 28 February 2024.
TBC	Directorate: Infrastructure Services	Department: Roads, Transport and Storm Water (RTS)	NKPA 1	SFA 1	Parking areas for park-and-ride purposes to create adequate parking spaces for people working in and visiting the Stellenbosch municipal area.	Develop single- level parking areas	Number of single-level parking areas developed by 30 June	WCO24	2	n/a	n/a	2	n/a	n/a	n/a	n/a	n/a	n/a	n/a	Two single-level parking areas to be found feasible. A feasibility study is to be conducted for an additional five single-level parking areas. Designs completed. Implementation is to commence in September 2024. Implementation was rescheduled due to flood priorities.



						PORTFOLIO INFR	ASTRUCTURESER	RVICES	5-YEAR	R PLAN 202	22 – 2027									
			Α	SFA					Target			Target				Pro	gress Ra	iting		Performance
IDP Ref No	Responsible Directorate	Responsible Department	National KPA	Municipal SFA	Priority	KPI Name	Description of Unit of Measurement	Ward	5-Year Tan	2022/23	2023/24	2024/25	2025/26	2026/27	2022/23	2023/24	2024/25	2025/26	2026/27	Comment
ТВС	Directorate: Infrastructure Services	Department: Water and Wastewater Services	NKPA 1	SFA 1	Water pipelines: old water pipes are to be replaced	Spent the capital budget of water pipeline replacements	Percentage of the capital budget for the replacements of water pipelines by 30 June	WCO24	90%	90%	90%	90%	90%	90%	n/a	n/a	n/a	n/a	n/a	The target will be reported on by 30 June 2024.
TBC	Directorate: Infrastructure Services	Department: Infrastructure Planning, Development and Implementation Services	NKPA 1	SFA 4	Longlands Housing Project- Building of Top Structures	Construction of 106 subsidised top structures of the Longlands Housing Project	Number of subsidised top structures constructed by 30 June	20	106	99	n/a	n/a	n/a	n/a	©	n/a	n/a	n/a	n/a	Target achieved.
ТВС	Directorate: Infrastructure Services	Department: Infrastructure Planning, Development and Implementation Services	NKPA 1	SFA 4	Longlands Housing Project- Building of Top Structures	Construction of 38 enhanced sites in the Longlands Housing Project	Number of enhanced sites constructed by 30 June	20	38	38	n/a	n/a	n/a	n/a	©	n/a	n/a	n/a	n/a	Target achieved.
ТВС	Directorate: Infrastructure Services	Department: Infrastructure Planning, Development and Implementation Services	NKPA 1	SFA 4	Lindida GAP Housing Project – servicing 166 sites and building GAP houses.	Construction of 166 GAP houses in Lindida	Number of GAP houses constructed in Lindida by 30 June	5 and 6	166	140	26	n/a	n/a	n/a	©	©	n/a	n/a	n/a	Target achieved.
TBC	Directorate: Infrastructure Services	Department: Infrastructure Planning, Development and Implementation Services	NKPA 1	SFA 4	Servicing 178 sites in Zone O	Construction of 178 serviced sites in Zone O	Number of serviced sites constructed in Zone O by 30 June	12, 13, 14 and 15	178	n/a	n/a	50	128	n/a	n/a	n/a	n/a	n/a	n/a	The relocation of the families was not achieved. The contractor was appointed but could not activate it. Construction funding was removed from the adjustment budget. Indicator to be moved to the Section: Housing Development.



8.3.9 Portfolio: Parks, Open Spaces and Environment

Table 95: Summary Results: Mayoral Portfolio Parks, Open Spaces. Environment - IDP Deliverables 2022/23

Rating	Progress Description	2022/23	2023/24
©	Project completed	4	0
©	Project in progress.	0	1
8	Not completed / No budget available / District Function / Provincial Function	0	0
N/A	IDP Deliverable Not Yet Measured	0	0
Total IDP Deliverable	es es	4	1

Table 96: Portfolio Parks, Open Spaces and Environment: 5-Year Plan 2022 – 2027

	, , , , , , , , , , , , , , , , , , ,				Project Rating
©	Project completed.	<u> </u>	Project in progress.	8	Not completed / No budget available / District Function / Provincial Function

					PORTI	OLIO PARKS, OPI	EN SPACES AND E	NVIRO	NMENT:	5-YEAR PL	AN 2022 -	- 2027								
IDP			KPA	SFA			Description of					Target				Prog	gress Ro	iting		Performance
Ref No	Responsible Directorate	Responsible Department	National KPA	Municipal SFA	Priority	KPI Name	Unit of Measurement	Ward	5-Year Target	2022/23	2023/24	2024/25	2025/26	2026/27	2022/23	2023/24	2024/25	2025/26	2026/27	Comment
ТВС	Directorate: Community and Protection Services	Department: Community Services	NKPA 1	SFA 2	Groendal cemetery building repairs are being planned and implemented	Upgrade of the Groendal Cemeteries	Number of Groendal cemeteries upgraded by 30 June	1	n/a	n/a	n/a	n/a	n/a	n/a	n/a	n/a	n/a	n/a	n/a	There are no funds on the MTREF. The cemetery has been upgraded twice and vandalised.
ТВС	Directorate: Community and Protection Services	Department: Community Services	NKPA 1	SFA 2	Probable boundary markers / demarcation fencing and improved landscaping at Muslim cemetery Pappegaaiberg	Upgrade of the Muslim cemetery Pappegaaiberg	Number of Muslim cemeteries in Pappegaaiberg upgraded by 30 June	11	n/a	n/a	n/a	n/a	n/a	n/a	n/a	n/a	n/a	n/a	n/a	There are no funds on the MTREF.
ТВС	Directorate: Community and Protection Services	Department: Community Services	NKPA 1	SFA 2	Road repairs and resealing in cemeteries	Road repairs and resealing of cemeteries	Number of cemeteries road repairs and resealing by 30 June	WC024	n/a	n/a	n/a	n/a	n/a	n/a	n/a	n/a	n/a	n/a	n/a	There are no funds on the MTREF.



					PORT	FOLIO PARKS, OP	EN SPACES AND E	NVIRO	NMENT:	5-YEAR PL	AN 2022 -	- 2027								
IDP			KPA	ISFA			Description of					Target				Prog	gress Ro	iting		Performance
Ref No	Responsible Directorate	Responsible Department	National KPA	Municipal SFA	Priority	KPI Name	Unit of Measurement	Ward	5-Year Target	2022/23	2023/24	2024/25	2025/26	2026/27	2022/23	2023/24	2024/25	2025/26	2026/27	Comment
TBC	Directorate: Community and Protection Services	Department: Community Services	NKPA 1	SFA 2	Management Plans Finalise Jan Marais Park EMP and submit to Cape Nature to endorse before submitting to Council and the Minister for approval	Submission of a Jan Marais Park Environmental Management Plan to the Council	Number of the Jan Marais Park Environmental Management Plans submitted to the Council by 30 June	8	n/a	n/a	n/a	n/a	n/a	n/a	n/a	n/a	n/a	n/a	n/a	Linked to the EMP. The current plan is still relevant and applicable to the status of the of the Nature Reserve. The management authority provides input in the review and revision of the policy, and based on the priority list, Jan Marais is rated as a P2.
ТВС	Directorate: Community and Protection Services	Department: Community Services	NKPA 1	SFA 2	Management Plans	Submission of a draft Management plan of Ida's Valley and Botmaskop to the Municipal Manager	Number of draft Management Plans of Ida's Valley and Botmaskop submitted to the Municipal Manager by 30 June	5 and 6	1	1	n/a	n/a	n/a	n/a	©	n/a	n/a	n/a	n/a	Linked to the EMP. Target achieved.
TBC	Directorate: Community and Protection Services	Department: Community Services	NKPA 1	SFA 2	Mont Rochelle Upgrade	Completion of the Mont Rochelle entrance	Number of Mon Rochelle entrances completed by 30 June	1	1	1	n/a	n/a	n/a	n/a	©	n/a	n/a	n/a	n/a	Target achieved.
ТВС	Directorate: Community and Protection Services	Department: Community Services	NKPA 1	SFA 2	Establish Friends Groups	Establishment of a Friends Group for the Jan Marias Nature Reserve	Number of Jan Marias Friends Groups established by 30 June	WC024	1	1	n/a	n/a	n/a	n/a	©	n/a	n/a	n/a	n/a	Target achieved.



	PORTFOLIO PARKS, OPEN SPACES AND ENVIRONMENT: 5-YEAR PLAN 2022 – 2027																			
IDB			KPA I SFA			Description of			Target						Pro	gress Ro	ıting		Performance	
IDP Ref No	Responsible Directorate	Responsible Department	National	Municipal SFA	Priority	KPI Name	Unit of Measurement	Ward	5-Year Target	2022/23	2023/24	2024/25	2025/26	2026/27	2022/23	2023/24	2024/25	2025/26	2026/27	Comment
ТВС	Directorate: Community and Protection Services	Department: Community Services	NKPA 1	SFA 2	Establish Friends Groups	Submit a revised Jan Marias Friends Group MOUs to the Municipal Manager	Number of revised Jan Marias Friends Group MOUs submitted by 30 June	WCO24	1	1	n/a	n/a	n/a	n/a	©	n/a	n/a	n/a	n/a	Target achieved. Submitted to the Municipal Manager in January 2023.
ТВС	Directorate: Community and Protection Services	Department: Community Services	NKPA 1	SFA 2	Management Plans	Review of the Tree Management Policy	Number of Tree Management Policies reviewed by 30 June	WCO24	1	n/a	1	n/a	n/a	n/a	n/a	@	n/a	n/a	n/a	In progress to be completed by 30 June 2024.



8.3.10 Portfolio: Community Services

Table 97: Summary Results: Mayoral Portfolio Community Services – IDP Deliverables 2022 – 2023

Rating	Progress Description	2022/23	2023/24			
©	Project completed	8	1			
(2)	Project in progress.	0	1			
8	Not completed / No budget available / District Function / Provincial Function	0	0			
N/A	IDP Deliverable Not Yet Measured	0	2			
Total IDP Deliverable	otal IDP Deliverables					

Table 98: Portfolio Community Services: 5-Year Plan 2022 – 2027

	wie von Temene Community Control of Teach Teach Control										
	Project Rating										
©	Project completed.	<u>\(\text{\tin}\text{\tetx{\text{\tetx{\text{\text{\texi}\text{\text{\texi}\text{\text{\text{\text{\ti}\tint{\text{\text{\text{\text{\texi}\tint{\ti}}}}\tinttitex{\text{\text{\text{\text{\text{\ti}}}}}}}}}}}}}}}}}}}}}}}}}}}}}}}}}</u>	Project in progress.	8	Not completed / No budget available / District Function / Provincial Function						

						PORTFOLIO C	OMMUNITY SERVI	CES: 5	-YEAR PL	.AN 2022 -	- 2027									
IDB			KPA	ISFA			Description of					Target				Pro	gress Ra	iting		Performance
IDP Ref No	Responsible Directorate	Responsible Department	National	Municipal SFA	Priority	KPI Name	Unit of Measurement	Unit of 💆	Ward 5- Year Target	2022/23	2023/24	2024/25	2025/26	2026/27	2022/23	2023/24	2024/25	2025/26	2026/27	Comment
ТВС	Directorate: Community and Protection Services	Department: Community Development	NKPA 5	SFA 5	Reporting on progress made with the implementation of the policy and policy objectives to MM and Council	Submit Universal Access progress reports to the MayCo	Number of Universal Access progress reports submitted to the MayCo by 30 June	WCO24	5	1	1	1	1	1	©	n/a	n/a	n/a	n/a	Target will be reported on by 30 June 2024.
ТВС	Directorate: Community and Protection Services	Department: Community Development	NKPA 5	SFA 5	Training different departments on the requirements of UA and how to implement the theory in context:	Conduct inter- departmental Universal Access training	Number of inter- departmental Universal Access training conducted by 30 June	WCO24	6	6	n/a	n/a	n/a	n/a	©	n/a	n/a	n/a	n/a	Target achieved.
TBC	Directorate: Community and Protection Services	Department: Community Development	NKPA 5	SFA 5	Develop a GIS map of all DPOs (Disability Persons Organisations)	Submission of completed GIS map of all DPOs to the MayCo	Number of completed GIS maps of all DPOs submitted to the MayCo by 30 June	WCO24	5	1	1	1	1	1	©	n/a	n/a	n/a	n/a	Target will be reported on by 30 June 2024.



						PORTFOLIO C	OMMUNITY SERV	ICES: 5	-YEAR PL	.AN 2022 -	- 2027									
			KPA	SFA								Target				Pro	gress Ro	ıting		Performance
IDP Ref No	Responsible Directorate	Responsible Department	National	Municipal SFA	Priority	KPI Name	Description of Unit of Measurement	Ward	5-Year Target	2022/23	2023/24	2024/25	2025/26	2026/27	2022/23	2023/24	2024/25	2025/26	2026/27	Comment
TBC	Directorate: Community and Protection Services	Department: Community Development	NKPA 5	SFA 5	GIS mapping and plotting of ECDs and their registration status	Updating of ECD facilities per ward on the Geographic Information System (GIS)	Number of ECD facilities per ward updated on the GIS, measured monthly	WCO24	600	120	120	120	120	120	©	=	n/a	n/a	n/a	128 updates completed by 30 June 2023. 60 updates were completed by 28 February 2024.
TBC	Directorate: Community and Protection Services	Department: Community Development	NKPA 5	SFA 5	SOP development: Stellenbosch ECD registration process – develop information leaflet	Develop an SOP for the registration of ECD Centres	Number of SOPs developed for the registration of ECD Centres 28 February	WC024	1	1	n/a	n/a	n/a	n/a	©	n/a	n/a	n/a	n/a	Linked to the Mayoral Outcome. Target achieved in March 2023.
TBC	Directorate: Community and Protection Services	Department: Community Development	NKPA 5	SFA 5	ECD Policy Review	Submission of the reviewed ECD Policy to the MayCo	Number of reviewed ECD policies submitted to the MayCo by 31 March	WCO24	1	n/a	n/a	1	n/a	n/a	n/a	n/a	n/a	n/a	n/a	The policy requires a review every 5 years.
TBC	Directorate: Community and Protection Services	Department: Community Development	NKPA 5	SFA 5	First Aid Training	Facilitation of First Aid Training for all Early Childhood Development Practitioners	Number of First Aid Training facilitated to all Early Childhood Development Practitioners by 30 June	WC024	6	2	1	1	1	1	©	©	n/a	n/a	n/a	2 completed by 30 June 2023. 2 completed by 28 February 2024.
TBC	Directorate: Community and Protection Services	Department: Community Development	NKPA 5	SFA 5	Health and Safety Training (COVID-19 readiness)	Facilitation of Health and Safety Training sessions	Number of Health and Safety training workshops facilitated by 30 June	WC024	3	1	n/a	1	n/a	1	©	n/a	n/a	n/a	n/a	Target achieved.
ТВС	Directorate: Community and Protection Services	Department: Community Development	NKPA 5	SFA 5	Establish Child Protection Forum in collaboration with NGOs	Establishment of Child Protection Forum	Number of Child Protection Forums established by 31 May	WC024	1	1	n/a	n/a	n/a	n/a	©	n/a	n/a	n/a	n/a	Target achieved.



CHAPTER 9: Public Interest and Expression of Needs

9.1 Community Participation

Chapter 4 of the Local Government: Municipal Systems Act, 2000 (Act No. 32 of 2000) (MSA) requires municipalities to create a culture of community participation. According to Section 16(1)(a)(i) of the MSA, "A municipality must develop a culture of municipal governance that complements formal representative government with a system of participatory governance and must, for this purpose, encourage and create conditions for the local community to participate in the affairs of the municipality, including in the preparation, implementation, and review of its integrated development plan in terms of Chapter 5". It is therefore essential to have effective public participation structures in place.

The SDF, IDP, Budget, and sector plans, as well as major municipal policies, by-laws, and decisions, should be engaged to ensure that they are designed and implemented for and with the community. This also adds to the credibility of the needs reflected in the IDP, the Budget calculated to address these needs, and the SDBIP drafted to implement programmes and projects that reflect the communities' needs.

The growing trend of mature and constructive discussions from the public, the level of complexity, and the investment made in understanding the municipality's business are encouraging. The direct participation and involvement of the ward councillors, communities, and stakeholders in the identification of ward-based priorities and their involvement in the public participation process have added great value to the maturity and quality of the discussions between the public and the municipality. Ward councillors are a critical link in connecting the municipality with the public. As members of the Council and recipients of all the decisions taken by the Council, it positions Councillors strategically to ensure that the municipality not only understands the needs of the community better but also to provide the public with honest and accurate feedback on the municipality's initiatives. These endeavours are supported by well-functioning ward committees. Councillors are, however, encouraged to always adhere to the code of ethics for councillors and to always act with the utmost integrity and accountability towards their constituents and the municipality, as this is the only way in which to form a responsible local government.

Public participation takes place through various means and platforms and is often tailored to suit a specific audience or community. Importantly, communities from different socio-economic backgrounds use different platforms to communicate. It is important to cater for all scenarios and to utilise all available platforms to their optimum potential, given that a certain degree of apathy exists in certain communities.

The maturity level that the public participation process has achieved during the COVID-19 pandemic has reached new heights for both the community members and the administration. Further feedback will be provided on the comments captured in written submissions made via the various platforms created for public participation. To ensure that the public participation process is a two-way process, all comments have been carefully considered and discussed with internal departments.



9.2 Public Participation in the drafting of the 2nd Review of the 5th Generation IDP 2022 – 2027

Stellenbosch Municipality implemented a IDP Open Days from 04 September - 04 October 2023 during the analysis phase to determine the needs of the community in developing the 2^{nd} Review of the 5^{th} Generation IDP 2022 – 2027.

A notice was published in the local newspaper and on the municipal website to announce the start of the public participation process for the development of the 2nd Review of the 5th Generation IDP 2022 – 2027. At the start of the process, a link to an **electronic submission form** was made available on the municipal website, the Stellenbosch Citizen App, and broadcast via WhatsApp, Facebook, and email. Have Your Say forms were made available at the ward office, municipal libraries, and satellite offices.

Members of the community and other interested and affected parties were encouraged to attend the IDP Open Days for their ward / area. The IDP public participation Open Days severed as a one-stop municipal desk for the community to get information on municipal services and to have a one-on-one discussion with municipal departments of their choice to raise their community needs and ask questions. Community members were encouraged to visit any of the IDP Public Participation Open Days at the various specified venues. The concept of the open days was more of a decentralised meeting at the various service desks that were set – up per directorate. The IDP Open Days were implemented per area; for example, Wards 1 and 2 were clustered as one (1) area. No registration of indigent customers, housing demand, or unemployment databases was done on the open days, but information on these services was shared with communities at the service desk.

Figure 49: Communication Platforms

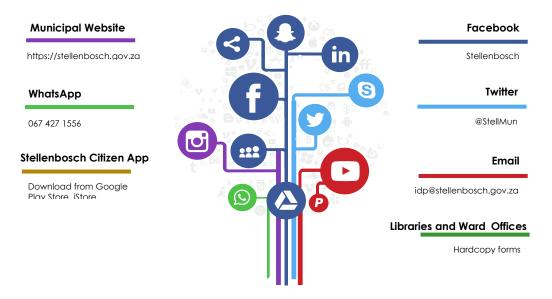


Table 99: IDP Public Participation Open Days Schedule – September 2023

					Transpo	rt Plan	
Date	Time	Wards	Ward Councillor/s	Venue	Pick-Up Point	1 st Trip Pick–Up Time	2 nd Trip Pick-Up Time
					Bo-Hoek Farm Gate	15:00	17:30
	15:30	1 and 2	Cllr Reginald Pheiffer Cllr Wilhelmina	Groendal Community Hall	Franschhoek Town Hall	15:15	17:45
Tuesday,	19:30		Petersen	(Franschhoek)	Bosbou (La Motte Hall)	15:20	17:55
12 Sept 2023	15:30			Kylemore	Lanquedoc Klip Church	14:30	17:15
	19:30	3 and 4	Cllr Charles Manuel Cllr Ralphton Adams	Community Hall (Kylemore)	Meerlust Community Hall	14:45	17:25
	17.50				Wemmershoek Community Hall	14:50	17:35



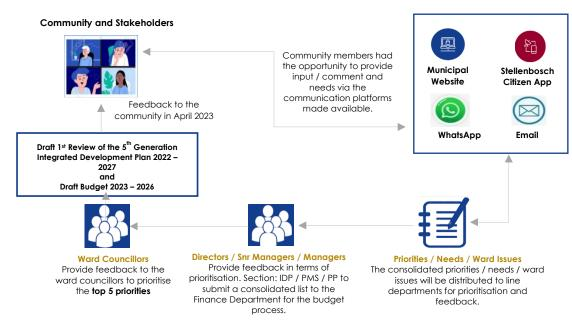
						Transpor	Transport Plan					
15:00 7, 8, 9, 11, 22 Cili Annemoriale Ferns Cili Codi You MyX and 23 Cili Codi You MyX and 23 Cili Lovando Nicemba Stellenthosch Town Hall (Pen Street)	Date	Time	Wards	Ward Councillor/s	Venue		1 st Trip Pick–Up	Pick-Up				
15:30 2, 8, 9, 11, 22 29:30 2, 8, 9, 11, 22 29:30 20 and 23 23 and 24 and						Maasdorp Entrance	15:00	17:45				
15:20 17:3						Pniël Municipal Office	15:15	17:55				
Name		-		Cllr Carli Van Wyk Cllr Zelda Dalling Cllr Johannie Serdyn Cllr Esther Groenewald	Town Hall	No Transport						
Mandady 17:30 18:30 17:30 18:30 17:30 18:30 17:30 18:30 17:30 18:30 17:30 18:30 17:30 18:30 17:30 18:30 17:30 18:30 17:30 18:30 17:30 18:30 17:30 18:30 17:30 18:30 17:30 18:30 17:30 18:30 17:30 18:30 17						Fisher Road / Groenland	14:20	17:20				
Name Part							14:30	17:30				
Thursday						Bellevue Entrance	14:40	17:40				
New Horizon Community Holl 15:00 17:15 18:00 17:15							14:50	17:45				
Name						Koelenhof Railway Station	14:20	17:15				
15-30							14:30	17:15				
15:30 19:3					Koelenhof Farm (Clubhouse)		14:40	17:25				
19:30 Cilir James Williams Centre (Riapmuts) De Clapmuts Entrance 14:45 17:40 17:45 17		15:30	18 and 19		Multipurpose	,	14:40	17:35				
Thursday, 14 Sept 2023 17.30 20 and 21 20 and 2		19:30		Clir James Williams		De Clapmuts Entrance	14:45	17:40				
Muldersylei Station (by the shop) 17:50 18:00						• .	14:50	17:45				
Thursday, 14 Sept 2023						Muldersvlei Station (by the	15:00	17:50				
Thursday, 14 Sept 2023												
Thursday, 14 Sept 2023 Thursday, 14 Sept 2023 Thursday, 16 Sept 2023 Thursday, 17:30 20:30 Thursday, 16 Sept 2023 Thursday, 17:30 20:30 Thursday, 17:30 20:30 Thursday, 17:30 20:30 Thursday, 18 Sept 2023 Thursday, 18 Sept 2023 Thursday, 17:30 20:30 Thursday, 17:30 20:30 Thursday, 18 Sept 2023 Thursday, 18 Sept 2023 Thursday, 17:30 20:30 Thursday, 17:30 20:30 Thursday, 18 Sept 2023 Thursday, 17:30 20:30 Thursday, 17:30 20:30 Thursday, 17:30 20:30 Thursday, 18 Sept 2023 Thursday, 17:30 20:30 Thursday, 17:30 20:30 Thursday, 18 Sept 2023 Thursday, 17:30 20:30 Thursday, 17:30 20:30 Thursday, 18:30 20:30 Thursday, 18 Sept 2023 Thursday, 18:30 Thurs												
Thursday, 14 Sept 2023 Thursday, 14 Sept 2023 Thursday, 16 Sept 2023 Thursday, 17:30 20:30 Thursday, 16 Sept 2023 Thursday, 17:30 20:30 Thursday, 17:30 20:30 Thursday, 18 Sept 2023 Thursday, 18 Sept 2023 Thursday, 17:30 20:30 Thursday, 18 Sept 2023 Thursday, 17:30 20:30 Thursday, 17:30 20:30 20:30 Thursday, 17:30 20:30 20:30 Thursday, 17:30 20:30 20:30 20:30 20:30 20:30 20:30 20:30 20:30 20:30 20:30 20:30 20:30 20:30 20:30 2												
Thursday, 14 Sept 2023 17:30						Chickwick / De Trekka						
17:30						De Novo Community Hall	15:00	18:00				
17:30						Kayamandi Taxi Rank	16:30	18:00				
17:30							16:45	18:05				
17:30						, ,	16:55	18:10				
17:30				Cllr Avanda Tomose		Kayamandi Clinic	17:05	18:20				
Thursday, 14 Sept 2023 Thursday, 16 Sept 2023 Thursday, 17 Sept 2023 Thursday, 17 Sept 2023 Thursday, 17 Sept 2023 Thursd		17:30 -		Cllr Mary Nkopane		Legacy Centre / Hall	17:10	18:25				
Thursday, 14 Sept 2023 Luyolo Playpark 16:55 18:10		20:30	ana 15		(Kayamandi)	(next to Majola Panel	16:30	18:00				
17:30						Siyanqoba Creché	16:45	18:05				
17:30	•					Luyolo Playpark	16:55	18:10				
17:30	14 Sept 2023					Kayamandi Primary School	17:05	18:15				
17:30							16:00	17:50				
17:30							16:10	18:00				
20:30 20 and 21 Clir Mynard Slabbert Hall (Jamestown) Lynedoch Garage 16:30 18:20		17:30		Clir locanh loca		(De Wijnlanden Traffic	16:25	18:10				
Clir Roy Van Rooyen St Ida's Primary School Hall Sopolar		- 20:30	20 and 21		Hall	· ·	16:30	18:20				
Monday, 18:20 17:30		_5.50			(Jamestown)	,						
Monday, 17:30 Cllr Roy Van Rooyen St Ida's Primary School Hall Cape Nature) 18 Sept 2023 Cllr Nateshia School Hall (Idala Valley)						Eikendal Farm Gate	16:15	18:10				
Monday, 17:30 Cllr Roy Van Rooyen St Ida's Primary School Hall Cape Nature) 18 Sept 2023 Cllr Nateshia School Hall (Idala Vallar)						Mooiberge Farm Stall						
18 Sept 2023 2020 Maambring (Idala Vallay)		17:30	5 and 6			Jonkershoek (Bosdorp and	16:30	17:30				
	18 Sept 2023	20:30		Rustenburg Farm Gate	17:00	18:00						



					Transpor	t Plan	
Date	Time	Wards	Ward Councillor/s	Venue	Pick-Up Point	1st Trip Pick–Up Time	2 nd Trip Pick-Up Time
					Hydro - Gate	17:15	18:15
					Kanonkop (at the second entry delivery point)	17:00	18:00
					Groenhof (Infront of the big trees)	17:05	18: 05
					Remhoogte (Opposite Remhoogte in front of the gate)	17:10	18: 10
					Timberlea / Blue Jay (at the gate)	17:15	18: 15
					Nietvoorbij (at the gate)	17:20	18:20
					Curry Street (before the North-End Street Stop Sign)	15:00	17:40
					Corner of Last Street and Bergstedt Street	15:10	17: 45
				Corner of Bergstedt Street and Chipptendale Street	15:20	17:50	
					Stellita Park Stairs	15:00	17:30
		10, 16, 17	Rhode Road Flats	Rhode Road Flats	15:10	17:35	
	15:30	and 19	Cllr Rozette Du Toit		Kloof / Long Street Flats	15:15	17:40
	_	(Smartietown	Cllr Elsabe Vermeulen Cllr Peter Johnson	Eike Hall (Cloetesville)	Smartie Town Bus Stop	15:15	17:30
	19:30	and Weltevrede 1 and 2)	Cllr James Williams	(8.88.88767	Weltevrede 1 (Entrance in Long Street)	15:20	17:45
					Weltevrede 2 Entrance	15:25	17:50
					Ward 10 Office (Lap flats)	15:00	17:30
					AF Louw Primary School	15:10	17:35
					Tennantville - Noble Street (Noble Park)	15:20	17:40
					Baksteenhuis, Long Street (South, Tennantville)	15:25	17:45

The electronic and verbal submissions made available on the various platforms created for public participation followed the process below:

Figure 50: Process Flow for electronic and verbal submissions





0

Whatsapp

9.3 **Public Participation Statistics: September 2023**

Graph 40: Total number of individual submissions per platform (Sept 2023)

19

Have Your Sav

The graphs below indicate the number of individual line-item submissions received on the various communication platforms.

1200 984 1000 800

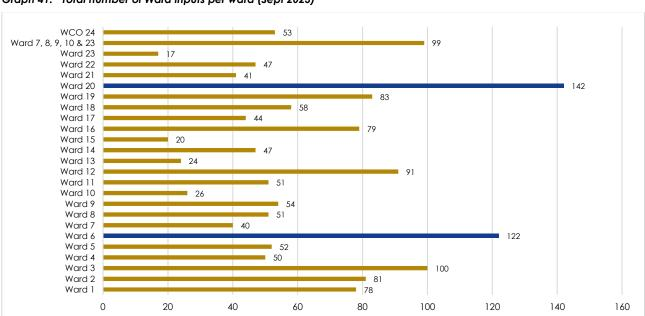
600 388 400 200

As noted from the graph above, the electronic form, which was made available on the municipal website, and input recorded in the IDP Open Day minutes were the most popular platforms used by the community and stakeholders to submit their needs and priorities in September 2023. A total of 984 individual line items were recorded during the IDP Open Days in September 2023, with the electronic form on the municipal website as the second most popular platform with 388 individual line-item submissions recorded.

Minutes / IDP Open Day

Municipal Website

The graph (dark blue) below indicates that Ward 06 and Ward 20 have the highest number of line items / inputs per ward received and captured during the public participation period for September 2023.



Graph 41: Total number of Ward inputs per ward (Sept 2023)

125

Email

0



9.4 Summary of Needs and Priorities

The graphs below present a summary of the key priorities and needs raised by communities during the public participation period in September 2023. It is evident from both graphs that the top 5 priorities identified for WCO24 by community members are listed below:

- 1. Roads, Transport and Stormwater;
- 2. Safety and Security;
- 3. Recreation and Sport;
- 4. Electrical Services; and
- 5. Housing Administration.

Graph 42: Number of community inputs per priority area in Sept 2023

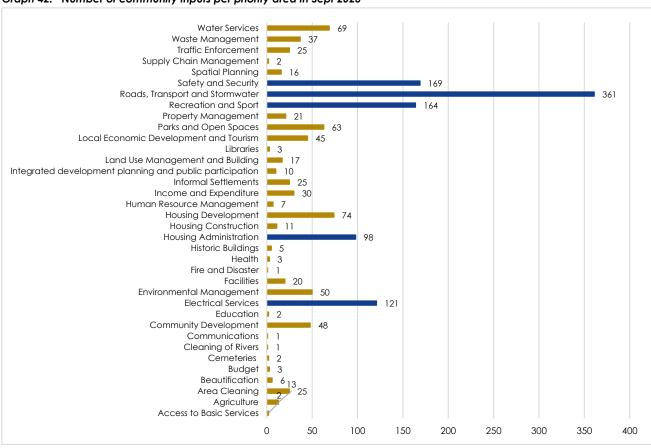


Table 100: Number of Attendees disaggregated by Gender, September 2023

Wards	Area	September 2023								
waras	Ared	Male	Female	Unspecified	Total Attendees					
12, 13, 14 and 15	Kayamandi	47	44	4	95					
5 and 6	Ida's Valley	21	19	2	42					
1 and 2	Franschhoek	19	25	1	45					
7, 8, 9, 10, 11, 22 and 23	Stellenbosch CBD	13	16	0	29					
18 and 19	Klapmuts, De Novo, Vaaldraai, Elsenburg and surrounding farms	17	21	1	39					



Warrala	A 11 11	September 2023									
Wards	Area	Male	Female	Unspecified	Total Attendees						
3 and 4	Kylemore, Pniël, Wemmershoek, Lanquedoc, Maasdorp and Meerlust	31	31	0	62						
20 and 21	Vlottenburg, Raithby, and Jamestown	9	15	0	24						
16, 17 and 19	Cloetesville (including Smartie Town and Weltevrede 1 and 2)	10	18	0	28						
Total		167	189	8	364						

The table below indicates which priority areas were raised in the different wards:

Table 101: Priority areas per Ward

Community Need / Priority	Wards (September 2023)
Access to Basic Services	20 and 21
Agriculture	1, 18, 19, 20, 21 and WCO24
Area Cleaning	1, 2, 3, 4, 5, 6, 9, 10, 12, 14, 16, 17, 18, 19, 20 and 21
Beautification	2, 8, 9 and 20
Budget	21
Cemeteries	4 and 18
Cleaning of Rivers	20
Communications	3
Community Development	1, 2, 3, 5, 6, 8, 9, 12, 14, 16, 17, 18, 20 23, and WCO24
Education	1 and 8
Access to Basic Services	20 and 21
Agriculture	1, 18, 19, 20, 21 and WCO24
Area Cleaning	1, 2, 3, 4, 5, 6, 9, 10, 12, 14, 16, 17, 18, 19, 20 and 21
Beautification	2, 8, 9 and 20
Budget	21
Cemeteries	4 and 18
Cleaning of Rivers	20
Communications	3
Community Development	1, 2, 3, 5, 6, 8, 9, 12, 14, 16, 17, 18, 20 23, and WCO24
Education	1 and 8
Electrical Services	1, 2, 3, 4, 5, 6, 7, 8, 9, 10, 11, 12, 13, 14, 15, 16, 17, 18, 19, 20, 21, 22, 23 and WCO24
Environmental Management	5, 6, 8, 9, 11, 13, 14, 16, 17, 18, 19, 20 and 22
Facilities	1, 2, 3, 4, 5, 14, 18, 20 and 21
Fire and Disaster	12
Health	12 and 20
Historic Buildings	6 and 9
Housing Administration	1, 2, 3, 4, 5, 6, 12, 13, 14, 15, 16, 17, 18, 19, 20 and 21
Housing Construction	6, 12, 13, 14, 16, 18, 19 and 20
Housing Development	1, 2, 4, 5, 6, 9, 11, 12, 13, 14, 15, 16, 17, 18, 19, 20, 21 and WCO24
Human Resource Management	12, 13, 14, 15, 18 and 21
Income and Expenditure	1, 3, 4, 5, 6, 7, 12, 16, 18, 21 and 22
Informal Settlements	1, 2, 3, 5, 6, 12, 13, 14, 15, and WCO24
Integrated development planning and public participation	16, 19 and WCO24
Land Use Management and Building	1, 2, 5, 6, 7, 8, 12, 18, 21 and 22
Libraries	2 and 6



Community Need / Priority	Wards (September 2023)
Local Economic Development and Tourism	1, 2, 5, 6, 12, 13, 14, 15, 16, 18, 20, 21, 23 and WCO24
Parks and Open Spaces	1, 2, 3, 4, 5, 6, 10, 11, 12, 16, 17, 18, 19 and 20
Property Management	1, 2, 3, 8, 16, 19, 20, 21, 22 and 23
Recreation and Sport	1, 2, 3, 4, 6, 8, 11, 14, 16, 17, 18, 19, 20, 21 and WCO24
Roads, Transport and Stormwater	1, 2, 3, 4, 5, 6, 7, 8, 9, 10, 11, 12, 13, 14, 15, 16, 17, 18, 19, 20, 21, 22, 23 and WCO24
Safety and Security	1, 2, 3, 4, 5, 6, 7, 8, 9, 10, 11, 12, 13, 15, 16, 17, 18, 19, 20, 21, 22, 23 and WCO24
Spatial Planning	1, 3, 5, 8, 16, 17, 18, 20, 21, 22 and WCO24
Supply Chain Management	14 and 15
Traffic Enforcement	7, 8, 9, 10, 11, 20, 23 and WCO24
Waste Management	6, 9, 11, 12, 14, 16, 20, 21, 22 and 23
Water Services	1, 2, 3, 4, 5, 6, 7, 8, 9, 11, 12, 14, 18, 19, 20, 22 and WCO24



9.5 Ward Priorities

Emanating from community needs and inputs, the following **key priorities per ward** were identified by the ward councillor for the period 2022 – 2027. During the annual IDP review, these key priorities may be reviewed and reprioritised.

Ward 1: Cllr. Reginald Pheiffer

9.5.1 Ward Priorities: Ward 1

Table 102: Ward 1 – Ward Priorities

Table 102. Wald 1 - Wald 1 Hollines												
Project Rating												
©	Project completed.	(4)	Project in progress.	8	Not completed / No budget available / District Function / Provincial Function							

					WARD PRIORITIES	S: WARD 1												
IDP Ref No	Ward Priority	Description of Ward Priority	Key Performance Deliverables (KPI)	Unit of Measurement	Linkage to Directorate	Linkage to Department	(National / Provincial / District	Deliverable Target				Performance Rating					Departmental Comment	
								2022/23	2023/24	2024/25	2025/26	2026/27	2022/23	2023/24	2024/25	2025/26	2026/27	Departmental Comment
TBC	Priority 1: Housing	Provision of mixed- development housing projects in the greater Franschhoek Valley Area	Obtaining development rights for mixed- use development for the La Motte housing project	Percentage of the La Motte Capital Budget actually spent by 30 June	Planning and Economic Development	Integrated Human Development	Local	n/a	n/a	90%	90%	90%	n/a	n/a	n/a	n/a	n/a	The La Motte mixed-use housing development will provide a variety of housing opportunities / typologies for different income categories in the Franschhoek Valley that qualify for a housing subsidy. A task team consisting of a representative from the NDoPW&I, Public Works regional office Western Cape, Stellenbosch Municipality, and HDA specifically to deal with properties within the WC024 belonging to the NDoPW&I has been established. After a power of attorney is obtained, the project may continue.



					WARD PRIORITIE	S: WARD 1												
IDP							ol / District		Deliv	erable T	arget			Perfor	mance	Rating		Departmental Comment
Ref No	Ward Priority	Description of Ward Priority	Key Performance Deliverables (KPI)	Unit of Measurement	Linkage to Directorate	Linkage to Department	(National Provincial /	2022/23	2023/24	2024/25	2025/26	2026/27	2022/23	2023/24	2024/25	2025/26	2026/27	Departmental Comment
		Complete the housing project on the vacant plots near Dalubuhle Primary. The infrastructure of the plots, near Dalubuhle Primary School, has been severally vandalised	An investigation needs to be conducted by a competent engineer to determine the exact cost of reinstall the damaged services	Not Applicable	Planning and Economic Development	Integrated Human Development	Local	n/a	n/a	n/a	n/a	n/a	n/a	8	n/a	n/a	n/a	Currently, no funds are available for such an investigation, which should be included in the municipality's budgetary cycle.
		Repair damaged infrastructure caused by the 2023 Floods in the Ward	Repair and reinstatement of riverbanks and walkways	Not Applicable	Infrastructure Services	Roads, Transport and Storm Water (RTS)	Local	n/a	n/a	n/a	n/a	n/a	n/a	n/a	n/a	n/a	n/a	Riverbanks reinstatement is partly complete. The reinstatement is to be completed by 31 March 2024. Repairs to walkways are to be completed by 31 March 2024.
ТВС	Priority 2: Infrastructure Services	Repainting of road markings in Ward 1	Painting of road marks in Ward 1	Percentage of road marks painted in Ward 1	Infrastructure Services	Roads, Transport and Storm Water (RTS)	Local	n/a	n/a	n/a	n/a	n/a	n/a	n/a	n/a	n/a	n/a	The next road marking is scheduled for March 2024.
		Develop traffic calming measures at Uitkyk Street and Main Road intersection, Franschhoek (e.g. Raised Intersection or 4- way stop)	Conduct an assessment on the feasibility to develop traffic calming measures at the Uitkyk Street and Main Road intersection	Number of assessments conducted by 30 September	Infrastructure Services	Roads, Transport and Storm Water (RTS)	Local	n/a	n/a	1	n/a	The department will assess and present the proposal by September 2024.						



					WARD PRIORITIE	S: WARD 1												
IDP							ol / District		Deliv	erable T	arget			Perfor	mance	Rating		Departmental Comment
Ref No	Ward Priority	Description of Ward Priority	Key Performance Deliverables (KPI)	Unit of Measurement	Linkage to Directorate	Linkage to Department	(Nationa Provincial	2022/23	2023/24	2024/25	2025/26	2026/27	2022/23	2023/24	2024/25	2025/26	2026/27	Departmental Comment
		Removal of the decommissioned ablution facility in Klein Mooiwater Informal Settlement	Conduct an investigation on the removal of the decommissioned ablution facility in Klein Mooiwater Informal Settlement	Number of investigations conducted on the investigation on removal of the decommissioned ablution facility in Klein Mooiwater Informal Settlement by 30 April	Planning and Economic Development	Integrated Human Settlements	Local	n/a	n/a	1	n/a	An investigation into this matter is currently underway. The Section: Informal Settlements will provide feedback during the public participation process in April 2024.						
		Repair paving / sidewalks in Franschhoek Town	Repair paving / sidewalks in Franschhoek CBD	Not Applicable	Infrastructure Services	Roads, Transport and Storm Water (RTS)	Local	n/a	n/a	n/a	n/a	n/a	n/a	n/a	n/a	n/a	n/a	This project is scheduled for implementation from February to April 2024.
		Construction of the Franschhoek Taxi Rank across the Franschhoek Wine Tram Terminal (PRASA Property) in consultation with the local taxi association	Held a consultation meeting with relevant stakeholders	Number of consultation meetings held with relevant stakeholders by 31 March	Infrastructure Services	Roads, Transport and Storm Water (RTS)	Local	n/a	1	n/a	n/a	n/a	n/a	n/a	n/a	n/a	n/a	The municipality needs to investigate more suitable / alternative land in the CBD. There is an existing lease between the Wine Tram and PRASA for the land.
		Provide space for collection and processing of recyclable waste at the Fabriek Street Waste Drop-off site	Investigate a suitable location for the processing of recyclable waste in Franschhoek	Number of investigations conducted for a suitable location for the processing of recyclable waste in Franschhoek by 30 June	Infrastructure Services	Waste Management	Local	n/a	n/a	1	n/a	An appointed consultant conducted an investigation. The site identified was damaged during the September 2023 floods. An alternative site needs to be identified.						



					WARD PRIORITIES	S: WARD 1												
IDP							ol / District		Deliv	erable T	arget			Perfor	mance	Rating		Departmental Comment
Ref No	Ward Priority	Description of Ward Priority	Key Performance Deliverables (KPI)	Unit of Measurement	Linkage to Directorate	Linkage to Department	(Nationd Provincial /	2022/23	2023/24	2024/25	2025/26	2026/27	2022/23	2023/24	2024/25	2025/26	2026/27	Departmental Comment
		Establish a permit system for businesses in Franschhoek that transport extra waste of households to the Fabriek Street Waste Drop-off site.	According to the municipal bylaw outside service providers are not allowed to pick up refuse from private homes	Not Applicable	Infrastructure Services	Waste Management	Local	n/a	n/a	n/a	n/a	n/a	n/a	n/a	n/a	n/a	n/a	The municipal by-law does not allow external service providers to collect household refuse from residential properties. This is a municipal function.
		Street names to be installed in the new housing section in Mooiwater: Sunflower Street, Jacaranda Street, Orchid Street, Lavender Street, Aloe Street, Fennel Street, Bellflower Street, Cypress Street, Barberry Street, Fern Street and Everlasting Street	Installation of street name kerbs	Number of street name kerbs installed by 30 June	Infrastructure Services	Roads, Transport and Storm Water (RTS)	Local	11	n/a	n/a	n/a	n/a	n/a	n/a	n/a	n/a	n/a	The project is complete.
		Formalising the parking lot in front of the Franschhoek Bowling Club on Lambrecht Street	Complete concept designs for the improvement of the parking area on Lambrecht Street	Number of concept designs completed for the improvement of the parking area in Lambrecht Street by 30 June	Infrastructure Services	Roads, Transport and Storm Water (RTS)	Provincial	n/a	n/a	n/a	n/a	n/a	n/a	n/a	n/a	n/a	n/a	The proposed parking is part of a provincial road reserve and cannot be formalised. The municipality will maintain and keep it in good functional condition.



					WARD PRIORITIE	S: WARD 1												
IDP							nal / / District		Deliv	erable To	arget			Perfor	mance	Rating		Departmental Comment
Ref No	Ward Priority	Description of Ward Priority	Key Performance Deliverables (KPI)	Unit of Measurement	Linkage to Directorate	Linkage to Department	(Nations Provincial /	2022/23	2023/24	2024/25	2025/26	2026/27	2022/23	2023/24	2024/25	2025/26	2026/27	Departmental Comment
		Establishment of a parking area at the back of Franschhoek Town Hall / Franschhoek Municipal Offices for use of the public	Complete concept design for the parking areas at the back of the Franschhoek Town Hall	Number of concept designs completed for the parking areas at the back of the Franschhoek Town Hall by 30 June	Infrastructure Services	Roads, Transport and Storm Water (RTS)	Local	n/a	n/a	1	n/a	n/a	n/a	n/a	n/a	n/a	n/a	Designs for the parking area are currently being reviewed. The area directly behind Town Hall needs to be left as is for now. A landscaped municipal parking area on the corner of Dirkie Uys and La Rochelle Street is to be developed.
		Upgrade and / or establish sidewalks in Reservoir Street specific, and frequently utilised residential routes in Franschhoek Town	The project is completed	The project is completed.	Infrastructure Services	Roads, Transport and Storm Water (RTS)	Local	1	n/a	n/a	n/a	n/a	©	n/a	n/a	n/a	n/a	The construction of sidewalks on Reservoir Street is complete.
		Construction and upgrading of sidewalks in Mooiwater, Groendal (Accessible for persons with disabilities)	Complete concept designs for sidewalks in Mooiwater, Groendal	Number of concept designs completed for sidewalks in Mooiwater, Groendal by 30 June	Infrastructure Services	Roads, Transport and Storm Water (RTS)	Local	n/a	1	n/a	n/a	n/a	n/a	n/a	n/a	n/a	n/a	A progress report is to be provided during the September 2024 public participation process.
		Establish a Landscaped Municipal Parking area on the corner of Dirkie Uys- and La Rochelle Street	Compile designs for the parking areas on the corner of Dirkie Uys- and La Rochelle Street	Number of designs compiled for the parking areas at the corner of Dirkie Uys- and La Rochelle Street by 30 June	Infrastructure Services	Roads, Transport and Storm Water (RTS)	Local	n/a	1	n/a	n/a	n/a	n/a	n/a	n/a	n/a	n/a	Implementation of the project is scheduled between March and 30 June 2024.



					WARD PRIORITIE	S: WARD 1												
							/ istrict		Deliv	erable To	arget			Perfor	mance	Rating		
IDP Ref No	Ward Priority	Description of Ward Priority	Key Performance Deliverables (KPI)	Unit of Measurement	Linkage to Directorate	Linkage to Department	(National) Provincial / Di	2022/23	2023/24	2024/25	2025/26	2026/27	2022/23	2023/24	2024/25	2025/26	2026/27	Departmental Comment
		Removal of the parking bays on the west side of Hugenote Street between Berg and De La Rey Street and widening the sidewalks	The municipality could consider the request in the outer years after the implementation of the current strategy (2025-27 financial year)	Not Applicable	Infrastructure Services	Roads, Transport and Storm Water (RTS)	Local	n/a	n/a	n/a	n/a	n/a	n/a	n/a	n/a	n/a	n/a	The ward priority could be considered in the 2025–2027 MTREF period.
		Closure of the southeast side of Church Street and conversion of the existing road into a public amenity area	Complete concept designs for the improvement of Church Street	Number of concept designs completed for the improvements of Church Street by 30 June	Infrastructure Services	Roads, Transport and Storm Water (RTS)	Local	n/a	1	n/a	n/a	n/a	n/a	n/a	n/a	n/a	n/a	Designs for the improvement of Church Street are currently being reviewed.
		Construction of traffic calming measures and resurfacing of Reservoir Street	Construct a raised intersection at Reservoir Street and AgriMark	Number of raised intersections constructed at Reservoir Street and AgriMark by 28 February	Infrastructure Services	Roads, Transport and Storm Water (RTS)	Local	1	n/a	n/a	n/a	n/a	©	n/a	n/a	n/a	n/a	Completed.
		Construct traffic calming measures and resurface Reservoir Street	Construct a raised pedestrian crossing at Reservoir Street	Number of raised pedestrian crossings construct red at Reservoir Street by 28 February	Infrastructure Services	Roads, Transport and Storm Water (RTS)	Local	1	n/a	n/a	n/a	n/a	©	n/a	n/a	n/a	n/a	Completed.
		Construction of a raised pedestrian crossing on Akademie Street across the Hospice	Conduct an assessment to determine the feasibility of a raised pedestrian crossing on Akademie Street	Number of assessments conducted to determine the feasibility of a raised pedestrian crossing in Akademie Street by 31 December	Infrastructure Services	Roads, Transport and Storm Water (RTS)	Local	n/a	1	n/a	n/a	n/a	n/a	n/a	n/a	n/a	n/a	The pedestrian crossing will be implemented by 30 June 2024.



					WARD PRIORITIE	S: WARD 1												
							/ istrict		Deliv	erable To	arget			Perfor	mance	Rating		
IDP Ref No	Ward Priority	Description of Ward Priority	Key Performance Deliverables (KPI)	Unit of Measurement	Linkage to Directorate	Linkage to Department	(National Provincial / Di	2022/23	2023/24	2024/25	2025/26	2026/27	2022/23	2023/24	2024/25	2025/26	2026/27	Departmental Comment
		Fourway stop at the intersection of Oaklodge- and Akademie Street	Conduct an assessment to determine the feasibility of a four- way stop at the intersection of Oaklodge- and Akademie Street	Number of assessments were conducted to determine the feasibility of a four- way stop at the intersection of Oaklodge- and Akademie Street by 31 December	Infrastructure Services	Roads, Transport and Storm Water (RTS)	Local	n/a	n/a	1	n/a	A 4-way stop is to be implemented by 31 December 2024.A						
		Erection of more pedestrian signage on Akademie Street at Franschhoek High School	Conduct a pedestrian signage assessment on Akademie Street at Franschhoek High School	Number of pedestrian signage assessments conducted in Akademie Street at Franschhoek High School by 30 June	Infrastructure Services	Roads, Transport and Storm Water (RTS)	Local	1	n/a	n/a	n/a	n/a	n/a	n/a	n/a	n/a	n/a	An assessment will be completed by 30 June 2024.
		Develop emergency vehicle access ways in Riverside and Klein Mooiwater informal settlement	The Department: Informal Settlements and Road, Transport and Stormwater indicated that the structures should be removed before an emergency access road can be built	Not Applicable	Infrastructure Services and Planning and Economic Development	Roads, Transport and Storm Water (RTS) Integrated Human Settlements	Local	n/a	n/a	n/a	n/a	n/a	n/a	n/a	n/a	n/a	n/a	A progress report is to be provided during the September 2024 public participation process.
		Installation and upgrading of ablution facilities within the Riverside and Klein Mooiwater informal settlements	The Department: Informal Settlements monitors and reports on these facilities regularly	Not Applicable	Planning and Economic Development Infrastructure Services	Integrated Human Settlements Water and Sanitation Services	Local	n/a	n/a	n/a	n/a	n/a	n/a	n/a	n/a	n/a	n/a	A progress report is to be provided during the April 2024 public participation process.



					WARD PRIORITIES	S: WARD 1												
							al / District		Deliv	erable T	arget			Perfor	nance	Rating		Danisha antal Canasa d
IDP Ref No	Ward Priority	Description of Ward Priority	Key Performance Deliverables (KPI)	Unit of Measurement	Linkage to Directorate	Linkage to Department	(Nationa Provincial / I	2022/23	2023/24	2024/25	2025/26	2026/27	2022/23	2023/24	2024/25	2025/26	2026/27	Departmental Comment
		Provision and upgrading of water access points and sewerage infrastructure within the Riverside and Klein Mooiwater informal settlements	The Department: Informal Settlements monitors and reports on these facilities regularly	Not Applicable	Planning and Economic Development Infrastructure Services	Integrated Human Settlements Water and Sanitation Services	Local	n/a	n/a	n/a	n/a	n/a	n/a	n/a	n/a	n/a	n/a	A progress report is to be provided during the April 2024 public participation process.
		Upgrading of electricity network capacity to provide electricity access for residents in Riverside and Klein Mooiwater informal settlements	The MV network upgrade has been completed and residents that applied for an electricity connection have been attended to	Not Applicable	Infrastructure Services	Electrical Services	Local	n/a	n/a	n/a	n/a	n/a	©	n/a	n/a	n/a	n/a	Eleven (11) applications were received, and connections have been completed.
	Priority 3:	Development of a play park in Fair Donne Estate, Franschhoek	Construct a playpark in Fair Donne Estate, Franschhoek	Not Applicable	Community and Protection Services	Community Services	Local	n/a	n/a	n/a	n/a	n/a	n/a	8	n/a	n/a	n/a	No capital funds were made available for new parks. Parks are not erected on private properties.
TBC	Sports, Recreation and Parks	Formalised braai spots at the circus grounds on the Triangle section of Robertsvlei- and Excelsior Road	Investigate on the feasibility of the project	Not Applicable	Community and Protection Services	Community Services	Local	n/a	1	n/a	n/a	n/a	n/a	n/a	n/a	n/a	n/a	A progress report is to be provided during the April 2024 public participation process.



					WARD PRIORITIES	S: WARD 1												
IDP							al / District		Deliv	erable To	arget			Perfor	mance	Rating		Departmental Comment
Ref No	Ward Priority	Description of Ward Priority	Key Performance Deliverables (KPI)	Unit of Measurement	Linkage to Directorate	Linkage to Department	(National Provincial /	2022/23	2023/24	2024/25	2025/26	2026/27	2022/23	2023/24	2024/25	2025/26	2026/27	Departmental Comment
		Development of a play park near the 2 nd phase Mooiwater housing development and Angelier Street area	Development a play park near the 2 nd phase Mooiwater housing	Not Applicable	Community and Protection Services	Community Services	Local	n/a	n/a	n/a	n/a	n/a	n/a	8	n/a	n/a	n/a	No capital funds were made available for new parks.
		Construction of the swimming pool facility in Groendal / Franschhoek / La Motte	Conduct a feasibility study for additional swimming pools in the Stellenbosch municipal area	Number of feasibility studies conducted for additional swimming pools in the Stellenbosch municipal area by 30 June	Community and Protection Services	Community Services	Local	n/a	1	n/a	n/a	n/a	n/a	n/a	n/a	n/a	n/a	There are no available funds on the current MTREF. A progress report is to be provided during the April 2024 public participation process.
		Erection of a clear-view fence around the Franschhoek Bowling green with a motor- controlled gate	The municipality will investigate the type of lease agreement entered into with the bowling club to establish the roles and responsibilities	Not Applicable	Community and Protection Services	Community Services	Local	n/a	n/a	n/a	n/a	n/a	n/a	n/a	n/a	n/a	n/a	There are currently funds in the budget for a fence. The agreement between the bowling club and the municipality must be reviewed to determine roles and responsibilities.
		Establish sports and recreational facilities on Erf 3229, Mooiwater	Groendal already has a sports facility. The identified erf is earmarked for housing development	Not Applicable	Community and Protection Services	Community Services	Local	n/a	n/a	n/a	n/a	n/a	8	n/a	n/a	n/a	n/a	A progress report is to be provided during the September 2024 public participation process.



					WARD PRIORITIES	S: WARD 1												
							I / District		Deliv	erable To	arget			Perfor	mance	Rating		
IDP Ref No	Ward Priority	Description of Ward Priority	Key Performance Deliverables (KPI)	Unit of Measurement	Linkage to Directorate	Linkage to Department	(National Provincial / Di	2022/23	2023/24	2024/25	2025/26	2026/27	2022/23	2023/24	2024/25	2025/26	2026/27	Departmental Comment
		Provision of staff to manage the Circus Grounds facilities (ablution, park and other) Mon-Sun and Public Holidays	Deployment of staff is funding dependant.	Not Applicable	Community and Protection Services And Infrastructure Services	Community Services Water and Wastewater Services	Local	n/a	n/a	n/a	n/a	n/a	n/a	n/a	n/a	n/a	n/a	The department will investigate and provide a progress report during the September 2024 public participation process.
		Develop the Franschhoek Circus Grounds that promote the Heritage, Culture and Art of Franschhoek	This is a heritage site. Therefore, development of an amphitheatre and wine museum cannot be developed	Not Applicable	Community and Protection Services	Community Services	Local	n/a	n/a	n/a	n/a	n/a	8	n/a	n/a	n/a	n/a	Unfortunately, the implementation of the ward priority is not feasible due to the heritage status of the site.
		Construction of Natural Focused Parks alongside the Stiebeuel River in Mooiwater	Continuous upgrades alongside the Stiebeuel River in Mooiwater are dependent on available funds	Not Applicable	Community and Protection Services	Community Services	Local	n/a	n/a	n/a	n/a	n/a	n/a	n/a	n/a	n/a	n/a	A progress report is to be provided during the September 2024 public participation process.
		Clean-up operation of the Stiebeuel River and implementation of the river stewardship programme	The Stewardship programme is a volunteer programme. It is not a compulsory programme	Not Applicable	Community and Protection Services	Community Services	Local	n/a	n/a	n/a	n/a	n/a	8	n/a	n/a	n/a	n/a	The Department: Community Services is not able to start with the stewardship programme due to capacity constraints.
TBC	Priority 4: Property Management	Building and Terrain Maintenance. Project at the Franschhoek Town Hall, Franschhoek Offices and Dirkie Uys Clinic	Additional information to be provided on what the project should entail	Not Applicable	Corporate Services	Properties Management and Municipal Building Maintenance	Local	n/a	n/a	n/a	n/a	n/a	n/a	n/a	n/a	n/a	n/a	A progress report is to be provided during the April 2024 public participation process.



					WARD PRIORITIE	S: WARD 1												
							/ istrict		Deliv	erable To	arget			Perfor	mance	Rating		
IDP Ref No	Ward Priority	Description of Ward Priority	Key Performance Deliverables (KPI)	Unit of Measurement	Linkage to Directorate	Linkage to Department	(National Provincial / Di	2022/23	2023/24	2024/25	2025/26	2026/27	2022/23	2023/24	2024/25	2025/26	2026/27	Departmental Comment
		Provide space or building for Franschhoek based Legal Clinic	This is not a municipal function	Not Applicable	Corporate Services	Properties Management and Municipal Building Maintenance	Provincial	n/a	n/a	n/a	n/a	n/a	n/a	8	n/a	n/a	n/a	The municipality will forward the ward priority to the provincial sector department and provide feedback during the September 2024 public participation process.
		Upgrade and repurpose the Old Youth Centre Building in Beau Coup De L'eau Street, Mooiwater	There are no funds available on the MTREF	Not Applicable	Corporate Services	Properties Management and Municipal Building Maintenance	Local	n/a	n/a	n/a	n/a	n/a	8	n/a	n/a	n/a	n/a	A progress report is to be provided during the September 2024 public participation process.
		Development of an Amphitheatre and Wine Museum on the Franschhoek Circus Ground	This is a heritage site. Therefore, the development of an Amphitheatre and wine museum is not feasible	Not Applicable	Corporate Services	Properties Management and Municipal Building Maintenance	Local	n/a	n/a	n/a	n/a	n/a	8	n/a	n/a	n/a	n/a	Unfortunately, the implementation of the ward priority is not feasible due to the heritage status of the site.
		Reopening of the ablution facilities for the public in Dirkie Uys Street at the back of the Franschhoek Town Hall	The responsible department will investigate and provide a progress report	Not Applicable	Community and Protection Services Infrastructure Services	Community Services and Water and Wastewater Services	Local	n/a	n/a	n/a	n/a	n/a	n/a	n/a	n/a	n/a	n/a	A progress report is to be provided during the April 2024 public participation process.
		To issue a call for proposals for Erven 3192, 3019 and 3111 Mooiwater, Franschhoek for the establishment of places of worship	This item will return to the Council in February 2024 to amend the resolution	Not Applicable	Corporate Services	Properties Management and Municipal Building Maintenance	Local	n/a	n/a	n/a	n/a	n/a	n/a	n/a	n/a	n/a	n/a	A call for proposals is not feasible as the different proposals cannot be evaluated through a tender process.



					WARD PRIORITIE	S: WARD 1												
IDP							ol / District		Deliv	erable T	arget			Perfor	mance	Rating		Departmental Comment
Ref No	Ward Priority	Description of Ward Priority	Key Performance Deliverables (KPI)	Unit of Measurement	Linkage to Directorate	Linkage to Department	(Nationa Provincial /	2022/23	2023/24	2024/25	2025/26	2026/27	2022/23	2023/24	2024/25	2025/26	2026/27	Departmental Comment
		Lowering of the Franschhoek Municipal office counters at the Finance and Traffic section for accessibility for people with disabilities (persons in wheelchairs)	Installation of a special counter be investigated to serve people in wheelchairs rather than to lower existing counters	Not Applicable	Corporate Services	Properties Management and Municipal Building Maintenance	Local	n/a	n/a	n/a	n/a	n/a	n/a	n/a	n/a	n/a	n/a	This complaint has not been brought to the Directorate: Corporate Services by user departments.
		Establish a well- positioned Tourism Office in Franschhoek CBD	The LTO was awarded a suitable tourism office on a lease agreement. This is included in the Franschhoek Wine Valley Tourism Association (FWVT) appointment	Not Applicable	Corporate Services	Properties Management and Municipal Building Maintenance	Local	n/a	n/a	n/a	n/a	n/a	@	n/a	n/a	n/a	n/a	The Franschhoek Wine Valley Tourism Association (FWVTA) is funded by the Council as an LTO.
TBC	Priority 5: Local Economic Development	Implementation of a policy and effective mechanisms to limit and control formula restaurants in historic areas of Franschhoek	Land usage is currently managed in terms of the Stellenbosch Municipality Zoning Scheme Bylaw, 2019. Therefore, the proposed policy will infringe on person's rights to operate a business	Not Applicable	Planning and Economic Development	Development Planning	Local	n/a	n/a	n/a	n/a	n/a	n/a	n/a	n/a	n/a	n/a	It would rather be suggested that an urban design policy be developed to ensure that the historical character (landscapes and building facades, etc.) of Franschhoek is retained.



					WARD PRIORITIE	S: WARD 1												
							/ istrict		Deliv	erable To	arget			Perfor	mance	Rating		
IDP Ref No	Ward Priority	Description of Ward Priority	Key Performance Deliverables (KPI)	Unit of Measurement	Linkage to Directorate	Linkage to Department	(National / Diversity / Divers	2022/23	2023/24	2024/25	2025/26	2026/27	2022/23	2023/24	2024/25	2025/26	2026/27	Departmental Comment
		Provide space for Jobseeker Data Capturers in Franschhoek / Groendal	The number of jobs created through the municipality's local economic development initiatives including capital projects (NKPI Proxy - MSA, Reg. S10(d))	The number of jobs created through the municipality's local economic development initiatives including capital projects (NKPI Proxy - MSA, Reg. \$10(d))	Planning and Economic Development	Development Planning	Local	1300	n/a	n/a	n/a	n/a	n/a	©	n/a	n/a	n/a	The Section: LED has created a remote job seeker office at the Groendal Community Hall.
		Establish a policy to control and limit the use of private houses and flats for short- term rental in Franschhoek	The use of private houses and flats for short-term rental in Franschhoek is controlled and managed in terms of the Zoning Scheme Bylaw	Not Applicable	Planning and Economic Development	Development Planning	Local	n/a	n/a	n/a	n/a	n/a	n/a	n/a	n/a	n/a	n/a	This is regulated by the municipal Zoning Scheme Bylaw.
		Capacity Building outreach projects for residents of Franschhoek	Advertising of capacity building outreach projects	Not Applicable	Planning and Economic Development	Development Planning	Local	n/a	n/a	n/a	n/a	n/a	n/a	n/a	n/a	n/a	n/a	All training sessions held in the 2023/24 financial year were advertised on the Stellenbosch Municipal Social Media platforms, where all residents within the Stellenbosch Municipality were encouraged to register for the training on offer.



9.5.2 Ward Priorities: Ward 2

Table 103: Ward 2 – Ward Priorities



Ward 2: Cllr. Wilhelmina Petersen

						Project Rat	_											
©	Proje	ect completed.	<u> </u>	Project in progress	8	Not completed / I	No budg	et avai	lable /	District I	unction	n / Provi	ncial Fu	ınction				
					WARD PRIORI	TIES: WARD 2												
IDP		Description of	Key Performance	Unit of		Linkage to	onal / cial /		Deliv	erable i	Target			Perfor	nance	Rating		Departmental Comment
Ref No	Ward Priority	Ward Priority	Deliverables	Measurement	Linkage to Directorate	Department	(National / Provincial /	2022/23	2023/24	2024/25	2025/26	2026/27	2022/23	2023/24	2024/25	2025/26	2026/27	
TBC	Priority 1: Housing	Housing as well as land for housing in Ward 2	To obtain development rights for La Motte	Percentage of the La Motte capital budget actually spent by 30 June	Planning and Economic Development	Integrated Human Settlements	Local	n/a	n/a	90%	90%	90%	n/a	n/a	n/a	n/a	n/a	The La Motte mixed-use housing development will provide a variety of housing opportunities / typologies for different income categories in the Franschhoek Valley that qualify for a housing subsidy. A task team consisting of representatives from the NDoPW&I, Public Works regional office Western Cape, Stellenbosch Municipality, and HDA specifically to deal with properties within the WC024 belonging to the NDoPW&I has been established. Only after a power of attorney is obtained may the project continue.



					WARD PRIORI	TIES: WARD 2												
IDP							ial /		Deliv	erable i	Target			Perfori	nance	Rating		Departmental Comment
Ref No	Ward Priority	Description of Ward Priority	Key Performance Deliverables	Unit of Measurement	Linkage to Directorate	Linkage to Department	(National / Provincial /	2022/23	2023/24	2024/25	2025/26	2026/27	2022/23	2023/24	2024/25	2025/26	2026/27	·
		Housing development on open spaces in Bosbou and Groendal	Council has requested the administration to investigate possible housing / business options on erven 412 and 217 and 284, Groendal	Not Applicable	Planning and Economic Development	Integrated Human Settlements	Local	n/a	n/a	n/a	n/a	n/a	n/a	n/a	n/a	n/a	n/a	A consultant was appointed, and various development proposal options have been developed for each of the erven. The municipality is currently investigating the contractual status of each of the ervens, and after the development proposal, options will be sent to Council for consideration. The Section: Housing Development is in the process of drafting an agenda item for Council to consider the preferred concept site development options for the aforementioned erven. If approved, a competitive procurement process will follow.
TBC	Priority 2: Basic Infrastructure Services	Insitu upgrading of Langrug	The Department: Informal Settlements in collaboration with the Department: Project Management Unit (PMU) will revise the existing plans to re-evaluate the in-situ upgrading of Langrug	Not Applicable	Planning and Economic Development	Integrated Human Settlements	Local	n/a	n/a	n/a	n/a	n/a	n/a	n/a	n/a	n/a	n/a	A progress report is to be provided during the April 2024 public participation process.



					WARD PRIORI	TIES: WARD 2												
IDP							al / al /		Deliv	erable i	Target			Perfor	mance	Rating		Departmental Comment
Ref No	Ward Priority	Description of Ward Priority	Key Performance Deliverables	Unit of Measurement	Linkage to Directorate	Linkage to Department	(National / Provincial ,	2022/23	2023/24	2024/25	2025/26	2026/27	2022/23	2023/24	2024/25	2025/26	2026/27	
		Upgrading and beautifying sidewalks in La Motte Bosbou	Conduct an assessment for phase implementation	Number of assessments conducted for phase implementation by 30 June	Infrastructure Services	Roads, Transport and Storm Water (RTS)	Local	n/a	1	n/a	n/a	n/a	n/a	n/a	n/a	n/a	n/a	The NMT network is extended annually, taking into account the NMT Masterplan, community requests, and available resources. A report is compiled on the annual implementation of the NMT.
		Maintenance of Stiebeuel Riverbanks	Further discussions will be facilitated with the ward councillor to determine the feasibility of the request	Not Applicable	Infrastructure Services	Water and Wastewater Services	Local	n/a	n/a	n/a	n/a	n/a	n/a	n/a	n/a	n/a	n/a	A progress report is to be provided during the April 2024 public participation process.
		Sewerage problem from Langrug to Blossom Street	A new bulk sewer main was constructed from the corner of Blossom Street and Le Roux Street, along Le Roux Street and Gladiola Street where it connected up to the bulk sewer. A catchpit was constructed at the entrance of Langrug to separate illegal objects that are dumped into the municipal sewer network by the community	Not Applicable	Infrastructure Services	Water and Wastewater Services	Local	n/a	n/a	n/a	n/a	n/a	©	n/a	n/a	n/a	n/a	Completed.



					WARD PRIORI	TIES: WARD 2												
IDP							al / al /		Deliv	erable 1	iarget (Perfor	mance	Rating		Departmental Comment
Ref No	Ward Priority	Description of Ward Priority	Key Performance Deliverables	Unit of Measurement	Linkage to Directorate	Linkage to Department	(National / Provincial /	2022/23	2023/24	2024/25	2025/26	2026/27	2022/23	2023/24	2024/25	2025/26	2026/27	
		Sewerage outlet in the Stiebeuel River near Mooiwater informal Settlement in Skool Street	The sewerage outlet referred to is not a sewerage outlet, but a stormwater outlet that is contaminated by the community	Not Applicable	Infrastructure Services	Water and Wastewater Services	Local	n/a	n/a	n/a	n/a	n/a	n/a	n/a	n/a	n/a	n/a	A progress report is to be provided during the September 2024 public participation process.
		Swimming pool or water parkin Groendal next to Groendal Sports Grounds	Conduct a feasibility study for additional swimming pools in the Stellenbosch municipal area	Number of feasibility studies conducted for additional swimming pools in the Stellenbosch municipal area by 30 June	Community and Protection Services	Community Services	Local	1	n/a	n/a	n/a	n/a	8	n/a	n/a	n/a	n/a	There are no available funds on the current MTREF. A progress report is to be provided during the September 2024 public participation process.
TBC	Priority 3: Sports, Arts and Culture	Pavilion at Groendal Sports Grounds	A Structural Engineer must be appointed	Not Applicable	Community and Protection Services	Community Services	Local	n/a	n/a	n/a	n/a	n/a	n/a	n/a	n/a	n/a	n/a	There are no available funds on the current MTREF. A progress report is to be provided during the September 2024 public participation process.
		Construct a soccerfield behind the Groendal Secondary School	Area is zoned is a public open space	Not Applicable	Community and Protection Services	Community Services	Local	n/a	n/a	n/a	n/a	n/a	n/a	n/a	n/a	n/a	n/a	
		Upgrading of the La Motte soccer and netball field	Areas are zoned for agricultural use	Not Applicable	Community and Protection Services	Community Services	Local	n/a	n/a	n/a	n/a	n/a	n/a	n/a	n/a	n/a	n/a	



					WARD PRIORI	TIES: WARD 2												
							==		Deliv	erable '	Target			Perfor	mance	Rating		Damanton antol Camanant
IDP Ref No	Ward Priority	Description of Ward Priority	Key Performance Deliverables	Unit of Measurement	Linkage to Directorate	Linkage to Department	(National / Provincial /	2022/23	2023/24	2024/25	2025/26	2026/27	2022/23	2023/24	2024/25	2025/26	2026/27	Departmental Comment
		Construct cloakrooms facilities at the La Motte Sportsground	Existing clubhouse with cloakrooms	Not Applicable	Community and Protection Services	Community Services	Local	n/a	n/a	n/a	n/a	n/a	n/a	n/a	n/a	n/a	n/a	A progress report is to be provided during the September 2024 public participation process.
TBC	Priority 4: Safety and	Repair and maintenance of CCTV cameras in Groendal	Repair and maintenance form part of the CCTV Camera Masterplan	Not Applicable	Community and Protection Services	Protection Services	Local	n/a	n/a	n/a	n/a	n/a	n/a	n/a	n/a	n/a	n/a	The new tender process has been completed, and the tender will be advertised for implementation before the end of the 2023/24 financial year.
	Security	Increase Law Enforcement personnel to render services in Greater Franschhoek Valley	Conduct sporadic crime prevention operations within the WCO24	Number of sporadic crime prevention operations conducted within the WCO24 by 30 June	Community and Protection Services	Protection Services	Local	n/a	92	n/a	n/a	n/a	n/a	n/a	n/a	n/a	n/a	A Temporary Safety Monitor Project will start in March 2024.
TBC	Priority 5: Education	Establish an IsiXhosa Secondary School in Franschhoek	This is a Provincial function	Not Applicable	Corporate Services	Properties Management and Municipal Building Maintenance	Provincial	n/a	n/a	n/a	n/a	n/a	8	n/a	n/a	n/a	n/a	The municipality will forward the ward priority to the provincial sector department and provide feedback during the September 2024 public participation process.



9.5.3 Ward Priorities: Ward 3



Ward 3: Cllr. Charles Manuel

Table 104: Ward 3 – Ward Priorities

Project Rating

Project completed.

Project in progress.

Not completed / No budget available / District Function / Provincial Function

					WARD PRIOR	ITIES: WARD 3												
IDP			Key				al / al / ocal/		Deliv	erable 1	Target			Perfor	mance	Rating		Departmental Comment
Ref No	Ward Priority	Description of Ward Priority	Performance Deliverables	Unit of Measurement	Linkage to Directorate	Linkage to Department	(National / Provincial , District / Loc	2022/23	2023/24	2024/25	2025/26	2026/27	2022/23	2023/24	2024/25	2025/26	2026/27	Jopannena, Commen
ТВС	Priority 1: Housing	Housing and town establishment in Lanquedoc, Wemmershoek, Maasdorp	To obtain development rights for Maasdorp	Percentage of the Maasdorp operational budget actually spent by 30 June	Planning and Economic Development	Integrated Human Settlements	Local	90%	n/a	n/a	n/a	n/a	=	©	n/a	n/a	n/a	Lanquedoc: No land is currently available for any housing development. Wemmershoek: No land is currently available for any housing development. Maasdorp: The land use application was submitted and approved by the MPT in January 2024.
		Housing consumer education and workshop in Lanquedoc and Wemmershoek	Conduct housing consumer education workshops	Number of housing consumer education workshops conducted by 30 June	Planning and Economic Development	Integrated Human Settlements	Local	n/a	n/a	2	n/a	n/a	n/a	n/a	n/a	n/a	n/a	The programme will be rolled out in the 2024/25 financial year.
TBC	Priority 2: Clinic	Build clinics in Lanquedoc and Wemmershoek	This is a Provincial function.	Not Applicable	Corporate Services	Properties Management and Municipal Building Maintenance	Provincial	n/a	n/a	n/a	n/a	n/a	8	n/a	n/a	n/a	n/a	The municipality will forward the ward priority to the provincial sector department and provide feedback during the September 2024 public participation process.



					WARD PRIOR	ITIES: WARD 3												
IDP		Description of	Key	Unit of		linkana ka	nal / ial / Local/		Deliv	erable 1	(arget			Perfor	mance	Rating		Departmental Comment
Ref No	Ward Priority	Description of Ward Priority	Performance Deliverables	Measurement	Linkage to Directorate	Linkage to Department	(National Provincial District / Loc	2022/23	2023/24	2024/25	2025/26	2026/27	2022/23	2023/24	2024/25	2025/26	2026/27	
		Construction of speed humps on Boonzaaier Road	Conduct an assessment to construct speedhumps on Boonzaaier Road	Number of assessments conducted to construct speed humps in Boonzaaier Road by 30 June	Infrastructure Services	Roads, Transport and Storm Water (RTS)	Local	n/a	1	n/a	n/a	n/a	©	n/a	n/a	n/a	n/a	Completed.
		Construction of a bridge in Lanquedoc	Construction of a new bridge in Languedoc	Number of new bridges implement in Lanquedoc by 30 June	Infrastructure Services	Roads, Transport and Storm Water (RTS)	Local	n/a	n/a	1	n/a	n/a	n/a	n/a	n/a	n/a	n/a	The appointment of a contractor is in process. Completion is anticipated by 30 June 2025.
ТВС	Priority 3: Basic Infrastructure Services	Construction of sidewalks in Lanquedoc and Wemmershoek	A report is compiled on the annual implementation of NMT	Not Applicable	Infrastructure Services	Roads, Transport and Storm Water (RTS)	Local	n/a	n/a	n/a	n/a	n/a	n/a	n/a	n/a	n/a	n/a	The NMT network is extended annually, taking into account the NMT Masterplan, community requests, and available resources.
		Erecting fences at the Lanquedoc and Wemmershoek Sportsgrounds	The Wemmershoek Sports ground needs boundary walls	Not Applicable	Community and Protection Services	Community Services	Local	n/a	n/a	n/a	n/a	n/a	n/a	n/a	n/a	n/a	n/a	The Department: Community Services will liaise with the ward councillor concerning the natural waterbody next to the facility (Lanquedoc). There are no funds on the MTREF for fencing. A progress report is to be provided during the September 2024 public participation process.
		Water and sanitation services in the COVID informal Settlement in Lanquedoc	Conduct an investigation	Number of investigation conducted by 30 June	Planning and Economic Development	Integrated Human Settlements	Local	n/a	n/a	1	n/a	n/a	n/a	n/a	n/a	n/a	n/a	A progress report is to be provided during the September 2024 public participation process.



					WARD PRIOR	ITIES: WARD 3												
IDP			Key				al / al / ocal/		Deliv	erable 1	Target			Perfor	mance	Rating		Departmental Comment
Ref No	Ward Priority	Description of Ward Priority	Performance Deliverables	Unit of Measurement	Linkage to Directorate	Linkage to Department	(National , Provincial , District / Loc	2022/23	2023/24	2024/25	2025/26	2026/27	2022/23	2023/24	2024/25	2025/26	2026/27	
		Traffic mirrors in Lanquedoc and Wemmershoek	Conduct an assessment for traffic mirrors in Lanquedoc and Wemmershoek	Number of assessment conducted for traffic mirrors in Lanquedoc and Wemmershoek by 30 June	Infrastructure Services	Roads, Transport and Storm Water (RTS)	Local	n/a	n/a	1	n/a	n/a	n/a	n/a	n/a	n/a	n/a	A progress report is to be provided during the September 2025 public participation process.
		Relocation of the stormwater lower point at Vygie street (at Mr J Johannes residence)	Conduct an assessment for the relocation of the stormwater lower point at Vygie Street	Number of assessments conducted for the relocation of the stormwater lower point at Vygie Street by 30 June	Infrastructure Services	Roads, Transport and Storm Water (RTS)	Local	n/a	1	n/a	n/a	n/a	n/a	n/a	n/a	n/a	n/a	A progress report is to be provided during the September 2024 public participation process.
		Streetlights at Erica, Aandblom, Akkerlaan, Mispel Olyf Streets in Lanquedoc	Additional streetlights were installed and completed in October 2023	Not Applicable	Infrastructure Services	Electrical Services	Local	n/a	n/a	n/a	n/a	n/a	n/a	©	n/a	n/a	n/a	Completed.
		Repairing of sewer Y junction on properties in Wemmershoek	Repair of sewer Y junction on properties in Wemmershoek	Not Applicable	Infrastructure Services	Water and Wastewater Services	Local	n/a	n/a	n/a	n/a	n/a	n/a	n/a	n/a	n/a	n/a	
		Repairing of boreholes in Wemmershoek and Lanquedoc	Repair of boreholes in Wemmershoek and Lanquedoc	Not Applicable	Infrastructure Services	Water and Wastewater Services	Local	n/a	n/a	n/a	n/a	n/a	n/a	n/a	n/a	n/a	n/a	



					WARD PRIOR	ITIES: WARD 3												
IDP			Key				al / al / ocal/		Deliv	erable 1	[arget			Perfor	mance	Rating		Departmental Comment
Ref No	Ward Priority	Description of Ward Priority	Performance Deliverables	Unit of Measurement	Linkage to Directorate	Linkage to Department	(National / Provincial / District / Loce	2022/23	2023/24	2024/25	2025/26	2026/27	2022/23	2023/24	2024/25	2025/26	2026/27	Departmental Comment
TBC	Priority 4: Local Economic Development	Develop a business hub in Lanquedoc	Submission of progress reports on Council-approved catalytic initiatives and / or special projects to the Director: Planning and Economic Development	Number of quarterly progress reports on Councilapproved catalytic initiatives and / or special projects submitted to the Director: Planning and Economic Development	Planning and Economic Development	Development Planning	Local	2	n/a	n/a	n/a	n/a	n/a	n/a	n/a	n/a	n/a	An investigation into the establishment of a business hub will be conducted in the 2024/25 financial year.
		Put business erven on tender for Wemmershoek residents	Conduct a land use investigation	Number of land use investigation conducted by 30 June	Planning and Economic Development	Development Planning	Local	n/a	n/a	1	n/a	A land use investigation will be conducted in the 2021/25 financial year to look at potential business erven in the Wemmershoek area.						
		Safety gates at Lanquedoc clubhouse	Installation of safety gates at the Lanquedoc clubhouse	Not Applicable	Community and Protection Services	Community Services	Local	n/a	n/a	n/a	n/a	n/a	n/a	n/a	n/a	n/a	n/a	This ward priority will be addressed in the 2024/25 financial year.
IDC	Priority 5: Sport,	Mobile toilets for sporting events	Request to be submitted to the Sport Council	Not Applicable	Community and Protection Services	Community Services	Local	n/a	n/a	n/a	n/a	n/a	n/a	n/a	n/a	n/a	n/a	The Sport Office currently has a mobile toilet, however, this must be requested by the Sport Council when needed.
TBC	Recreation and Culture	Fencing of Lanquedoc sports field	Funds will be requested for the 2024/25 financial year	Not Applicable	Community and Protection Services	Community Services	Local	n/a	n/a	n/a	n/a	n/a	n/a	n/a	n/a	n/a	n/a	A progress report is to be provided during the September 2024 public participation process.
		Netball court at Lanquedoc and Meerlust	Available land is a challenge	Not Applicable	Community and Protection Services	Community Services	Local	n/a	n/a	n/a	n/a	n/a	n/a	n/a	n/a	n/a	n/a	A progress report is to be provided during the September 2024 public participation process.



					WARD PRIOR	ITIES: WARD 3												
IDP			Key				al / al / ocal/		Deliv	erable 1	[arget			Perfor	mance	Rating		Departmental Comment
Ref No	Ward Priority	Description of Ward Priority	Performance Deliverables	Unit of Measurement	Linkage to Directorate	Linkage to Department	(National / Provincial / District / Local/	2022/23	2023/24	2024/25	2025/26	2026/27	2022/23	2023/24	2024/25	2025/26	2026/27	
		Maintenance of Lanquedoc clubhouse	Funds will be requested for general maintenance for the 2024/25 financial year	Not Applicable	Community and Protection Services	Community Services	Local	n/a	n/a	n/a	n/a	n/a	n/a	n/a	n/a	n/a	n/a	A progress report is to be provided during the September 2024 public participation process.
		Prepare sports fields for league games	To be discussed with the Sport Council	Not Applicable	Community and Protection Services	Community Services	Local	n/a	n/a	n/a	n/a	n/a	n/a	n/a	n/a	n/a	n/a	A progress report is to be provided during the September 2024 public participation process.
		Installation of additional floodlights on Lanquedoc sports field (soccer field)	The existing lights will be upgraded to improve the lighting for the soccer as well	Not Applicable	Community and Protection Services	Community Services	Local	n/a	n/a	n/a	n/a	n/a	n/a	n/a	n/a	n/a	n/a	A progress report is to be provided during the September 2024 public participation process.



9.5.4 Ward Priorities: Ward 4



Table 105: Ward 4 – Ward Priorities

Project Rating

Project completed. Project in progress. Not completed / No budget available / District Function / Provincial Function

				W	ARD PRIORITIES: V	VARD 4												
IDD							District		Deliv	erable '	Carget			Perfor	mance	Rating		Departmental
IDP Ref No	Ward Priority	Description of Ward Priority	Key Performance Deliverables	Unit of Measurement	Linkage to Directorate	Linkage to Department	(National / Provincial / E	2022/23	2023/24	2024/25	2025/26	2026/27	2022/23	2023/24	2024/25	2025/26	2026/27	Comment
		Drains overflowing in winter / rainy days in the areas of Kylemore; Johannesdal: Pniël.	Upgrading is scheduled for the 2023/24 financial year	Not Applicable	Infrastructure Services	Roads, Transport and Storm Water (RTS)	Local	n/a	n/a	n/a	n/a	n/a	n/a	©	n/a	n/a	n/a	Completed.
		Recycling programme to be implemented in Kylemore; Johannesdal and Pniël.	Implementation (expansion) of the recycling programme in Kylemore and Johannesdal	Percentage of recycling programmes implemented in Kylemore and Johannesdal by 30 June	Infrastructure Services	Waste Management	Local	n/a	80%	n/a	n/a	n/a	©	©	n/a	n/a	n/a	The recycling programme is in place in Pniël in the form of weekly collection.
TBC	Priority 1: Basic Infrastructure Services	A reliable electricity network is needed in Ward 4 in the following areas: Johannesdal, Kylemore and Pniël.	A consultant and an electrical contractor have been appointed in the 2020/21 financial year to assist the municipality with the 11kV network upgrades. It will be upgraded by 2030	Not Applicable	Infrastructure Services	Electrical Services	Local	n/a	n/a	n/a	n/a	n/a	n/a	n/a	n/a	n/a	n/a	An investigation was conducted to determine which networks needed to be upgraded. Arrangements for a direct supply point from Eskom are currently underway and will be concluded by 2027.
		Increase the number of streetlights in the streets of Johannesdal; Kylemore and Pniël.	Repair of all streetlights in Kylemore	Not Applicable	Infrastructure Services	Electrical Services	Local	n/a	n/a	n/a	n/a	n/a	©	n/a	n/a	n/a	n/a	Completed.



				W	ARD PRIORITIES: W	/ARD 4												
IDP							District	Į.	Deliv	erable '	Target			Perfor	mance	Rating	1	Departmental
Ref No	Ward Priority	Description of Ward Priority	Key Performance Deliverables	Unit of Measurement	Linkage to Directorate	Linkage to Department	(National / Provincial / I	2022/23	2023/24	2024/25	2025/26	2026/27	2022/23	2023/24	2024/25	2025/26	2026/27	Comment
		Resurfacing or reseal of Sonnestraal Street in Johannesdal	Conduct an assessment for the resurfacing or reseal of Sonnestraal Street in Johannesdal	Number of assessments conducted for the resurfacing or resedling of Sonnestraal Street in Johannesdal by 30 June	Infrastructure Services	Roads, Transport and Storm Water (RTS)	Local	1	n/a	n/a	n/a	n/a	☺	n/a	n/a	n/a	n/a	Completed.
		Restructuring of the sewage network in Pniël, East End Crescent. Removal of a pump station in the area.	Upgrade (minor) the Pniël sewer pump station	Percentage of the Pniël sewer pump station capital budget actually spent by 30 June	Infrastructure Services	Water and Wastewater Services	Local	n/a	90%	n/a	n/a	n/a	n/a	n/a	n/a	n/a	n/a	A progress report is to be provided during the September 2024 public participation process.
		Sidewalks in all streets of Kylemore; Pniël and Johannesdal.	Conduct an assessment to Construct sidewalks in all streets of Kylemore; Pniël and Johannesdal	Number of assessments conducted to Construct sidewalks in all streets of Kylemore; Pniël and Johannesdal by 30 June	Infrastructure Services	Roads, Transport and Storm Water (RTS)	Local	n/a	1	n/a	n/a	n/a	n/a	8	n/a	n/a	n/a	The NMT network is extended annually, taking into account the NMT Masterplan, community requests, and available resources. A report is compiled on the annual implementation of NMT.
ТВС	Priority 2: Safety and security	Visibility of Law Enforcement officers in Kylemore; Pniël; Johannesdal area	Conduct sporadic crime prevention operations within the WCO24	Number of sporadic crime prevention operations conducted within the WCO24 by 30 June	Community and Protection Services	Protection Services	Local	n/a	92	n/a	n/a	n/a	n/a	n/a	n/a	n/a	n/a	Sporadic joint operations are held as per the SSP Planning Meeting to address bylaw offences and criminal activities. Members are also deployed intermittently to assist with enforcement.



				W	ARD PRIORITIES: W	/ARD 4												
IDP							District		Deliv	erable '	Target			Perfor	mance	Rating	ı	Departmental
Ref No	Ward Priority	Description of Ward Priority	Key Performance Deliverables	Unit of Measurement	Linkage to Directorate	Linkage to Department	(National / Provincial / I	2022/23	2023/24	2024/25	2025/26	2026/27	2022/23	2023/24	2024/25	2025/26	2026/27	Comment
		Installation of more security cameras at hotspots in Kylemore, Johannesdal and Pniël	Installation of CCTV cameras is done per the CCTV Camera Master Plan and is funding- dependent	Not Applicable	Community and Protection Services	Protection Services	Local	n/a	n/a	n/a	n/a	n/a	n/a	n/a	n/a	n/a	n/a	The installation of additional CCTV cameras was unable to take place due to a delay in the CCTV camera tender process.
		Stop after-hours speeding cars in the Kylemore; Pniël; Johannesdal area	Conduct sporadic crime prevention operations within the WCO24	Number of sporadic crime prevention operations conducted within the WCO24 by 30 June	Community and Protection Services	Protection Services	Local	n/a	92	n/a	n/a	n/a	n/a	n/a	n/a	n/a	n/a	Sporadic joint operations are held as per the SSP Planning Meeting to address bylaw offences and criminal activities. Members are also deployed intermittently to assist with enforcement.
		Traffic officers must be more visible in Kylemore; Pniël; and Johannesdal for longer times of the day	Conduct sporadic crime prevention operations within the WCO24	Number of sporadic crime prevention operations conducted within the WCO24 by 30 June	Community and Protection Services	Protection Services	Local	n/a	92	n/a	n/a	n/a	n/a	n/a	n/a	n/a	n/a	Sporadic joint operations are held as per the SSP Planning Meeting to address bylaw offences and criminal activities. Members are also deployed intermittently to assist with enforcement.
		Need for more speed bumps in Kylemore, Johannesdal and Pniël	Conduct an assessment on speed humps in Kylemore, Johannesdal and Pniël	Number of assessments conducted on speedhumps in Kylemore, Johannesdal and Pniël by 30 June	Infrastructure Services	Roads, Transport and Storm Water (RTS)	Local	n/a	1	n/a	n/a	n/a	n/a	n/a	n/a	n/a	n/a	This is an ongoing process and annual implementation as required.



				W	ARD PRIORITIES: W	/ARD 4												
IDP							District	ğ	Deliv	erable	Target			Perfor	mance	Rating	ı	Departmental
Ref No	Ward Priority	Description of Ward Priority	Key Performance Deliverables	Unit of Measurement	Linkage to Directorate	Linkage to Department	(National / Provincial /	2022/23	2023/24	2024/25	2025/26	2026/27	2022/23	2023/24	2024/25	2025/26	2026/27	Comment
		Increase safety measures on R 310:- Intersections in Kylemore, Johannesdal and Pniël	Submission of a report to the Western Cape Provincial Government	Number of reports submitted to the Western Cape Provincial Government by 30 June	Infrastructure Services	Roads, Transport and Storm Water (RTS)	Provincial	n/a	n/a	1	n/a	This is a Provincial Road Authority. The municipality will forward the ward priority to the provincial sector department.						
		Increase safety measures on R 310 Main Street of Pniël (Cars speed through town)	Submission of a report to the Western Cape Provincial Government	Number of reports submitted to the Western Cape Provincial Government by 30 June	Infrastructure Services	Roads, Transport and Storm Water (RTS)	Provincial	n/a	This is a Provincial Road Authority. The municipality will forward the ward priority to the provincial sector department.									
		Fencing around Pniël Offices. Secure Offices and prevent them to become a hotspot for crime at night.	There are no funds available on the MTREF	Not Applicable	Corporate Services	Properties Management and Municipal Building Maintenance	Local	n/a	The responsible department will conduct an investigation. A progress report is to be provided during the September 2024 public participation process.									
		Speedbumps at Kylemore Sports ground	Department: Community Services will investigate alternative means of addressing speeding vehicles on our community sports grounds	Not Applicable	Community and Protection Services Infrastructure Services	Community Services Roads, Transport and Storm Water (RTS)	Local	n/a	A progress report is to be provided during the September 2024 public participation process.									



				W	ARD PRIORITIES: W	/ARD 4												
IDP							District		Deliv	erable '	Target			Perfor	mance	Rating		Departmental
Ref No	Ward Priority	Description of Ward Priority	Key Performance Deliverables	Unit of Measurement	Linkage to Directorate	Linkage to Department	(National / Provincial /	2022/23	2023/24	2024/25	2025/26	2026/27	2022/23	2023/24	2024/25	2025/26	2026/27	Comment
		Renovation or upgrading of sports facilities; clubhouses and change rooms in Kylemore and Pniël	A contractor was appointed for the repairs of sport facilities in Kylemore and Pniël cricket facility	Not Applicable	Community and Protection Services	Community Services	Local	n/a	n/a	n/a	n/a	n/a	©	©	n/a	n/a	n/a	Completed.
		Maintenance of floodlights on Kylemore and Pniël Sportsgrounds	A consultant is in the process of assessing the structural integrity and lighting upgrade needs	Not Applicable	Community and Protection Services	Community Services	Local	n/a	n/a	n/a	n/a	n/a	n/a	n/a	n/a	n/a	n/a	The upgrade of the floodlights will be addressed in the 2024/25 and 2025/26 financial years.
	Delaville 2 Open en good	Construction of the ticket-box on Pniël Sportsgrounds	No funding currently available, will be added as a future project	Not Applicable	Community and Protection Services	Community Services	Local	n/a	n/a	n/a	n/a	n/a	n/a	n/a	n/a	n/a	n/a	A progress report is to be provided during the September 2024 public participation process.
TBC	Priority 3: Open spaces; Sport; Recreation, Culture and Facilities	Extension of boundaries of existing cemeteries in Pniël	Pniël: There is no additional land available to extend the boundaries. Kylemore is in the process of registering two additional erven to be used as a cemetery	Not Applicable	Community and Protection Services	Community Services	Local	n/a	n/a	n/a	n/a	n/a	n/a	n/a	n/a	n/a	n/a	A progress report is to be provided during the September 2024 public participation process.
		Completion of the rezoning process and development of a cemetery in Kylemore	Project is in process	Not Applicable	Community and Protection Services	Community Services	Local	n/a	n/a	n/a	n/a	n/a	n/a	n/a	n/a	n/a	n/a	Is currently with the internal legal department, which is diving the process. A progress report is to be provided during the September 2024 public participation process.



				w	ARD PRIORITIES: W	/ARD 4												
IDP							District	Į.	Deliv	erable	Target			Perfor	mance	Rating	1	Departmental
Ref No	Ward Priority	Description of Ward Priority	Key Performance Deliverables	Unit of Measurement	Linkage to Directorate	Linkage to Department	(National / Provincial / 1	2022/23	2023/24	2024/25	2025/26	2026/27	2022/23	2023/24	2024/25	2025/26	2026/27	Comment
		Cleaning of all streets and removal of weed on pavements not taking place in Johannesdal; Kylemore and Pniël	This is part of the operational maintenance which will be completed before 30 June 2023	Not Applicable	Infrastructure Services	Roads, Transport and Storm Water (RTS)	Local	n/a	n/a	n/a	n/a	n/a	©	n/a	n/a	n/a	n/a	EPWP staff are deployed into various areas to clean, and the Section: Area Cleaning collects all waste.
		Cutting of grass is needed in all Streets on municipal roads and Sidewalks in Johannesdal; Kylemore and Pniël	The municipality will attend to this request.	Not Applicable	Infrastructure Services Community and Protection Services	Roads, Transport and Storm Water (RTS) Community Services	Local	n/a	n/a	n/a	n/a	n/a	n/a	n/a	n/a	n/a	n/a	A progress report is to be provided during the April 2024 public participation process.
		Close the Riverside Play Park in Pniël it is becoming a crime hotspot	Further discussions will be facilitated with the ward councillor to determine the feasibility of the request	Not Applicable	Community and Protection Services	Community Services	Local	n/a	n/a	n/a	n/a	n/a	n/a	n/a	n/a	n/a	n/a	The park is fenced. A progress report is to be provided during the April 2024 public participation process.
		Cleaning of Pniël cemeteries and maintenance	This is an ongoing process in the cemeteries	Not Applicable	Community and Protection Services	Community Services	Local	n/a	n/a	n/a	n/a	n/a	(2)	n/a	n/a	n/a	n/a	A progress report is to be provided during the April 2024 public participation process.
		Renovation or upgrading of Millennium Hall and Kylemore Community Hall	Upgrade and renovations of the Millennium Hall	Not Applicable	Community and Protection Services	Community Services	Local	n/a	n/a	n/a	n/a	n/a	n/a	n/a	n/a	n/a	n/a	The upgrade and renovation of the Millennium Hall are budgeted for in the 2023/24 financial year.



				W	ARD PRIORITIES: W	/ARD 4												
IDP							District		Deliv	erable '	Target			Perfor	mance	Rating		Departmental
Ref No	Ward Priority	Description of Ward Priority	Key Performance Deliverables	Unit of Measurement	Linkage to Directorate	Linkage to Department	(National / Provincial /	2022/23	2023/24	2024/25	2025/26	2026/27	2022/23	2023/24	2024/25	2025/26	2026/27	Comment
		Renovation or upgrading of Millennium Hall and Kylemore Community Hall	The Kylemore Community Hall is completed	Not Applicable	Community and Protection Services	Community Services	Local	n/a	n/a	n/a	n/a	n/a	©	n/a	n/a	n/a	n/a	Completed
		Force private owners to clean vacant plots in Ward 4	The cleaning of private plots is the responsibility of the landowner	Not Applicable	Community and Protection Services	Community Services	Local	n/a	n/a	n/a	n/a	n/a	n/a	n/a	n/a	n/a	n/a	The municipality will investigate and provide feedback during the April 2024 public participation process.
TBC	Priority 4: Community Development	More effective skills development programmes for youth in Ward 4	Fourteen (14) youths completed a beginners computer course in collaboration with the Pniël E-centre	Not Applicable	Community and Protection Services	Community Development	Local	n/a	n/a	n/a	n/a	n/a	n/a	©	n/a	n/a	n/a	45 youth participated in the Job Readiness Program and 3 people were given the opportunity to be part of the learner and driver license programmes. All training opportunities were communicated through ward councillors and offices.
ТВС	Priority 5: Local Economic Development	More job creation opportunities are needed in ward 4	EPWP projects were identified throughout the municipality and included these areas	Not Applicable	Planning and Economic Development	Development Planning	Local	n/a	n/a	n/a	n/a	n/a	n/a	n/a	n/a	n/a	n/a	Unemployed people are encouraged to register on the municipal Unemployment Database.



				W	ARD PRIORITIES: V	/ARD 4												
IDP Ref No	Ward Priority	Description of Ward Priority	Key Performance Deliverables	Unit of Measurement	Linkage to Directorate	Linkage to Department	(National / Provincial / District	2022/23	2023/24 Delive	2024/25 erable	Target 92/5702	2026/27	2022/23	7023/2 4	2024/25	Rating 92/5707	2026/27	Departmental Comment
TBC	Priority 6: Land for Housing	Community needs land for affordable housing (GAP) in Pniël, and Johannesdal	To obtain development rights for Erf 64, Kylemore	Percentage of the Erf 64, Kylemore capital budget actually spent by 30 June	Planning and Economic Development	Integrated Human Settlements	Local	90%	90%	90%	90%	n/a	n/a	n/a	n/a	n/a	n/a	The municipality does not own any property within the Pniël and Johannesdal areas. Therefore, the provision for housing opportunities is extremely limited. The nearest housing development project in close proximity is Erf 64 in Kylemore. The municipality has appointed the Housing Development Agency (HDA) to obtain development rights. The Housing Development Agency (HDA), as the implementing agent for



				W	ARD PRIORITIES: V	VARD 4												
IDP							District		Deliv	erable [*]	Target			Perfor	mance	Rating		Departmental
Ref No	Ward Priority	Description of Ward Priority	Key Performance Deliverables	Unit of Measurement	Linkage to Directorate	Linkage to Department	(National / Provincial / I	2022/23	2023/24	2024/25	2025/26	2026/27	2022/23	2023/24	2024/25	2025/26	2026/27	Comment
		Fast-track implementation process for the housing project in Erf 64 in Kylemore	To obtain development rights for Erf 64, Kylemore	Percentage of the Erf 64, Kylemore capital budget actually spent by 30 June	Planning and Economic Development	Integrated Human Settlements	Local	90%	90%	n/a	n/a	n/a	n/a	n/a	n/a	n/a	n/a	the establishment of human settlement on the property, is currently processing a rezoning application for the property. The rezoning application motivation report is being finalised and should be completed by 31 March 2024.



9.5.5 Ward Priorities: Ward 5



Ward 5: Cllr. Roy Van Rooyen

Table 106: Ward 5 - Ward Priorities

					Project Rating
©	Project completed.	(4)	Project in progress.	8	Not completed / No budget available / District Function / Provincial Function

					WARD PRIOR	ITIES: WARD 5												
IDP			Key				ial / ial / .ocal/		Deliv	erable 1	arget			Perfor	mance	Rating		Departmental Comment
Ref No	Ward Priority	Description of Ward Priority	Performance Deliverables	Unit of Measurement	Linkage to Directorate	Linkage to Department	(National / Provincial / District / Local/	2022/23	2023/24	2024/25	2025/26	2026/27	2022/23	2023/24	2024/25	2025/26	2026/27	·
TBC	Priority 1: Local Economic Development	Ida's Valley Community Trails initiative. Activating Ida's Valley Community Market as trail Centre	Submission of progress reports on the Council-approved catalytic initiatives and / or special projects to the Director: Planning and Economic Development	Number of quarterly progress reports on Council-approved catalytic initiatives and / or special projects submitted to the Director: Planning and Economic Development	Planning and Economic Development	Development Planning	Local	2	n/a	n/a	n/a	n/a	n/a	n/a	n/a	n/a	n/a	An item was tabled on 23 August 2023 to obtain Council's approval for the Municipal Manager to start the prescribed public participation process as per Chapter 4 of the Municipal Asset Transfer Regulations, with the view that a call for proposal process takes place to outsource the management / use of the Cloetesville, Ida's Valley, and Klapmuts Informal Trading Hubs.



					WARD PRIO	RITIES: WARD 5												
IDP			Key				al / ial / ocal/		Deliv	erable 1	(arget			Perfor	mance	Rating		Departmental Comment
Ref No	Ward Priority	Description of Ward Priority	Performance Deliverables	Unit of Measurement	Linkage to Directorate	Linkage to Department	(National / Provincial / District / Loce	2022/23	2023/24	2024/25	2025/26	2026/27	2022/23	2023/24	2024/25	2025/26	2026/27	
		Future tourism hub together with Botmaskop Mountain. This will enable integration and social cohesion between wards 5, 6 and 7	Submission of progress reports on Council-approved catalytic initiatives and / or special projects to the Director: Planning and Economic Development	Number of quarterly progress reports on Council-approved catalytic initiatives and / or special projects submitted to the Director: Planning and Economic Development	Planning and Economic Development	Development Planning	Local	2	n/a	n/a	n/a	n/a	n/a	n/a	n/a	n/a	n/a	A progress report is to be provided during the September 2024 public participation process.
		Process of enquiring about the land the open space next to the school by Hillside Village, Newman Street and Hector Street in Ida's Valley (Ward 5) for a community garden to plant vegetables and flowers to sell and use some for household consumption	The municipality is not aware of such an official application to lease the property for this purpose. The person / organisation that will be responsible for the terms of the lease agreement is requested to send such an application to the Property Section for processing and a decision by the Council	Not Applicable	Corporate Services	Properties Management and Municipal Building Maintenance	Local	n/a	n/a	n/a	n/a	n/a	n/a	n/a	n/a	n/a	n/a	A progress report is to be provided during the September 2024 public participation process.



					WARD PRIOR	RITIES: WARD 5												
IDP			Key				al / ial / ocal/		Deliv	erable 1	Target			Perfor	mance	Rating		Departmental Comment
Ref No	Ward Priority	Description of Ward Priority	Performance Deliverables	Unit of Measurement	Linkage to Directorate	Linkage to Department	(National / Provincial / District / Local/	2022/23	2023/24	2024/25	2025/26	2026/27	2022/23	2023/24	2024/25	2025/26	2026/27	
		Fencing of the open space next to Bruckner De Villiers school in Ida's Valley (Ward 5)	Construct a fence of the open space next to Bruckner De Villiers school in Ida's Valley (Ward 5)	Not Applicable	Corporate Services	Properties Management and Municipal Building Maintenance	Local	n/a	n/a	n/a	n/a	n/a	n/a	n/a	n/a	n/a	n/a	The municipality budget and plan for specific fences are for the purpose of protecting council property, not to fence open spaces.
		Provide clarity why Jonkershoek is part of Ward 5	Feedback on the inclusion of Jonkershoek into Ward 5	Not Applicable	Planning and Economic Development	Development Planning	Local	2	n/a	n/a	n/a	n/a	n/a	n/a	n/a	n/a	n/a	The Municipal Demarcation Board establishes the ward boundaries, typically based on the total number of voters in each voting district. If more voters than the required number reside in each district, the boundary is altered.
TBC	Priority 2: Sports, Recreation and Culture, Parks and Open spaces	Work together with DCAS, surrounding schools, NGOs tennis academy and SAS to build multipurpose courts at the netball fields	Further discussions will be facilitated with the ward councillor, sport council and netball fraternity to determine the feasibility of the request	Not Applicable	Community and Protection Services	Community Services	Local	n/a	n/a	n/a	n/a	n/a	n/a	n/a	n/a	n/a	n/a	A progress report is to be provided during the September 2024 public participation process.



					WARD PRIOR	ITIES: WARD 5												
IDP			Key				al / ial / ocal/		Deliv	erable i	(arget			Perfor	mance	Rating		Departmental Comment
Ref No	Ward Priority	Description of Ward Priority	Performance Deliverables	Unit of Measurement	Linkage to Directorate	Linkage to Department	(National / Provincial / District / Local/	2022/23	2023/24	2024/25	2025/26	2026/27	2022/23	2023/24	2024/25	2025/26	2026/27	
		Well-disciplined and structured after- school programme for surrounding schools. We will be able to transform the space where the office of the Ward Councillor is into a youth centre	Section: Community Development will deal with this priority through the normal programme for partial care capacity building. The councillor has been informed of the next engagement and will join along with two volunteers from the community	Not Applicable	Community and Protection Services	Community Development	Local	n/a	n/a	n/a	n/a	n/a	n/a	8	n/a	n/a	n/a	The department will not be able to implement or manage an aftercare programme at the ward office. Aftercare services are run by registered entities to perform this function in terms of the Children's Act.
		The other properties like the rugby clubhouse can be used as spaces for this after-school programme	Further discussions will be facilitated with the ward councillor to determine the feasibility of the request	Not Applicable	Community and Protection Services	Community Services	Local	n/a	n/a	n/a	n/a	n/a	n/a	n/a	n/a	n/a	n/a	This application needs to be endorsed by the Sport Council.
		Sports like Futsal Netball volleyball, chess, and basketball tennis can be coached. Jobs will be created youth will be educated and the sports field will be looked after and again integration can be promoted	Couching of sport is not a municipal function. The municipality only provides facilities	Not Applicable	Community and Protection Services	Community Services	Local	n/a	n/a	n/a	n/a	n/a	n/a	n/a	n/a	n/a	n/a	This application needs to be endorsed by the Sport Council.



WARD PRIORITIES: WARD 5																		
IDP Ref No	Ward Priority	Description of Ward Priority	Key Performance Deliverables	Unit of Measurement	Linkage to Directorate	Linkage to Department	(National / Provincial / District / Local/	Deliverable Target					Performance Rating					Departmental Comment
								2022/23	2023/24	2024/25	2025/26	2026/27	2022/23	2023/24	2024/25	2025/26	2026/27	
		Open space, nature areas and rivers in Ida's Valley	Maintenance of open space, nature areas and rivers in Ida's Valley	Not Applicable	Community and Protection Services	Community Services	Local	n/a	n/a	n/a	n/a	n/a	n/a	n/a	n/a	n/a	n/a	Rivers are maintained by StellCare, the MOU has been put in place. A progress report is to be provided during the September 2024 public participation process.
		Fencing and installation of gates at Mccoy Street, Hillside Village open spaces in Ida's Valley	Conduct an investigation for the fencing and installation of gates at Mccoy Street, Hillside Village open spaces in Ida's Valley	Number of investigations conducted for the fencing and installation of gates at Mccoy Street, Hillside Village open spaces in Ida's Valley	Community and Protection Services	Community Services	Local	n/a	1	n/a	n/a	n/a	n/a	n/a	n/a	n/a	n/a	A progress report is to be provided during the April 2024 public participation process.
		Build a play park in Oaktree Village	A site visit was conducted and none of the open areas was conducive for a new park	Not Applicable	Community and Protection Services	Community Services	Local	n/a	n/a	n/a	n/a	n/a	n/a	8	n/a	n/a	n/a	Ward priority is not feasible.
		Pruning of trees on the play park in Packham Street	Pruning has taken place	Not Applicable	Community and Protection Services	Community Services	Local	n/a	n/a	n/a	n/a	n/a	n/a	©	n/a	n/a	n/a	Completed.
		Installation of swings at the play park in Packham Street	Installation of swings at the play park in Packham Street	Not Applicable	Community and Protection Services	Community Services	Local	n/a	n/a	n/a	n/a	n/a	n/a	n/a	n/a	n/a	n/a	The department will follow SCM process again for the delivery of swings. A progress report is to be provided during the April 2024 public participation process.



					WARD PRIOR	ITIES: WARD 5												
IDP			Key				ial / ial / ocal/		Deliv	erable 1	arget			Perfor	mance	Rating		Departmental Comment
Ref No	Ward Priority	Description of Ward Priority	Performance Deliverables	Unit of Measurement	Linkage to Directorate	Linkage to Department	(National / Provincial / District / Local/	2022/23	2023/24	2024/25	2025/26	2026/27	2022/23	2023/24	2024/25	2025/26	2026/27	·
		Gates at La Gratitude Park and extension of Clearview fence to the river	Conduct an investigation for the installation of gates at La Gratitude Park and extension of Clearview fence to the river	Number of investigations conducted for the installation of gates at La Gratitude Park and extension of Clearview fence to the river by 30 June	Community and Protection Services	Community Services	Local	n/a	1	n/a	n/a	n/a	n/a	n/a	n/a	n/a	n/a	A progress report is to be provided during the April 2024 public participation process.
		Install skips at the open space next to the Bruckner De Villiers school in Ida's Valley (Ward 5)	Conduct an investigation for the placement of skips at the open space next to the Bruckner De Villiers school in Ida's Valley (Ward 5)	Number of investigations conducted for the placement of skips at the open space next to the Bruckner De Villiers school in Ida's Valley (Ward 5) by 30 June	Infrastructure Services	Waste Management	Local	n/a	1	n/a	n/a	n/a	n/a	n/a	n/a	n/a	n/a	The department: Waste Management will provide feedback by 30 June 2024.
TBC	Priority 3: Basic Infrastructure Services	Removal of the sewer pipes from the house in Gorridon and Davy Streets in Ida's Valley to the road	Removal of the sewer pipes from the house in Gorridon and Davy Streets in Ida's Valley to the road	Not Applicable	Infrastructure Services	Water and Wastewater Services	Local	n/a	n/a	n/a	n/a	n/a	n/a	n/a	n/a	n/a	n/a	A progress report is to be provided during the April 2024 public participation process.
		Cleaning of drains in Ida's Valley	Cleaning of the drains will be complete by April 2024	Not Applicable	Infrastructure Services	Roads, Transport and Storm Water (RTS)	Local	n/a	n/a	n/a	n/a	n/a	n/a	n/a	n/a	n/a	n/a	A progress report is to be provided during the April 2024 public participation process.



					WARD PRIOR	RITIES: WARD 5												
							11 / 21 / cal/		Deliv	erable i	Target			Perfor	mance	Rating		Dan anton antol Common ant
IDP Ref No	Ward Priority	Description of Ward Priority	Key Performance Deliverables	Unit of Measurement	Linkage to Directorate	Linkage to Department	(National , Provincial District / Loc	2022/23	2023/24	2024/25	2025/26	2026/27	2022/23	2023/24	2024/25	2025/26	2026/27	Departmental Comment
		Construction of a parking area on the road at 3 Stinkhout, The Ridge in Ida's Valley	Not feasible for the municipality to implement parking areas on sidewalks and in front of private homes	Not Applicable	Infrastructure Services	Roads, Transport and Storm Water (RTS)	Local	n/a	n/a	n/a	n/a	n/a	n/a	n/a	n/a	n/a	n/a	This ward priority is not feasible.
		Construction of a parking area on the road at 75 Maroela Cresent, The Ridge in Ida's Valley	Not feasible for municipality to implement parking areas on sidewalks and in front of private homes	Not Applicable	Infrastructure Services	Roads, Transport and Storm Water (RTS)	Pocal	n/a	n/a	n/a	n/a	n/a	n/a	n/a	n/a	n/a	n/a	This ward priority is not feasible.
		Repairing of the sinkholes forming in the road at Maroela Crescent in Ida's Valley	Repair of sinkholes in Maroela Crescent in Ida's Valley	Not Applicable	Infrastructure Services	Roads, Transport and Storm Water (RTS)	Local	n/a	n/a	n/a	n/a	n/a	n/a	©	n/a	n/a	n/a	Completed.
		Road signs and sidewalks needed in Oaktree Village (new development)	Repaint of street names in Oaktree Village	Not Applicable	Infrastructure Services	Roads, Transport and Storm Water (RTS)	Local	n/a	n/a	n/a	n/a	n/a	n/a	n/a	n/a	n/a	n/a	The alternative proposal is that the municipal standard for street names on kerbs remain in effect.
		Streets in Hillside Village does not have any visible sign of street names	Repaint of street names in Hillside Village	Not Applicable	Infrastructure Services	Roads, Transport and Storm Water (RTS)	Local	n/a	n/a	n/a	n/a	n/a	n/a	n/a	n/a	n/a	n/a	The alternative proposal is that the municipal standard for street names on kerbs remain in effect.
		Streets in Oaktree Village (new development) does not have streetlights	All the streets in Oak Tree Village have streetlights designed by the consultant according to SANS 10098-1. Public lighting	Not Applicable	Infrastructure Services	Electrical Services	Local	n/a	n/a	n/a	n/a	n/a	n/a	\(\text{\ti}\text{\texi{\text{\texi{\text{\ti}}}\titt{\text{\text{\text{\text{\text{\text{\text{\text{\text{\text{\ti}}\tittt{\text{\text{\text{\text{\texi}\text{\text{\text{\texit}\titt{\text{\texi}\tittt{\text{\texi}\tittt{\text{\texi}\	n/a	n/a	n/a	On completion of the investigation, lighting in the public open spaces will be installed in 2023/24 financial year.



					WARD PRIOF	RITIES: WARD 5												
IDP		Description of	Key	Unit of		linka na ka	nal / ial / Local/		Deliv	erable '	Target			Perfor	mance	Rating		Departmental Comment
Ref No	Ward Priority	Description of Ward Priority	Performance Deliverables	Measurement	Linkage to Directorate	Linkage to Department	(National / Provincial / District / Local	2022/23	2023/24	2024/25	2025/26	2026/27	2022/23	2023/24	2024/25	2025/26	2026/27	
TBC	Priority 4: Access to housing	Identify land in Jonkershoek and Ida's Valley for future housing projects and development	Ida's Valley: After the completion of Erf 9445, Lindida of 166 GAP-housing and Jonkershoek	Not Applicable	Planning and Economic Development	Integrated Human Settlements	Local	⊕	n/a	n/a	n/a	n/a	n/a	n/a	n/a	n/a	n/a	Ida's Valley: After the completion of Erf 9445 and Lindida of 166 GAP-housing, no further land has been identified on the Housing Pipeline. The municipality is in the process of obtaining development rights on land known as the Northern Extension, which is earmarked to accommodate ±4 000 – 5 000 housing opportunities. Jonkershoek: The municipality has appointed the Housing Development Agency (HDA) to assist and finalise the transfer of land from the National Department of Public Works and Infrastructure (NDoPW&I) to the municipality. The HDA is currently assessing if there is a possibility of land parcels for housing development.
		Provision of house addresses/numbers and formalise Baobab Street, The Ridge, Ida's Valley	The Ridge is a private development	Not Applicable	Planning and Economic Development	Land Use Management	locd	n/a	n/a	n/a	n/a	n/a	n/a	8	n/a	n/a	n/a	



					WARD PRIOR	RITIES: WARD 5												
IDP			Key				ial / ial / .ocal/		Deliv	erable '	[arget			Perfor	mance	Rating		Departmental Comment
Ref No	Ward Priority	Description of Ward Priority	Performance Deliverables	Unit of Measurement	Linkage to Directorate	Linkage to Department	(National / Provincial , District / Loc	2022/23	2023/24	2024/25	2025/26	2026/27	2022/23	2023/24	2024/25	2025/26	2026/27	·
		One security camera is to be installed at the four ways stop at the entrance to The Ridge. One security camera is to be installed at the old Asla building site in Hillside Village, Helderberg Street	Installation of CCTV cameras is done per the CCTV Camera Master Plan and is funding- dependent	Not Applicable	Community and Protection Services	Protection Services	Local	n/a	n/a	n/a	n/a	n/a	n/a	n/a	n/a	n/a	n/a	A progress report is to be provided during the September 2024 public participation process.
	Priority 5:	Provide information about the CCTV Cameras Masterplan	Council document not for public information	Not Applicable	Community and Protection Services	Protection Services	Local	n/a	n/a	n/a	n/a	n/a	n/a	n/a	n/a	n/a	n/a	Information related to the CCTV Cameras Masterplan not for public information, but for internal use and application.
TBC	Safety and Security	Provide information on the procedures to follow to access CCTV footage	Procedures to follows as per the current CCTV Policy	Not Applicable	Community and Protection Services	Protection Services	Local	n/a	n/a	n/a	n/a	n/a	n/a	n/a	n/a	n/a	n/a	A progress report is to be provided during the September 2024 public participation process.
		Reviewing of the allocation of radios to Neighbourhood watches (NHW)	Allocation of radios is for accredited NHW	Not Applicable	Community and Protection Services	Protection Services	Local	n/a	n/a	n/a	n/a	n/a	n/a	n/a	n/a	n/a	n/a	Allocation of Law Enforcement radios is for accredited NHW.
		Investigation of better communication methods between the NHW and the police station	Request to be submitted to SAPS	Not Applicable	Community and Protection Services	Protection Services	Local	n/a	n/a	n/a	n/a	n/a	n/a	n/a	n/a	n/a	n/a	The NHW Liaison Officer in the Department: Law Enforcement also assists with communication.



					WARD PRIOR	ITIES: WARD 5												
IDP			Key				ial / ial / ocal/		Deliv	erable 1	(arget			Perfor	mance	Rating		Departmental Comment
Ref No	Ward Priority	Description of Ward Priority	Performance Deliverables	Unit of Measurement	Linkage to Directorate	Linkage to Department	(National / Provincial / District / Local/	2022/23	2023/24	2024/25	2025/26	2026/27	2022/23	2023/24	2024/25	2025/26	2026/27	
		Monitoring of ashtray animals posing danger to livestock in the Jonkershoek area	Report complaints to the Control Room	Not Applicable	Community and Protection Services	Protection Services	Local	n/a	n/a	n/a	n/a	n/a	n/a	n/a	n/a	n/a	n/a	Law Enforcement will act in relation to stray animals in response to the complaints received from the control room.
		Closing of the channels on the open space behind Hillside Village in Ida's Valley	Conduct an assessment on the closing of the channels on the open space behind Hillside Village in Ida's Valley	Number of assessments conducted on the closing of the channels on the open space behind Hillside Village in Ida's Valley by 30 June	Infrastructure Services	Roads, Transport and Storm Water (RTS)	Local	n/a	n/a	n/a	1	n/a	n/a	n/a	n/a	n/a	n/a	Addressing the current flood priorities.



					WARD PRIOR	ITIES: WARD 5												
IDP			Key				ial / ial / ocal/		Delive	erable 1	[arget			Perfor	mance	Rating		Departmental Comment
Ref No	Ward Priority	Description of Ward Priority	Performance Deliverables	Unit of Measurement	Linkage to Directorate	Linkage to Department	(Nation Provinc District / L	2022/23	2023/24	2024/25	2025/26	2026/27	2022/23	2023/24	2024/25	2025/26	2026/27	
		Streetlights are to be installed on Helshoogte Road, behind The Ridge, in the direction of Pniël	The road is a provincial road function, and it is responsible for the management and maintenance of streetlights. A service level agreement is being finalised where the Stellenbosch Municipality will be tasked with managing and maintaining the streetlight infrastructure on behalf of provincial engineers. This process is not finalised yet and is currently with the Municipal Manager.	Not Applicable	Infrastructure Services	Electrical Services	Local	n/a	n/a	n/a	n/a	n/a	n/a	②	n/a	n/a	n/a	The possibility exists that Helshoogte Road will be illuminated as a result of the Botmanskop Development intersection. This is possible only if the intersection lighting formed part of the development rights agreement that was signed between the municipality and the developer. If Botmanskop Development does not require lighting at the intersection, the municipality will include the stretch of road into the three-year streetlight infrastructure upgrade project that will attend to all the areas taken over by Stellenbosch Municipality from Eskom and provincial roads that have recently been taken over by Stellenbosch Municipality.

9.5.6 Ward Priorities: Ward 6



Ward 6: Cllr. Nateshia Mcombring

Table 107: Ward 6 – Ward Priorities

					Project Rating
©	Project completed.	(4)	Project in progress.	8	Not completed / No budget available / District Function / Provincial Function

					WARD PRIOR	RITIES: WARD 6												
							I / istrict /		Deli	/erable	e Targe	ı		Perfo	rmance I	Rating		Departmental
IDP Ref No	Ward Priority	Description of Ward Priority	Key Performance Deliverables	Unit of Measurement	Linkage to Directorate	Linkage to Department	(National / Provincial / Dist	2022/23	2023/24	2024/25	2025/26	2026/27	2022/23	2023/24	2024/25	2025/26	2026/27	Comment
		Installation of a Close Circuit Camera on Old Helshoogte Park	Installation of CCTV cameras is done per the CCTV Camera Master Plan and is funding- dependent	Not Applicable	Community and Protection Services	Protection Services	Local	n/a	n/a	n/a	The installation of additional cameras could not take place due to a delay in the CCTV camera tender process.							
		Installation of a Close Circuit Camera at the Main Road 5 (Traffic lights on the corner of Helshoogte Road and R44)	Installation of CCTV cameras is done per the CCTV Camera Master Plan and is funding- dependent	Not Applicable	Community and Protection Services	Protection Services	Local	n/a	n/a	n/a	The installation of additional cameras could not take place due to a delay in the CCTV camera tender process.							
TB C	Priority 1: Safety and Security	New camera installation on the corner of Rustenburg Road and Sonnebloem Street	Installation of CCTV cameras is done per the CCTV Camera Master Plan and is funding- dependent	Not Applicable	Community and Protection Services	Protection Services	Local	n/a	n/a	n/a	The installation of additional cameras could not take place due to a delay in the CCTV camera tender process.							
		Use of building at the Community Market as a Satellite Police Station	Satellite police stations are a Provincial function and will render the purpose for which this facility was erected redundant. It is unlikely that the facility is feasible to be used as a satellite station due to the	Not Applicable	Community and Protection Services	Protection Services	Provincial	n/a	n/a	n/a	n/a	n/a	8	n/a	n/a	n/a	n/a	The municipality will refer the request for a satellite police station to SAPS.



					WARD PRIO	RITIES: WARD 6												
							I/ istrict/		Deli	verable	e Targe	ıt.		Perfo	rmance I	Rating		Departmental
IDP Ref No	Ward Priority	Description of Ward Priority	Key Performance Deliverables	Unit of Measurement	Linkage to Directorate	Linkage to Department	(National / Provincial / Dist	2022/23	2023/24	2024/25	2025/26	2026/27	2022/23	2023/24	2024/25	2025/26	2026/27	Comment
			requirements of such a facility by SAPS.															
		More visibility and regular patrols of Police and Law Enforcement officials on all roads, Sports Grounds and farms in the ward. If the budget allows use Neighbourhoods Watches and pay them a stipend.	Conduct sporadic crime prevention operations within the WCO24	Number of sporadic crime prevention operations conducted within the WCO24 by 30 June	Community and Protection Services	Protection Services	Local	n/a	92	n/a	n/a	n/a	n/a	n/a	n/a	n/a	n/a	A progress report is to be provided during the September 2023 public participation process. The payment of a stipend will set a precedent, as all neighbourhood watch members will want payment, which is not in the budget.
		Cleaning and fencing (Clearview or Betafence) of all Electricity Boxes in the ward.	Bloekom Avenue and Helshoogte is complete.	Not Applicable	Infrastructure Services	Electrical Services	Local	n/a	n/a	n/a	n/a	n/a	n/a	©	n/a	n/a	n/a	The project is anticipated to be completed in the 2023/24 financial year. Hotspots: in front of Ida's Valley Primary School in Bloekom Avenue; a miniature substation between Old Helshoogte Road and Helshoogte Road opposite Beltane; Madrassa in Protea Street and the corner of Kahler Street; and on the corner of Weber Street and Old Helshoogte Road.
		Installation of a traffic mirror in front of Rustenburg house in Rustenburg Road and the house opposite the open-air gym on the corner of Kahler Street and Sonneblom Street	Conduct an assessment	Number of assessment to be conducted by 30 June	Infrastructure Services	Roads, Transport and Storm Water (RTS)	Local	n/a	n/a	1	n/a	n/a	n/a	n/a	n/a	n/a	n/a	



					WARD PRIO	RITIES: WARD 6												
IDP							al/ District/		Deliv	/erable	e Targe	ŧ		Perfo	rmance l	Rating		Departmental
Ref No	Ward Priority	Description of Ward Priority	Key Performance Deliverables	Unit of Measurement	Linkage to Directorate	Linkage to Department	(National / Provincial / District /	2022/23	2023/24	2024/25	2025/26	2026/27	2022/23	2023/24	2024/25	2025/26	2026/27	Comment
		Regular pruning of trees hanging over electricity wires in the roads in Ward 6 as the need required	Branches were pruned as when required according to the APO	Not Applicable	Community and Protection Services	Community Services	Local	n/a	n/a	n/a	n/a	n/a	n/a	@	n/a	n/a	n/a	Another inspection was conducted to verify whether more pruning is required. The trees that were identified will be pruned within the next 2 months.
		Request traffic lights on the turn-off from Kromme Rhee Road in the direction of Koelenhoff and turn- off from Elsenburg (near Kanonkop)	Submission of a report to the Western Cape Provincial Government	Number of reports submitted to Western Cape Provincial Government by 30 June	Infrastructure Services	Roads, Transport and Storm Water (RTS)	Provincial	n/a	n/a	1	n/a	n/a	n/a	8	n/a	n/a	n/a	This road falls under the Provincial Road Authority.
TB C	Priority 2: Infrastructure	Pedestrian crossing between Nietvoorbij and Timerlea Farm on R44	Submission of a report to the Western Cape Provincial Government	Number of reports submitted to Western Cape Provincial Government by 30 June	Infrastructure Services	Roads, Transport and Storm Water (RTS)	Provincial	n/a	1	n/a	n/a	n/a	8	n/a	n/a	n/a	n/a	This road falls under the Provincial Road Authority.



					WARD PRIO	RITIES: WARD 6												
							ıl / istrict /		Deliv	/erable	e Targe	•		Perfo	rmance F	Rating		Departmental
IDP Ref No	Ward Priority	Description of Ward Priority	Key Performance Deliverables	Unit of Measurement	Linkage to Directorate	Linkage to Department	(National Provincial / Dis	2022/23	2023/24	2024/25	2025/26	2026/27	2022/23	2023/24	2024/25	2025/26	2026/27	Comment
		A pedestrian Traffic light on Helshoogte Road near Spar in the direction of The Safe House, Stellenbosch Primary and Stellenbosch High School / Footbridge in Helshoogte Road for people to utilise when going to Spar instead of crossing the Main Road (Helshoogte Road)	Conduct a feasibility assessment on Helshoogte Road.	Number of feasibility assessments conducted on the Helshoogte Road by 30 June.	Infrastructure Services	Roads, Transport and Storm Water (RTS)	Local	n/a	n/a	n/a	1	n/a	n/a	n/a	n/a	n/a	n/a	The road falls under the Provincial Road Authority. The municipality will relay the request to the provincial government and provide possible feedback by 30 March 2025.
		Pedestrian crossing between Remhoogte and Lavinir on the R44	Submission of a report to the Western Cape Provincial Government	Number of reports submitted to Western Cape Provincial Government by 30 June	Infrastructure Services	Roads, Transport and Storm Water (RTS)	Provincial	n/a	n/a	1	n/a	n/a	n/a	n/a	n/a	n/a	n/a	This road is within the Provincial Road Authority. A progress report is to be provided during the September 2024 public participation process.
		Warning sign board indicating pupils are crossing the R44 near the second entrance of Cloetesville near Nietvoorbij in the direction of Klapmuts	Submission of a report to the Western Cape Provincial Government	Number of reports submitted to Western Cape Provincial Government by 30 June	Infrastructure Services	Roads, Transport and Storm Water (RTS)	Provincial	n/a	n/a	1	n/a	n/a	n/a	n/a	n/a	n/a	n/a	This road is within the Provincial Road Authority. A progress report is to be provided during the September 2024 public participation process.
		Warning sign boards indicate pupils are crossing the R44 on both sides near Remhoogte and Lavinir	Submission of a report to the Western Cape Provincial Government	Number of reports submitted to Western Cape Provincial Government by 30 June	Infrastructure Services	Roads, Transport and Storm Water (RTS)	Provincial	n/a	n/a	1	n/a	n/a	n/a	n/a	n/a	n/a	n/a	This road is within the Provincial Road Authority. A progress report is to be provided during the September 2024 public participation process.



					WARD PRIO	RITIES: WARD 6												
IDP							al / District /		Deli	verable	e Targe	†		Perfo	rmance F	Rating		Departmental
Ref No	Ward Priority	Description of Ward Priority	Key Performance Deliverables	Unit of Measurement	Linkage to Directorate	Linkage to Department	(National / Provincial / Distr	2022/23	2023/24	2024/25	2025/26	2026/27	2022/23	2023/24	2024/25	2025/26	2026/27	Comment
		Replacement of current outdated sewerage pumps in Luckhoff Street and Baker Street	Ida's Valley is a high-lying area and is not dependent on sewer pumps. Ida's Valley is serviced by gravity sewers	Not Applicable	Infrastructure Services	Water and Wastewater Services	Local	n/a	n/a	n/a	As well as in the following streets, if required: Moffat Street Hahn Street, Weber Street, Tindall Street, Juffenburg Street, Kahler Street, Rustenburg Road, Erasmussmith Street, Desch Street, Lelie Street, Sonnebloem Street, Old Helshoogte Road, Botmanskop Road, Speler Street, Dahlia Street, Protea Road, and Bloekom Avenue.							
		Parking Embayment in front of Old Apostolic Church in Luckhoff Street to help ease the parking problem of dropping and picking up pupils of Ida's Valley Primary School	Conduct a feasibility assessment	Number of feasibility assessments conducted by 30 June.	Infrastructure Services	Roads, Transport and Storm Water (RTS)	Local	n/a	n/a	n/a	A progress report is to be provided during the September 2024 public participation process.							
		Paint the Bus shelters in the ward which is covered by graffiti	The respective department will investigate	Not applicable	Infrastructure Services	Roads, Transport and Storm Water (RTS)	Local	n/a	n/a	n/a	A progress report is to be provided during the September 2024 public participation process.							
		Regular cleaning of the drains to prevent overflowing during rainy conditions for the winter readiness programme. As well for the readiness programme during summer	The cleaning of drains forms part of the departmental operational plan	Not applicable	Infrastructure Services	Roads, Transport and Storm Water (RTS)	Local	n/a	n/a	n/a	A progress report is to be provided during the September 2024 public participation process.							



					WARD PRIO	RITIES: WARD 6												
							l/ istrict/		Deliv	/erable	e Targe	t		Perfo	rmance F	Rating		Departmental
IDP Ref No	Ward Priority	Description of Ward Priority	Key Performance Deliverables	Unit of Measurement	Linkage to Directorate	Linkage to Department	(National , Provincial / Dis	2022/23	2023/24	2024/25	2025/26	2026/27	2022/23	2023/24	2024/25	2025/26	2026/27	Comment
		Regular maintenance and repairs of all streetlights in Ward 6	Ongoing maintenance is done when reported by residents	Not applicable	Infrastructure Services	Electrical Services	Local	n/a	n/a	n/a	n/a	The contact numbers for complaints are: 021 808 8343/8957/8214, engineering.services@stel lenbosch.gov.za, or alternatively, after hours: 021 808 8890, control room: 079 622 4722.						
		Construct sidewalks for the following: Moffat, Hahn, Weber, Erasmussmith, Baker, Desch S, Botmanskop, Speler, Dahlia Streets	Conduct an assessment for phase implementation	Number of assessments conducted for phase implementati on by 30 June	Infrastructure Services	Roads, Transport and Storm Water (RTS)	Local	n/a	1	n/a	n/a	n/a	n/a	©	n/a	n/a	n/a	The NMT network is extended annually, taking into account the NMT Masterplan, community requests, and available resources. A report is compiled on the annual implementation of NMT.
		Upgrading and resealing of roads and potholes as required in the ward	Conduct an assessment for the upgrade and reseal of roads and potholes	Number of assessments conducted for the upgrade and reseal of roads and potholes by 30 June	Infrastructure Services	Roads, Transport and Storm Water (RTS)	Local	1	n/a	n/a	n/a	n/a	n/a	n/a	n/a	n/a	n/a	Phased implementation, taking into account road condition and funding, of a portion of Jefernbruch Street was completed in February 2024.
		More regular basic cutting of grass on all sidewalks in Moffat, Hahn, Weber, Tindall, Juffenburg, Kahler, Luckhoff, Rustenburg Road, Erasmussmith, Baker, Desch, Lelie, Botmanskop Road, Speler, Protea, Bloekom, Avenue not only the six weeks cycle on, parks and Main Roads	Conduct an investigation	Number of investigations conducted by 30 August	Infrastructure Services Community and Protection Services	Roads, Transport and Storm Water (RTS) Community Services	Local	n/a	n/a	1	n/a	n/a	n/a	n/a	n/a	n/a	n/a	A progress report is to be provided during the September 2024 public participation process.



					WARD PRIO	RITIES: WARD 6												
							l/ istrict/		Deli	verable	e Targe	ıt		Perfo	rmance	Rating		Departmental
IDP Ref No	Ward Priority	Description of Ward Priority	Key Performance Deliverables	Unit of Measurement	Linkage to Directorate	Linkage to Department	(National / Provincial / District /	2022/23	2023/24	2024/25	2025/26	2026/27	2022/23	2023/24	2024/25	2025/26	2026/27	Comment
		Tar of public parking next to the Ida's Valley Public Library and Ward Office	Conduct an assessment for the construction of a formalised public parking next to Ida's Valley Public Library and Ward Office	Number of assessments conducted for the construction of a formalised public parking next to Ida's Valley Public Library and Ward Office by 30 June	Infrastructure Services	Roads, Transport and Storm Water (RTS)	Local	n/a	n/a	n/a	1	n/a	n/a	n/a	n/a	n/a	n/a	An alternative proposal is that gravel surfaces be kept and maintained in good condition, as resources are focused on other parking areas approved for development.
TB C	Priority 3: LED (Planning)	Request Waterproof covers for Ida's Valley Community Market to allow residents to use the facility as a hall and through all weather conditions	Submission of progress reports on Councilapproved catalytic initiatives and / or special projects to the Director: Planning and Economic Development	Number of quarterly progress reports on Council-approved catalytic initiatives and / or special projects submitted to the Director: Planning and Economic Development	Planning and Economic Development	Development Planning	Local	2	n/a	An item was tabled on 23 August 2023 to obtain Council's authorisation for the Municipal Manager to start the prescribed public participation process as per Chapter 4 of the Municipal Asset Transfer Regulations, with the view that a call for proposal process takes place to outsource the management / use of the Cloetesville, Ida's Valley, and Klapmuts Informal Trading Hubs.								



					WARD PRIO	RITIES: WARD 6												
							I / istrict /		Deli	verable	e Targe	t		Perfo	mance F	ating		Departmental
IDP Ref No	Ward Priority	Description of Ward Priority	Key Performance Deliverables	Unit of Measurement	Linkage to Directorate	Linkage to Department	(National / Provincial / Dis	2022/23	2023/24	2024/25	2025/26	2026/27	2022/23	2023/24	2024/25	2025/26	2026/27	Comment
TB C	Priority 4: Community Development	Support and funding for Skills Development (Arts and Crafts) / Reading / Mathematics / Science and other Soft Skills Programmes through the Operational Budget of Ward Allocation (First Aid and Learners Licence Training)	Annual Grant - In Aid applications to support these services financially are paid up to the value of R 5 000 000.	Not Applicable	Community and Protection Services	Community Development	Local	n/a	Applications closed on 2 December 2022 for the 2023/24 financial year. A new call for proposals will be advertised during September / October 2023. Applications closed in December 2023 and are currently in the assessment phase for approval by the Council as part of the draft budget process for the 2024/25 financial year.									
TB C	Priority 4: Community Development	Conduct a Need and Cost Analysis for a Frail Care Centre in WCO24	The Department: Community Development indicated it would assist with the following: Access to a list of existing resources in the community that could be accessed by Stellumthombo, VGK Church, Stellcare, and Co- Create Hub	Not Applicable	Community and Protection Services	Community Development	Provincial	n/a	The ward councillor indicated that she is willing to network with these resources to see whether the projects can be implemented. The priority is referred to as DSD, as this falls within their mandate. A need analysis will be conducted with the elderly clubs within the WCO24 in 2024/2025.									
TB C	Priority 5: Recreation and Sport	Tar the entrances of the Ida's Valley Sport Grounds	Scraping of the entrances of Ida's Valley Sports ground will be incorporated into maintenance programmes	Not Applicable	Community and Protection Services	Community Services	Local	n/a	There is material on-site to assist with road maintenance. A progress report is to be provided during the September 2024 public participation process.									



					WARD PRIO	RITIES: WARD 6												
							I / istrict /		Deli	/erable	e Targe	t		Perfo	mance F	Rating		Departmental
IDP Ref No	Ward Priority	Description of Ward Priority	Key Performance Deliverables	Unit of Measurement	Linkage to Directorate	Linkage to Department	(National , Provincial / Dis	2022/23	2023/24	2024/25	2025/26	2026/27	2022/23	2023/24	2024/25	2025/26	2026/27	Comment
		More bins around Sonnebloem Street Parkie	Installation of bins at Sonnebloem Street Park	Number of bins installed at Sonnebloem Street Park by 30 June	Community and Protection Services	Community Services	Local	n/a	2	n/a	n/a	n/a	n/a	n/a	n/a	n/a	n/a	A progress report is to be provided during the April 2024 public participation process.
		Upgrade seating in the stadium with recycling chairs or wooden panels	There are no available funds on the current MTREF	Not Applicable	Community and Protection Services	Community Services	Local	n/a	n/a	n/a	n/a	n/a	8	n/a	n/a	n/a	n/a	A consultation must also be conducted with the Sport Council.
		Replacement of vibracrete wall with a solid wall / Clear View Fencing on the Ida's Valley Sport Grounds	The fencing has been installed with a beta fence	Not Applicable	Community and Protection Services	Community Services	Local	n/a	n/a	n/a	n/a	n/a	n/a	n/a	n/a	n/a	n/a	There are no available funds on the current MTREF for the solid wall.
		Upgrade of lights on the Rugby fields	Upgrade of the Ida's Valley sports fields' floodlights	Number of the Ida's Valley sports fields' floodlights upgraded by 30 June	Community and Protection Services	Community Services	Local	n/a	n/a	4	n/a	n/a	n/a	n/a	n/a	n/a	n/a	Funding has been obtained to upgrade the floodlights and the floodlight poles. The work will commence in the 2023/24 financial year.
		Upgrade of the Cricket fields	Upgrade the Ida's Valley cricket Field practise nets	Number of Ida's Valley cricket Field practice nets upgraded by 30 June	Community and Protection Services	Community Services	Local	n/a	n/a	n/a	n/a	n/a	n/a	=	n/a	n/a	n/a	The project is 80% complete.
		Maintain and upgrade the BMX Track and purchase Bicycles as recreational equipment	Routine maintenance is being done at the BMX Track as in the Maintenance Plan	Not Applicable	Community and Protection Services	Community Services	Local	n/a	n/a	n/a	n/a	n/a	=	n/a	n/a	n/a	n/a	A progress report is to be provided during the September 2024 public participation process.



					WARD PRIO	RITIES: WARD 6												
							al / District /		Deliv	verable	: Targe	•		Perfo	mance F	Rating		Departmental
IDP Ref No	Ward Priority	Description of Ward Priority	Key Performance Deliverables	Unit of Measurement	Linkage to Directorate	Linkage to Department	(Nationa Provincial / D	2022/23	2023/24	2024/25	2025/26	2026/27	2022/23	2023/24	2024/25	2025/26	2026/27	Comment
		Five (5) giant rubberised Chessboard Sets (size of board 30,5 cm; squares 24 x 24 boards) Recreational Equipment for the use of 3 Primary Schools and 1 High School in the Ward. As well as for Ida's Valley Public Library for Skills Development and Recreational purposes	The Sections: Library Services, Sport and the Ward Councillor will investigate the possibility to create a project in the next financial year to support chess development	Not Applicable	Community and Protection Services	Community Services	Local	n/a	The Sections: Library Services, Sport, and the Ward Councillor will investigate the possibility of creating a project in the 2024/25 financial year to support chess development.									
		Conduct a feasibility study for the planning of a new rugby clubhouse	Funds will be requested for the 2024/25 financial year	Not Applicable	Community and Protection Services	Community Services	Local	n/a	A progress report is to be provided during the September 2024 public participation process.									
		Conduct regular maintenance of the facilities of the sports field in Ida's Valley	This is part of the fixture and maintenance plan	Not Applicable	Community and Protection Services	Community Services	Local	n/a	A progress report is to be provided during the April 2024 public participation process.									
		Request first aid equipment set and one stretch per sport code	Funds will be requested for the 2024/25 financial year	Not Applicable	Community and Protection Services	Community Services	Local	n/a	A progress report is to be provided during the September 2024 public participation process.									





9.5.7 Ward Priorities: Ward 7

Ward 7: Cllr. Annemarie Ferns

Table 108: Ward 7- Ward Priorities

					Project Rating
©	Project completed.	<u> </u>	Project in progress.	8	Not completed / No budget available / District Function / Provincial Function

				WAR	D PRIORITIES: W	ARD 7												
IDP							al / ial /		Deliv	erable 1	arget			Perfor	mance	Rating		Departmental
Ref No	Ward Priority	Description of Ward Priority	Key Performance Deliverables	Unit of Measurement	Linkage to Directorate	Linkage to Department	(National / Provincial ,	2022/23	2023/24	2024/25	2025/26	2026/27	2022/23	2023/24	2024/25	2025/26	2026/27	Comment
		Implementation of traffic calming	and safety measures o	at the intersection o	f Martinson- and	Endler Streets.												
		The painting of a pedestrian crossing and providing signage on Martinson Road, across from the Junior Academy, allow parents and children safe access across this busy road	The department will conduct an assessment	Not Applicable	Infrastructure Services	Roads, Transport and Storm Water (RTS)	Local	n/a	n/a	n/a	n/a	n/a	n/a	©	n/a	n/a	n/a	Completed.
TBC	Priority 1: Roads and Transport	Speedily implementation of traffic calming measures as recommended by the Ward Committee and included in the consultant's final plan. The proposed date is January / February 2023	Implementation of traffic calming and safety measures at the intersection of Martinson- and Endler Streets	Number of traffic calming, and safety measures implemented at the intersection of Martinson- and Endler Streets 30 June	Infrastructure Services	Roads, Transport and Storm Water (RTS)	Local	1	n/a	n/a	n/a	n/a	n/a	©	n/a	n/a	n/a	Completed.
		Create a safe environment for all pedestrians and cyclists	Implementation of traffic calming and safety measures at the intersection of Martinson- and Endler Streets	Number of traffic calming, and safety measures implemented at the intersection of Martinson- and Endler Streets 30 June	Infrastructure Services	Roads, Transport and Storm Water (RTS)	Local	1	n/a	n/a	n/a	n/a	n/a	©	n/a	n/a	n/a	Completed.
		Speeding of vehicles and not stopping at the pedestrian crossing on Martinson Road	Conduct sporadic crime prevention	Number of sporadic crime prevention	Community and	Protection Services	a Co	n/a	92	n/a	n/a	n/a	n/a	n/a	n/a	n/a	n/a	Sporadic enforcement is conducted. Outer



				WAR	D PRIORITIES: W	ARD 7												
IDP							al/ ial/		Delive	erable T	arget			Perfor	mance	Rating		Departmental
Ref No	Ward Priority	Description of Ward Priority	Key Performance Deliverables	Unit of Measurement	Linkage to Directorate	Linkage to Department	(National Provincial	2022/23	2023/24	2024/25	2025/26	2026/27	2022/23	2023/24	2024/25	2025/26	2026/27	Comment
		causes a dangerous situation for school children that needs to cross the road	operations within the WCO24	operations conducted within the WCO24 by 30 June	Protection Services													area covered due to staff shortage.
		More frequent law enforcement is required around the schools during peak periods to ensure a better flow of traffic and to prevent illegal parking	Conduct sporadic crime prevention operations within the WCO24	Number of sporadic crime prevention operations conducted within the WCO24 by 30 June	Community and Protection Services	Protection Services	Local	n/a	92	n/a	n/a	n/a	n/a	n/a	n/a	n/a	n/a	Sporadic enforcement is conducted. Outer area covered due to staff shortage.
		Implement traffic calming measur	res for Cluver Road, Ma		ershoek Road, O	mega Street, and s	treets in	Simons	wyk.									
		Carry out ITS traffic calming plan for Ward 7 in conjunction with the ward committee. Introduce other measures i.e. home zone concepts rather than speedbumps. Speedbumps are only effective for small vehicles	Conduct an assessment for the implementation of traffic calming measures in Cluver Road, Martinson Road, Jonkershoek Road, Omega Street, and streets in Simonswyk	Number of assessments conducted for the implementatio n of traffic calming measures in Cluver Road, Martinson Road, Jonkershoek Road, Omega Street, and streets in Simonswyk by 30 June	Infrastructure Services	Roads, Transport and Storm Water (RTS)	Local	n/a	n/a	n/a	1	n/a	n/a	n/a	n/a	n/a	n/a	There are not sufficient resources to accommodate all the traffic calming requests in the ward or in the municipality before 2027. Alternative proposals for traffic calming are being investigated, such as the official lowering of speed limits in residential areas and CDBs.
		Implementation of the Non-Motor	ised Transport (NMT) po		Vard 7.													TI NIV.T. 1
		Investigate the option to have separate cycle and pedestrian roads on opposite sides of the road in Martinson Road	Conduct an assessment for the completion of the cycle and pedestrian road from Jannasch Street	Number of assessments conducted for the completion of the cycle and pedestrian road from Jannasch Street by 30 June	Infrastructure Services	Roads, Transport and Storm Water (RTS)	Local	n/a	n/a	n/a	1	n/a	n/a	n/a	n/a	n/a	n/a	The NMT network is extended annually, taking into account the NMT Masterplan, community requests, and available resources. A report is compiled on the annual implementation of NMT.



				WAR	D PRIORITIES: W	ARD 7												
IDP							ial / ial /		Delive	erable T	arget			Perfor	mance	Rating		Departmental
Ref No	Ward Priority	Description of Ward Priority	Key Performance Deliverables	Unit of Measurement	Linkage to Directorate	Linkage to Department	(National Provincial	2022/23	2023/24	2024/25	2025/26	2026/27	2022/23	2023/24	2024/25	2025/26	2026/27	Comment
		Prevent vehicles from driving over, turning on or parking on pedestrian / cycle paths	mplement cycle lanes on Martinson Street	Number of cycle lanes implemented on Martinson Street by 31 June	Infrastructure Services	Roads, Transport and Storm Water (RTS)	Local	n/a	1	n/a	n/a	n/a	n/a	n/a	n/a	n/a	n/a	The NMT network is extended annually, taking into account the NMT Masterplan, community requests, and available resources. A report is compiled on the annual implementation of NMT.
		Make provision in the budget for more cycle lanes as per approved plan	The NMT network is extended annually taking into account the NMT Masterplan, community request and available resources	Not Applicable	Infrastructure Services	Roads, Transport and Storm Water (RTS)	Local	n/a	n/a	n/a	n/a	n/a	n/a	n/a	n/a	n/a	n/a	A report is compiled on the annual implementation of NMT.
		Expand the cycle tract in Martinson and Merriman Roads	The NMT network is extended annually taking into account the NMT Masterplan, community request and available resources	Not Applicable	Infrastructure Services	Roads, Transport and Storm Water (RTS)	Local	n/a	n/a	n/a	n/a	n/a	n/a	n/a	n/a	n/a	n/a	A report is compiled on the annual implementation of NMT.
		Investigate the option to have a secure underground cycle parking	The NMT network is extended annually taking into account the NMT Masterplan, community request and available resources	Not Applicable	Infrastructure Services	Roads, Transport and Storm Water (RTS)	Local	n/a	n/s	n/a	n/a	n/a	n/a	n/a	n/a	n/a	n/a	A report is compiled on the annual implementation of NMT.
		Reverse direction of Jannasch Stre	et.															
		Implement a public participation process to determine whether most	Conduct a public participation process for the	Number of public participation	Infrastructure Services	Roads, Transport and	a Co	n/a	1	n/a	n/a	n/a	n/a	n/a	n/a	n/a	n/a	This project requires management approval for the



				WAR	D PRIORITIES: W	ARD 7												
IDP							al / al /		Delive	erable i	(arget			Perfor	mance	Rating		Departmental
Ref No	Ward Priority	Description of Ward Priority	Key Performance Deliverables	Unit of Measurement	Linkage to Directorate	Linkage to Department	(National Provincial	2022/23	2023/24	2024/25	2025/26	2026/27	2022/23	2023/24	2024/25	2025/26	2026/27	Comment
		people agree to the reversing of the street	reversing of Jannasch Street	processes conducted for the reversing of Jannasch Street by 31 December		Storm Water (RTS)												public participation process to start in December 2024.
		Implement the reversal of Jannasch Street once agreed to through public participation	Implement the reverse direction in Jannasch Street as per the public participation outcome	Number of reverse directions implemented in Jannasch Street as per the public participation outcome by 31 December	Infrastructure Services	Roads, Transport and Storm Water (RTS)	Local	n/a	n/a	1	n/a	This project requires management approval for the public participation process to start in December 2024.						
		Formalise the parking area on the	northern side of Steller	nbosch High Schoo	ıl.													
		Create a more permanent surface for the area. Currently, the area is full of surface roots and potholes which become mudholes during the winter.	Conduct a concept and feasibility study for a formalised area on the northern side of Stellenbosch High School	Number of concept and feasibility studies conducted for a formalised area on the northern side of Stellenbosch High School by 30 June	Infrastructure Services	Roads, Transport and Storm Water (RTS)	Local	n/a	n/a	n/a	1	n/a	n/a	n/a	n/a	n/a	n/a	Land on the northern side of the school is municipal property and will requires a council decision, and must be utilised for public purposes, report by June 2026, area will be neatly maintained until council decision.
		Create parking bays for busses, like those at Coetzenburg.	Conduct an assessment on the creation of parking bays for busses	Number of assessments conducted on the creation of parking bays for busses by 30 June	Infrastructure Services	Roads, Transport and Storm Water (RTS)	Local	n/a	n/a	n/a	1	n/a	n/a	n/a	n/a	n/a	n/a	The land on the northern side of the school is municipal property and will require a Council decision. It must be utilised for public purposes; report by June 2026; the area will be neatly maintained until a Council decision.



				WAR	D PRIORITIES: W	ARD 7												
IDP							al /		Delive	erable 1	arget			Perfor	mance	Rating		Departmental
Ref No	Ward Priority	Description of Ward Priority	Key Performance Deliverables	Unit of Measurement	Linkage to Directorate	Linkage to Department	(National Provincial	2022/23	2023/24	2024/25	2025/26	2026/27	2022/23	2023/24	2024/25	2025/26	2026/27	Comment
		Increase the length of the drop- off zone.	Conduct an assessment of the increase in the length of the drop- off zone	Number of assessments conducted on the increasing of the length of the drop–off zone by 30 June	Infrastructure Services	Roads, Transport and Storm Water (RTS)	Local	n/a	n/a	n/a	1	n/a	n/a	n/a	n/a	n/a	n/a	The land on the northern side of the school is municipal property and will require a Council decision. It must be utilised for public purposes; report by June 2026; the area will be neatly maintained until a Council decision.
		Prevent trucks from bypassing the speedbump on Merriman Road by driving across the parking area. Prevent cars from driving into and turning on the pedestrian / cycle path.	Issue Section 341 fines	Number of Section 341 fines issued in terms of the Criminal Procedure Act, measured quarterly	Community and Protection Services	Protection Services	Local	12000	n/a	n/a	n/a	n/a	n/a	n/a	n/a	n/a	n/a	The KPI and target refer to all fines issued, not only those to which the ward priority refers.
		Prevent the hook-off of large trailers in the parking area	Issue Section 341 fines	Number of Section 341 fines issued in terms of the Criminal Procedure Act, measured quarterly	Community and Protection Services	Protection Services	Local	12000	n/a	n/a	n/a	n/a	n/a	n/a	n/a	n/a	n/a	The KPI and target refer to all fines issued, not only those to which the ward priority refers.
		The Ward wishes to investigate the	e Home Zone concept	within Ward 7.														
		Discuss the concept with all relevant parties, gaining knowledge and understanding about what the community wants and what they are willing to contribute towards the project.	Conduct an assessment of the concept	Number of Assessments conducted of the concept by 30 June	Infrastructure Services	Roads, Transport and Storm Water (RTS)	Local	n/a	n/a	n/a	n/a	1	n/a	n/a	n/a	n/a	n/a	The Woon Erf (Home Zone) concept is currently being implemented and gaining knowledge through this process. It is noted that the road layout network must be changed to make woonerf more effective. By June 2027, a report on the assessment will be ready.



				WAF	RD PRIORITIES: W	ARD 7												
IDP							al / al /		Delive	erable T	arget			Perfor	mance	Rating		Departmental
Ref No	Ward Priority	Description of Ward Priority	Key Performance Deliverables	Unit of Measurement	Linkage to Directorate	Linkage to Department	(National , Provincial	2022/23	2023/24	2024/25	2025/26	2026/27	2022/23	2023/24	2024/25	2025/26	2026/27	Comment
		Installation of a mini circle on the intersection of Omega and Uitsig Streets as per department of transport guidelines	Not sufficient resources to accommodate all the traffic calming request in the ward or the Municipality before 2027	Not Applicable	Infrastructure Services	Roads, Transport and Storm Water (RTS)	Local	n/a	n/a	n/a	n/a	n/a	n/a	n/a	n/a	n/a	n/a	Alternative proposals for traffic calming are being investigated, such as the official lowering of speed limits in residential areas and CBDs.
		Construction of chicane midway in the upper section of Omega Street, between Uitsig Street and Rozendal Avenue	Not sufficient resources to accommodate all the traffic calming request in the ward or in the Municipality before 2027	Not Applicable	Infrastructure Services	Roads, Transport and Storm Water (RTS)	Local	n/a	n/a	n/a	n/a	n/a	n/a	n/a	n/a	n/a	n/a	Alternative proposals for traffic calming are being investigated, such as the official lowering of speed limits in residential areas and CDBs.
		Installation of 2 speed signs of 35km/h at the entrances of Omega Street	Such signage is not enforceable	Not Applicable	Infrastructure Services	Roads, Transport and Storm Water (RTS)	Local	n/a	n/a	n/a	n/a	n/a	n/a	n/a	n/a	n/a	n/a	Alternative proposal to continue with the process for the official lowering of speed limits in residential areas and CDBs.
		Analyse and evaluate the effects of the Home Zone concept after implementation, to demonstrate successes and to determine where alternatives are required.	Conduct an assessment of the concept	Number of Assessments conducted of the concept by 30 June	Infrastructure Services	Roads, Transport and Storm Water (RTS)	Local	n/a	n/a	n/a	n/a	1	n/a	n/a	n/a	n/a	n/a	The Woon Erf (Home Zone) concept is currently being implemented and gaining knowledge through this process. It is noted that the road layout network must be changed to make woonerf more effective. An assessment report will be compiled by June 2027.



				WAR	D PRIORITIES: W	ARD 7												
IDP							al /		Delive	erable T	arget			Perfor	mance	Rating		Departmental
Ref No	Ward Priority	Description of Ward Priority	Key Performance Deliverables	Unit of Measurement	Linkage to Directorate	Linkage to Department	(National Provincial	2022/23	2023/24	2024/25	2025/26	2026/27	2022/23	2023/24	2024/25	2025/26	2026/27	Comment
		Investigate and implement mini- circles in Martinson and Merriman Avenue at Crossing of Jannasch/Merriman Avenue	Not sufficient resources to accommodate all the traffic calming request in the ward or in the municipality before 2027	Not Applicable	Infrastructure Services	Roads, Transport and Storm Water (RTS)	Local	n/a	n/a	n/a	n/a	n/a	n/a	n/a	n/a	n/a	n/a	Alternative proposals for traffic calming are being investigated, such as the official lowering of speed limits in residential areas and CDBs.
		Investigate and implement mini circles in Martinson and Merriman Avenue , at the crossing of Martinson/Omega and Jonkershoek Road	Not sufficient resources to accommodate all the traffic calming request in the ward or in the municipality before 2027	Not Applicable	Infrastructure Services	Roads, Transport and Storm Water (RTS)	Local	n/a	n/a	n/a	n/a	n/a	n/a	n/a	n/a	n/a	n/a	Alternative proposals for traffic calming are being investigated, such as the official lowering of speed limits in residential areas and CDBs.
		Investigate and implement mini circles in Martinson and Merriman Avenue , at the crossing of Martinson/Morkel streets	Not sufficient resources to accommodate all the traffic calming request in the ward or in the municipality before 2027	Not Applicable	Infrastructure Services	Roads, Transport and Storm Water (RTS)	Local	n/a	n/a	n/a	n/a	n/a	n/a	n/a	n/a	n/a	n/a	Alternative proposals for traffic calming are being investigated, such as the official lowering of speed limits in residential areas and CDBs.
		Installation of traffic lights at the intersection of Simonsberg Road and Helshoogte Road	Conduct an assessment for the installation of traffic lights	Number of assessment conducted for the installation of traffic lights by 31 December	Infrastructure Services	Roads, Transport and Storm Water (RTS)	Local	n/a	n/a	n/a	n/a	n/a	n/a	n/a	n/a	n/a	n/a	Assessment to be carried out by December 2026
		Water tariffs: Fair treatment is required concerning the municipal reading of water meters. Residents should first be informed by the Municipality about irregular readings instead of just billing them. Unknown underground leaks may be the cause of the problem and not just over-usage. The current water tariff scale should be revised urgently to acceptable levels for all.	The Leak Rebate Policy is strictly followed	Not Applicable	Infrastructure Services	Water and Wastewater Services	Local	n/a	n/a	n/a	n/a	n/a	n/a	n/a	n/a	n/a	n/a	Residents should be informed that all rebate applications are approved depending on compliance with the Leak Rebate Policy.



				WAR	D PRIORITIES: W	ARD 7												
IDP							al /		Delive	erable T	arget			Perfor	mance	Rating		Departmental
Ref No	Ward Priority	Description of Ward Priority	Key Performance Deliverables	Unit of Measurement	Linkage to Directorate	Linkage to Department	(National , Provincial	2022/23	2023/24	2024/25	2025/26	2026/27	2022/23	2023/24	2024/25	2025/26	2026/27	Comment
		Correct and consistent water meter readings are required. Municipal officials should be more helpful when residents approach them for assistance with a bill that is incorrect.																
		Replace old water pipelines in Lanzerac and Rheezucht streets, Thibault Street needs to be prioritised. Mostertsdrift is the oldest suburb in Stellenbosch therefore has the oldest water pipes infrastructure	Replacement of water pipelines in Lanzerac and Rheezucht Streets and Thibault Street needs to be prioritised	Not Applicable	Infrastructure Services	Water and Wastewater Services	Local	n/a	n/a	n/a	n/a	n/a	n/a	n/a	n/a	n/a	n/a	Responsible department to provide feedback.
		Safety at Botmaskop																
	Briggity 2:	The erection of a security fence along a section of the Helshoogte Pass.	Installation of a security fence along the Helshoogte Pass on the Botmaskop side	Number of security fences installed along the Helshoogte Pass on Botmaskop side by 30 June	Community and Protection Services	Community Services	Local	1	n/a	n/a	n/a	n/a	n/a	=	n/a	n/a	n/a	The project in progress will be completed by 2024. A progress report is to be provided during the September 2024 public participation process.
TBC	Priority 2: Safety and Security	Implement safety measures for hikers and cyclists. These may include the establishment of a Neighbourhood Watch for the area, where volunteers can patrol the area during certain hours when most people are using the nature area. These measures can be communicated to the public through social media and signboards.	The establishment of NWH is the mandate of the Department of Policing Oversight and Community Safety (POCS)	Not Applicable	Community and Protection Services	Community Services	Local	n/a	n/a	n/a	n/a	n/a	n/a	n/a	n/a	n/a	n/a	The establishment of an NHW is in progress. Experience challenges with members signing the pledge.



				WAR	D PRIORITIES: W	ARD 7												
IDP							al/ ial/		Delive	erable T	arget			Perfor	mance	Rating		Departmental
Ref No	Ward Priority	Description of Ward Priority	Key Performance Deliverables	Unit of Measurement	Linkage to Directorate	Linkage to Department	(National Provincial	2022/23	2023/24	2024/25	2025/26	2026/27	2022/23	2023/24	2024/25	2025/26	2026/27	Comment
		The installation of cameras in key positions must also be investigated	Installation of CCTV cameras is done per the CCTV Camera Master Plan and is funding- dependent	Not Applicable	Community and Protection Services	Community Services	Local	n/a	n/a	n/a	n/a	n/a	n/a	n/a	n/a	n/a	n/a	A progress report was provided during the September 2023 public participation process.
		Cleaning up of Beltana depot (Me	etal sheets gathered by	Red Ants).														
		Find an alternative site for the storage of the metal sheets, away from any neighbourhood	Completed	Not Applicable	Community and Protection Services	Community Services	Local	©	n/a	n/a	n/a	n/a	n/a	n/a	n/a	n/a	n/a	Completed.
		Remove and clean up all building material and relocate it to the new site	Beltana depot is the only site of the municipality, therefore closing it is not feasible	Not Applicable	Community and Protection Services	Community Services	Local	n/a	n/a	n/a	n/a	n/a	n/a	n/a	n/a	n/a	n/a	Closing the site is not feasible.
		Prevent any late-night dumping activities until completion of the clean up	Beltana depot is the only site of the municipality	Not Applicable	Community and Protection Services	Community Services	Local	n/a	n/a	n/a	n/a	n/a	n/a	n/a	n/a	n/a	n/a	Closing of the site is not feasible.
		Improve security at the Hangbrug	main entrance gate a	nd along the river o	down to Kolonies	land.												
		Investigate the option to move the fence and gate to create a larger parking area for vehicles, preventing any vehicle from driving and parking close to the river. The vehicles will be in view of security officers on duty, controlling alcohol and drug abuse when visitors carry their goods to the Hangbrug / Brummer Park area	Further discussions will be facilitated with the ward councillor to determine the feasibility of the request	Not Applicable	Community and Protection Services	Community Services	Local	n/a	n/a	n/a	n/a	n/a	n/a	n/a	n/a	n/a	n/a	A progress report is to be provided during the April 2024 public participation process.



				WAR	D PRIORITIES: W	ARD 7												
IDP							al / al /		Delive	erable 1	arget			Perfor	mance	Rating		Departmental
Ref No	Ward Priority	Description of Ward Priority	Key Performance Deliverables	Unit of Measurement	Linkage to Directorate	Linkage to Department	(National Provincial	2022/23	2023/24	2024/25	2025/26	2026/27	2022/23	2023/24	2024/25	2025/26	2026/27	Comment
		Hangbrug main entrance gate and along the river down to Koloniesland: Security officers must be on duty over weekends during high season and control visitors actively	Meetings was conducted to engage the ward councillor and Community Representatives	Not Applicable	Community and Protection Services	Community Services	Local	n/a	n/a	n/a	n/a	n/a	n/a	n/a	n/a	n/a	n/a	Servitude in place for the identified area. Sporadic enforcement is being done, especially during weekends and festive season.
		Waste management at the Hangb	rug and Brummer Park	•														
		Issuing a sufficient number of rubbish bins for peak usage	There are sufficient bins. During the festive period, the frequency of cleaning is increased	Not Applicable	Community and Protection Services	Community Services	Local	n/a	n/a	n/a	n/a	n/a	n/a	n/a	n/a	n/a	n/a	The department is looking at alternative waste minimisation measures.
		Cleaning of bins over weekends during high season. Cleaning of the bins on Monday mornings	There are sufficient bins. During the festive period, the frequency of cleaning is increased	Not Applicable	Community and Protection Services	Community Services	Local	n/a	n/a	n/a	n/a	n/a	n/a	n/a	n/a	n/a	n/a	The department is looking at alternative waste minimisation measures.
		Regular cleaning of riverbanks and in the river on Monday mornings, removing bottles, plastics, and paper	Regular cleaning is part of the maintenance programme	Not Applicable	Community and Protection Services	Community Services	Local	n/a	n/a	n/a	n/a	n/a	n/a	n/a	n/a	n/a	n/a	
		Repair erosion	The SCM process is in progress	Not Applicable	Community and Protection Services	Community Services	Local	n/a	n/a	n/a	n/a	n/a	n/a	=	n/a	n/a	n/a	A progress report is to be provided during the April 2024 public participation process.
		Replace fencing that was damaged during flooding	The fencing was replaced	Not Applicable	Community and Protection Services	Community Services	Local	n/a	n/a	n/a	n/a	n/a	n/a	©	n/a	n/a	n/a	Completed.



				WAR	D PRIORITIES: W	ARD 7												
IDP							al /		Delive	erable 1	arget			Perfor	mance	Rating		Departmental
Ref No	Ward Priority	Description of Ward Priority	Key Performance Deliverables	Unit of Measurement	Linkage to Directorate	Linkage to Department	(National / Provincial ,	2022/23	2023/24	2024/25	2025/26	2026/27	2022/23	2023/24	2024/25	2025/26	2026/27	Comment
		Toilet facilities at the Hangbrug.																
		The placement of movable toilets near the Hangbrug over weekends in the high season. Regularly providing toilet paper over weekends.	The service provider, Mshengu Toilet Hire, delivered two mobile toilets to Brummer Park in Karindal	Not Applicable	Infrastructure Services	Water and Wastewater Services	Local	n/a	n/a	n/a	n/a	n/a	n/a	n/a	n/a	n/a	n/a	The municipality has a term tender contractor in place.
		Applications.																
		The planning department takes too long to process building applications. The current process should be investigated, and measures put in place to ensure a quicker response. Regular communication with applicants during the process is required, informing them of the progress made, expected timeline and completion date of the application	BPAMS version 2 has been implemented as of 01 July 2022 and the Section: Building Development is undergoing a business process investigation to improve the workflow	Not Applicable	Planning and Economic Development	Development management	Local	n/a	n/a	n/a	n/a	n/a	n/a	n/a	n/a	n/a	n/a	The Section: Building Development is in the process of acquiring additional capacity.
		Jan Marais Park																
TBC	Priority 3: Environment	Implementation of the EMP as of June 2022	EMPs have been completed.	Not Applicable	Community and Protection Services	Community Services	Local	n/a	n/a	n/a	n/a	n/a	n/a	n/a	n/a	n/a	n/a	Implementation is ongoing.



				WAR	D PRIORITIES: W	ARD 7												
IDP							ial /		Delive	erable 1	arget			Perfor	mance	Rating		Departmental
Ref No	Ward Priority	Description of Ward Priority	Key Performance Deliverables	Unit of Measurement	Linkage to Directorate	Linkage to Department	(National ,	2022/23	2023/24	2024/25	2025/26	2026/27	2022/23	2023/24	2024/25	2025/26	2026/27	Comment
		Creating a new parking area for Jan Marais Park on Merriman Avenue. See the Jan Marais Nature Reserve: Northern Entrance Complex Plan	The Department: Community Services will implement the plan that Community Services commissioned for the entrance and parking area to Marais Street Nature Reserve	Not Applicable	Community and Protection Services	Community Services	Local	n/a	n/a	n/a	n/a	n/a	n/a	n/a	n/a	n/a	n/a	A progress report is to be provided during the April 2024 public participation. process.
		Appoint a manager / supervisor for Jan Marais Park	The post is on the current microstructure but is unfunded	Not Applicable	Community and Protection Services	Community Services	Local	n/a	n/a	n/a	n/a	n/a	n/a	n/a	n/a	n/a	n/a	The post is on the current microstructure but is unfunded.
		Improve the infrastructure, namely the replacement / installation of irrigation for sections of the park and replace old fences and gates	Irrigation FQ 67/23 is currently being evaluated for the appointment of a contractor. All gates were replaced in the last financial year. Fencing: The department is looking for funding	Not Applicable	Community and Protection Services	Community Services	Local	n/a	n/a	n/a	n/a	n/a	n/a	n/a	n/a	n/a	n/a	A progress report is to be provided during the April 2024 public participation. process.
		Improve security and implement regular foot patrols throughout the park	Foot patrols are happening daily	Not Applicable	Community and Protection Services	Community Services	Local	n/a	n/a	n/a	n/a	n/a	(4)	<u>@</u>	n/a	n/a	n/a	Foot patrols are conducted daily.
		Upgrade De Jonker Park for the el	derly and other visitors.															



				WAR	D PRIORITIES: W	ARD 7												
IDP							al/ ial/		Delive	erable 1	arget			Perfor	mance	Rating		Departmental
Ref No	Ward Priority	Description of Ward Priority	Key Performance Deliverables	Unit of Measurement	Linkage to Directorate	Linkage to Department	(National Provincial	2022/23	2023/24	2024/25	2025/26	2026/27	2022/23	2023/24	2024/25	2025/26	2026/27	Comment
		Investigate the option to establish a low-maintenance labyrinth on this site	Further discussions will be facilitated with the ward councillor to determine the feasibility of the request	Not Applicable	Community and Protection Services	Community Services	Local	n/a	n/a	n/a	n/a	n/a	n/a	n/a	n/a	n/a	n/a	A progress report is to be provided during the April 2024 public participation. process.
		Improve the uneven surfaces of the park	Further discussions will be facilitated with the ward councillor to determine the feasibility of the request	Not Applicable	Community and Protection Services	Community Services	Local	n/a	n/a	n/a	n/a	n/a	n/a	n/a	n/a	n/a	n/a	A progress report is to be provided during the April 2024 public participation. process.
		Regular cutting of the grass	Further discussions will be facilitated with the ward councillor to determine the feasibility of the request	Not Applicable	Community and Protection Services	Community Services	Local	n/a	n/a	n/a	n/a	n/a	n/a	n/a	n/a	n/a	n/a	A progress report is to be provided during the April 2024 public participation. process.
		Create a few beds and plant water-wise plants	Further discussions will be facilitated with the ward councillor to determine the feasibility of the request	Not Applicable	Community and Protection Services	Community Services	Local	n/a	n/a	n/a	n/a	n/a	n/a	n/a	n/a	n/a	n/a	A progress report is to be provided during the April 2024 public participation. process.
		Construct hard footpaths to benches, suitable for wheelchairs	Further discussions will be facilitated with the ward councillor to determine the feasibility of the request	Not Applicable	Community and Protection Services	Community Services	Local	n/a	n/a	n/a	n/a	n/a	n/a	n/a	n/a	n/a	n/a	A progress report is to be provided during the April 2024 public participation. process.



				WAR	D PRIORITIES: W	ARD 7												
IDP							ial /		Delive	erable T	arget			Perfor	mance	Rating		Departmental
Ref No	Ward Priority	Description of Ward Priority	Key Performance Deliverables	Unit of Measurement	Linkage to Directorate	Linkage to Department	(National Provincial	2022/23	2023/24	2024/25	2025/26	2026/27	2022/23	2023/24	2024/25	2025/26	2026/27	Comment
		Install rubbish bins	Further discussions will be facilitated with the ward councillor to determine the feasibility of the request	Not Applicable	Community and Protection Services	Community Services	Local	n/a	n/a	n/a	n/a	n/a	n/a	n/a	n/a	n/a	n/a	A progress report is to be provided during the April 2024 public participation. process.
		Watering and feeding of trees and plants	Further discussions will be facilitated with the ward councillor to determine the feasibility of the request	Not Applicable	Community and Protection Services	Community Services	Local	n/a	n/a	n/a	n/a	n/a	n/a	n/a	n/a	n/a	n/a	A progress report is to be provided during the April 2024 public participation. process.
		Consider more gravel and less grassy areas	Further discussions will be facilitated with the ward councillor to determine the feasibility of the request	Not Applicable	Community and Protection Services	Community Services	Local	n/a	n/a	n/a	n/a	n/a	n/a	n/a	n/a	n/a	n/a	A progress report is to be provided during the April 2024 public participation. process.
		Arboretum at Uniepark																
		Revise the existing plan for the Arboretum and focus on hardy trees, better suited for the conditions	There are no funds available in the current budget for the 2022/23 financial year for the development of an Arboretum in Uniepark	Not Applicable	Community and Protection Services	Community Services	Local	n/a	n/a	n/a	n/a	n/a	n/a	n/a	n/a	n/a	n/a	Funds will be requested in the 2024/25 financial year for the project. If approved, the request will be investigated.



				WAR	D PRIORITIES: W	ARD 7												
IDP							al/ ial/		Delive	erable 1	arget			Perfor	mance	Rating		Departmental
Ref No	Ward Priority	Description of Ward Priority	Key Performance Deliverables	Unit of Measurement	Linkage to Directorate	Linkage to Department	(National , Provincial	2022/23	2023/24	2024/25	2025/26	2026/27	2022/23	2023/24	2024/25	2025/26	2026/27	Comment
		Investigate the option to build footpaths and prevent erosion on the down-hill sections	There are no funds available in the current budget for the 2022/23 financial year for the development of an Arboretum in Uniepark	Not Applicable	Community and Protection Services	Community Services	Local	n/a	n/a	n/a	n/a	n/a	n/a	n/a	n/a	n/a	n/a	Funds will be requested in the 2024/25 financial year for the project. If approved, the request will be investigated.
		The installation of a few more benches	There are no funds available in the current budget for the 2022/23 financial year for the development of an Arboretum in Uniepark	Not Applicable	Community and Protection Services	Community Services	Local	n/a	n/a	n/a	n/a	n/a	n/a	n/a	n/a	n/a	n/a	Funds will be requested in the 2024/25 financial year for the project. If approved, the request will be investigated.
		Repair the riverbank at the divide	r sluice of the Mill Strea	m on the Eerste Riv	er.													
		Repair the erosion before heavy rains occur, preventing any further damage from taking place. The work undertaken so far was not done sufficiently enough	Conduct an assessment to repair the riverbank at the divider sluice of the Mill Stream on the Eerste River	Number of assessments conducted to repair the riverbank at the divider sluice of the Mill Stream on the Eerste River by 30 June.	Infrastructure Services	Roads, Transport and Storm Water (RTS)	Local	1	n/a	n/a	n/a	n/a	n/a	n/a	n/a	n/a	n/a	Assessment to be conducted by 30 June 2023.
		Rehabilitation of trees in Ward 7.																
		Replant on open spaces where trees have died, with other Oak species such as Quercus acutissima, etc	The municipality is in the process of investigating the request	Not Applicable	Community and Protection Services	Community Services	Local	n/a	n/a	n/a	n/a	n/a	n/a	n/a	n/a	n/a	n/a	The municipality is in the process of investigating this request.



				WAR	RD PRIORITIES: W	ARD 7												
IDP							al/ ial/		Delive	erable I	arget			Perfor	mance	Rating		Departmental
Ref No	Ward Priority	Description of Ward Priority	Key Performance Deliverables	Unit of Measurement	Linkage to Directorate	Linkage to Department	(National Provincial	2022/23	2023/24	2024/25	2025/26	2026/27	2022/23	2023/24	2024/25	2025/26	2026/27	Comment
		Pruning off low-hanging branches in streets	Branches were pruned as when required according to the APO	Not Applicable	Community and Protection Services	Community Services	Local	n/a	n/a	n/a	n/a	n/a	n/a	n/a	n/a	n/a	n/a	Branches were pruned as needed, according to the APO.
		Cutting of bushes and shrubs in W	ard 7.															
		Cutting off vegetation on street corners and along roads which obstructs the view of traffic, cyclists, and pedestrian	Sidewalk Accessibility Policy has been compiled and approved by the Council	Not Applicable	Infrastructure Services Community and Protection Services	Roads, Transport and Storm Water (RTS) Community Services	Local	n/a	n/a	n/a	n/a	n/a	n/a	n/a	n/a	n/a	n/a	Vegetation encroachment on sidewalks throughout the municipality is receiving priority.
		Forfeited funds																
		Feedback is required regarding the funds from Department: Environment Affairs which was forfeited when the contract was terminated in October 2019	Funds were paid back to the Provincial Department of Environmental Affairs	Not Applicable	Community and Protection Services	Community Services	Local	n/a	n/a	n/a	n/a	n/a	©	n/a	n/a	n/a	n/a	Funds were paid back to the Provincial Department of Environmental Affairs.
		The IDP public participation process during September / October is too rushed and more time is required	The IDP public participation process is legislated by the MSA and its regulations	Not Applicable	Office of the MM	Good Governance	Local	n/a	n/a	n/a	n/a	n/a	n/a	n/a	n/a	n/a	n/a	The consultative process normally takes 21 calendar days. The public participation process for September was 22 days, with an additional day for sector organisations to submit their input during the sector engagement.
ТВС	Priority 4: Electrical Services	Repair faulty lights in the park adjacent to CampusKey in Universiteitsoord	Official purchase order received 12/02/2024	Not Applicable	Infrastructure Services	Electrical Services	Local	n/a	n/a	n/a	n/a	n/a	n/a	n/a	n/a	n/a	n/a	The implementation will commence on 19 February 2024.



				WAR	D PRIORITIES: W	ARD 7												
IDP							al / al /		Delive	erable T	arget			Perfor	mance	Rating		Departmental
Ref No	Ward Priority	Description of Ward Priority	Key Performance Deliverables	Unit of Measurement	Linkage to Directorate	Linkage to Department	(National , Provincial	2022/23	2023/24	2024/25	2025/26	2026/27	2022/23	2023/24	2024/25	2025/26	2026/27	Comment
		Resurfacing of Rowan, Van der Stel, Kommandeurs- and Reyger Streets	Conduct an assessment for Resurfacing of Rowan, Van der Stel, Kommandeurs- and Reyger Streets	Number of assessments conducted for Resurfacing of Rowan, Van der Stel, Kommandeurs - and Reyger Streets by 30 June	Infrastructure Services	Roads, Transport and Storm Water (RTS)	Local	n/a	1	n/a	n/a	n/a	n/a	@	n/a	n/a	n/a	Partially complete. Remaining roads are scheduled for the annual next resealing programme.
TBC	Priority 5 : Roads and	Painting of road names in Ward 7	Painting of road names in Ward 7	Number of road names painted in Ward 7 by 30 June	Infrastructure Services	Roads, Transport and Storm Water (RTS)	Local	1	n/a	n/a	n/a	n/a	n/a	©	n/a	n/a	n/a	Completed.
.50	Transport	Paint speedbumps to make them more visible to motorists	Painting of speedhumps	Number of speedhumps painted by 30 June	Infrastructure Services	Roads, Transport and Storm Water (RTS)	Local	n/a	n/a	n/a	n/a	n/a	@	©	n/a	n/a	n/a	Completed.
		Make sidewalks in Universiteitsoord more accessible for students / pedestrians	Implementation of NMT Intervention	Number of NMT interventions implemented by 30 June	Infrastructure Services	Roads, Transport and Storm Water (RTS)	Local	n/a	1	n/a	n/a	n/a	@	©	n/a	n/a	n/a	Completed. public participation process.
		Cleaning of side-drains and drains on roads from March to May and again from October to December	Clean side-drains and drains in Ward 7	Number of side-drains and drains cleaned in Ward 7 by 30 June	Infrastructure Services	Roads, Transport and Storm Water (RTS)	Local	1	n/a	n/a	n/a	n/a	n/a	n/a	n/a	n/a	n/a	The cleaning of drains is scheduled annually in April 2024. September 2023 public participation



				WAR	D PRIORITIES: W	ARD 7												
IDB							<u> </u>		Delive	erable 1	arget			Perfor	mance	Rating		Departmental
IDP Ref No	Ward Priority	Description of Ward Priority	Key Performance Deliverables	Unit of Measurement	Linkage to Directorate	Linkage to Department	(National / Provincial /	2022/23	2023/24	2024/25	2025/26	2026/27	2022/23	2023/24	2024/25	2025/26	2026/27	Comment
		Close all entrances at the green zone at Botmaskop, for private vehicles	Further discussions will be facilitated with the ward councillor	Not Applicable	Community and Protection Services	Community Services	Local	n/a	n/a	n/a	n/a	n/a	n/a	n/a	n/a	n/a	n/a	The request will be discussed with the ward councillor to indicate all the areas that are being referred to. The municipality must keep in mind that the nature area must be able to accommodate not only municipal vehicles but also other private vehicles, for example, ambulances for emergencies.



9.5.8 Ward Priorities: Ward 8

Ward 8: Cllr. Carli Van Wyk Table 109: Ward 8 – Ward Priorities **Project Rating** 0

©	© Project completed. © Project in progress. 😮 Not completed / No budget available / District Function / Provincial Function																	
WARD PRIORITIES: WARD 8																		
IDP	Ward Priority	Description of Ward Priority	Key Performance Deliverables	Unit of Measurement	Linkage to Directorate	Linkage to Department	(National / Provincial / District / Local/	Deliverable Target				Performance Rating					Departmental	
Ref No								2022/23	2023/24	2024/25	2025/26	2026/27	2022/23	2023/24	2024/25	2025/26	2026/27	Comment
	Priority 1: Safety and Security	Address burglary and petty theft	This is a function of the South African Police Services (SAPS)	Not Applicable	Community and Protection Services	Protection Services	Local	n/a	n/a	n/a	n/a	n/a	n/a	n/a	n/a	n/a	n/a	Sporadic joint operations are held as per the SSP planning meeting to address by-law offences and criminal activities. Members are also deployed intermittently to assist with enforcement.
TBC		Investigate and repair the quality of street lighting on all streets in Ward 8	Investigation completed	Not Applicable	Infrastructure Services	Electrical Services	Local	n/a	n/a	n/a	n/a	n/a	n/a	©	n/a	n/a	n/a	Completed.
		Collaborate with Campus Security and other stakeholders to ensure community members are informed and aware of safety and security measures in Ward 8	Conduct sporadic crime prevention operations within the WCO24	Number of sporadic crime prevention operations conducted within the WCO24 by 30 June	Community and Protection Services	Protection Services	Local	n/a	92	n/a	n/a	n/a	n/a	n/a	n/a	n/a	n/a	Campus Security is a stakeholder in the Stellenbosch Safety Partnership and forms part of weekly SSP meetings where crimerelated feedback is shared, and enforcement is planned.



WARD PRIORITIES: WARD 8																		
IDP	Ward Priority	Description of Ward Priority	Key Performance Deliverables	Unit of Measurement	Linkage to Directorate	Linkage to Department	(National / Provincial / District / Local/	Deliverable Target					Performance Rating					Departmental
Ref No								2022/23	2023/24	2024/25	2025/26	2026/27	2022/23	2023/24	2024/25	2025/26	2026/27	Comment
		Increase the visibility of patrols in Ward 8	Conduct sporadic crime prevention operations within the WCO24	Number of sporadic crime prevention operations conducted within the WCO24 by 30 June	Community and Protection Services	Protection Services	Local	n/a	92	n/a	n/a	n/a	n/a	n/a	n/a	n/a	n/a	Sporadic joint operations are held as per the SSP planning meeting to address by-law offences and criminal activities. Members are also deployed intermittently to assist with enforcement.
TBC	Priority 2: Infrastructure Services	Investigate alternative methods of transport in Ward 8	Approval of the final CITP	Number of final CITPs approved by 31 July	Infrastructure Services	Roads, Transport and Storm Water (RTS)	Local	n/a	1	n/a	n/a	n/a	n/a	n/a	n/a	n/a	n/a	The CITP has been completed and approved and contains the municipality's Transport Strategy.
		Speedbump at Hofmeyer Street in front of Lydia Residence	Conduct an assessment for the construction of a speedbump at Hofmeyer Street in front of Lydia Residence	Number of assessments conducted by 31 December	Infrastructure Services	Roads, Transport and Storm Water (RTS)	Local	n/a	n/a	1	n/a	n/a	n/a	n/a	n/a	n/a	n/a	An assessment will be conducted by December 2024.
		Focus on the safety of cycling in Ward 8	The NMT network is extended annually in terms of the NMT Master Plan	Not Applicable	Infrastructure Services	Roads, Transport and Storm Water (RTS)	Local	n/a	n/a	n/a	n/a	n/a	n/a	n/a	n/a	n/a	n/a	The CITP has been completed and approved and contains the municipality's Transport Strategy.
		Look into upgrading pedestrian walkways in Ward 8.	Pedestrian walkways will be assessed	Not Applicable	Infrastructure Services	Roads, Transport and Storm Water (RTS)	Local	n/a	n/a	n/a	n/a	n/a	n/a	n/a	n/a	n/a	n/a	This will form part of the municipality's annual NMT upgrade programme.



					WARD PRIOR	ITIES: WARD 8												
IDP			Key				al / ial / ocal/		Delive	rable T	arget			Perfori	nance	Rating		Departmental
Ref No	Ward Priority	Description of Ward Priority	Performance Deliverables	Unit of Measurement	Linkage to Directorate	Linkage to Department	(National / Provincial , District / Loco	2022/23	2023/24	2024/25	2025/26	2026/27	2022/23	2023/24	2024/25	2025/26	2026/27	Comment
		Investigate the possibility of safer cycling lanes in Merriman Lane	The NMT network is extended annually in terms of the NMT Master Plan	Not Applicable	Infrastructure Services	Roads, Transport and Storm Water (RTS)	Local	n/a	n/a	n/a	n/a	A progress report is to be provided during the April 2024 public participation process.						
		Approach provincial government to reduce speed limit in Merriman Lane	Investigations also underway for possible speed limit reduction in Municipal area	Not Applicable	Infrastructure Services	Roads, Transport and Storm Water (RTS)	Local	n/a	n/a	n/a	n/a	Implementation of cycle lanes and possible speed reductions is to be tabled by the province by December 2024.						
		Add signage at safe pedestrian crossings at Merriman Road	Completed	Not Applicable	Infrastructure Services	Roads, Transport and Storm Water (RTS)	Local	n/a	n/a	n/a	n/a	n/a	n/a	©	n/a	n/a	n/a	Completed.
	Priority 3: Community Development	Address issue of homelessness and encourage give responsible campaign	The Stellenbosch Homeless Forum was successfully established in 2023	Not Applicable	Community and Protection Services	Community Development	Local	n/a	n/a	n/a	n/a	Baseline surveys were conducted in Ward 8 with people who are homeless to understand the reality of homelessness in Stellenbosch. The survey findings and analysis were completed on 18 October 2023 and the outcome is available on request. "Give responsibly" campaigns continue amongst stakeholders and within the community.						



					WARD PRIOR	ITIES: WARD 8												
IDP			Key				al / ial / ocal/		Delive	rable T	arget			Perfor	nance	Rating		Departmental
Ref No	Ward Priority	Description of Ward Priority	Performance Deliverables	Unit of Measurement	Linkage to Directorate	Linkage to Department	(National / Provincial / District / Local/	2022/23	2023/24	2024/25	2025/26	2026/27	2022/23	2023/24	2024/25	2025/26	2026/27	Comment
		Focus on environmental sustainability civic education in Ward 8	Further discussions will be facilitated with the ward councillar to determine the feasibility of the request	Not Applicable	Community and Protection Services	Community Services	Local	n/a	A progress report is to be provided during the April 2024 public participation process.									
TBC	Priority 4: Open spaces and environmental sustainability	Enforcement of environmental by- laws in Stellenbosch	Attend to all reported environmental by-law transgressions in WC024	Percentage of reported environmental by-law transgressions attended in WC024 quarterly.	Community and Protection Services	Community Services	Local	n/a	100%	n/a	A progress report is to be provided during the September 2024 public participation process.							
		Ensure flowerpots are maintained	Replacement of vegetation in pots in Victoria Street	Number of annual replacements of vegetation in pots in Victoria Street.	Community and Protection Services	Community Services	Local	1	1	1	1	1	n/a	n/a	n/a	n/a	n/a	A progress report is to be provided during the September 2024 public participation process.

9.5.9 Ward Priorities: Ward 9



Table 110: Ward 9 – Ward Priorities

					Project Rating
©	Project completed.	<u> </u>	Project in progress.	8	Not completed / No budget available / District Function / Provincial Function

					WARD PRIOF	RITIES: WARD 9												
IDP			Key				al / al / ocal/		Deliv	erable 1	[arget			Perfor	mance	Rating		Departmental Comment
Ref No	Ward Priority	Description of Ward Priority	Performance Deliverables	Unit of Measurement	Linkage to Directorate	Linkage to Department	(National / Provincial / District / Local/	2022/23	2023/24	2024/25	2025/26	2026/27	2022/23	2023/24	2024/25	2025/26	2026/27	Departmental Comment
TBC	Priority 1: Safety and	Security cameras at regular intervals in Ward 9	Installation of CCTV cameras is done per the CCTV Camera Master Plan and is funding- dependent	Not Applicable	Community and Protection Services	Protection Services	Local	n/a	n/a	n/a	n/a	n/a	n/a	n/a	n/a	n/a	n/a	
	Security	Monitoring of cameras in Ward 9	This is part of the Control room's daily operation function	Not Applicable	Community and Protection Services	Protection Services	Local	n/a	n/a	n/a	n/a	n/a	n/a	n/a	n/a	n/a	n/a	
TBC	Priority 2: Safety and	Universally accessible sidewalks and pavements and improvement of uneven pavements in Ward 9	The NMT network is extended annually taking into account the NMT Masterplan, community request and available resources	Not Applicable	Infrastructure Services	Roads, Transport and Storm Water (RTS)	Local	n/a	n/a	n/a	n/a	n/a	n/a	n/a	n/a	n/a	n/a	A report is compiled on the annual implementation of NMT.
	Security	Traffic calming with raised pedestrian crossing outside Utopia Retirement Home at the top of Dorp Street – Pastorie Street	Not feasible due to policy road alignment and safety concerns, therefore the request cannot be supported	Not Applicable	Infrastructure Services	Roads, Transport and Storm Water (RTS)	Local	n/a	n/a	n/a	n/a	n/a	8	n/a	n/a	n/a	n/a	The request is not feasible.



					WARD PRIOF	RITIES: WARD 9												
IDP		December of	Key	11-11-5		Unton a de	ional / incial / / Local/		Deliv	erable i	Target .			Perfor	mance	Rating		Departmental Comment
Ref No	Ward Priority	Description of Ward Priority	Performance Deliverables	Unit of Measurement	Linkage to Directorate	Linkage to Department	(Natior Provinc District / L	2022/23	2023/24	2024/25	2025/26	2026/27	2022/23	2023/24	2024/25	2025/26	2026/27	·
		Traffic calming with raised pedestrian crossing on Dorp Street, corner of Andringa and Helderberg Streets	Conduct an investigation for alternative traffic calming measures on Dorp Street, the corner of Andringa and Helderberg Streets	Number of investigations conducted for alternative traffic calming measures on Dorp Street, the corner of Andringa and Helderberg Streets by 30 June	Infrastructure Services	Roads, Transport and Storm Water (RTS)	Local	n/a	n/a	1	n/a	n/a	n/a	n/a	n/a	n/a	n/a	An assessment will be conducted by 30 June 2025.
		Visible street names on poles and the side of buildings on street comers in Ward 9.	Alternative proposal is that municipal standard for street names on kerbs - remain in effect and be repainted periodically	Not Applicable	Infrastructure Services	Roads, Transport and Storm Water (RTS)	Local	n/a	n/a	n/a	n/a	n/a	n/a	n/a	n/a	n/a	n/a	
		Parking and Ride facilities for the CBD	Conduct an assessment of the feasibility of park-and- ride facilities in the CBD	Number of assessments conducted on the feasibility of park and ride facilities in the CBD by 30 June	Infrastructure Services	Roads, Transport and Storm Water (RTS)	Local	n/a	n/a	1	n/a	n/a	n/a	n/a	n/a	n/a	n/a	The development of the Eikestad Parking Garage is currently underway as a public-private partnership.
TBC	Priority 3: Environment	Preservation of historic trees and other important trees Ward 9	Operational plans for the maintenance of trees are in place	Not Applicable	Community and Protection Services	Community Services	Local	n/a	n/a	n/a	n/a	n/a	=	@	n/a	n/a	n/a	Operational plans for the maintenance of trees are in place.



					WARD PRIOF	RITIES: WARD 9												
IDP			Key				al / ial / ocal/		Deliv	erable i	[arget			Perfor	mance	Rating		Departmental Comment
Ref No	Ward Priority	Description of Ward Priority	Performance Deliverables	Unit of Measurement	Linkage to Directorate	Linkage to Department	(National , Provincial District / Loc	2022/23	2023/24	2024/25	2025/26	2026/27	2022/23	2023/24	2024/25	2025/26	2026/27	,,,,,,,,,,,,,,,,,,,,,,,,,,,,,,,,,,,,,,,
		Replacement of sick and dead trees is a matter of urgency in Ward 9	Operational plans for the maintenance of trees are in place	Not Applicable	Community and Protection Services	Community Services	Local	n/a	n/a	n/a	n/a	n/a	=	(2)	n/a	n/a	n/a	Operational plans for the maintenance of trees are in place.
		Replacement of trees that have been removed. The suggestion is that an agreement be reached with private property owners to plant trees inside private properties where pavements are compromised in Ward 9	Operational plans for the maintenance of trees are in place	Not Applicable	Community and Protection Services	Community Services	Local	n/a	n/a	n/a	n/a	n/a	=	=	n/a	n/a	n/a	Operational plans for the maintenance of trees are in place.
		Stellenbosch is known as the Eikestad, but the trees in Ward 9 need urgent care	Operational plans for the maintenance of trees are in place	Not Applicable	Community and Protection Services	Community Services	Local	n/a	n/a	n/a	n/a	n/a	(2)	(2)	n/a	n/a	n/a	Operational plans for the maintenance of trees are in place.
ТВС	Priority 4: Historic	Maintenance and preservation of historic buildings and properties	A project is on the budget that deals with historic buildings that are in progress	Not Applicable	Corporate Services	Properties Management and Municipal Building Maintenance	Local	n/a	n/a	n/a	n/a	n/a	n/a	(2)	n/a	n/a	n/a	The municipality is busy with a capital project that involved Voorgelegen, Rhenish, and Bergzicht maintenance.
IDC	Buildings and Tourism	Maintenance and preservation of the Town Hall	Project is completed	Not Applicable	Community and Protection Services	Community Services	Local	n/a	n/a	n/a	n/a	n/a	©	n/a	n/a	n/a	n/a	A new kitchen, toilets, and flooring are in progress, along with the painting of the outside of the wall.



					WARD PRIOF	RITIES: WARD 9												
IDP			Key				al / ial / ocal/		Deliv	erable 1	[arget			Perfor	mance	Rating		Departmental Comment
Ref No	Ward Priority	Description of Ward Priority	Performance Deliverables	Unit of Measurement	Linkage to Directorate	Linkage to Department	(National Provincial District / Loc	2022/23	2023/24	2024/25	2025/26	2026/27	2022/23	2023/24	2024/25	2025/26	2026/27	
		Public toilets for use by visitors and tourists (possibly with an entrance fee)	Further discussions will be facilitated with the ward councillor to determine the feasibility of the request	Not Applicable	Infrastructure Services Planning and Economic Development	Water and Wastewater Services Development Planning	Local	n/a	n/a	n/a	n/a	n/a	n/a	n/a	n/a	n/a	n/a	A progress report is to be provided during the September 2024 public participation process.
		Clean pavements and public spaces	Litter picking and street sweeping are on-going	Not Applicable	Infrastructure Services Community and Protection Services	Waste Management Community Services Community Services	Local	n/a	n/a	n/a	n/a	n/a	n/a	n/a	n/a	n/a	n/a	A progress report is to be provided during the September2024 public participation process.
		The municipality offers First Aid Training to the members of Ward 9 which will be for two days first-day theory and second-day practical	Only one person from Ward 9 was interested in the training. The proposal is for the review of the ward priority	Not Applicable	Community and Protection Services	Community Development	Local	n/a	n/a	n/a	n/a	n/a	n/a	n/a	n/a	n/a	n/a	The ward councillor is of the opinion that the interest is insufficient, and therefore the department is not compelled to provide first aid training as a ward priority.
TBC	Priority 5: NMT non-motorised transport	Encourage cycling and walking in the CBD and campus	The municipality has implemented ongoing initiatives for consultation between stakeholders. The NMT network is being extended annually in terms of the NMT Masterplan	Number of NMT Interventions implemented by 30 June	Infrastructure Services	Roads, Transport and Storm Water (RTS)	Local	n/a	1	n/a	n/a	n/a	n/a	n/a	n/a	n/a	n/a	The NMT network is extended annually, taking into account the NMT Masterplan, community requests, and available resources. A report is compiled on the annual implementation of NMT.

9.5.10 Ward Priorities: Ward 10



Table 111: Ward 10 - Ward Priorities

Project Rating

Project completed.
Project in progress.
Not completed / No budget available / District Function / Provincial Function

		ser cemplerea.		. rojoor prograd		rior completed ,												
					WARD PRIOR	RITIES: WARD 10												
			_				/ / cal/		Deliv	erable '	Target			Perfor	mance	Rating		
IDP Ref No	Ward Priority	Description of Ward Priority	Key Performance Deliverables	Unit of Measurement	Linkage to Directorate	Linkage to Department	(National Provincial District / Loc	2022/23	2023/24	2024/25	2025/26	2026/27	2022/23	2023/24	2024/25	2025/26	2026/27	Departmental Comment
		Safety Initiatives: Implementation of safety and security initiatives at LAP municipal flats	Conduct sporadic crime prevention operations within the WCO24	Number of sporadic crime prevention operations conducted within the WCO24 by 30 June	Community and Protection Services	Protection Services	Local	n/a	92	n/a	n/a	n/a	n/a	n/a	n/a	n/a	n/a	Sporadic Joint Operations are held as per the SSP planning meeting to address the escalation of criminal activities at LAP Flats.
TBC	Priority 1: Safety and Security	Pedestrian traffic light in front of Boland College on Bird Street	Conduct an assessment for the installation of a traffic light in front of Boland College on Bird Street	Number of assessments conducted for the installation of a traffic light in front of Boland College in Bird Street by 31 December	Infrastructure Services	Roads, Transport and Storm Water (RTS)	Local	n/a	1	n/a	n/a	n/a	n/a	n/a	n/a	n/a	n/a	An assessment will be conducted by 31 December 2024.
		Construction of speedbumps at a three-way stop in Lang-Suid, both ways and Curry Street	Conduct an assessment for the feasibility of speedhumps at the three-way stop in Lang-Suid (both ways) and Curry Street	Number of assessments conducted for the feasibility of speedhumps at the three-way stop in Lang- Suid (both ways) and Curry Street 31 December	Infrastructure Services	Roads, Transport and Storm Water (RTS)	Local	n/a	1	n/a	n/a	n/a	n/a	n/a	n/a	n/a	n/a	An assessment will be conducted by 31 December 2024.



					WARD PRIOR	ITIES: WARD 10												
IDD			V				il / al / ocal/		Deliv	erable 1	arget (Perfor	mance	Rating		Departmental Comment
IDP Ref No	Ward Priority	Description of Ward Priority	Key Performance Deliverables	Unit of Measurement	Linkage to Directorate	Linkage to Department	(National Provincial District / Loc	2022/23	2023/24	2024/25	2025/26	2026/27	2022/23	2023/24	2024/25	2025/26	2026/27	Departmental Comment
		Tennantville underground channel: Investigate the feasibility of erecting fencing at the channel on the R44	Any closure or obstruction in the main water channel will result in flooding and damage to property	Not Applicable	Infrastructure Services	Roads, Transport and Storm Water (RTS)	Local	n/a	n/a	n/a	n/a	n/a	n/a	n/a	n/a	n/a	n/a	Propose that alternative crime prevention measures be investigated.
		Installation of a speed camera along Merriman Avenue and Jan Cilliers Street	Submission of a speed enforcement application	Not Applicable	Community and Protection Services	Protection Services	Local	n/a	n/a	n/a	n/a	n/a	n/a	n/a	n/a	n/a	n/a	Speed enforcement applications, which include a study and motivation, are to be submitted to the DPP for approval.
		Installation of a speed camera along Jan Cilliers to the R44	Submission of a speed enforcement application	Not Applicable	Community and Protection Services	Protection Services	Local	n/a	n/a	n/a	n/a	n/a	n/a	n/a	n/a	n/a	n/a	Speed enforcement applications, which include a study and motivation, are to be submitted to the DPP for approval.
		Installation of a speed camera along Bird Street to the R44	Submission of a speed enforcement application	Not Applicable	Community and Protection Services	Protection Services	Local	n/a	n/a	n/a	n/a	n/a	n/a	n/a	n/a	n/a	n/a	Speed enforcement applications, which include a study and motivation, are to be submitted to the DPP for approval.
TBC	Priority 2: Housing	LAP infrastructure upgrading	Appointment of a structural engineer	Percentage of Housing project Capital Budget from the Department: Housing Development actually spent 30 June	Planning and Economic Development	Integrated Human Settlements	Local	n/a	90%	n/a	n/a	n/a	n/a	n/a	n/a	n/a	n/a	The Section: PMU will assist the Department: Housing Administration with terms of reference for the tender.



					WARD PRIOR	ITIES: WARD 10												
							/ / cal/		Deliv	erable 1	Target			Perfor	mance	Rating		
IDP Ref No	Ward Priority	Description of Ward Priority	Key Performance Deliverables	Unit of Measurement	Linkage to Directorate	Linkage to Department	(National Provincial District / Loc	2022/23	2023/24	2024/25	2025/26	2026/27	2022/23	2023/24	2024/25	2025/26	2026/27	Departmental Comment
		Residents residing at the Municipal flats for 5 years or more must be listed as part of provisioning housing projects	Obtaining development rights for mixed-use development for the Northern Extension, Kayamandi	Percentage of the Northern Extension, Kayamandi Capital Budget actually spent 30 June	Planning and Economic Development	Integrated Human Settlements	Local	90%	90%	90%	90%	90%	n/a	n/a	n/a	n/a	n/a	As part of the integrated development process, the municipality, in accordance with the Housing Pipeline, is planning projects that can accommodate families currently residing in municipal rental stock. The Northern Extension has been earmarked as one of the projects that can accommodate various income categories, as it is envisaged that 4 000 – 5 000 mixed-use housing opportunities will be created.
		Upgrading on waterpipes due to constant waterpipe bursts	Not Applicable	Not Applicable	Infrastructure Services	Water and Wastewater Services	Local	n/a	n/a	n/a	n/a	n/a	©	n/a	n/a	n/a	n/a	Completed.
TBC	Priority 3: Infrastructure Services	Waterpipe bursts in Bird and Mount Albert Street and lower areas of Cloetesville	Replacement of old infrastructure remains a priority and will be addressed according to the pipe replacement programme	Not Applicable	Infrastructure Services	Water and Wastewater Services	Local	n/a	n/a	n/a	n/a	n/a	n/a	n/a	n/a	n/a	n/a	A progress report is to be provided during the September 2024 public participation process.
		Waterpipe/s breaks at AF Louw School affecting the La Colline area	If the lower part of LA Colline is shut down the secondary source in Dr Malan (connection in front of Prins Park) will feed La Colline	Not Applicable	Infrastructure Services	Water and Wastewater Services	Local	n/a	n/a	n/a	n/a	n/a	(2)	n/a	n/a	n/a	n/a	A progress report is to be provided during the September 2024 public participation process.



					WARD PRIOR	ITIES: WARD 10												
IDD			Va				/ = / / = / ocal/		Deliv	erable 1	arget (Perfor	mance	Rating		Departmental Comment
IDP Ref No	Ward Priority	Description of Ward Priority	Key Performance Deliverables	Unit of Measurement	Linkage to Directorate	Linkage to Department	(National Provincial District / Loc	2022/23	2023/24	2024/25	2025/26	2026/27	2022/23	2023/24	2024/25	2025/26	2026/27	Departmental Comment
		Investigate alternative options to keep the streetlights on during load shedding	Solar lighting is not part of the current material tender for streetlighting	Not Applicable	Infrastructure Services	Electrical Services	Local	n/a	n/a	n/a	n/a	n/a	n/a	n/a	n/a	n/a	n/a	The Department: Electricity Services will be investigating possible solar streetlight solutions and including solar streetlighting in our next material tender that will be activated in 2025/26 financial year.
		Investigate alternative options to keep the traffic lights on during load shedding	Traffic signals have Uninterrupted Power Supply systems installed	Not Applicable	Infrastructure Services	Roads, Transport and Storm Water (RTS)	Local	n/a	n/a	n/a	n/a	n/a	n/a	n/a	n/a	n/a	n/a	
	Priority 4:	The river needs clean-up due to dumping	The stewardship programme is a volunteer programme, not a compulsory programme	Not Applicable	Community and Protection Services	Community Services	Local	n/a	n/a	n/a	n/a	n/a	n/a	n/a	n/a	n/a	n/a	Due to capacity constraints, the Department: Community Services will not be able to begin the stewardship programme.
TBC	Cleaning of River	Fencing of Kromrivier banks	A fence along the river is not an ideal solution. The adjacent property owners may fence the river if required	Not Applicable	Infrastructure Services	Roads, Transport and Storm Water (RTS)	Local	n/a	n/a	n/a	n/a	n/a	n/a	n/a	n/a	n/a	n/a	Unfortunately, this request is not feasible.



					WARD PRIOR	ITIES: WARD 10												
IDD			V				ii / ocal/		Deliv	rerable 1	arget (Perfor	mance	Rating		Departmental Comment
IDP Ref No	Ward Priority	Description of Ward Priority	Key Performance Deliverables	Unit of Measurement	Linkage to Directorate	Linkage to Department	(National Provincial District / Loc	2022/23	2023/24	2024/25	2025/26	2026/27	2022/23	2023/24	2024/25	2025/26	2026/27	Departmental Comment
		Skip is required in Lang-Suid and Lappan Street since garbage or building rubble dumping occurs daily	Conduct an investigation into the placement of skips in Lang-Suid and Lappan Street	Number of investigations conducted for the placement of skips in Lang- Suid and Lappan Street by 30 June	Infrastructure Services	Waste Management	Local	1	n/a	n/a	n/a	n/a	n/a	n/a	n/a	n/a	n/a	An investigation was conducted. The area is not ideal for the placement of a skip. The municipality will continue monitoring the area for sporadic damping.
TBC	Priority 5: Youth, Sport, Arts and Culture	Learnerships / Skills development	The Department: Community Development had an engagement with the Ward Councillor, and it was agreed that the project was not feasible	Not Applicable	Community and Protection Services	Community Development	Local	n/a	n/a	n/a	n/a	n/a	©	©	n/a	n/a	n/a	The Section: Community Development commits to providing the ward councillor and ward administrator with youth- related skills development opportunities through email and WhatsApp. All training opportunities were communicated through ward offices.



9.5.11 Ward Priorities: Ward 11

7.0.11 Ward Filotines. Ward F

Table 112: Ward 11 – Ward Priorities



					Project Rating	
©	Project completed.	<u> </u>	Project in progress.	8	Not completed / No budget available / District Function / Provincial Function	

					WARD PRIOR	ITIES: WARD 11												
IDP			Key				al / al / ocal/		Delive	erable T	arget			Perfor	mance	Rating		Departmental Comment
Ref No	Ward Priority	Description of Ward Priority	Performance Deliverables	Unit of Measurement	Linkage to Directorate	Linkage to Department	(National / Provincial / District / Local/	2022/23	2023/24	2024/25	2025/26	2026/27	2022/23	2023/24	2024/25	2025/26	2026/27	
		CCTV camera installation in the area around the Municipal Court	Installation of CCTV cameras is per the CCTV Camera Master Plan and is funding- dependent	Not Applicable	Community and Protection Services	Protection Services	Local	n/a	n/a	n/a	n/a	n/a	n/a	n/a	n/a	n/a	n/a	A progress report is to be provided during the September 2024 public participation process.
TBC	Priority 1: Environmental	The deployment of the fence and monitoring camera in Papegaaiberg Reserve	Installation of CCTV cameras is per the CCTV Camera Master Plan and is funding- dependent	Not Applicable	Community and Protection Services	Protection Services	Local	n/a	n/a	n/a	n/a	n/a	n/a	n/a	n/a	n/a	n/a	Cameras were installed by law enforcement, and monitoring is done in the control room.
.50	Management and Safety	Repair and maintenance of CCTV cameras	Installation of CCTV cameras is done per the CCTV Camera Master Plan and is funding- dependent	Not Applicable	Community and Protection Services	Protection Services	Local	n/a	n/a	n/a	n/a	n/a	n/a	n/a	n/a	n/a	n/a	A progress report is to be provided during the September 2024 public participation process.
		Monitoring of CCTV cameras	Monitoring of CCTV Cameras attached to the Control Room	Not Applicable	Community and Protection Services	Protection Services	Local	n/a	n/a	n/a	n/a	n/a	n/a	n/a	n/a	n/a	n/a	Monitoring of CCTV cameras is done by the control room.



					WARD PRIOR	ITIES: WARD 11												
IDP			Key				al / al / ocal/		Delive	erable T	arget			Perfor	mance	Rating		Departmental Comment
Ref No	Ward Priority	Description of Ward Priority	Performance Deliverables	Unit of Measurement	Linkage to Directorate	Linkage to Department	(National / Provincial / District / Local/	2022/23	2023/24	2024/25	2025/26	2026/27	2022/23	2023/24	2024/25	2025/26	2026/27	Departmental Comment
		The deployment of fence and monitoring camera in Papegaaiberg Reserve	The fencing project has been completed	Not Applicable	Community and Protection Services	Community Services	Local	n/a	n/a	n/a	n/a	n/a	©	n/a	n/a	n/a	n/a	The plan was not to fence the whole nature reserve but to fence the area and the suburb next to it. Cameras were installed by law enforcement, and monitoring is done in the control room.
		Redeployment of working cameras to Papegaaiberg in Papegaaiberg Reserve	Installation of CCTV cameras is done per the CCTV Camera Master Plan and is funding- dependent	Not Applicable	Community and Protection Services	Protection Services	Local	n/a	n/a	n/a	n/a	n/a	n/a	n/a	n/a	n/a	n/a	A progress report is to be provided during the September 2024 public participation process.
		Papegaaiberg Reserve Fencing	Further discussions will be facilitated with the ward councillor to determine the feasibility of the request	Not Applicable	Community and Protection Services	Community Services	Local	n/a	n/a	n/a	n/a	n/a	n/a	n/a	n/a	n/a	n/a	A progress report is to be provided during the September 2024 public participation process.
		Extension of fence around the Papegaaiberg cemetery in Papegaaiberg Reserve	The fencing project has been completed	Not Applicable	Community and Protection Services	Community Services	Local	n/a	n/a	n/a	n/a	n/a	©	n/a	n/a	n/a	n/a	The fencing project has been completed. The plan was not to fence the whole nature reserve but to fence the area next to the suburb.
		A better quality of panels to be used to replace vandalised panels in Papegaaiberg Reserve	Further discussions will be facilitated with the ward councillor to determine the feasibility of the request	Not Applicable	Community and Protection Services	Community Services	Local	n/a	n/a	n/a	n/a	n/a	n/a	n/a	n/a	n/a	n/a	A progress report is to be provided during the September 2024 public participation process.
		Establish and maintain an active group "The Friends of Reserves" Taking care of the total set environmental requirements for a declared reserve in Ward 11	Friends of Reserves has been established	Not Applicable	Community and Protection Services	Community Services	Local	n/a	n/a	n/a	n/a	n/a	©	n/a	n/a	n/a	n/a	Target achieved.



					WARD PRIOR	ITIES: WARD 11												
IDP			Key				al / ial / ocal/		Delive	erable T	arget			Perfor	mance	Rating		Departmental Comment
Ref No	Ward Priority	Description of Ward Priority	Performance Deliverables	Unit of Measurement	Linkage to Directorate	Linkage to Department	(National / Provincial , District / Loc	2022/23	2023/24	2024/25	2025/26	2026/27	2022/23	2023/24	2024/25	2025/26	2026/27	
		The overall lighting of the ward will be an ongoing priority at Patrys Street (below Fisant Hammerkop, Flamingo, Jan Frederick, Tarentaal)	Flamingo Street to be upgraded to 70W from Distell traffic lights through to Middelvlei farm	Not Applicable	Infrastructure Services	Electrical Services	Local	n/a	n/a	n/a	n/a	n/a	n/a	©	n/a	n/a	n/a	The project was completed in October 2023.
TBC	Priority 2 : Basic	Tarring of pathways in Kwikstert Street down to Devon Valley Road	Compile planning and designs to Construct tar pathways in Kwikstert Street down to Devon Valley Road	Number of planning and designs compiled to Construct tar pathways in Kwikstert Street down to Devon Valley Road by 30 June	Infrastructure Services	Roads, Transport and Storm Water (RTS)	Local	n/a	n/a	n/a	1	n/a	n/a	n/a	n/a	n/a	n/a	The planning and design are to be conducted by June 2025.
IBC	Infrastructure	Reseal all road surfaces in Onder Papegaaiberg	Conduct an assessment for the upgrade and reseal of roads and potholes	Number of assessments conducted for the upgrade and reseal of roads and potholes by 30 June	Infrastructure Services	Roads, Transport and Storm Water (RTS)	Local	1	n/a	n/a	n/a	n/a	n/a	n/a	n/a	n/a	n/a	Roads are assessed annually. The state of the roads, the priority identified, and the available funding all influence the implementation of the request.
		Replacement of waterpipes where necessary in Ward 11	Replacement of old infrastructure remains a priority and will be addressed	Not Applicable	Infrastructure Services	Water and Wastewater Services	Local	n/a	n/a	n/a	n/a	n/a	n/a	n/a	n/a	n/a	n/a	Replacement of old infrastructure remains a priority and will be addressed according to the pipe replacement programme.
		Taxis at Stellenbosch Station has taken complete control of the parking area	Interim measures assessment to be carried out by June 2024	Not Applicable	Infrastructure Services	Roads, Transport and Storm Water (RTS)	Local	n/a	n/a	1	n/a	n/a	n/a	n/a	n/a	n/a	n/a	Interim measures assessment is to be carried out by 30 June 2024.



					WARD PRIOR	ITIES: WARD 11												
IDP			Key				al / ial / ocal/		Delive	erable T	arget			Perfor	mance	Rating		Departmental Comment
Ref No	Ward Priority	Description of Ward Priority	Performance Deliverables	Unit of Measurement	Linkage to Directorate	Linkage to Department	(National / Provincial / District / Local	2022/23	2023/24	2024/25	2025/26	2026/27	2022/23	2023/24	2024/25	2025/26	2026/27	
		No facilities available at the Taxi rank at Stellenbosch Station	Interim measures assessment will be conducted by 30 June 2024	Not Applicable	Infrastructure Services	Roads, Transport and Storm Water (RTS)	Local	n/a	n/a	1	n/a	n/a	n/a	n/a	n/a	n/a	n/a	Assessment to be conducted by 30 June 2024.
		No input was asked from the public about the Taxi rank at Stellenbosch Station	Interim measures are currently being reviewed	Not Applicable	Infrastructure Services	Roads, Transport and Storm Water (RTS)	Local	n/a	n/a	1	n/a	n/a	n/a	n/a	n/a	n/a	n/a	Assessment to be conducted by 30 June 2024.
		Sidewalk intersection Adam Tas to Devon Valley Road in front of the businesses	Compile planning and designs to construct a sidewalk intersection Adam Tas to Devon Valley Road in front of the businesses	Number of planning and designs conducted to construct a sidewalk intersection between Adam Tas to Devon Valley Road in front of the businesses by 30 June	Infrastructure Services	Roads, Transport and Storm Water (RTS)	Local	n/a	n/a	n/a	1	n/a	n/a	n/a	n/a	n/a	n/a	Planning and design to be conducted by 30 June 2026.
		The request for sideways must make provision for pedestrians and cyclists in the area of Woodmill and Adam Tas R310	Construct a sidewalk for pedestrians and cyclists in the area of Woodmill and Adam Tas R310	Number of sidewalks constructed for pedestrians and cyclists in the area of Woodmill and Adam Tas R310 by 31 December	Infrastructure Services	Roads, Transport and Storm Water (RTS)	Local	n/a	n/a	n/a	n/a	n/a	©	n/a	n/a	n/a	n/a	Completed.



					WARD PRIOR	ITIES: WARD 11												
IDP			Key				ial / ial / ocal/		Delive	erable T	arget			Perfor	mance	Rating		Departmental Comment
Ref No	Ward Priority	Description of Ward Priority	Performance Deliverables	Unit of Measurement	Linkage to Directorate	Linkage to Department	(National , Provincial , District / Loc	2022/23	2023/24	2024/25	2025/26	2026/27	2022/23	2023/24	2024/25	2025/26	2026/27	,
		Ward 11 strives to conform with the NMT requirements of Stellenbosch Municipality	The NMT network is extended annually taking into account the NMT Masterplan, community requests and available resources	Not Applicable	Infrastructure Services	Roads, Transport and Storm Water (RTS)	Local	n/a	n/a	n/a	n/a	n/a	©	n/a	n/a	n/a	n/a	A report is compiled on the annual implementation of NMT.
		Establishment of park and ride facilities as a support to our public transport system at Woodmill Development Stellenbosch Station	A transport study for the ATC has commenced. Park and ride facilities will be part of the study	Not Applicable	Infrastructure Services	Roads, Transport and Storm Water (RTS)	Local	n/a	n/a	n/a	n/a	n/a	©	n/a	n/a	n/a	n/a	Linked to the Adam Tas Corridor (ATC). A progress report is to be provided during the September 2024 public participation process.
		Closure of Nagtegaal Street	Conduct an assessment of the feasibility to close of Nagtegaal Street	Number of assessments conducted for the feasibility to close of Nagtegaal Street by 30 June	Infrastructure Services	Roads, Transport and Storm Water (RTS)	Local	n/a	n/a	1	n/a	n/a	n/a	n/a	n/a	n/a	n/a	The public participation process will be completed by 31 December 2024.
		There is a growing concern about the impact on traffic from development in Oude Molen	A Transport Study for the ATC has commenced. Traffic Impacts will form part of the study	Not Applicable	Infrastructure Services	Roads, Transport and Storm Water (RTS)	Local	n/a	n/a	n/a	n/a	n/a	n/a	©	n/a	n/a	n/a	A transport study for the ATC has commenced. Traffic impacts will form part of the study.



					WARD PRIOR	ITIES: WARD 11												
IDP			Key				al / ial / ocal/		Delive	erable T	arget			Perfor	mance	Rating		Departmental Comment
Ref No	Ward Priority	Description of Ward Priority	Performance Deliverables	Unit of Measurement	Linkage to Directorate	Linkage to Department	(National / Provincial / District / Local/	2022/23	2023/24	2024/25	2025/26	2026/27	2022/23	2023/24	2024/25	2025/26	2026/27	
		NMT facilities are a prerequisite in Oude Molen	The NMT network is extended annually taking into account the NMT Masterplan, community requests and available resources	Not Applicable	Infrastructure Services	Roads, Transport and Storm Water (RTS)	Local	n/a	n/a	n/a	n/a	n/a	n/a	n/a	n/a	n/a	n/a	A report is compiled on the annual implementation of NMT.
		An aggressive stance on the side of the developers in Oude Molen	The land use decision on Oude Molen has already been taken, and the developer has appealed the decision	Not Applicable	Planning and Economic Development	Development management	Local	n/a	n/a	n/a	n/a	n/a	n/a	=	n/a	n/a	n/a	The appeal decision is currently being finalised.
		Promote cycle routes for recreational purposes in Ward 11	The NMT network is extended annually taking into account the NMT Masterplan, community requests and available resources	Not Applicable	Infrastructure Services	Roads, Transport and Storm Water (RTS)	Local	n/a	n/a	n/a	n/a	n/a	n/a	n/a	n/a	n/a	n/a	A report is compiled on the annual implementation of NMT.



					WARD PRIOR	ITIES: WARD 11												
IDP			Key				al / al / ocal/		Delive	erable T	arget			Perfor	mance	Rating		Departmental Comment
Ref No	Ward Priority	Description of Ward Priority	Performance Deliverables	Unit of Measurement	Linkage to Directorate	Linkage to Department	(National , Provincial District / Loc	2022/23	2023/24	2024/25	2025/26	2026/27	2022/23	2023/24	2024/25	2025/26	2026/27	Departmental Comment
		Further developments to make provision for Non-Motorising Transport in Woodmill Development	A transport study for the ATC has commenced. NMT facilities will form part of the study	Not Applicable	Infrastructure Services	Roads, Transport and Storm Water (RTS)	Local	n/a	n/a	n/a	n/a	n/a	n/a	n/a	n/a	n/a	n/a	A transport study for the ATC has commenced. NMT facilities will form part of the study.
		Clearing of vegetation	Department: Community Services to determine the feasibility of clearing vegetation	Not Applicable	Community and Protection Services	Community Services	Local	n/a	n/a	n/a	n/a	n/a	n/a	n/a	n/a	n/a	n/a	A progress report is to be provided during the September 2024 public participation process.
		The Integrated Transport Plan (ITP) of 2017 or its revisions should receive attention for the implementation in collaboration with the Adam Tas Corridor project and affected wards	As part of the approval process for CITP, stakeholder engagement and public participation will be followed. The CITP will align with the ATC project and the affected wards	Not Applicable	Infrastructure Services	Roads, Transport and Storm Water (RTS)	Local	n/a	n/a	n/a	n/a	n/a	n/a	n/a	n/a	n/a	n/a	As part of the approval process for the CITP, stakeholder engagement and public participation will be followed. The CITP will align with the ATC project and the affected wards.
		Devon Valley Rd: Upgrade of the Devon Valley Rd from the new traffic circle past the industrial area	Conduct an assessment to determine the viability of the upgrade	Number of assessments conducted to determine the viability of the upgrade by 31 December	Infrastructure Services	Roads, Transport and Storm Water (RTS)	Local	n/a	n/a	1	n/a	An assessment for viability will be conducted by 31 December 2025.						
ТВС	Priority 3: Sports Recreation and Culture	Maintenance of Van der Stel Sports Grounds more especially the bowling facility	The bowling club indicated that they want to enter into an MOU with the municipality	Not Applicable	Community and Protection Services	Community Services	Local	n/a	n/a	n/a	n/a	n/a	n/a	n/a	n/a	n/a	n/a	A progress report is to be provided during the September 2023 public participation process.



					WARD PRIOR	ITIES: WARD 11												
IDP			Key				al / al / ocal/		Delive	erable T	arget			Perfor	mance	Rating		Departmental Comment
Ref No	Ward Priority	Description of Ward Priority	Performance Deliverables	Unit of Measurement	Linkage to Directorate	Linkage to Department	(Nation Provinci District / L	2022/23	2023/24	2024/25	2025/26	2026/27	2022/23	2023/24	2024/25	2025/26	2026/27	
		Land invasions are major and growing threats at the Top part of Kayamandi (Adam Tas bridge)	Conduct sporadic crime prevention operations within the WCO24	Number of sporadic crime prevention operations conducted within the WCO24 by 30 June	Community and Protection Services	Protection Services	Local	n/a	92	n/a	n/a	n/a	n/a	n/a	n/a	n/a	n/a	A fence was erected to assist with the prevention of the illegal erection of structures. Enforcement and demolishing are being done as per complaints received and observations by officers during their patrols.
TBC	Priority 4: Environment	Combat health risks and illegal structures in Papegaaiberg Reserve (Top – North and South)	The departments Public Safety and Integrated Human Settlements are the main role-players. This request has been discussed with these different role players	Not Applicable	Community and Protection Services	Community Services	Local	n/a	n/a	n/a	n/a	n/a	@	n/a	n/a	n/a	n/a	The departments of Public Safety and Integrated Human Settlements are the main role-players. This request has been discussed with these different role players. The Northern Extension has been earmarked as one of the projects that can accommodate various income categories, as it is envisaged that 4000–5000 mixed-use housing opportunities will be created.
		Request for the removal of alien species to support the natural granite renosterveld in Papegaaiberg Reserve, Plankenburg and Eerste River	Alien cleaning is done in terms of the APO. Agreement with SANBI that specifically focus on acaicia species	Not Applicable	Community and Protection Services	Community Services	Local	n/a	n/a	n/a	n/a	n/a	n/a	n/a	n/a	n/a	n/a	Plankenburg: The municipality only removes vegetation from the riverbank. Eerste River: The municipality only removes vegetation.



					WARD PRIOR	ITIES: WARD 11												
IDP			Key				al / al / ocal/		Delive	erable T	arget			Perfor	mance	Rating		Departmental Comment
Ref No	Ward Priority	Description of Ward Priority	Performance Deliverables	Unit of Measurement	Linkage to Directorate	Linkage to Department	(National / Provincial , District / Loc	2022/23	2023/24	2024/25	2025/26	2026/27	2022/23	2023/24	2024/25	2025/26	2026/27	Departmental Commen
		Rehabilitation of wetlands area at Tarentaal / Devon Valley Road in conjunction with Huis Horison	Based on the council's decision the area was handed over to Huis Horison to do the rehabilitation	Not Applicable	Community and Protection Services	Community Services	Local	n/a	n/a	n/a	n/a	n/a	n/a	n/a	n/a	n/a	n/a	Huis Horison is responsible for the rehabilitation of the area.
		Establish and maintain an active group "The Friends of Reserves" Taking care of the total set environmental requirements for a declared reserve in Ward 11	Target achieved	Not Applicable	Community and Protection Services	Community Services	Local	1	n/a	n/a	n/a	n/a	©	n/a	n/a	n/a	n/a	Target achieved. The Friends of Reserves Group has been established.
		The outdated maintenance plan for the reserve is to be revised	The Department: Community Services is in the process of reviewing the Papegaciberg Management Plan	Not Applicable	Community and Protection Services	Community Services	Local	n/a	n/a	n/a	n/a	n/a	n/a	n/a	n/a	n/a	n/a	A progress report is to be provided during the September 2024 public participation process.
		The deployment of rangers to patrol the reserve in Papegaaiberg Reserve	The appointment of rangers is funding-dependent	Not Applicable	Community and Protection Services	Community Services	Local	n/a	n/a	n/a	n/a	n/a	n/a	n/a	n/a	n/a	n/a	



					WARD PRIOR	ITIES: WARD 11												
IDP			Key				al / ial / ocal/		Delive	erable T	arget			Perfor	mance	Rating		Departmental Comment
Ref No	Ward Priority	Description of Ward Priority	Performance Deliverables	Unit of Measurement	Linkage to Directorate	Linkage to Department	(National / Provincial / District / Local/	2022/23	2023/24	2024/25	2025/26	2026/27	2022/23	2023/24	2024/25	2025/26	2026/27	
	Priority 5: Development Applications and Social Development	Developers are looking to exploit the need for the rapid growth of the Adam Tas Corridor	The ATC Project and LSDF are the transformation district for Stellenbosch Municipality	Not Applicable	Planning and Economic Development	Development Planning	Local	n/a	n/a	n/a	n/a	n/a	n/a	n/a	n/a	n/a	n/a	The ATC has been identified as a catalytic project in the 4th Generation IDP, and the municipality is focussing on the implementation of the project in the 5th Generation IDP. The developments within the ATC's vision and objectives are contained within the LSDF, IDP, and mSDF.

9.5.12 Ward Priorities: Ward 12



Table 113: Ward 12 – Ward Priorities

					Project Rating
©	Project completed.	(4)	Project in progress.	8	Not completed / No budget available / District Function / Provincial Function

					WARD PRIO	RITIES: WARD 12												
IDP			Key				al / al / ocal /		Delive	erable T	arget			Perfor	mance	Rating		Departmental Comment
Ref No	Ward Priority	Description of Ward Priority	Performance Deliverables	Unit of Measurement	Linkage to Directorate	Linkage to Department	(National , Provincial , District / Loc	2022/23	2023/24	2024/25	2025/26	2026/27	2022/23	2023/24	2024/25	2025/26	2026/27	
IBC	Priority 1: Access to	RDP Housing and plots for low- and medium-income earners in Kayamandi	Obtaining development rights for mixed- use development for the Northern Extension, Kayamandi	Percentage of the Northern Extension, Kayamandi Capital Budget actually spent 30 June	Planning and Economic Development	Integrated Human Settlements	Local	90%	90%	n/a	n/a	n/a	n/a	n/a	n/a	n/a	n/a	The Northern Extension has been earmarked as one of the projects that can accommodate various income categories, as it is envisaged that ±4 000 - 5 000 mixed-use housing opportunities will be created. A land use application has been submitted to the Planning Department for a Municipal Planning Iribunal (MPT) decision. If approved, funding must be made available from PDol to commence with the installation of services.
	Land and Housing	Provide space for 106 Local Business stalls to operate in Kayamandi	The municipality is busy with the Kayamandi Town Centre and the construction of the Kayamandi business hub. The community can utilise the Kayamandi corridor (renting space)	Not Applicable	Planning and Economic Development	Integrated Human Settlements and Development Planning	Local	n/a	n/a	n/a	n/a	n/a	n/a	n/a	n/a	n/a	n/a	Kayamandi Town Centre: The land use planning application to obtain development rights has been submitted to the Land Use Management Department. After development rights have been obtained, and a decanting site in the Northern Extension has been established, the redevelopment of the Kayamandi Town Centre will commence. Kayamandi Business Hub:



					WARD PRIOR	ITIES: WARD 12												
IDP			Key				al / ial / ocal /		Delive	erable T	arget			Perfori	mance	Rating		Departmental Comment
Ref No	Ward Priority	Description of Ward Priority	Performance Deliverables	Unit of Measurement	Linkage to Directorate	Linkage to Department	(National , Provincial District / Loc	2022/23	2023/24	2024/25	2025/26	2026/27	2022/23	2023/24	2024/25	2025/26	2026/27	
																		A progress report is to be provided during the September 2023 public participation process.
		Identification of land for New Primary School in Kayamandi	This is a Provincial function	Not Applicable	Corporate Services	Properties Management and Municipal Building Maintenance	Provincial	n/a	n/a	n/a	n/a	n/a	8	n/a	n/a	n/a	n/a	The municipality will forward the ward priority to the provincial sector department and provide feedback during the September 2023 public participation process.
TBC	Priority 2: Infrastructure Services	Electrify Nkanini and Azania	Electrification of informal structures in Nkanini	Number of informal structures in Nkanini electrified by 30 June	Infrastructure Services	Electrical Services	Local	n/a	1300	n/a	n/a	n/a	(2)	(4)	n/a	n/a	n/a	A contractor has been appointed for Phase 4 of the Enkanini project. A site kick-off meeting was held 23 January 2024. The project is planned to be completed by 30 June 2024. The electrification of Azania is not part of the scope of work for the electrification of Enkanini. Instructions to provide electricity in Azania must be given to the department by the Council, after this, an application for electrification (INEP grant) will be submitted to the Department: Minerals, Resources, and Energy.



					WARD PRIOR	ITIES: WARD 12												
IDP			Key				al / ial / ocal /		Delive	erable T	arget			Perfor	mance	Rating		Departmental Comment
Ref No	Ward Priority	Description of Ward Priority	Performance Deliverables	Unit of Measurement	Linkage to Directorate	Linkage to Department	(National , Provincial District / Loc	2022/23	2023/24	2024/25	2025/26	2026/27	2022/23	2023/24	2024/25	2025/26	2026/27	
		Fix Street Lights in the Decanting sites and Watergang area	Maintenance of streetlights in the decanting site in the Watergang area	Number of streetlights in the decanting site in the Watergang area maintained by 30 June	Infrastructure Services	Electrical Services	Local	12	n/a	n/a	n/a	n/a	=	(2)	n/a	n/a	n/a	All complaints that are received in the Watergang area are attended to by the maintenance staff if illegal wiring does not prohibit them from maintaining the infrastructure.
		Fixing of Drains in the Watergang area, Snake Valley and the rest of Ward 12	This is an ongoing operation network	Not Applicable	Infrastructure Services	Roads, Transport and Storm Water (RTS)	Local	n/a	n/a	n/a	n/a	n/a	©	n/a	n/a	n/a	n/a	Complaints are attended to, and regular maintenance is conducted on the stormwater network.
		Maintaining the existing toilets in Nkanini and Azania	The ablution facilities are maintained daily by an appointed local contractor	Not Applicable	Infrastructure Services	Water and Wastewater Services	Local	n/a	n/a	n/a	n/a	n/a	=	n/a	n/a	n/a	n/a	The ablution facilities are maintained daily by an appointed local contractor. Materials needed for the repairs are provided by the municipality, and labour is provided by the contractor. The reason for the ongoing repairs is vandalism.
		Fix the Roads in Nkanini and Azania to make it accessible for trucks to go in into the areas	For improved truck access, the area needs to be formalised	Not Applicable	Infrastructure Services	Roads, Transport and Storm Water (RTS)	Local	n/a	n/a	n/a	n/a	n/a	(2)	n/a	n/a	n/a	n/a	This is an ongoing operation. Complaints are attended to, and regular maintenance is conducted on the road network.
		Rename or name unnamed the streets in the Watergang are	The naming of streets in formalised areas is done by Department: Planning for approval by the Council	Not Applicable	Infrastructure Services	Roads, Transport and Storm Water (RTS)	Local	n/a	n/a	n/a	n/a	n/a	n/a	n/a	n/a	n/a	n/a	A progress report is to be provided during the September 2024 public participation process.



					WARD PRIOR	ITIES: WARD 12												
IDP			Key				ial / ial / ocal /		Delive	erable T	arget			Perfor	mance	Rating		Departmental Comment
Ref No	Ward Priority	Description of Ward Priority	Performance Deliverables	Unit of Measurement	Linkage to Directorate	Linkage to Department	(National , Provincial District / Loc	2022/23	2023/24	2024/25	2025/26	2026/27	2022/23	2023/24	2024/25	2025/26	2026/27	·
		The streets of Watergang require speed humps	Conduct an assessment to determine the feasibility for the construction of speedhumps in Watergang	Number of assessments conducted to determine feasibility for the construction of speedhumps in Watergang by 31 December	Infrastructure Services	Roads, Transport and Storm Water (RTS)	Local	n/a	n/a	n/a	1	n/a	n/a	n/a	n/a	n/a	n/a	An assessment will be conducted by 30 June 2025.
		Put a speedhump in front of Kayamandi Primary School	Conduct an assessment to determine the feasibility of the construction of a speedhump in front of the Kayamandi Primary School	Number of assessments conducted to determine feasibility for the construction of a speedhump in front of the Kayamandi Primary School 31 December	Infrastructure Services	Roads, Transport and Storm Water (RTS)	Local	n/a	n/a	n/a	1	n/a	n/a	n/a	n/a	n/a	n/a	An assessment will be conducted by 30 June 2025.
		Fencing of electrical substation in the area of the school crescent	Investigation is in progress to establish feasibility	Not Applicable	Infrastructure Services	Electrical Services	Local	n/a	n/a	n/a	n/a	n/a	n/a	n/a	n/a	n/a	n/a	Way leave will be applied for by 29 February 2024.
		Additional ablution facilities in Nkanini and Azania	Installation of additional ablution facilities in Nkanini and Azania	Number of additional ablution facilities in Nkanini and Azania	Infrastructure Services	Water and Wastewater Services	Local	n/a	n/a	n/a	n/a	n/a	n/a	n/a	n/a	n/a	n/a	A progress report is to be provided during the September 2024 public participation process.



					WARD PRIOR	ITIES: WARD 12												
IDP			Key				al / al / ocal /		Delive	erable T	arget			Perfor	mance	Rating		Departmental Comment
Ref No	Ward Priority	Description of Ward Priority	Performance Deliverables	Unit of Measurement	Linkage to Directorate	Linkage to Department	(National / Provincial / District / Local /	2022/23	2023/24	2024/25	2025/26	2026/27	2022/23	2023/24	2024/25	2025/26	2026/27	Jopanniona, Commen
		Drain blockage in Section A and B in Nkanini	Completed	Not Applicable	Infrastructure Services	Roads, Transport and Storm Water (RTS)	Local	n/a	n/a	n/a	n/a	n/a	n/a	©	n/a	n/a	n/a	Completed.
		Replace the existing streetlights with energy efficient light bulbs (Infront of Kayamandi Primary School)	SCM process completed for the maintenance of LED streetlighting	Not Applicable	Infrastructure Services	Electrical Services	Local	n/a	n/a	n/a	n/a	n/a	n/a	(2)	n/a	n/a	n/a	The contractor will commence on 26 February 2024 and it is anticipated that the project will be completed by 31 March 2024.
		Provision of accessible communal ablution facilities for persons with disabilities in Ward 12		Not Applicable	Infrastructure Services	Water and Wastewater Services	Local	n/a	n/a	n/a	n/a	n/a	n/a	n/a	n/a	n/a	n/a	A progress report is to be provided during the September 2024 public participation process.



					WARD PRIOR	ITIES: WARD 12												
IDP			Key				al / ial / ocal /		Delive	erable T	arget			Perfor	mance	Rating		Departmental Comment
Ref No	Ward Priority	Description of Ward Priority	Performance Deliverables	Unit of Measurement	Linkage to Directorate	Linkage to Department	(National Provincial District / Loc	2022/23	2023/24	2024/25	2025/26	2026/27	2022/23	2023/24	2024/25	2025/26	2026/27	
TBC	Priority 3: Community Development	Space for Food Garden that can provide vegetables for child-headed families to help disadvantaged families. Identified spaces: Nkanini, G Section and TRA	Two projects were initiated through DPLG: CDW's	Not Applicable	Community and Protection Services	Community Development	Local	n/a	n/a	n/a	n/a	n/a	©	n/a	n/a	n/a	n/a	Food garden in Nkanini: 41 community members are involved. The current obstacle relates to water. The garden has a JoJo tank, but a request was made for water to be filled up by fire services. The Manager: Fire and Disaster indicated in-principle support, but that it requires an inspection as to whether it will be possible. The food garden at the primary school is also progressing but requires support for a JoJo tank. The project is not using water from the school, but it is becoming difficult, especially over the summer months. The ward councillor received explanation of and consent to the GiA process for funding access.
		Soup kitchen to feed less privileged and disadvantaged families in Ward 12	Soup kitchens are operating in the community through NGOs. Grand-in-Aid is provided to NGOs that are running soup kitchens. The ward councillor has been given a list of soup kitchens	Not Applicable	Community and Protection Services	Community Development	Local	n/a	n/a	n/a	n/a	n/a	©	n/a	n/a	n/a	n/a	The ward councillor has been provided with a list of soup kitchens.



					WARD PRIOR	ITIES: WARD 12												
IDP			Key				al / al / ocal /		Delive	erable T	arget			Perfor	mance	Rating		Departmental Comment
Ref No	Ward Priority	Description of Ward Priority	Performance Deliverables	Unit of Measurement	Linkage to Directorate	Linkage to Department	(National Provincial District / Loc	2022/23	2023/24	2024/25	2025/26	2026/27	2022/23	2023/24	2024/25	2025/26	2026/27	
		Assist with the registration of the ECDs (to comply with the norms and standards of social development)	Registration of ECD centres.	Not Applicable	Community and Protection Services	Community Development	Local	n/a	n/a	n/a	n/a	n/a	n/a	©	n/a	n/a	n/a	The department has existing quarterly ECD engagements that address registration in collaboration with state departments (DoE, CWDM) and NGOs covering the entire WC024 ECD centres.
		Place waste bags and skips in Nkanini and Azania	Provision of waste bags and skips in Nkanini and Azania	Not Applicable	Infrastructure Services	Waste Management	Local	n/a	n/a	n/a	n/a	n/a	(4)	n/a	n/a	n/a	n/a	Not all areas are accessible in Enkanini and Azania for the placement of skips. Refuse bags are provided every quarter.
		Employ more EPWP workers to clean the Nkanini River and streets of Nkanini, Azania and the rest of Ward 12.	Appointment of EPWP workers	Not Applicable	Infrastructure Services	Waste Management	Local	n/a	n/a	n/a	n/a	n/a	n/a	\(\text{\ti}\text{\texi{\text{\texi{\text{\ti}\}\tittt{\text{\texi}\text{\text{\texi}\text{\text{\text{\text{\ti}\tittt{\text{\text{\text{\texi}\text{\texi}\text{\text{\texit}\tittt{\text{\texi}\text{\texit{\texi}\text{\texi}\text{\texi}\t	n/a	n/a	n/a	EPWP staff are deployed into various areas to clean, and the Section: Area Cleaning collects all waste.
ТВС	Priority 4: Area Cleaning and Parks	Collect refuse in all areas of Ward 12	Collection of refuse bags in Ward 12	Not Applicable	Infrastructure Services	Waste Management	Local	n/a	n/a	n/a	n/a	n/a	n/a	<u>@</u>	n/a	n/a	n/a	Refuse bags are distributed and collected at the communal site, or skips, daily.
		Informal Settlement door-to-door refuse collection programme in all informal Settlements in Kayamandi	Refuse collection in informal in settlements in Kayamandi	Not Applicable	Infrastructure Services	Waste Management	Local	n/a	n/a	n/a	n/a	n/a	n/a	n/a	n/a	n/a	n/a	The department will begin with a pilot project and expand where feasible by 30 June 2024.
		Distribution of wheelie bins at TRA 2 in Kayamandi	Distribution of wheelie bins	Not Applicable	Infrastructure Services	Waste Management	Local	n/a	n/a	n/a	n/a	n/a	n/a	n/a	n/a	n/a	n/a	The wheelie bins at TRA 2 in Kayamandi will be distributed to the residents by 30 June 2024.



					WARD PRIOR	ITIES: WARD 12												
IDP			Key				al / ial / ocal /		Delive	erable T	arget			Perfor	mance	Rating		Departmental Comment
Ref No	Ward Priority	Description of Ward Priority	Performance Deliverables	Unit of Measurement	Linkage to Directorate	Linkage to Department	(National / Provincial / District / Locc	2022/23	2023/24	2024/25	2025/26	2026/27	2022/23	2023/24	2024/25	2025/26	2026/27	
		Existing play park in Snake Valley	Conduct a meeting with the ward councillor to discuss the challenge of vandalism	Not Applicable	Community and Protection Services	Community Services	Local	n/a	n/a	n/a	n/a	n/a	n/a	n/a	n/a	n/a	n/a	A progress report is to be provided during the April 2024 public participation process.
		Install smoke detectors and fire extinguishers at Churches and ECD centres in Kayamandi	Unfortunately, the municipality cannot install smoke detectors in privately owned	Not Applicable	Community and Protection Services	Protection Services	Local	n/a	n/a	n/a	n/a	n/a	8	n/a	n/a	n/a	n/a	This ward priority is not feasible for implementation.
TBC	Priority 5: Safety	Establishment of a Green Route with NHW in Ward 12. A green route is a connected road / route that workers and scholars will use to get to their destinations, and which is consistently patrolled for the safety of users, as it is and continues to be a common occurrence that workers and scholars get mugged on their way to work and school and back	The Department had ward meetings to address the importance of community involvement	Not Applicable	Community and Protection Services	Protection Services	Local	n/a	n/a	n/a	n/a	n/a	n/a	n/a	n/a	n/a	n/a	The Neighbourhood Watch Coordinator also conducts awareness sessions.



9.5.13 Ward Priorities: Ward 13



Ward 13: Cllr. Mary Nkopane

Table 114: Ward 13 – Ward Priorities

					Project Rating
©	Project completed.	<u></u>	Project in progress.	8	Not completed / No budget available / District Function / Provincial Function

					WARD PRIORIT	IES: WARD 13												
IDP							al / al /		Delive	erable 1	(arget			Perfor	mance	Rating		Departmental Comment
Ref No	Ward Priority	Description of Ward Priority	Key Performance Deliverables	Unit of Measurement	Linkage to Directorate	Linkage to Department	(Nation Provinci	2022/23	2023/24	2024/25	2025/26	2026/27	2022/23	2023/24	2024/25	2025/26	2026/27	
TBC	Priority 1: Upgrade of Hostels	Infrastructure improvements on the Hostels in Kayamandi	Obtaining development rights for high-density development in the Kayamandi Town Centre	Percentage of the Kayamandi Town Centre Capital Budget actually spent 30 June	Planning and Economic Development	Integrated Human Settlements	Local	90%	n/a	n/a	n/a	n/a	=	n/a	n/a	n/a	n/a	Kayamandi Town Centre: The land use planning application to obtain development rights has been submitted to the Land Use Management Department. After development rights have been obtained and a decanting site in the Northern Extension has been established, the redevelopment of the Kayamandi Town Centre will commence.
		Construction of more ablution facilities and repair of the current ablution facilities servicing in each Hostel block in Kayamandi	The ownership of the buildings and property must still be verified	Not Applicable	Infrastructure Services	Water and Wastewater Services	Local	n/a	n/a	n/a	n/a	n/a	n/a	n/a	n/a	n/a	n/a	The redevelopment of the hostel area is an ongoing project with Integrated Human Settlement.



					WARD PRIORIT	IES: WARD 13												
IDP		Description of	Kan Dadawa an	llaŭ af		linkanaka	ial / ial /		Delive	erable 1	(arget			Perforr	nance	Rating		Departmental Comment
Ref No	Ward Priority	Description of Ward Priority	Key Performance Deliverables	Unit of Measurement	Linkage to Directorate	Linkage to Department	(National / Provincial / District / Loc	2022/23	2023/24	2024/25	2025/26	2026/27	2022/23	2023/24	2024/25	2025/26	2026/27	
TBC	Priority 2: Multipurpose centre	Request for the building of a Multipurpose centre for indoor sports facilities, a training centre for skills development, which can be used as a Wellness Centre for Senior Citizens occasionally Kayamandi	The construction of a Thusong Centre is a provincial function. (Department of Local Government)	Not Applicable	Corporate Services	Properties Management and Municipal Building Maintenance	Local	n/a	n/a	n/a	n/a	n/a	n/a	n/a	n/a	n/a	n/a	There is no space in Kayamandi to build a Multi-Purpose Centre. The municipality will forward the ward priority to the provincial sector department.
		Free Wi-Fi Zone at the Centre in Kayamandi	Wi-Fi is available in ward offices at the Kayamandi Corridor	Not Applicable	Corporate Services	Information and Communication Technology	Local	n/a	n/a	n/a	n/a	n/a	©	n/a	n/a	n/a	n/a	Completed.
	Priority 3:	Install CCTV Cameras at the George Blake and Costaland Entrance and Exits	Installation of CCTV cameras is done per the CCTV Camera Master Plan and is funding- dependent	Not Applicable	Community and Protection Services	Protection Services	Local	n/a	n/a	n/a	n/a	n/a	n/a	n/a	n/a	n/a	n/a	A progress report is to be provided during the September 2024 public participation process.
TBC	Safety and Security	Municipality to fix the existing CCTV cameras in Ward 13	Repair and maintenance form part of the CCTV Camera Master Plan	Not Applicable	Community and Protection Services	Protection Services	Local	n/a	n/a	n/a	n/a	n/a	n/a	n/a	n/a	n/a	n/a	The challenges with ICT Server and Network are currently addressed, also awaiting approval of new tender.



					WARD PRIORIT	IES: WARD 13												
IDP							al / al /	•	Delive	erable 1	arget			Perfori	nance	Rating		Departmental Comment
Ref No	Ward Priority	Description of Ward Priority	Key Performance Deliverables	Unit of Measurement	Linkage to Directorate	Linkage to Department	(National , Provincial ,	2022/23	2023/24	2024/25	2025/26	2026/27	2022/23	2023/24	2024/25	2025/26	2026/27	Departmental Comment
		Municipality to establish and provide financial support for Neighbourhood Watch, which will employ people from Ward 13	The establishment of NWH is the mandate of the Provincial Department of Policing Oversight and Community Safety (POCS)	Not Applicable	Community and Protection Services	Protection Services	Local	n/a	n/a	n/a	n/a	n/a	n/a	n/a	n/a	n/a	n/a	The municipality liaised with the Department of Police Oversight and Community Safety regularly through the office of the NHW Liaison Officer.
		Municipality to provide container dedicated for the Neighbourhood Watch in Ward 13	The establishment of NWH is the mandate of the Provincial Department Policing Oversight and Community Safety (POCS)	Not Applicable	Community and Protection Services	Protection Services	Local	n/a	n/a	n/a	n/a	n/a	n/a	n/a	n/a	n/a	n/a	The municipality liaised with the Department of Police Oversight and Community Safety regularly through the office of the NHW Liaison Officer.
		Removal of broken cars in 2 nd Avenue and Mdala Street in Kayamandi	Removal of broken cars in 2 nd Avenue and Mdala Street in Kayamandi	Not Applicable	Community and Protection Services	Protection Services	Local	n/a	n/a	n/a	n/a	n/a	n/a	n/a	n/a	n/a	n/a	Sporadic joint operations are held as per the SSP Planning Meetings to address by-law and criminal-related activities.
TBC	Priority 4: Electricity	Solar Panels on streetlights in Ward 13 for Safety during Power cuts	Investigate the possible use of solar streetlight solutions	Not Applicable	Infrastructure Services	Electrical Services	Local	n/a	n/a	n/a	n/a	n/a	n/a	n/a	n/a	n/a	n/a	The Department: Electrical Services will be investigating possible solar streetlight solutions and including solar streetlighting in the next material tender that will be activated in 2025/26 financial year.
		Municipality to provide Floodlights in Hotspot areas Ward 13	Project is completed	Not Applicable	Infrastructure Services	Electrical Services	Local	n/a	n/a	n/a	n/a	n/a	n/a	©	n/a	n/a	n/a	6 floodlights were replaced in Ward 13 on 03 October 2023.



	WARD PRIORITIES: WARD 13																	
IDP	Ward Priority	Description of Ward Priority	K. D. C.	Unit of		Linkage to Department	ial / ial /	Deliverable Target						Perforr	mance	Rating	Departmental Comment	
Ref No			Key Performance Deliverables	Measurement	Linkage to Directorate		(National , Provincial District / Loc	2022/23	2023/24	2024/25	2025/26	2026/27	2022/23	2023/24	2024/25	2025/26	2026/27	
		Provision of electricity for informal settlements in Ward 13	Connection of electricity in informal settlements	Not Applicable	Infrastructure Services	Electrical Services	Local	n/a	n/a	n/a	n/a	n/a	n/a	n/a	n/a	n/a	n/a	All new electrical connections need to follow the formal application process via the municipal help desk. Once the application has been received, an assessment will be finalised, and quotations generated for the associated costs will become the responsibility of the applicant. This is not a new project but an existing infrastructure that requires additional connections; hence, the formal application process needs to be followed.
TBC	Priority 5: Open Spaces	Land identified at Sizamile Creche where there is unused land must be utilised for community food gardening in Ward 13	It is confirmed that the municipality has a lease agreement with StellCare and that decisions relating to what happens on this land are fied to the agreement	Not Applicable	Community and Protection Services	Community Development	Local	n/a	n/a	n/a	n/a	n/a	n/a	n/a	n/a	n/a	n/a	Collaborative discussions are underway with the leaseholder to investigate the establishment of food gardens on the property.
		Cutting of trees in Ward 13	Pruning of trees in Ward 13	Not Applicable	Community and Protection Services	Community Services	Local	n/a	n/a	n/a	n/a	n/a	n/a	n/a	n/a	n/a	n/a	Municipal trees were pruned in 2023. Trees on private property are the responsibility of the property owners.

Ward 14: Cllr. Maxwell Danana



9.5.14 Ward Priorities: Ward 14

Project completed.

Table 115: Ward 14 - Ward Priorities

0

rable 115: Ward 14 — Ward Priorities Project Rating

Project in progress.

WARD PRIORITIES: WARD 14 Deliverable Target Performance Rating Departmental Comment IDP Key Description of Unit of Linkage to Ref **Ward Priority** Performance Linkage to **Ward Priority** Measurement Department 2022/23 2023/24 2024/25 2025/26 2026/27 2022/23 2023/24 2024/25 2025/26 2026/27 No **Deliverables** Directorate Identification of Obtaining Percentage of The Northern Extension has been land for lowdevelopment income rights for the Northern earmarked as one of the projects Extension, Planning and that can accommodate various housing, semimixed-use Integrated urban housing, development Kayamandi Economic Human 90% 90% n/a n/a n/a n/a n/a n/a n/a income categories, as it is Capital Budget envisaged that 4 000-5 000 mixedand prospects for the Development Settlements actually spent use housing opportunities will be for middle-class Northern 30 June created. housing in Ward Extension. Priority 1: 14, Kayamandi. Kayamandi **TBC** Land and Obtaining Housing The Northern Extension has been Land development Percentage of identification of rights for the Northern earmarked as one of the projects serviced sites mixed-use Extension, Planning and Integrated that can accommodate various 90% 90% income categories, as it is and plots for development Kayamandi Economic Human n/a n/a n/a n/a n/a n/a n/a Development housing for the Capital Budget Settlements envisaged that 4 000-5 000 mixedactually spent development in Northern use housing opportunities will be Kayamandi. Extension, 30 June created. Kayamandi Makuphula / Kayamandi Hall must be upgraded; the The **Properties** Makuphula Hall will be old hall must be Makhuphula Priority 2: Management maintained, not reconstructed. torn down and Hall will be Corporate **TBC** Not Applicable and Municipal Community n/a n/a n/a n/a n/a n/a n/a n/a n/a There are no funds in the budget, Services a new one built maintained Hall Building and the informal houses are and and not Maintenance located next to the hall. maintained. reconstructed Construction of Makupula / Kayamandi Hall

Not completed / No budget available / District Function / Provincial Function



	WARD PRIORITIES: WARD 14																	
IDP	Ward Priority	Description of Ward Priority	Key Performance Deliverables		Linkage to Directorate	Linkage to Department	(National / Provincial /	Deliverable Target						Perfor	mance	Rating	Departmental Comment	
Ref No				Unit of Measurement				2022/23	2023/24	2024/25	2025/26	2026/27	2022/23	2023/24	2024/25	2025/26	2026/27	Departmental Confinent
	Priority 3: Safety and Security	CCTV cameras must be installed at Luyolo Street, next to the car wash	Installation of CCTV cameras is done per the CCTV Camera Masterplan and is funding- dependent	Not Applicable	Community and Protection Services	Protection Services	Local	n/a	n/a	n/a	n/a	n/a	n/a	n/a	n/a	n/a	n/a	A progress report is to be provided during the September 2024 public participation process.
TBC		CCTV camera must be installed at the corner of Setona Street and Swarts Close, closer to Kayamandi Clinic	Installation of CCTV cameras is done per the CCTV Camera Master Plan and is funding- dependent	Not Applicable	Community and Protection Services	Protection Services	Local	n/a	n/a	n/a	n/a	n/a	n/a	n/a	n/a	n/a	n/a	A progress report is to be provided during the September 2024 public participation process.
TBC	Priority 4: Electricity	Solar-powered floodlights as it will operate during load shedding at Watergang Area and Swarts Close and all floodlights in Ward 14	Investigate possible solar streetlights	Not Applicable	Infrastructure Services	Electrical Services	Local	n/a	n/a	n/a	n/a	n/a	n/a	n/a	n/a	n/a	n/a	The Department: Electrical Services will be investigating possible solar streetlight solutions and including solar streetlighting in the next material tender that will be activated in 2025/26 financial year.



	WARD PRIORITIES: WARD 14																	
IDP			Key				al / al /	Deliverable Target					Performance Rating					Departmental Comment
Ref No	Ward Priority	Description of Ward Priority	Performance Deliverables	Unit of Measurement	Linkage to Directorate		(National / Provincial /	2022/23	2023/24	2024/25	2025/26	2026/27	2022/23	2023/24	2024/25	2025/26	2026/27	
TBC	Priority 5: Community Hall	Municipality to utilise the land located at Makuphula Street, near the old houses that will be demolished for the construction of an Old Age Home and subsequent maintenance	No funds on the MTREF	Not Applicable	Community and Protection Services	Community Development	Local	n/a	n/a	n/a	n/a	n/a	n/a	n/a	n/a	n/a	n/a	The Makuphula Hall will be maintained, not reconstructed. There are no funds in the budget, and the informal houses are located next to the hall.

Project in progress.



9.5.15 Ward Priorities: Ward 15

Ward 15: Cllr. Elliot Masimini

Table 116: Ward 15 – Ward Priorities

Project completed.

Project Rating

Not completed / No budget available / District Function / Provincial Function

	<u> </u>				'													
					WARD PRIOR	ITIES: WARD 15												
IDP		Description of	Key	Unit of		limbono do	ial / ial / Local/		Delive	erable T	arget			Perfori	mance	Rating		Departmental Comment
Ref No	Ward Priority	Description of Ward Priority	Performance Deliverables	Unit of Measurement	Linkage to Directorate	Linkage to Department	(National , Provincial , District / Loc	2022/23	2023/24	2024/25	2025/26	2026/27	2022/23	2023/24	2024/25	2025/26	2026/27	·
	Priority 1: Land	Request for housing for backyarders in Ezintenteni Zone N	Obtaining development rights for mixed-use development for the Northern Extension, Kayamandi	Percentage of the Northern Extension, Kayamandi Capital Budget actually spent 30 June	Planning and Economic Development	Integrated Human Settlements	Local	90%	90%	n/a	n/a	n/a	n/a	n/a	n/a	n/a	n/a	The Northern Extension has been earmarked as one of the projects that can accommodate various income categories, as it is envisaged that ±4 000 - 5 000 mixed-use housing opportunities will be created. A land use application has been submitted to the Planning Department for a Municipal Planning Tribunal (MPT) decision.
TBC	and Housing	Housing block Approach system in Kayamandi	Council has adopted in Zone O a block approach and Temporary Relocation Area (IRA) was established to implement the block approach	Not Applicable	Infrastructure Services	PMU	Local	n/a	n/a	n/a	n/a	n/a	n/a	n/a	n/a	n/a	n/a	This project is currently being implemented by the Department: Project Management Unit.



					WARD PRIOR	ITIES: WARD 15												
IDP			Key				al / al / ocal/		Delive	erable T	arget			Perfor	mance	Rating		Departmental Comment
Ref No	Ward Priority	Description of Ward Priority	Performance Deliverables	Unit of Measurement	Linkage to Directorate	Linkage to Department	(National , Provincial , District / Loc	2022/23	2023/24	2024/25	2025/26	2026/27	2022/23	2023/24	2024/25	2025/26	2026/27	
TBC	Priority 2: Multipurpose centre	Youth skills development centre or multipurpose centre in Kayamandi	The construction of a Thusong Centre is a provincial function. (Department of Local Government	Not Applicable	Corporate Services	Properties Management and Municipal Building Maintenance	Local	n/a	n/a	n/a	n/a	n/a	8	n/a	n/a	n/a	n/a	There is no space in the Kayamandi area to build a Multi-Purpose Centre. The municipality will forward the ward priority to the provincial sector department.
ТВС	Priority 3: Local Economic Development	The focal point is to assist growing entrepreneurs with funding and skills development to grow their businesses in Kayamandi	The municipality has implemented an SMME training programme through its external body performing a municipal function	Not Applicable	Planning and Economic Development	Development Planning	Local	n/a	n/a	n/a	n/a	n/a	©	n/a	n/a	n/a	n/a	The municipality will identify additional training opportunities during the 2023/24 financial year. CDWM also makes funding in the amount of R100 000 available to SMMEs annually. A progress report is to be provided during the September 2024 public participation process.
TBC	Priority 4: Parks	Request parks to be renovated on Forest Drive and Vineyard Street	The parks are maintained regularly	Not Applicable	Community and Protection Services	Community Services	Local	n/a	n/a	n/a	n/a	n/a	=	=	n/a	n/a	n/a	The municipality requests that the community take ownership of the parks to prevent vandalism.
TBC	Priority 5: Safety and Security	Establish and support Neighbourhood watch in Ward 15	The establishment of NWH is the mandate of the Provincial Department of Policing Oversight and Community Safety (POCS)	Not Applicable	Community and Protection Services	Protection Services	Local	n/a	n/a	n/a	n/a	n/a	n/a	n/a	n/a	n/a	n/a	The municipality liaised with the Department of Police Oversight and Community Safety regularly through the office of the NHW Liaison Officer.



					WARD PRIOR	ITIES: WARD 15												
IDP			Key				al / al / ocal/		Delive	erable T	arget			Perfor	mance	Rating		Departmental Comment
Ref No	Ward Priority	Description of Ward Priority	Performance Deliverables	Unit of Measurement	Linkage to Directorate	Linkage to Department	(National / Provincial / District / Loc	2022/23	2023/24	2024/25	2025/26	2026/27	2022/23	2023/24	2024/25	2025/26	2026/27	
		Establish the Green paths working with Neighbourhood Watch in Ward 15. Green Paths refers to the safe walking zone in Ward 15. Hotspots are Fire Street, Bassi Street, Forth Street and Vineyard Street. Neighbourhood Watch visibility on these streets would ensure safety in Ward 15	The Department: Protection Services held ward meetings to address importance of community involvement	Not Applicable	Community and Protection Services	Protection Services	Local	n/a	n/a	n/a	n/a	n/a	n/a	n/a	n/a	n/a	n/a	The Neighbourhood Watch Coordinator also engaged through awareness sessions.
		Increase patrols of Law Enforcement in Ward 15	Conduct sporadic crime prevention operations within the WCO24	Number of sporadic crime prevention operations conducted within the WCO24 by 30 June	Community and Protection Services	Protection Services	Local	n/a	92	n/a	n/a	n/a	n/a	n/a	n/a	n/a	n/a	Sporadic joint operations are held as per the SSP planning meeting to address by-law offences and criminal activities.
		Install cameras at Basi Street, Vineyard Street, 7 th Avenue and 8 th Avenue	Installation of CCTV cameras is done per the CCTV Camera Master Plan and is funding- dependent	Not Applicable	Community and Protection Services	Protection Services	Local	n/a	n/a	n/a	n/a	n/a	n/a	n/a	n/a	n/a	n/a	A progress report is to be provided during the September 2023 public participation process.

9.5.16 Ward Priorities: Ward 16





Table 117: Ward 16 – Ward Priorities

Project Rating

Project completed.

Project in progress.

Project Rating

Not completed / No budget available / District Function / Provincial Function

					WARD PRIOF	RITIES: WARD 16												
IDP			Key				al / al / ocal/		Delive	erable T	arget			Perfor	mance	Rating		Departmental
Ref No	Ward Priority	Description of Ward Priority	Performance Deliverables	Unit of Measurement	Linkage to Directorate	Linkage to Department	(National / Provincial / District / Loca	2022/23	2023/24	2024/25	2025/26	2026/27	2022/23	2023/24	2024/25	2025/26	2026/27	Comment
		Municipality to provide stand- alone plots for housing in Cloetesville.	To obtain development rights on Erf 7001, Cloetesville by providing GAP housing	Percentage of the Erf 7001, Cloetesville Capital Budget actually spent by 30 June	Planning and Economic Development	Integrated Human Settlements	Local	90%	90%	n/a	n/a	n/a	n/a	n/a	n/a	n/a	n/a	The appointed service provider submitted the land use application to obtain development rights, which was published for public comment. The public participation process closed on 25 February 2024. The objective of the housing project is to make provision for ±210 medium- to high-GAP housing opportunities.
ТВС	Priority 1: Land and Housing	Municipality to provide basic services for backyarders in Cloetesville	The Directorate: Infrastructure Services must develop a policy for the provision of services to backyarders	Not Applicable	Planning and Economic Development	Integrated Human Settlements	Local	n/a	n/a	n/a	n/a	n/a	n/a	n/a	n/a	n/a	n/a	A progress report is to be provided during the September 2024 public participation process.
		Upgrading of Municipal flats on Pine, Primrose, Eike and Jakaranda Streets	There are no funds available on the MTREF	Not Applicable	Planning and Economic Development	Integrated Human Settlements	Local	n/a	n/a	n/a	n/a	n/a	n/a	n/a	n/a	n/a	n/a	There are no funds available on the MTREF period 2022 – 2027.



					WARD PRIOR	ITIES: WARD 16												
IDP			Key				al / ial / ocal/		Delive	erable T	arget			Perfor	mance	Rating		Departmental
Ref No	Ward Priority	Description of Ward Priority	Performance Deliverables	Unit of Measurement	Linkage to Directorate	Linkage to Department	(National , Provincial , District / Loc	2022/23	2023/24	2024/25	2025/26	2026/27	2022/23	2023/24	2024/25	2025/26	2026/27	Comment
		Utilising empty plots for housing in Cloetesville.	To obtain development rights identified sites in Cloetesville for possible housing opportunities	Percentage of Capital Budget actually spent by 30 June	Planning and Economic Development	Integrated Human Settlements	Local	n/a	90%	90%	90%	n/a	n/a	n/a	n/a	n/a	n/a	Council approved that an investigation should be undertaken on certain erven in Cloetesville whereby development rights can be obtained for housing opportunities. A funding application was submitted to the Provincial Department of Human Settlements to execute the Council's decision.
		Outline areas for selection to erect affordable and RDP housing.to make away with constraints and backlogs in Cloetesville.	To obtain development rights identified sites in Cloetesville for possible housing opportunities	Percentage of Capital Budget actually spent by 30 June	Planning and Economic Development	Integrated Human Settlements	Local	n/a	90%	90%	90%	n/a	n/a	n/a	n/a	n/a	n/a	Council approved that an investigation should be undertaken on certain erven in Cloetesville whereby development rights can be obtained for housing opportunities. A funding application was submitted to the Provincial Department of Human Settlements to execute the Council's decision.
		To phase it out in an impact full manner to accomplish the fair distribution of the housing matter	Allocation of housing is done in terms of the National Housing Code 2009 and Municipal Policies	Not Applicable	Planning and Economic Development	Integrated Human Settlements	Local	n/a	n/a	n/a	n/a	n/a	n/a	n/a	n/a	n/a	n/a	The National Housing Code 2009 and municipal policies apply.
ТВС	Priority 2: Safety and security	More visible Law Enforcement in Cloetesville	Conduct sporadic crime prevention operations within the WCO24	Number of sporadic crime prevention operations conducted within the WCO24 by 30 June	Community and Protection Services	Protection Services	Local	n/a	92	n/a	n/a	n/a	n/a	n/a	n/a	n/a	n/a	A progress report is to be provided during the September 2023 public participation process.



					WARD PRIOR	ITIES: WARD 16												
IDP			Key				al / ial / ocal/		Delive	erable T	arget			Perfor	mance	Rating		Departmental
Ref No	Ward Priority	Description of Ward Priority	Performance Deliverables	Unit of Measurement	Linkage to Directorate	Linkage to Department	(National , Provincial District / Loc	2022/23	2023/24	2024/25	2025/26	2026/27	2022/23	2023/24	2024/25	2025/26	2026/27	Comment
		More patrol assistance from Law Enforcement in Cloetesville	Conduct sporadic crime prevention operations within the WCO24	Number of sporadic crime prevention operations conducted within the WCO24 by 30 June	Community and Protection Services	Protection Services	Local	n/a	92	n/a	n/a	n/a	n/a	n/a	n/a	n/a	n/a	Sporadic joint operations are held as per the SSP planning meeting to address the by-law offences and criminal activities.
		More cameras in gangster areas with 24-hour mobile Law Enforcement units in the community of Cloetesville	Conduct sporadic crime prevention operations within the WCO24	Number of sporadic crime prevention operations conducted within the WCO24 by 30 June	Community and Protection Services	Protection Services	Local	n/a	92	n/a	n/a	n/a	n/a	n/a	n/a	n/a	n/a	Sporadic joint operations are held as per the SSP planning meeting to address the by-law offences and criminal activities.
		Neighbourhood watch and security awareness with community involvement Ward 16	The establishment of NWH is the mandate of POCS	Not Applicable	Community and Protection Services	Protection Services	Local	n/a	n/a	n/a	n/a	n/a	n/a	n/a	n/a	n/a	n/a	The establishment of NWH is the mandate of POCS. Two NHW structures have been established in Ward 16.
TBC	Priority 3: Local Economic Development	More EPWP projects for the youth and the disabled in Cloetesville	The number of jobs created through the municipality's local economic development initiatives including capital projects (NKPI Proxy - MSA, Reg. \$10(d))	The number of jobs created through the municipality's local economic development initiatives including capital projects (NKPI Proxy - MSA, Reg. \$10(d))	Planning and Economic Development	Development Planning	Local	1300	n/a	n/a	n/a	n/a	©	n/a	n/a	n/a	n/a	Target applicable for the WC024. The selection of participants currently prioritises the appointment of women, youth, and the disabled.



					WARD PRIOR	ITIES: WARD 16												
IDP			Key				al / al / ocal/		Delive	erable T	arget			Perfor	mance	Rating		Departmental
Ref No	Ward Priority	Description of Ward Priority	Performance Deliverables	Unit of Measurement	Linkage to Directorate	Linkage to Department	(National / Provincial / District / Local/	2022/23	2023/24	2024/25	2025/26	2026/27	2022/23	2023/24	2024/25	2025/26	2026/27	Comment
		Youth camps, youth orientation and skills development programmes in Cloetesville	All skills development opportunities will be communicated to the youth of Ward 16 through the ward office	Not Applicable	Community and Protection Services	Community Development	Local	n/a	n/a	n/a	n/a	n/a	n/a	e	n/a	n/a	n/a	An engagement with Chrysalis Academy will be held in the 2023/24 financial year.
		Training programmes for women empowerment to equip themselves to self-sustainability e.g. back yard gardens, selling their products. Crochet and knitting and business start-ups in Cloetesville	The focus of the Department for the next five (5) years is on SMME Training and Development	Not Applicable	Planning and Economic Development	Development Planning	Local	n/a	n/a	n/a	n/a	n/a	@	n/a	n/a	n/a	n/a	Currently, there are local NGO's that deal with product development and product training projects.
		Wheelchair access to the swimming pool facility e.g., the gate in Cloetesville	Completed	Not Applicable	Community and Protection Services	Community Services	Local	n/a	n/a	n/a	n/a	n/a	©	n/a	n/a	n/a	n/a	Completed. A wheelchair pathway was constructed, entering from Curry Street.
ТВС	Priority 4: Sports and Culture	Entry into the swimming pool in Cloetesville	The swimming pool will open with the appointment of lifeguards	Not Applicable	Community and Protection Services	Community Services	Local	n/a	n/a	n/a	n/a	n/a	=	©	n/a	n/a	n/a	The swimming pool is open. A progress report is to be provided during the September 2023 public participation process.
		Transform the tennis court into a more useful entity for the community of Cloetesville	Upgrade of the Cloetesville tennis courts	Number of Cloetesville tennis courts upgraded by 30 June	Community and Protection Services	Community Services	Local	2	n/a	n/a	n/a	n/a	(2)	n/a	n/a	n/a	n/a	A contractor has been appointed to upgrade the tennis courts. After completion, the tennis courts will be painted as multipurpose courts.



					WARD PRIOR	RITIES: WARD 16												
IDP			Key				ial / ial / ocal/		Delive	erable T	arget			Perfor	mance	Rating		Departmental
Ref No	Ward Priority	Description of Ward Priority	Performance Deliverables	Unit of Measurement	Linkage to Directorate	Linkage to Department	(National / Provincial , District / Loc	2022/23	2023/24	2024/25	2025/26	2026/27	2022/23	2023/24	2024/25	2025/26	2026/27	Comment
		Floodlights on Cloetesville Sportsground	Upgrade of the Cloetesville Sportsground floodlights	Number of Cloetesville Sportsground floodlights upgraded by 30 June	Community and Protection Services	Community Services	Local	2	n/a	n/a	n/a	n/a	(2)	n/a	n/a	n/a	n/a	Project is 90% completed.
		Place fencing next to the railway track on the Municipal side of the walkway in Crombie Street of White City, not on the PRASA side	It is not feasible for a fence to be installed on municipal property. The fence must be installed on the PRASA property	Not Applicable	Infrastructure Services	Roads, Transport and Storm Water (RTS)	Local	n/a	n/a	n/a	n/a	n/a	n/a	n/a	n/a	n/a	n/a	The municipality will forward the request to PRASA and provide feedback during the September 2023 public participation process.
ТВС	Priority 5: Roads and safety	Tar pavements in Pine, Primrose and Eland Streets	Conduct an assessment to construct tar pavements on Pine, Primrose and Eland Streets	Number of assessments conducted to construct tar pavements in Pine, Primrose and Eland Streets by 30 June	Infrastructure Services	Roads, Transport and Storm Water (RTS)	Local	n/a	1	n/a	n/a	n/a	n/a	(4)	n/a	n/a	n/a	The NMT network is extended annually taking into account the NMT Masterplan, community requests and available resources. A report is compiled on the annual implementation of NMT.
		Ramp for disabled residents in Ward 16	Construct a ramp for disabled residents at the Steps	Number of ramps constructed for disabled residents at the Steps by 30 December	Infrastructure Services	Roads, Transport and Storm Water (RTS)	Local	1	n/a	n/a	n/a	n/a	©	n/a	n/a	n/a	n/a	Completed.
		Universal access / ramp for the disabled to the Cloetesville shopping centre	An assessment was carried out and found not to be feasible	Not Applicable	Infrastructure Services	Roads, Transport and Storm Water (RTS)	Local	n/a	n/a	n/a	n/a	n/a	n/a	©	n/a	n/a	n/a	Completed.



					WARD PRIOR	RITIES: WARD 16												
IDP			Key				al / al / ocal/		Delive	erable T	arget			Perfor	mance	Rating		Departmental
Ref No	Ward Priority	Description of Ward Priority	Performance Deliverables	Unit of Measurement	Linkage to Directorate	Linkage to Department	(National / Provincial / District / Local/	2022/23	2023/24	2024/25	2025/26	2026/27	2022/23	2023/24	2024/25	2025/26	2026/27	Comment
		Sign boards to all public facilities in Cloetesville	Update signage at the Cloetesville sport facility	Number of signage at the Cloetesville sports facility was updated by 30 June	Community and Protection Services	Community Services	Local	2	n/a	n/a	n/a	n/a	©	n/a	n/a	n/a	n/a	All parks have the necessary signboards with the rules.



9.5.17 Ward Priorities: Ward 17

Ward 17: Cllr. Peter Johnson

Table 118: Ward 17 – Ward Priorities

Project Rating

Project completed.

Project in progress.

Project Rating

Not completed / No budget available / District Function / Provincial Function

					WAR	D PRIORITIES: WAI	RD 17											
IDP		Description					al/ ial/ ocal/		Deli	verable Ta	rget			Perf	ormance	Rating		Departmental
Ref No	Ward Priority	of Ward Priority	Key Performance Deliverables	Unit of Measurement	Linkage to Directorate	Linkage to Department	(National / Provincial / District / Local/	2022/23	2023/24	2024/25	2025/26	2026/27	2022/23	2023/24	2024/25	2025/26	2026/27	Comment
ТВ	Priority 1:	Upgrading of Municipal flats in Rhodes Street: Melody, Monte Christo, Monte Ray and Mountview blocks	There are no funds available on the MTREF for the upgrading	Not Applicable	Planning and Economic Development	Integrated Human Settlements	Local	n/a	n/a	n/a	n/a	n/a	n/a	n/a	n/a	n/a	n/a	There are no funds available on the MTREF period 2022 – 2027 for the upgrading.
Ċ	Housing	Fencing of apartments in Kloof and Rhode streets	Fencing of apartments in Kloof and Rhode streets	Not Applicable	Planning and Economic Development	Integrated Human Settlements	Local	n/a	n/a	n/a	n/a	n/a	n/a	\(\text{\ti}\text{\texi{\text{\texi{\text{\ti}}}\\ \text{\text{\text{\text{\text{\text{\text{\text{\text{\tex{\tex	n/a	n/a	n/a	The first phase of fencing for Block A in Long and Kloof Street commenced in the 2023/24 financial year. The project will be rolled out as a multi-year project.ar project
	Priority 2: Open spaces safety	Close "Die Gang" in Williams Road that leads into ERF 7181 (safety hazard)	Conduct an assessment on the closure of "Die Gang" in Williams Road that leads into ERF 7181	Number of assessments conducted on the closure of "Die Gang" in Williams Road that leads into ERF 7182 by 30 June	Infrastructure Services	Roads, Transport and Storm Water (RTS)	Local	n/a	n/a	1	n/a	n/a	n/a	n/a	n/a	n/a	n/a	A progress report is to be provided during the September 2024 public participation process.



					WAR	D PRIORITIES: WAI	RD 17											
IDP		Description					al / al / ocal/		Deli	verable To	ırget			Perfo	ormance	Rating		Departmental
Ref No	Ward Priority	of Ward Priority	Key Performance Deliverables	Unit of Measurement	Linkage to Directorate	Linkage to Department	(National / Provincial / District / Loc	2022/23	2023/24	2024/25	2025/26	2026/27	2022/23	2023/24	2024/25	2025/26	2026/27	Comment
		Upgrading of existing play parks in Ward 17	Conduct a meeting with the ward councillor, ward committee and Department: Community Services	Not Applicable	Community and Protection Services	Community Services	Local	n/a	n/a	n/a	n/a	n/a	n/a	n/a	n/a	n/a	n/a	Kloof Street Park has constant vandalism. This requires a meeting with the ward councillor, ward committee, and Department: Community Services to discuss a way forward / solution.
		Beautificatio n of open spaces in Ward 17	Further discussion will be conducted with the ward councillor to identify the areas referred to	Not Applicable	Community and Protection Services	Community Services	Local	n/a	n/a	n/a	n/a	n/a	n/a	n/a	n/a	n/a	n/a	A progress report is to be provided during the April 2024 public participation process.
ТВС	Priority 3: Infrastructure services	Parking is required at the entrances of Rieternbosch and Pieter Langeveld Schools	Compile designs for the construction of parking at the entrances of Rietembosch and Pieter Langeveld Schools	Number of designs were compiled for the construction of parking at the entrances of Rieternbosch and Pieter Langeveld Schools by 30 June	Infrastructure Services	Roads, Transport and Storm Water (RTS)	Local	n/a	1	n/a	n/a	n/a	n/a	n/a	n/a	n/a	n/a	Project to commence by 30 June 2024.
		Resurfacing of parking areas at Kloof and Rhode Streets flats	Resurface of parking areas at Kloof and Rhode Streets flats	Number of parking areas resurfaced at Kloof and Rhode Streets flats by 30 June.	Planning and Economic Development	Integrated Human Settlements	Local	n/a	n/a	1	n/a	The project will be implemented in the 2024/25 financial year.						



					WAR	D PRIORITIES: WAI	RD 17											
IDP		Description					al / ial / ocal/		Deli	verable To	ırget			Perfo	ormance	Rating		Departmental
Ref No	Ward Priority	of Ward Priority	Key Performance Deliverables	Unit of Measurement	Linkage to Directorate	Linkage to Department	(National / Provincial / District / Local	2022/23	2023/24	2024/25	2025/26	2026/27	2022/23	2023/24	2024/25	2025/26	2026/27	Comment
		Kloof Street flats require 1 Wheelie bin per flat	Installation of bulk underground waste receptacles (subject to suitable location)	Number of bulk underground waste receptacles installed by 30 June (subject to suitable location)	Infrastructure Services	Waste Management	Local	n/a	n/a	n/a	1	n/a	n/a	n/a	n/a	n/a	n/a	The unit will be installed once the new tender is in place by 30 June 2025.
		Streetlights required in Kloof Street (both sides of the park)	Completed	Not Applicable	Infrastructure Services	Electrical Services	Local	n/a	n/a	n/a	n/a	n/a	©	n/a	n/a	n/a	n/a	The project was completed in the 2021/22 financial year (April 2022).
		Construction of pavements in Raziet, Pool, Ortell, King, Isaacs, and Hine Roads	Partly implemented, the NMT network is extended annually taking.into account the NMT Masterplan, community request and available resource	Not Applicable	Infrastructure Services	Roads, Transport and Storm Water (RTS)	Local	n/a	n/a	n/a	n/a	n/a	n/a	©	n/a	n/a	n/a	A report is compiled on the annual implementation of NMT.
TB C	Priority 4: Local Economic Development	Create job opportunities for unemployed residents: main focus on youth in Cloetesville	The number of jobs created through the municipality's local economic development initiatives including capital projects (NKPI Proxy - MSA, Reg. S10(d))	The number of jobs created through the municipality's local economic development initiatives including capital projects (NKPI Proxy - MSA, Reg. \$10(d))	Planning and Economic Development	Development Planning	Local	1300	n/a	n/a	n/a	n/a	n/a	©	n/a	n/a	n/a	The selection of participants currently prioritises the appointment of women, youth, and the disabled.



					WAR	D PRIORITIES: WAI	RD 17											
IDP		Description					al / al / ocal/		Deli	verable To	ırget			Perfo	ormance	Rating		Departmental
Ref No	Ward Priority	of Ward Priority	Key Performance Deliverables	Unit of Measurement	Linkage to Directorate	Linkage to Department	(National / Provincial / District / Local/	2022/23	2023/24	2024/25	2025/26	2026/27	2022/23	2023/24	2024/25	2025/26	2026/27	Comment
		Skills developmen t programme in Cloetesville.	Accredited youth skills training is implemented each year. Three courses are already in progress	Not Applicable	Community and Protection Services	Community Development	Local	n/a	n/a	n/a	n/a	n/a	n/a	=	n/a	n/a	n/a	All training opportunities were communicated to ward offices.
		Liaise with Provincial and National Governments to create opportunities locally	Coordination with all spheres of government occurs through the IDP / Budget / MSDF legislative processes	Not Applicable	Planning and Economic Development	Development Planning	Local	n/a	n/a	n/a	n/a	n/a	n/a	=	n/a	n/a	n/a	Coordination with all spheres of government occurs through the IDP / Budget / MSDF legislative processes.
ТВ	Priority 5: Safety and	Provide equipment support for NHW in Ward 17	Provision of NHW equipment for Ward 17	Not Applicable	Community and Protection Services	Protection Services	Local	n/a		n/a	n/a	n/a	n/a	n/a	n/a	n/a	n/a	The core function of POCS. The municipality plays a supportive role
C	Security	CCTV cameras in Ward 17	Installation of CCTV cameras is in Ward 17	Not Applicable	Community and Protection Services	Protection Services	Local	n/a	n/a	n/a	n/a	n/a	n/a	n/a	n/a	n/a	n/a	Installation of CCTV cameras is done per the CCTV Camera Masterplan and is funding- dependent.



9.5.18 Ward Priorities: Ward 18



Table 119: Ward 18 - Ward Priorities

Ward 18: Cllr. JC Anthony **Project Rating** 0 Project completed. Project in progress. Not completed / No budget available / District Function / Provincial Function

					WARD PRIOR	ITIES: WARD 18												
IDP							al / ial /		Delive	erable '	Target			Perfo	rmance	Rating		Departmental Comment
Ref No	Ward Priority	Description of Ward Priority	Key Performance Deliverables	Unit of Measurement	Linkage to Directorate	Linkage to Department	(National / Provincial /	2022/23	2023/24	2024/25	2025/26	2026/27	2022/23	2023/24	2024/25	2025/26	2026/27	
TB C	Priority 1: Access to Housing and basic services	Investigation of social housing at farms 739 and 737 Klapmuts	Klapmuts is currently not registered as a Restructuring Zone for Social Housing	Not Applicable	Planning and Economic Development	Integrated Human Settlements	Local	n/a	n/a	n/a	n/a	n/a	n/a	n/a	n/a	n/a	n/a	Social housing can only be implemented if the National Minister of Human Settlements approves a restructuring zone (RZ). Land must first be identified for a social housing project, and thereafter, an application can be submitted to the national and provincial governments. Funding has been made available in the 2023/24 financial year for studies / applications for restructuring zones, and the Department: Housing Development is in the process of following a competitive procurement process to appoint a suitable service provider.
		Installation and upgrading of ablution facilities within the La Rochelle and Mandela City informal settlements for all residents	The Department: Informal Settlements monitors and reports on these facilities regularly	Not Applicable	Infrastructure Services Planning and Economic Development	Water and Sanitation Services Integrated Human Settlements	Local	n/a	n/a	n/a	n/a	n/a	n/a	n/a	n/a	n/a	n/a	A progress report is to be provided during the September 2024 public participation process.



					WARD PRIOR	ITIES: WARD 18												
IDP							a / a /		Delive	erable '	Target			Perfo	rmance	Rating		Departmental Comment
Ref No	Ward Priority	Description of Ward Priority	Key Performance Deliverables	Unit of Measurement	Linkage to Directorate	Linkage to Department	(National , Provincial	2022/23	2023/24	2024/25	2025/26	2026/27	2022/23	2023/24	2024/25	2025/26	2026/27	Departmental Comment
		Upgrading the electricity network capacity to provide electricity access for residents in La Rochelle informal settlements and the whole of Klapmuts Town	The area is an Eskom area of supply. The project must be implemented by Eskom	Not Applicable	Infrastructure Services	Electrical Services	Local	n/a	n/a	n/a	n/a	n/a	n/a	n/a	n/a	n/a	n/a	The Department: Electrical Services will forward the request to Eskom. Progress report to be provided during the September 2024 public participation process.
		Municipality to provide funding to buy land in Klapmuts for 600 RDP housing development units. Various portions of land are available in Klapmuts to buy in Land adjacent to Mandela City at Arra Farms and various other portions are available to supply Klapmuts Communities with residential units	A desktop study was conducted to investigate for potential developable sites in the greater Klapmuts area for future housing developments	Not Applicable	Planning and Economic Development	Integrated Human Settlements	Local	n/a	n/a	n/a	n/a	n/a	n/a	n/a	n/a	n/a	n/a	The Provincial Department of Infrastructure (PDoI) is responsible for providing funding to acquire land for housing. A funding application will only be submitted to PDoI once the Council approves the acquisition of a specific site(s).
TB C	Priority 2: Local Economic Development	Job creation projects in Klapmuts. EPWP workers / learnership should be made available to young people to be trained as firefighters in Klapmuts to sustain the need	Those who are interested can join the Fire Reservist Project. The Reservist process allows access to training	Not Applicable	Community and Protection Services	Protection Services	Local	n/a	n/a	n/a	n/a	n/a	n/a	n/a	n/a	n/a	n/a	Becoming part of the project will make participants eligible to receive training as firefighters depending on the availability of positions and the training conducted by the District Municipality. Learnership funding opportunities will be tabled with the Department: LED.



					WARD PRIOR	ITIES: WARD 18												
IDB							; 		Delive	erable '	Target			Perfo	rmance	Rating		Departmental Comment
IDP Ref No	Ward Priority	Description of Ward Priority	Key Performance Deliverables	Unit of Measurement	Linkage to Directorate	Linkage to Department	(National / Provincial /	2022/23	2023/24	2024/25	2025/26	2026/27	2022/23	2023/24	2024/25	2025/26	2026/27	Departmental Comment
		Creation of jobs for the Klapmuts Community. A structured method should be done to secure Klapmuts Community with permanent jobs as security workers at the sports field and EPWP to clean Mandela City and La Rochelle	The EPWP workers clean all areas including Mandela City and La Rochelle	Not Applicable	Community and Protection Services	Protection Services	Local	n/a	n/a	n/a	n/a	n/a	n/a	n/a	n/a	n/a	n/a	EPWP workers appointed in Klapmuts are from the Klapmuts community. No budget was made available for EPWP workers to work at the sportsground.
		Development of job creation projects - The buying / selling of refuse or Swop Shop idea should be introduced in Klapmuts	The procurement process was concluded to obtain a service provider to operate a Swop Shop, which was unsuccessfu	Not Applicable	Infrastructure Services	Waste Management	Local	n/a	n/a	n/a	n/a	n/a	@	n/a	n/a	n/a	n/a	The Swop Shop took place in June 2023, conducted by the municipality. Additional events are planned for the 2023/24 financial year.
ТВС	Priority 4: Safety and security	Cameras should be put in all strategic areas in the Ward to stop the flow of crime in Ward 18. LPQ and 360 rotating cameras must be installed at the 2 robots on R44 and 1 camera on the N1 Bridge entrance, 1 camera on Groenfontein road, 1 camera in Klapmuts Clubhouse and 1 camera in Mandela City	Installation of CCTV cameras is done per the CCTV Camera Master Plan and is funding- dependent	Not Applicable	Community and Protection Services	Protection Services	Local	n/a	n/a	n/a	n/a	n/a	n/a	n/a	n/a	n/a	n/a	A progress report is to be provided during the September 2024 public participation process.



					WARD PRIOR	RITIES: WARD 18												
IDP							al /		Delive	erable 1	Target			Perfo	rmance	Rating		Departmental Comment
Ref No	Ward Priority	Description of Ward Priority	Key Performance Deliverables	Unit of Measurement	Linkage to Directorate	Linkage to Department	(National / Provincial ,	2022/23	2023/24	2024/25	2025/26	2026/27	2022/23	2023/24	2024/25	2025/26	2026/27	
		Installation of cameras on the R44 and inside the Klapmuts area to stop the highflyers coming in to rob the business sector of the town	Installation of CCTV cameras is done per the CCTV Camera Master Plan and is funding- dependent	Not Applicable	Community and Protection Services	Protection Services	Local	n/a	n/a	n/a	n/a	n/a	n/a	n/a	n/a	n/a	n/a	A progress report is to be provided during the September 2024 public participation process.
		Deployment of 15 EPWP workers as Law Enforcement personnel to render services in Klapmuts	Conduct sporadic crime prevention operations within the WCO24	Number of sporadic crime prevention operations conducted within the WCO24 by 30 June	Community and Protection Services	Protection Services	Local	n/a	92	n/a	n/a	n/a	n/a	n/a	n/a	n/a	n/a	Sporadic joint operations are held as per SSP planning meetings to address by-law offences and criminal activities.
		Traffic calming measures at Groenfontein Street, Klapmuts	Due to road classification, it is not possible to construct traffic calming measures	Not Applicable	Infrastructure Services	Roads, Transport and Storm Water (RTS)	Local	n/a	n/a	n/a	n/a	n/a	n/a	n/a	n/a	n/a	n/a	Traffic enforcement is to be increased.
		Upgrading the streetlights in the old residential areas in Klapmuts	Streetlighting in the Klapmuts area has been taken over by Stellenbosch Municipality and maintenance	Not Applicable	Infrastructure Services	Roads, Transport and Storm Water (RTS)	Local	n/a	n/a	n/a	n/a	n/a	n/a	n/a	n/a	n/a	n/a	All the repairs in the area are dependent on the availability of Eskom staff to isolate the electricity infrastructure that feeds the streetlighting in the area. The contact numbers for complaints to be logged are: 021 808 8343/8957/8214, engineering.services@stellenbos ch.gov.za, or alternatively, after hours: 021 808 8890, control room: 079 622 4722.



					WARD PRIOR	ITIES: WARD 18												
IDP							a / a /		Delive	erable '	Target			Perfo	mance	Rating		Departmental Comment
Ref No	Ward Priority	Description of Ward Priority	Key Performance Deliverables	Unit of Measurement	Linkage to Directorate	Linkage to Department	(National / Provincial /	2022/23	2023/24	2024/25	2025/26	2026/27	2022/23	2023/24	2024/25	2025/26	2026/27	
TB C	Priority 4: Spatial Development Planning	The spatial development plan for Klapmuts needs to be updated for the town to be united – as the boundaries of the town are divided into two municipalities - Drakenstein and Stellenbosch. Ward base planning needs to be a continuous function in this area – as apartheid planning is still on in Klapmuts	The application to the Municipal Demarcation Board ("MDB") for the re-alignment of the boundaries between Klapmuts North and South has been submitted on 31 March 2022	Not Applicable	Planning and Economic Devel4pment	Development Planning	Local	n/a	n/a	n/a	n/a	n/a	n/a	n/a	n/a	n/a	n/a	The proposal to include Klapmuts North within the municipal administrative boundaries of Stellenbosch Municipality was advertised in the media on 30 March 2023 for public comment, by the Municipal Demarcation Board.
		Beautification of the town centre in Klapmuts	Further discussions will be facilitated with the ward councillor to identify the area	Not Applicable	Community and Protection Services	Community Services	Local	n/a	n/a	n/a	n/a	n/a	n/a	n/a	n/a	n/a	n/a	A progress report is to be provided during the April 2024 public participation process.
TB C	Priority 5: Open spaces, Parks, and sports	Develop a new sports field in Klapmuts	Land needs to be identified by the Directorate: Planning and Economic Development	Not Applicable	Community and Protection Services	Community Services	Local	n/a	n/a	n/a	n/a	n/a	n/a	n/a	n/a	n/a	n/a	A progress report is to be provided during the April 2024 public participation process.
		Upgrading of existing play parks in Klapmuts upgrade	Further discussions will be facilitated with the ward councillor to determine the feasibility of the request	Not Applicable	Community and Protection Services	Community Services	Local	n/a	n/a	n/a	n/a	n/a	n/a	n/a	n/a	n/a	n/a	A progress report is to be provided during the April 2024 public participation process.



9.5.19 Ward Priorities: Ward 19



Table 120: Ward 19 – Ward Priorities

Ward 19: Cllr. James Williams

					Project Rating
©	Project completed.	<u></u>	Project in progress.	8	Not completed / No budget available / District Function / Provincial Function

					WARD PRIORI	TIES: WARD 19												
IDP			Key				al / al / ocal/		Deliv	erable 1	Target			Perfor	mance	Rating		Departmental Comment
Ref No	Ward Priority	Description of Ward Priority	Performance Deliverables	Unit of Measurement	Linkage to Directorate	Linkage to Department	(National / Provincial / District / Local	2022/23	2023/24	2024/25	2025/26	2026/27	2022/23	2023/24	2024/25	2025/26	2026/27	Jopanniena, Commen
TBC	Priority 1: Community Development	Provide Learnership, Internships and skills development for the youth of Ward 19	Accredited skills training and establishment of food gardens	Not Applicable	Community and Protection Services	Community Development	Local	n/a	n/a	n/a	n/a	n/a	n/a	n/a	n/a	n/a	n/a	Established food gardens for adults: The food gardens project is progressing well. Some participants wish to establish a co-op, while others do not. The ward councillor will continue to communicate with SEDA to assist the group. The Department: LED will be approached to elicit support. Food gardens for the youth (De Novo, Kromme Rhee, and Vaaldraai) and skills development programmes. Job readiness was specifically identified for 2023/24 financial year (to be implemented in Q3, for which a list of youth has been requested from the ward councillor), as well as lifeguard training, which will be included under this priority.



					WARD PRIORI	TIES: WARD 19												
IDP			Key				al / al / ocal/		Deliv	erable 1	[arget			Perfor	mance	Rating		Departmental Comment
Ref No	Ward Priority	Description of Ward Priority	Performance Deliverables	Unit of Measurement	Linkage to Directorate	Linkage to Department	(National / Provincial / District / Local/	2022/23	2023/24	2024/25	2025/26	2026/27	2022/23	2023/24	2024/25	2025/26	2026/27	
		Provide ECD infrastructure in Ward 19	Provision of ECD infrastructure in Ward 19	Not Applicable	Community and Protection Services	Community Development	Local	n/a	n/a	n/a	n/a	n/a	n/a	n/a	n/a	n/a	n/a	Communication has been sent to the ward councillor to provide additional information about what is expected.
TBC	Priority 2: Access to Housing	Upgrade and rectify houses at Elsenburg (Vaaldraai / Elsenburg). Elsevier Project which includes De Novo and Kromme Rhee as promised by the Department of Transport and Public Works	The properties are owned by the Department of Transport and Public Works and Infrastructure (DoTPW&I)	Not Applicable	Planning and Economic Development	Integrated Human Settlements	Local	n/a	n/a	n/a	n/a	n/a	n/a	n/a	n/a	n/a	n/a	The ward priority will be forwarded to DoTPW&I for comment / feedback as the properties are being managed by DoTPW&I. The Department: Spatial Planning is in the process of re-advertising a "Development of Local Community Investment Plans that address Localised Planning and Development Outcomes". This process will entail significant community participation, and only after the outcome of this study can a decision be made about the projects.



					WARD PRIORI	TIES: WARD 19												
IDP			Key				al / al / ocal/		Deliv	erable 1	arget			Perfor	mance	Rating		Departmental Comment
Ref No	Ward Priority	Description of Ward Priority	Performance Deliverables	Unit of Measurement	Linkage to Directorate	Linkage to Department	(National / Provincial , District / Loc	2022/23	2023/24	2024/25	2025/26	2026/27	2022/23	2023/24	2024/25	2025/26	2026/27	Departmental Comment
		Re-establish and provide an update on the Elsevier housing Project that was established more than 20 years back but was stopped	Conduct a desktop study on the Elsevier housing project	Number of desktop studies conducted on the Elsevier housing project by 30 June	Planning and Economic Development	Integrated Human Settlements	Local	n/a	1	n/a	n/a	n/a	n/a	n/a	n/a	n/a	n/a	There are no funds available in this MTREF to conduct a desktop study on the Elsevier housing project. The Department: Spatial Planning is in the process of re-advertising a "Development of Local Community Investment Plans that address Localised Planning and Development Outcomes". This process will entail significant community participation, and only after the outcome of this study can a decision be made about the projects.
		Provision of title deeds to all residents of Elsenburg (Vaaldraai / Elsenburg). Elsevier Project which includes De Novo and Kromme Rhee	The land is under the jurisdiction of the City of Cape Town and the Provincial Department of Public Works and Infrastructure (DoTPW&I)	Not Applicable	Planning and Economic Development	Integrated Human Settlements	Provincial	n/a	n/a	n/a	n/a	n/a	8	n/a	n/a	n/a	n/a	The properties are not owned by Stellenbosch Municipality, and therefore transfers of title deeds cannot occur as township establishments are outstanding.
		Provide housing opportunities for farmworkers	No particular farm worker housing project has been identified on the Housing Pipeline from a municipal perspective	Not Applicable	Planning and Economic Development	Integrated Human Settlements	Local	n/a	n/a	n/a	n/a	n/a	n/a	n/a	n/a	n/a	n/a	It is imperative that farm workers register on the Housing Demand Database to qualify for a housing opportunity when housing projects become available.



					WARD PRIORI	TIES: WARD 19												
IDP			Key				ial / ial / .ocal/		Deliv	erable '	Target			Perfor	mance	Rating		Departmental Comment
Ref No	Ward Priority	Description of Ward Priority	Performance Deliverables	Unit of Measurement	Linkage to Directorate	Linkage to Department	(National / Provincial / District / Local/	2022/23	2023/24	2024/25	2025/26	2026/27	2022/23	2023/24	2024/25	2025/26	2026/27	
		Upgrade Kromme Rhee clubhouse. (Built by the Department of Transport and Public Works and Cape Winelands District	The Provincial Department of Public Works owns the facility	Not Applicable	Community and Protection Services	Community Services	Provincial	n/a	n/a	n/a	n/a	n/a	8	n/a	n/a	n/a	n/a	The municipality will forward the ward priorities to the provincial sector department and provide feedback during the April 2024 public participation process.
		Construct tennis courts for Vaaldraai / Elsenburg, Kromme Rhee and De Novo. (1 per community) and train more players	There is no municipal land available in Vaaldraai / Elsenburg, Kromme Rhee and De Novo to construct tennis courts	Not Applicable	Community and Protection Services	Community Services	Local	n/a	n/a	n/a	n/a	n/a	8	n/a	n/a	n/a	n/a	The municipality will forward the ward priorities to the provincial sector department and provide feedback during the April 2024 public participation process.
TBC	Priority 3: Sport, Parks and Open Spaces	Construct a soccer field for Vaaldraai / Elsenburg, Kromme Rhee and De Novo. (2 Fields Per community), like Nietvoorbij (Stellenbosch) Field was built by the Department of Sports, Arts and Culture	There is no municipal land available in Vaaldraai / Elsenburg, Kromme Rhee and De Novo to construct a soccer field	Not Applicable	Community and Protection Services	Community Services	local	n/a	n/a	n/a	n/a	n/a	8	n/a	n/a	n/a	n/a	There is no municipal land available in Vaaldraai / Elsenburg, Kromme Rhee, and De Novo to construct a soccer field.
		Construction of netball fields like Ida's Valley field for Vaaldraai / Elsenburg, Kromme Rhee and De Novo, (2 Fields per community)	There is no municipal land available in Vaaldraai / Elsenburg, Kromme Rhee and De Novo to construct a netball field	Not Applicable	Community and Protection Services	Community Services	Local	n/a	n/a	n/a	n/a	n/a	8	n/a	n/a	n/a	n/a	The municipality will forward the ward priorities to the provincial sector department and provide feedback during the April 2024 public participation process.



					WARD PRIORI	TIES: WARD 19												
IDP			Key				al / al / ocal/		Deliv	erable 1	[arget			Perfor	mance	Rating		Departmental Comment
Ref No	Ward Priority	Description of Ward Priority	Performance Deliverables	Unit of Measurement	Linkage to Directorate	Linkage to Department	(National / Provincial , District / Loc	2022/23	2023/24	2024/25	2025/26	2026/27	2022/23	2023/24	2024/25	2025/26	2026/27	Departmental Comment
		Provision of Chess equipment for Ward 19	There are no available funds on the MTREF	Not Applicable	Community and Protection Services	Community Services	Local	n/a	n/a	n/a	n/a	n/a	8	n/a	n/a	n/a	n/a	The proposal is for the ward councillor to avail funding from the ward allocations.
		Construct swimming pools for Vaaldraai / Elsenburg, Kromme Rhee and De Novo	There is no municipal land available in Vaaldraai / Elsenburg, Kromme Rhee and De Novo to construct swimming pools	Not Applicable	Community and Protection Services	Community Services	Pocal	n/a	n/a	n/a	n/a	n/a	8	n/a	n/a	n/a	n/a	The municipality will forward the ward priorities to the provincial sector department and provide feedback during the April 2024 public participation process.
		Construct clubhouses at Vaaldraai and De Novo	There is no municipal land available in Vaaldraai and De Novo to construct club houses	Not Applicable	Community and Protection Services	Community Services	Local	n/a	n/a	n/a	n/a	n/a	8	n/a	n/a	n/a	n/a	There is no municipal land available in Vaaldraai and De Novo to construct clubhouses. The municipality will forward the ward priorities to the provincial sector department and provide feedback during the April 2024 public participation process.
		Establish a Sports Council in Ward 19	The Sport Council in Ward 19 will be established to organise their community- based sport	Not Applicable	Community and Protection Services	Community Services	Local	n/a	n/a	n/a	n/a	n/a	n/a	n/a	n/a	n/a	n/a	Sport councils affiliated with the municipality assist the municipality in managing its sports facilities. Sport councils also organise and develop sport.
		Implementation of more sport, arts, and culture programmes for the elderly	A meeting was held with the elderly in November 2023	Not Applicable	Community and Protection Services	Community Development	Local	n/a	n/a	n/a	n/a	n/a	n/a	n/a	n/a	n/a	n/a	The department will assist with the formalisation of an elderly group.



					WARD PRIORI	TIES: WARD 19												
IDP			Key				al / al / ocal/		Deliv	erable 1	arget			Perfor	mance	Rating		Departmental Comment
Ref No	Ward Priority	Description of Ward Priority	Performance Deliverables	Unit of Measurement	Linkage to Directorate	Linkage to Department	(National / Provincial / District / Local/	2022/23	2023/24	2024/25	2025/26	2026/27	2022/23	2023/24	2024/25	2025/26	2026/27	
		Lifeguard training	This should be a joint initiative between the Section: Community Development, Skills Development and Sports and Halls	Not Applicable	Community and Protection Services	Community Services	Local	n/a	n/a	n/a	n/a	n/a	n/a	n/a	n/a	n/a	n/a	A service provider has been appointed by means of a tender procurement process. Awaiting the roll out of the project.
		Play park at Elsenburg	Construct a play park in Elsenburg	Not Applicable	Community and Protection Services	Community Services	Local	n/a	n/a	n/a	n/a	n/a	n/a	n/a	n/a	n/a	n/a	The department will conduct an inspection to establish where municipal POS is.
		Cutting and removal of the trees at the back of No 58, Waaierpalm Street in Cloetesville	Cutting and removal of trees at 58, Waaierpalm Street in Cloetesville	Not Applicable	Community and Protection Services	Community Services	Local	n/a	n/a	n/a	n/a	n/a	n/a	n/a	n/a	n/a	n/a	The trees referred to are on private property; hence, the municipality does not have jurisdiction.
TBC	Priority 4: Road safety and transport	Issuing of taxi licences and permission to the taxi association in Klapmuts, Muldersvlei, Elsenburg / Vaaldraai, Kromme Rhee, Koelenhof to Stellenbosch	The CITP is currently in the review process	Not Applicable	Infrastructure Services	Roads, Transport and Storm Water (RTS)	Local	n/a	n/a	n/a	n/a	n/a	n/a	n/a	n/a	n/a	n/a	Demand will be established after a route survey and feedback will be provided to the ward councillor by 30 June 2024.
		Issuing of taxi licences and permission to taxi associations in De Novo and surrounding farms to Kraaifontein and Paarl	The municipality does not have jurisdiction over the Kraaifontein route	Not Applicable	Infrastructure Services	Roads, Transport and Storm Water (RTS)	Local	n/a	n/a	n/a	n/a	n/a	n/a	n/a	n/a	n/a	n/a	This request is not feasible due to the municipal jurisdiction.



					WARD PRIORI	TIES: WARD 19												
IDP			Key				al / al / ocal/		Deliv	erable i	Target			Perfor	mance	Rating		Departmental Comment
Ref No	Ward Priority	Description of Ward Priority	Performance Deliverables	Unit of Measurement	Linkage to Directorate	Linkage to Department	(National / Provincial / District / Local/	2022/23	2023/24	2024/25	2025/26	2026/27	2022/23	2023/24	2024/25	2025/26	2026/27	Jopannema Commen
TBC	Priority 5: Infrastructure	Construction of tar road and new speed humps in the communities of De Novo, there is gravel roads but no street names. Kromme Rhee have no street names. Rural area with tar road. Request for 4 speedhumps in Smartie Town, 1 in End of Hoek Street and 2 in Weltevrede and Waaierpalm Street (Northside)	Conduct an assessment for speedhumps on Hoek Street and Waaierpalm Street	Number of assessments conducted for speedhumps on Hoek Street and Waaierpalm Street by 31 December.	Infrastructure Services	Roads, Transport and Storm Water (RTS)	Local	n/a	1	n/a	n/a	n/a	n/a	n/a	n/a	n/a	n/a	De Novo and Kromme Rhee are not municipal or public roads.
		Re-construction of speedhumps in Vaaldraai. Weltevrede Street and 25 Waaierpalm Street, the current speedhumps are too high for motor vehicles	Conduct an assessment on the height of the speedhump	Number of assessments conducted on the height of Speedhump by June 2023.	Infrastructure Services	Roads, Transport and Storm Water (RTS)	Local	1	n/a	n/a	n/a	n/a	n/a	n/a	n/a	n/a	n/a	Completed.
		Upgrading of the 2010 parking area in Smartie Town	Upgrading of parking areas in Smartie Town	Not Applicable	Infrastructure Services	Roads, Transport and Storm Water (RTS)	Local	n/a	n/a	n/a	n/a	n/a	n/a	n/a	n/a	n/a	n/a	There are no parking areas in Smartie Town, only parks.



					WARD PRIORI	TIES: WARD 19												
IDP			Key				al / al / ocal/		Deliv	erable i	arget			Perfor	mance	Rating		Departmental Comment
Ref No	Ward Priority	Description of Ward Priority	Performance Deliverables	Unit of Measurement	Linkage to Directorate	Linkage to Department	(National / Provincial / District / Local	2022/23	2023/24	2024/25	2025/26	2026/27	2022/23	2023/24	2024/25	2025/26	2026/27	Zopannenia. Commen
		Tarring of sidewalks in Weltevrede 1 and 2	The NMT network is extended annually taking into account the NMT Masterplan, community requests and available resources	Not Applicable	Infrastructure Services	Roads, Transport and Storm Water (RTS)	Local	n/a	n/a	n/a	n/a	n/a	n/a	n/a	n/a	n/a	n/a	A report is compiled on the annual implementation of NMT.
		Scraping of the gravel roads at De Novo	Scraping of the gravel roads at De Novo	Not Applicable	Infrastructure Services	Roads, Transport and Storm Water (RTS)	Local	n/a	n/a	n/a	n/a	n/a	n/a	n/a	n/a	n/a	n/a	De Novo and Kromme Rhee are not municipal or public roads.
		More visibility of police in De Novo	Conduct sporadic joint operations in De Novo	Not Applicable	Community and Protection Services	Protection Services	Local	n/a	n/a	n/a	n/a	n/a	n/a	n/a	n/a	n/a	n/a	Sporadic joint operations are held as per the SSP planning meeting to address the by-law offences and criminal activities. Members also deployed intermittently to assist with enforcement.
		Reduce the speed limit at the Kromme Rhee / R44 Turnoff	The road falls under the provincial government's authority.	Not Applicable	Infrastructure Services	Roads, Transport and Storm Water (RTS)	Pocal	n/a	n/a	n/a	n/a	n/a	n/a	n/a	n/a	n/a	n/a	The municipality will forward the request to the provincial sector department and provide feedback during the September 2024 public participation process.



					WARD PRIORI	TIES: WARD 19												
IDP			Key				al / al / ocal/		Deliv	erable 1	[arget			Perfor	nance	Rating		Departmental Comment
Ref No	Ward Priority	Description of Ward Priority	Performance Deliverables	Unit of Measurement	Linkage to Directorate	Linkage to Department	(National Provincial District / Loc	2022/23	2023/24	2024/25	2025/26	2026/27	2022/23	2023/24	2024/25	2025/26	2026/27	
		Maintenance of the sidewalks on the Bottelary and Koelenhof Roads	The road falls under the provincial government's authority	Not Applicable	Infrastructure Services	Roads, Transport and Storm Water (RTS)	Local	n/a	n/a	n/a	n/a	n/a	n/a	n/a	n/a	n/a	n/a	The municipality will forward the request to the provincial sector department and provide feedback during the September 2024 public participation process.



9.5.20 Ward Priorities: Ward 20



Table 121: Ward 20 - Ward Priorities Ward 20: Cllr. Joseph Joon

Project Rating

Project completed.

Project in progress.

Project in progress.

Project Rating

Not completed / No budget available / District Function / Provincial Function

					WARD PRIORI	TIES: WARD 20												
IDP			Key				al / al / ocal/		Deliv	erable 1	Target			Perfor	mance	Rating		Departmental Comment
Ref No	Ward Priority	Description of Ward Priority	Performance Deliverables	Unit of Measurement	Linkage to Directorate	Linkage to Department	(National / Provincial / District / Loco	2022/23	2023/24	2024/25	2025/26	2026/27	2022/23	2023/24	2024/25	2025/26	2026/27	Jopanniena.
TBC	Priority 1: Access to housing	Local farmworker families who have lived generations in this community cannot afford access to safe and decent housing	The municipality does not own any property for possible housing development within the Vlottenburg, Raithby and Lynedoch areas. Therefore, the provision for housing opportunities is extremely limited	Not Applicable	Planning and Economic Development	Integrated Human Settlements	Local	n/a	n/a	n/a	n/a	n/a	n/a	n/a	n/a	n/a	n/a	Alternative housing opportunities should be considered in line with the approved Housing Pipeline to the south of Stellenbosch.
		Land for GAP housing in Vlottenburg (behind the school)	No municipal property for housing development behind the school	Not Applicable	Planning and Economic Development	Integrated Human Settlements	Local	n/a	n/a	n/a	n/a	n/a	n/a	n/a	n/a	n/a	n/a	The municipality does not own any property for possible housing development behind the school. Although private developments, through the Inclusionary Zoning Policy are obligated to make provision for GAP-housing in their developments.



					WARD PRIORI	TIES: WARD 20												
IDP			Key				al / al / ocal/		Deliv	erable 1	[arget			Perfor	mance	Rating		Departmental Comment
Ref No	Ward Priority	Description of Ward Priority	Performance Deliverables	Unit of Measurement	Linkage to Directorate	Linkage to Department	(National / Provincial / District / Local/	2022/23	2023/24	2024/25	2025/26	2026/27	2022/23	2023/24	2024/25	2025/26	2026/27	Departmental Comment
TBC	Priority 2: Youth, Sports, Arts and Culture	Because of unemployment many of the community needs food security. Projects can be implemented for the youth and parents to be self-sufficient which can then also be used for developing skills and self-employment	The Department: Community Development suggests that the ward committee first establish an interest in home gardens, after which the Provincial Department: Agriculture can be approached to conduct an investigation, with a focus on youth	Not Applicable	Community and Protection Services	Community Development	Local	n/a	n/a	n/a	n/a	n/a	n/a	1	n/a	n/a	n/a	Existing skills programmes will be communicated to the youth of the area through the ward office. An open day by DCAS on available services will be investigated to determine whether there is a need for DCAS programmes in the community.
		Activities and facilities for the youth to develop sport, arts and culture in Vlottenburg is urgently needed	Identification of land for sport activities	Not Applicable	Community and Protection Services	Community Services	Local	n/a	n/a	n/a	n/a	n/a	n/a	n/a	n/a	n/a	n/a	Land has not been identified yet because municipal land is extremely rare in the Vlottenburg area. At the moment, the municipality hasn't been successful.



					WARD PRIORI	TIES: WARD 20												
IDP			Key				al / al / ocal/		Deliv	erable 1	arget			Perfor	mance	Rating		Departmental Comment
Ref No	Ward Priority	Description of Ward Priority	Performance Deliverables	Unit of Measurement	Linkage to Directorate	Linkage to Department	(National / Provincial / District / Loc	2022/23	2023/24	2024/25	2025/26	2026/27	2022/23	2023/24	2024/25	2025/26	2026/27	Departmental Commen
		There are no sports grounds to practice their soccer, rugby, and netball	Land has not been identified yet because municipal land is extremely rare in the Vlottenburg area. At the moment, the municipality hasn't been successful	Not Applicable	Community and Protection Services	Community Services	Local	n/a	n/a	n/a	n/a	n/a	n/a	n/a	n/a	n/a	n/a	Land has not been identified yet because municipal land is extremely rare in the Vlottenburg area. At the moment, the municipality hasn't been successful.
		A hall / place is needed to do extra mural activities	There are no available funds on the MTREF	Not Applicable	Corporate Services	Properties Management and Municipal Building Maintenance	Local	n/a	n/a	n/a	n/a	n/a	8	n/a	n/a	n/a	n/a	There are no available funds on the MTREF.
		Provide a Ward office for the Ward 20 councillor	There are no available funds on the MTREF	Not Applicable	Office of the Speaker	Office of the Speaker	Local	n/a	n/a	n/a	n/a	n/a	n/a	n/a	n/a	n/a	n/a	The current space is leased from Vlottenburg Primary School. This is a long-term project that requires long-term planning, beyond the MTREF.
		Because of the lack of facilities our youth are walking around aimlessly, and this leads to crime and participation in substance abuse	The building of facilities is dependent on land identification	Not Applicable	Community and Protection Services	Community Services	Local	n/a	n/a	n/a	n/a	n/a	n/a	n/a	n/a	n/a	n/a	Facilities are dependent on land identification.



					WARD PRIORI	TIES: WARD 20												
IDP			Key				al / al / ocal/		Deliv	erable 1	arget			Perfor	mance	Rating		Departmental Comment
Ref No	Ward Priority	Description of Ward Priority	Performance Deliverables	Unit of Measurement	Linkage to Directorate	Linkage to Department	(National / Provincial / District / Loc	2022/23	2023/24	2024/25	2025/26	2026/27	2022/23	2023/24	2024/25	2025/26	2026/27	Departmental Comment
		Because of the lack of facilities our youth are walking around aimlessly, and this leads to crime and participation in substance abuse	A meeting will be set-up with the ward councillor to establish the need of the youth and action plans in Q3	Not Applicable	Community and Protection Services	Community Development	Local	n/a	n/a	n/a	n/a	n/a	n/a	n/a	n/a	n/a	n/a	The Job Readiness Programme was brought forward and conducted during December 2023, reaching 18 youth.
		The grounds on the outside at the Vlottenburg Primary School can be developed into sports grounds	Department: Community Services will establish ownership of the property	Not Applicable	Community and Protection Services	Community Services	Local	n/a	n/a	n/a	n/a	n/a	n/a	n/a	n/a	n/a	n/a	Department: Community Services will establish ownership of the property. Department: Community services will take the lead with the specific needs from a sports perspective, and spatial land use management and property management will assist.
		Upgrading of the Raithby Playpark. Placing sitting benches, shading trees, removing thoms in the park, replacing broken equipment, and flower bowls and placing tar sidewalks	Further discussions will be facilitated with the ward councillor to determine the feasibility of the request	Not Applicable	Community and Protection Services	Community Services	Local	n/a	n/a	n/a	n/a	n/a	n/a	n/a	n/a	n/a	n/a	A progress report is to be provided during the April 2024 public participation process.
		Providing a Playpark in Longlands, Vlottenburg	The Section: Parks is in contact with the housing developer about plans to develop a play park area	Not Applicable	Community and Protection Services	Community Services	Local	n/a	n/a	n/a	n/a	n/a	n/a	n/a	n/a	n/a	n/a	A progress report is to be provided during the April 2024 public participation process.



					WARD PRIORI	TIES: WARD 20												
IDP			Key				al / al / ocal/		Deliv	erable 1	[arget			Perfor	mance	Rating		Departmental Comment
Ref No	Ward Priority	Description of Ward Priority	Performance Deliverables	Unit of Measurement	Linkage to Directorate	Linkage to Department	(National / Provincial / District / Loce	2022/23	2023/24	2024/25	2025/26	2026/27	2022/23	2023/24	2024/25	2025/26	2026/27	Departmental Comment
		A public library will also make a huge difference in developing the children's and youth reading abilities and skills	Public libraries are not a municipal function.	Not Applicable	Community and Protection Services	Community Services	Provincial	n/a	n/a	n/a	n/a	n/a	8	n/a	n/a	n/a	n/a	The ward priority will be referred to the Provincial Department of Cultural Affairs and Sport (DCAS).
		Implement EPWP projects in the Raithby and Vlottenburg areas	EPWP projects were identified throughout the municipality and included these areas	Not Applicable	Planning and Economic Development	Development Planning	Local	n/a	n/a	n/a	n/a	n/a	n/a	n/a	n/a	n/a	n/a	Unemployed individuals are encouraged to register on the municipal Unemployment Database.
TBC	Priority 3: Infrastructure	Making rail transport a priority and liaising with Metrorail and PRASA to get infrastructure back and running again. Employees are severely affected by the lack of alternative transport	Hold a consultation meeting with relevant stakeholders	Number of consultation meetings held with relevant stakeholders by 31 March	Infrastructure Services	Roads, Transport and Storm Water (RTS)	Local	1	n/a	n/a	n/a	n/a	n/a	©	n/a	n/a	n/a	Completed.
		Relocation of the irrigation water pump / valve from the private property on the Winelands Village Estate to the Municipal Raithby Sport grounds	An assessment will be conducted in conjunction with the Department: Community Services	Not Applicable	Infrastructure Services	Water and Wastewater Services	Local	n/a	n/a	n/a	n/a	n/a	n/a	n/a	n/a	n/a	n/a	A progress report is to be provided during the April 2024 public participation process.



					WARD PRIORI	TIES: WARD 20												
IDP			Key				al / al / ocal/		Deliv	erable i	Target			Perfor	mance	Rating		Departmental Comment
Ref No	Ward Priority	Description of Ward Priority	Performance Deliverables	Unit of Measurement	Linkage to Directorate	Linkage to Department	(National , Provincial , District / Loc	2022/23	2023/24	2024/25	2025/26	2026/27	2022/23	2023/24	2024/25	2025/26	2026/27	Departmental Comment
		Bus transport with Golden Arrow extending to some routes would also be an option for further consideration. This will also ensure the importance of road safety	There is a service operating from Stellenbosch to Cape Town and from Metro South East to Stellenbosch.	Not Applicable	Infrastructure Services	Roads, Transport and Storm Water (RTS)	Local	n/a	n/a	n/a	n/a	n/a	n/a	n/a	n/a	n/a	n/a	A bus service is operating.
		Prevention of load shedding and implementation of plans and timelines shared for the plan to eliminate loading	Vlottenburg, Raithby, and Lynedoch fall within the Eskom area of supply	Not Applicable	Infrastructure Services	Electrical Services	Local	n/a	n/a	n/a	n/a	n/a	n/a	n/a	n/a	n/a	n/a	Stellenbosch Municipality is one of the five pilot sites that the Western Cape Provincial Government is funding through its Municipal Energy Resilience Programme. Various alternative energy projects are being investigated to alleviate load shedding in the Stellenbosch Municipality.
		Streetlights on Raithby Road, Watson Way, Herman Street, Shaw Street, and Raithby Park	Installation of streetlights in Raithby Road, Watson Way, Herman Street, Shaw Street, and Raithby Park	Number of streetlights installed in Raithby Road, Watson Way, Herman Street, Shaw Street and the Raithby Park by 31 December	Infrastructure Services	Electrical Services	Local	1	n/a	n/a	n/a	n/a	©	n/a	n/a	n/a	n/a	This project was completed by mid- December 2022.



					WARD PRIORI	TIES: WARD 20												
IDP			Key				al / ial / ocal/		Deliv	erable 1	(arget			Perfor	mance	Rating		Departmental Comment
Ref No	Ward Priority	Description of Ward Priority	Performance Deliverables	Unit of Measurement	Linkage to Directorate	Linkage to Department	(National / Provincial / District / Local/	2022/23	2023/24	2024/25	2025/26	2026/27	2022/23	2023/24	2024/25	2025/26	2026/27	
		Water pipes are to be upgraded and the removal of asbestos pipes in Raithby Main Road / Watson Way Raithby	The replacement of old infrastructure remains a priority and will be addressed according to the pipe replacement programme	Not Applicable	Infrastructure Services	Water and Wastewater Services	Local	n/a	n/a	n/a	n/a	n/a	n/a	n/a	n/a	n/a	n/a	The replacement of the bulk water main is currently in the planning phase. No funds are currently available for this project, but it will be prioritised for possible inclusion and implementation in the 2027/28 financial year.
		Construct sidewalks (with paving) on both sides of Raithby Road from the Winery Road Intersection	The road falls under the provincial government's authority	Not Applicable	Infrastructure Services	Roads, Transport and Storm Water (RTS)	Provincial	n/a	n/a	n/a	n/a	n/a	n/a	n/a	n/a	n/a	n/a	The municipality will forward the request to the provincial sector department and provide feedback during the September 2024 public participation process.
		Upgrading of all signage and street markings throughout Raithby	Conduct a signage assessment by 30 June 2023	Not Applicable	Infrastructure Services	Roads, Transport and Storm Water (RTS)	Local	n/a	n/a	n/a	n/a	n/a	n/a	n/a	n/a	n/a	n/a	Street marking will be completed by 30 June 2024.
		Re-implement the recycling programme in Raithby which includes signage and recycling bins	Installation of bulk underground waste receptacles for recycling (subject to suitable location)	Number of bulk underground waste receptacles installed for recycling (subject to suitable location) by 30 June	Infrastructure Services	Waste Management	Local	1	n/a	n/a	n/a	n/a	n/a	n/a	n/a	n/a	n/a	The current tender is ending, and a new tender needs to be advertised for implementation.
		Installation of traffic lights at the R44 / Winery Road Intersection	This is a provincial competency	Not Applicable	Infrastructure Services	Roads, Transport and Storm Water (RTS)	Provincial	n/a	n/a	n/a	n/a	n/a	n/a	n/a	n/a	n/a	n/a	The municipality will forward the request to the provincial sector department and provide feedback during the September 2024 public participation process.



					WARD PRIORI	TIES: WARD 20												
IDP			Key				al / ial / ocal/		Deliv	erable 1	Target			Perfor	mance	Rating		Departmental Comment
Ref No	Ward Priority	Description of Ward Priority	Performance Deliverables	Unit of Measurement	Linkage to Directorate	Linkage to Department	(National , Provincial , District / Loc	2022/23	2023/24	2024/25	2025/26	2026/27	2022/23	2023/24	2024/25	2025/26	2026/27	
		Installation of speedhumps at Longlands Housing Development in Vlottenburg	Conduct an assessment	Number of assessments conducted by 30 June	Infrastructure Services	Roads, Transport and Storm Water (RTS)	Provincial	n/a	n/a	1	n/a	Assessments will be conducted and implemented where appropriate by 30 June 2025.						
		Installation of streetlights at the Stellenbosch Hoof Road	Installation of streetlights at the Stellenbosch Hoof Road	Not Applicable	Infrastructure Services	Roads, Transport and Storm Water (RTS)	Provincial	n/a	n/a	n/a	n/a	n/a	n/a	n/a	n/a	n/a	n/a	The department is planning to install streetlighting along Polkadraai and Road (R310) to Longlands. This project is planned to take place over a three-year period, commencing 2024/25 financial year. The application process will form part of the appointment that will be managed by a consultant. The consultant will be appointed via the consultancy tender, specification is in draft format and will be completed by 29 February 2024.
TBC	Priority 4: Safety	CCTV Cameras at the entrances in Raithby	Installation of CCTV cameras is done per the CCTV Camera Master Plan and is funding- dependent	Not Applicable	Community and Protection Services	Protection Services	Local	n/a	n/a	n/a	n/a	n/a	n/a	n/a	n/a	n/a	n/a	A progress report is to be provided during the September 2024 public participation process.
	and Security	CCTV Cameras on the R44 / Winery Road Intersection	Installation of CCTV cameras is per the CCTV Camera Master Plan and is funding- dependent	Not Applicable	Community and Protection Services	Protection Services	Local	n/a	n/a	n/a	n/a	n/a	n/a	n/a	n/a	n/a	n/a	A progress report is to be provided during the September 2024 public participation process.



	WARD PRIORITIES: WARD 20																	
IDP Ref No	Ward Priority	Description of Ward Priority	Key Performance Deliverables	Unit of Measurement	Linkage to Directorate	Linkage to Department	(National / Provincial / District / Local/	Deliverable Target					Performance Rating					Departmental Comment
								2022/23	2023/24	2024/25	2025/26	2026/27	2022/23	2023/24	2024/25	2025/26	2026/27	Departmental Confident
		CCTV Cameras on Stellenbosch Kloof Road, Vlottenburg road, Annandale Road and Vlaeberg	Installation of CCTV cameras is done per the CCTV Camera Master Plan and is funding dependent	Not Applicable	Community and Protection Services	Protection Services	Local	n/a	n/a	n/a	n/a	n/a	n/a	n/a	n/a	n/a	n/a	A progress report is to be provided during the September 2024 public participation process.
TBC	Priority 5: Environment Management	Clearing of alien vegetation in the biodiversity area / municipal properties / water streams in Raithby	Clearing of alien vegetation in the biodiversity area / municipal properties / water streams in WC024	Number of hectares of alien vegetation cleared by 30 June	Community and Protection Services	Community Services	Local	200	n/a	n/a	n/a	n/a	n/a	n/a	n/a	n/a	n/a	The clearing of alien vegetation in the biodiversity area / municipal properties / water streams in Raithby is ongoing.
		Town beautification of Raithby	Further discussions will be facilitated with the ward councillor to determine the feasibility of the request	Not Applicable	Community and Protection Services	Community Services	Local	n/a	n/a	n/a	n/a	n/a	n/a	n/a	n/a	n/a	n/a	Further discussions will be facilitated with the ward councillor to determine the feasibility of the request.
		Beautification and fencing of Longlands Vlottenburg	Further discussions will be facilitated with the ward councillor to determine the feasibility of the request	Not Applicable	Community and Protection Services	Community Services	Local	n/a	n/a	n/a	n/a	n/a	n/a	n/a	n/a	n/a	n/a	A progress report is to be provided during the September 2024 public participation process.



Ward 21: Cllr. Mynard Slabbert



9.5.21 Ward Priorities: Ward 21

Project completed.

©

Table 122: Ward 21 – Ward Priorities

Project Rating

Project in progress.

					WARD PRIORI	IES: WARD 21												
IDP			V ana				al / District DMA)		Deliv	erable 1	larget			Perfor	mance	Rating		Departmental
Ref No	Ward Priority	Description of Ward Priority	Key Performance Deliverables	Unit of Measurement	Linkage to Directorate	Linkage to Department	(National) Provincial / Di / Local / JDM	2022/23	2023/24	2024/25	2025/26	2026/27	2022/23	2023/24	2024/25	2025/26	2026/27	Comment
TBC	Priority 1: Affordable Housing	Completion of phases 2, 3 and 4 of the mixed housing project in Mountain View, Jamestown	Construct phases 2, 3 and 4 of the mixed housing project in Mountain View	Not Applicable	Planning and Economic Development	Development Planning	Local	n/a	n/a	n/a	n/a	n/a	n/a	n/a	n/a	n/a	n/a	The Jamestown project consists of various phases. Phases 2 and 3 were dependent on the availability of bulk services. The land use planning application was advertised for public comment, and the final layout was submitted to the Section: Land Use Management in December 2023. A decision by the Municipal Planning Tribunal (MPT) is required, and if approved, the installation of the internal services will commence. A reservoir that will address future water needs is under construction on Phase 4 of the project.
TBC	Priority 2: Sport, Arts and Culture	Fencing around sports club (betta fencing or solid wall) in Jamestown	Installation of a fence around the sports club in Jamestown	Not Applicable	Community and Protection Services	Community Services	Local	n/a	n/a	n/a	n/a	n/a	n/a	n/a	n/a	n/a	n/a	Funds will be requested in the following MTREF, and the existing fencing tender will be utilised if successful.

Not completed / No budget available / District Function / Provincial Function



					WARD PRIORI	TIES: WARD 21												
IDP			Key				al / District DMA)		Deliv	erable i	Target			Perforr	nance	Rating		Departmental
Ref No	Ward Priority	Description of Ward Priority	Performance Deliverables	Unit of Measurement	Linkage to Directorate	Linkage to Department	(National / Provincial / District / Local/ JDMA)	2022/23	2023/24	2024/25	2025/26	2026/27	2022/23	2023/24	2024/25	2025/26	2026/27	Comment
		Satellite Police Station, increase of law enforcement visibility and more cameras in Jamestown, Paradyskloof and Blaauwklippen	Satellite police stations are a Provincial function and will render the purpose for which this facility was erected redundant	Not Applicable	Community and Protection Services	Protection Services	Provincial	n/a	n/a	n/a	n/a	n/a	n/a	8	n/a	n/a	n/a	It is unlikely that the facility is feasible to use as a satellite station due to the requirements of such a facility by SAPS.
TBC	Priority 3: Safety and Security	Satellite Police Station, increase of law enforcement visibility and more cameras in Jamestown, Paradyskloof and Blaauwklippen	Installation of additional CCTV cameras in Jamestown, Paradyskloof and Blaauwklippen	Not Applicable	Community and Protection Services	Protection Services	Local	n/a	n/a	n/a	n/a	n/a	n/a	n/a	n/a	n/a	n/a	Installation of CCTV cameras is done per the CCTV Camera Master Plan and is funding- dependent.
		Influx in Mountain View	Law Enforcement core functions relates to enforcing the bylaws of the Municipality	Not Applicable	Community and Protection Services	Protection Services	Local	n/a	n/a	n/a	n/a	n/a	n/a	n/a	n/a	n/a	n/a	Sporadic Joint Operations are held as per SSP Planning Meetings to address by-law and criminal related activities.



					WARD PRIORI	TIES: WARD 21												
IDP			Key				nal / / District JDMA)		Deliv	erable 1	(arget			Perfor	mance	Rating		Departmental
Ref No	Ward Priority	Description of Ward Priority	Performance Deliverables	Unit of Measurement	Linkage to Directorate	Linkage to Department	(Nation Provincial / Local/J	2022/23	2023/24	2024/25	2025/26	2026/27	2022/23	2023/24	2024/25	2025/26	2026/27	Comment
	Priority 4:	Traffic calming measures and pedestrian walkways at Webersvallei Road, Festival Road, Torrey Road, Pajaro Avenue Mountainview entrance road, the intersection of Paradyskloof Road and Houtkapper Street up to Eden Forest, Schuilplaats Road (Make One way) and Serruria Road	Implementation of some of the requests will be between the 2023 – 2027 financial years. Schuilplaats Road is currently being addressed, and feedback was provided to the ward councillor	Not Applicable	Infrastructure Services	Roads, Transport and Storm Water (RTS)	Local	n/a	n/a	n/a	n/a	n/a	n/a	©	n/a	n/a	n/a	Schuilplaats Road is currently being addressed, and feedback is to be provided to the ward councillor. Sidewalk implementation is partly completed.
TBC	Roads and Transport	Pedestrian walkways at Webersvallei Road, Festival Road, Torrey Road, Pajaro Avenue Mountainview entrance road, the intersection of Paradyskloof Road and Houtkapper Street up to Eden Forest, Schuilplaats Road (Make One way)	The NMT network is extended annually taking into account the NMT Masterplan, community request and avulest and resources	Not Applicable	Infrastructure Services	Roads, Transport and Storm Water (RTS)	Local	n/a	n/a	n/a	n/a	n/a	n/a	n/a	n/a	n/a	n/a	A report is compiled on the annual implementation of NMT.
		Wilderbosch Extension	Wilderbosch Extension	Not Applicable	Infrastructure Services	Roads, Transport and Storm Water (RTS)	Local	n/a	n/a	n/a	n/a	n/a	n/a	n/a	n/a	n/a	n/a	The project is to commence in 2024.



					WARD PRIORI	TIES: WARD 21												
IDP			Key				al / District DMA)		Deliv	erable 1	iarget (Perfor	nance	Rating		Departmental
Ref No	Ward Priority	Description of Ward Priority	Performance Deliverables	Unit of Measurement	Linkage to Directorate	Linkage to Department	(National / Provincial / District / Local/ JDMA)	2022/23	2023/24	2024/25	2025/26	2026/27	2022/23	2023/24	2024/25	2025/26	2026/27	Comment
TBC	Priority 5: Parks	Upgrading of play park equipment with benches and fencing	Installation of play park equipment in Jamestown	Number of play park equipment installed in Jamestown by 30 November	Community and Protection Services	Community Services	Local	3	n/a	n/a	n/a	n/a	©	n/a	n/a	n/a	n/a	Target achieved. New play park equipment has been installed.



Ward 22: Cllr. Esther Groenewald

9.5.22 Ward Priorities: Ward 22

Table 123: Ward 22 – Ward Priorities

Project Rating

Project completed.

Project in progress.

Project Rating

Not completed / No budget available / District Function / Provincial Function

				WA	ARD PRIORITIES: W	/ARD 22												
IDP							al /		Deliv	erable '	Target			Perforr	nance	Rating		Departmental
Ref No	Ward Priority	Description of Ward Priority	Key Performance Deliverables	Unit of Measurement	Linkage to Directorate	Linkage to Department	(National / Provincial /	2022/23	2023/24	2024/25	2025/26	2026/27	2022/23	2023/24	2024/25	2025/26	2026/27	Comment
		Safety in Ward 22 and alongside the Eerste Riviera	Conduct sporadic crime prevention operations within the WCO24	Number of sporadic crime prevention operations conducted within the WCO24 by 30 June	Community and Protection Services	Protection Services	Local	n/a	92	n/a	n/a	n/a	n/a	n/a	n/a	n/a	n/a	Sporadic joint operations are held as per the SSP planning meetings to address by-law offences and criminal activities. Members also deployed intermittedly to assist with enforcement.
TBC	Priority 1: Safety and security	All safety requests previously mentioned are top priority. Together with that is the priority that all the cameras in Ward 22 should be linked to the internal system with sustainable and reliable internet and be monitored by the control room	Repair and maintenance form part of the CCTV Camera Master Plan. Active Cameras are monitored by the Control Room Operators	Not Applicable	Community and Protection Services	Protection Services	Local	n/a	n/a	n/a	n/a	n/a	=	n/a	n/a	n/a	n/a	The challenges with servers and networks are currently addressed. Awaiting approval of a new tender.
ТВС	Priority 2: Road safety	Sealing of roads was put on the list as well, but it has somehow disappeared. The internal roads in the suburb of Ward 22 need serious attention	Roads are assessed annually. Roads in poor conditions will receive priority, depending on available funding	Not Applicable	Infrastructure Services	Roads, Transport and Storm Water (RTS)	Local	n/a	n/a	n/a	n/a	n/a	n/a	n/a	n/a	n/a	n/a	Roads are assessed annually. Roads in poor condition will receive priority, depending on available funding.



				WA	ARD PRIORITIES: W	/ARD 22												
IDP							a / a / ;		Deliv	erable '	Target			Perforr	nance	Rating		Departmental
Ref No	Ward Priority	Description of Ward Priority	Key Performance Deliverables	Unit of Measurement	Linkage to Directorate	Linkage to Department	(National , Provincial ,	2022/23	2023/24	2024/25	2025/26	2026/27	2022/23	2023/24	2024/25	2025/26	2026/27	Comment
		Maintenance of all pedestrian and cycle paths in Ward 22	The sidewalks will be assessed. Sidewalks in poor conditions will receive priority, depending on available funding	Not Applicable	Infrastructure Services	Roads, Transport and Storm Water (RTS)	Local	n/a	n/a	n/a	n/a	n/a	n/a	n/a	n/a	n/a	n/a	The sidewalks will be assessed. Sidewalks in poor condition will receive priority, depending on available funding.
		Raised Intersection at Rokewood and Saffraan Avenue, Boord	Conduct an assessment to determine the feasibility for the construction of a raised intersection at Rokewood and Saffraan Avenue, Boord	Number of assessments conducted to determine the feasibility for the construction of a raised intersection at Rokewood and Saffraan Avenue, Boord by 31 December	Infrastructure Services	Roads, Transport and Storm Water (RTS)	Local	n/a	n/a	1	n/a	There are not sufficient resources to accommodate all the traffic calming requests in the ward or in the municipality before 2027. Alternative proposals for traffic calming are being investigated, such as the official lowering of speed limits in residential areas and CDBs.						
		Speed hump in Brandwacht Street near number 40	Conduct an assessment to determine the feasibility for the construction speed hump in Brandwacht Street (near number 40)	Number of assessments to determine the feasibility for the construction speed hump in Brandwacht Street (near number 40) by 31 December	Infrastructure Services	Roads, Transport and Storm Water (RTS)	Local	n/a	n/a	1	n/a	An assessment will be conducted by 31 December 2024.						
		Cleaning of vegetation on the Rokewood sidewalk at the corner of Rokewood / Elbertha Streets	Vegetation encroachment on sidewalks throughout the municipality is receiving priority. A Sidewalk Accessibility Policy is being tabled at Council	Not Applicable	Infrastructure Services	Roads, Transport and Storm Water (RTS)	Local	n/a	n/a	n/a	n/a	n/a	n/a	n/a	n/a	n/a	n/a	To assist with addressing the matter, a Sidewalk Accessibility Policy has been compiled and approved by the Council. Vegetation encroachment on sidewalks throughout the municipality is receiving priority.



				WA	ARD PRIORITIES: W	/ARD 22												
IDP							: 		Deliv	erable '	Target			Perforr	nance	Rating		Departmental
Ref No	Ward Priority	Description of Ward Priority	Key Performance Deliverables	Unit of Measurement	Linkage to Directorate	Linkage to Department	(National / Provincial ,	2022/23	2023/24	2024/25	2025/26	2026/27	2022/23	2023/24	2024/25	2025/26	2026/27	Comment
		Collection of traffic data in Stellenbosch utilising cameras	The Department: RTS will engage with the Department: Traffic Services to investigate how to address the matter	Develop a Traffic Data Mobile Application for the Stellenbosch area	Infrastructure Services	Roads, Transport and Storm Water (RTS)	Local	n/a	n/a	n/a	n/a	n/a	n/a	n/a	n/a	n/a	n/a	Works on traffic models are ongoing, exploring the possibility of automatic counts from cameras; currently, traffic data is obtained through traffic counts.
		Installation of gravel on the illegal parking at Doombosch Rod and Doombosch Hall	Gravelling of informal parking at Doornbosch Road and Doornbosch Hall	Not Applicable	Infrastructure Services	Roads, Transport and Storm Water (RTS)	Local	n/a	n/a	n/a	n/a	n/a	n/a	n/a	n/a	n/a	n/a	Scheduled for December 2024.
		Taxi's driving in the yellow lanes	Construct kerbs barriers on the yellow lanes on the R44	Not Applicable	Infrastructure Services	Roads, Transport and Storm Water (RTS)	Local	n/a	n/a	n/a	n/a	n/a	n/a	n/a	n/a	n/a	n/a	Installation of kerbs on the road shoulders / emergency lanes is not allowable on provincial roads.
		A mismatch between the Comprehensive Integrated Transport Plan (CITP) and municipal Spatial Development Framework (mSDF)	Alignment of the CITP and mSDF	Not Applicable	Infrastructure Services	Roads, Transport and Storm Water (RTS)	Local	n/a	n/a	n/a	n/a	n/a	n/a	©	n/a	n/a	n/a	Alignment and approvals were completed.
ТВС	Priority 3: Parks	The play parks have not all been upgraded and / or painted in Ward 22	Further discussions will be facilitated with the ward councillor to determine the feasibility of the request	Not Applicable	Community and Protection Services	Community Services	Local	n/a	n/a	n/a	n/a	n/a	n/a	n/a	n/a	n/a	n/a	A progress report is to be provided during the April 2024 public participation process.



				WA	ARD PRIORITIES: W	/ARD 22												
IDP							a / a /		Deliv	erable i	Carget			Perforr	nance	Rating		Departmental
Ref No	Ward Priority	Description of Ward Priority	Key Performance Deliverables	Unit of Measurement	Linkage to Directorate	Linkage to Department	(National / Provincial /	2022/23	2023/24	2024/25	2025/26	2026/27	2022/23	2023/24	2024/25	2025/26	2026/27	Comment
		Play-Equipment on the parks to be painted and / or replaced in Ward 22	Paint, the replacement of playground equipment, and the placement of trash bins in the parks in Ward 22 are completed	Not Applicable	Community and Protection Services	Community Services	Local	n/a	n/a	n/a	n/a	n/a	©	n/a	n/a	n/a	n/a	Completed.
		Bins on parks need to be replaced in ward 22	Paint, the replacement of playground equipment, and the placement of trash bins in the parks in Ward 22 are completed	Not Applicable	Community and Protection Services	Community Services	Local	n/a	n/a	n/a	n/a	n/a	©	n/a	n/a	n/a	n/a	Completed.
		Clearing of overhanging trees, branches and bushes that are obstructive in front of traffic signs in Ward 22 needs serious attention	An inspection will be conducted, and the matter will be addressed	Not Applicable	Community and Protection Services	Community Services	Local	n/a	n/a	n/a	n/a	n/a	n/a	n/a	n/a	n/a	n/a	A progress report is to be provided during the April 2024 public participation process.
TBC	Priority 4: Environmental management	Fixing of the two gates that give entry to the Brandwacht mountain area; one of which goes from Nooitgedacht Street and the other one from Brandwacht Street	Repair the gates at the Brandwacht mountain area (Nooitgedacht Street / Brandwacht Street)	Number of gates repaired at the Brandwacht mountain area (Nooitgedacht Street / Brandwacht Street) by 30 December.	Community and Protection Services	Community Services	Local	1	n/a	n/a	n/a	n/a	©	n/a	n/a	n/a	n/a	Completed.



				WA	ARD PRIORITIES: W	/ARD 22												
IDP							ا ق / تا		Deliv	erable '	Target			Perforr	nance	Rating		Departmental
Ref No	Ward Priority	Description of Ward Priority	Key Performance Deliverables	Unit of Measurement	Linkage to Directorate	Linkage to Department	(National / Provincial /	2022/23	2023/24	2024/25	2025/26	2026/27	2022/23	2023/24	2024/25	2025/26	2026/27	Comment
		Removal of bin pickers from the streets to the hub or an alternative location	The department is going to roll out a pilot project to formalise waste pickers. The feedback will be provided by 30 June 2024	Not Applicable	Infrastructure Services	Waste Management	Local	n/a	n/a	n/a	n/a	n/a	n/a	n/a	n/a	n/a	n/a	The department is going to roll out a pilot project to formalise waste pickers. The feedback will be provided by 30 June 2024.
	Priority 5:	More streetlamps in Welgevallen Street on the farm side of the street and the replacement of old electric bulbs with LED Lights will be appreciated by the owners of that area	Installation of an extra pole with 2 fittings at the cul-de- sac at the end of Welgevallen Street	Number of extra poles with 2 fittings installed at the cul- de-sac at the end of Welgevallen Street by 28 February	Infrastructure Services	Electrical Services	Local	n/a	n/a	n/a	n/a	n/a	n/a	☺	n/a	n/a	n/a	The project was completed on 15 January 2024.
TBC	Electricity	Floodlights are to be installed at the upper and lower sections of Formosa Park, Boord. This park has become a security risk to the neighbouring residents at night time	The superintendent will arrange a site meeting with the ward councillor by 30 June	Not Applicable	Infrastructure Services	Electrical Services	Local	n/a	n/a	n/a	n/a	n/a	n/a	©	n/a	n/a	n/a	The project was completed on 02 February 2024.



9.5.23 Ward Priorities: Ward 23

Table 124: Ward 23 – Ward Priorities Ward 23: Cllr. Lwando Nkamisa

Project Rating

Project completed.

Project in progress.

Project Rating

Not completed / No budget available / District Function / Provincial Function

				V	/ARD PRIORITIES: \	WARD 23												
							Provincial / Local/		Delive	rable T	arget			Perfo	rmanc	e Rating	ı	
IDP Ref No	Ward Priority	Description of Ward Priority	Key Performance Deliverables	Unit of Measurement	Linkage to Directorate	Linkage to Department	(National / Provi / District / Loc	2022/23	2023/24	2024/25	2025/26	2026/27	2022/23	2023/24	2024/25	2025/26	2026/27	Departmental Comment
		Increase the number and frequency of Law Enforcement patrols in Ward 23, especially in the CBD area	Conduct sporadic crime prevention operations within the WCO24	Number of sporadic crime prevention operations conducted within the WCO24 by 30 June	Community and Protection Services	Protection Services	Local	n/a	92	n/a	n/a	Sporadic joint operations are held as per the SSP planning meetings to address by-law offences and criminal activities.						
ТВС	Priority 1: Safety and Security in Town Central	Increase the number of security cameras in the CBD, Dennesig and Plankeberg Industrial Area (Stellenbosch)	Installation of CCTV cameras is done in accordance with the CCTV Camera Master Plan and is funding dependent	Not Applicable	Community and Protection Services	Protection Services	Local	n/a	n/a	A progress report is to be provided during the September 2024 public participation process.								
		Increase the number of cameras in public parking areas and increase Law Enforcement patrols to prevent theft of materials from vehicles	Conduct sporadic crime prevention operations within the WCO24	Number of sporadic crime prevention operations conducted within the WCO24 by 30 June	Community and Protection Services	Protection Services	Local	n/a	92	n/a	n/a	Sporadic joint operations are held as per the SSP planning meetings to address by-law offences and criminal activities.						



				W	/ARD PRIORITIES: \	WARD 23												
							ncial		Delive	rable T	arget			Perfo	rmanc	e Rating	9	
IDP Ref No	Ward Priority	Description of Ward Priority	Key Performance Deliverables	Unit of Measurement	Linkage to Directorate	Linkage to Department	(National / Provincial	2022/23	2023/24	2024/25	2025/26	2026/27	2022/23	2023/24	2024/25	2025/26	2026/27	Departmental Comment
		Create a safe dedicated and protected NMT corridor from Kayamandi to Central Stellenbosch	The replacement of brick paving with asphalt surfacing is currently underway on George Blake Road	Not Applicable	Infrastructure Services	Roads, Transport and Storm Water (RTS)	Local	n/a	n/a	The replacement of brick paving with asphalt surfacing is currently underway on George Blake Road.								
TBC	Priority 2: Community Development in Ward 23	Assist to curb the impact of homelessness by moving them to the homeless shelter Stellenbosch Central	The Section: Property Management is to investigate the potential of property transfer at 18 Mark Street	Not Applicable	Community and Protection Services	Community Development	Local	n/a	n/a	After requests were made to the national government, it was understood that this property would not be transferred to the municipality. There are already two homeless shelters (Cloetesville) in the Stellenbosch municipal area. The municipality is in the process of determining the possibility and viability of an alternative overnight facility and service centre at the Bergzicht Taxi rank.								



				W	ARD PRIORITIES: 1	WARD 23												
							ocial		Delive	rable T	arget			Perfo	rmanc	e Rating	3	
IDP Ref No	Ward Priority	Description of Ward Priority	Key Performance Deliverables	Unit of Measurement	Linkage to Directorate	Linkage to Department	(National / Provincial	2022/23	2023/24	2024/25	2025/26	2026/27	2022/23	2023/24	2024/25	2025/26	2026/27	Departmental Comment
		Collaborate with civil society organisations to curb the negative impact of homelessness in Stellenbosch Central	The Stellenbosch Homeless Forum was successfully established in 2023, a collaborative approach, that includes, civil society, NGOs, Religious groups, government, and the private sector	Not Applicable	Community and Protection Services	Community Development	Local	n/a	n/a	The forum is divided into various task teams with a specific focus on service mapping, awareness, spaces, and research. Community role players are encouraged to attend and participate in the monthly meetings.								
		Promote the give responsible campaign and encourage people to stop giving cash at WC024	License discs stickers are in the process of being printed with "the "Give Responsibly" information which will be distributed at the traffic department and university as well as other community role players to create awareness	Not Applicable	Community and Protection Services	Community Development	Local	n/a	n/a	Posters were printed and will be distributed to dining outlets to market Give Responsibly behind restroom doors upon receiving approval to do so. Investigations are in the process to develop proposals for alternative accommodation and services to homeless persons from a facility within the centre of Stellenbosch.								
		Have a municipality led recycling programme and development to prevent homeless people from trashing Ward 23	Recycling collection in Ward 23	Not Applicable	Community and Protection Services	Community Development	Local	n/a	n/a	Recycling collection is taking place in Ward 23 at residential households.								



				W	ARD PRIORITIES: V	WARD 23												
					고 Deliverable Target Performance Rati				e Rating	J								
IDP Ref No	Ward Priority	Description of Ward Priority	Key Performance Deliverables	Unit of Measurement	Linkage to Directorate	Linkage to Department	(National / Provincial	2022/23	2023/24	2024/25	2025/26	2026/27	2022/23	2023/24	2024/25	2025/26	2026/27	Departmental Comment
		Proper funding of NGOs such as the night shelter to cope with the massive increases in street living in Ward 23	The municipality is funding the Stellenbosch Night Shelter at 100% of the business plan submitted by the NGO through GiA	Not Applicable	Community and Protection Services	Community Development	Local	n/a	n/a	n/a	n/a	n/a	n/a	@	n/a	n/a	n/a	Future funding will be dependent on the business plan submitted by the shelter and is not in the control of the department.
		Use the municipal / state house in Mark Street 18 to build a homeless centre, to provide skills, counselling and help for homeless people in the town's central	This is not a municipal property	Not Applicable	Corporate Services	Properties Management and Municipal Building Maintenance	Local	n/a	n/a	n/a	n/a	n/a	n/a	n/a	n/a	n/a	n/a	This is not municipal property.
TBC	Priority 3: Ward-Based	Ward 23 Comprehensive Development Plan. To Develop a ward-based development plan that will include all major developments the municipality plans. Private development that the municipality will approve with the ward for the next 5 years	A Comprehensive Development Plan will be discussed with Development Planning in terms of the ATC	Not Applicable	Planning and Economic Development	Development management	Local	n/a	n/a	n/a	n/a	n/a	n/a	n/a	n/a	n/a	n/a	A Comprehensive Development Plan will be discussed with Development Planning in terms of the ATC.
	Planning	Alternatively, have a proper town central special development zone, that will cater for the needs of long-term residents, new property development and student accommodation in Ward 23	The ward priority will be discussed with Department: Development Planning in terms of the ATC	Not Applicable	Planning and Economic Development	Development management	Local	n/a	n/a	n/a	n/a	n/a	n/a	n/a	n/a	n/a	n/a	The ward priority will be discussed with Department: Development Planning in terms of the ATC.



				W	ARD PRIORITIES: V	WARD 23												
						Deliverable Target			Performance Rating									
IDP Ref No	Ward Priority	Description of Ward Priority		Linkage to Department			2023/24	2024/25	2025/26	2026/27	2022/23	2023/24	2024/25	2025/26	2026/27	Departmental Comment		
		Regularly clean the Kromrivier and Plankenberg River	The Department: Community Services will investigate and provide feedback to the ward councillor	Not Applicable	Community and Protection Services	Community Services	Local	n/a	n/a	n/a	1	n/a	n/a	n/a	n/a	n/a	n/a	A progress report is to be provided during the April 2024 public participation process.
		Provide educational programmes for residents to stop littering and polluting rivers and the environment in Stellenbosch	Implementation of waste awareness programmes in Ward 23	Not Applicable	Infrastructure Services	Waste Management	Local	n/a	n/a	n/a	n/a	n/a	n/a	n/a	n/a	n/a	n/a	A progress report is to be provided during the April 2024 public participation process.
TBC	Priority 4: Environmental Management and Open Spaces	Ensure the ward is clean with sufficient bins in key places, such as the taxi rant, Mark Street, Plankenberg and Kromrivier	The Department will investigate and provide feedback to the ward councillor	Not Applicable	Infrastructure Services	Waste Management	Local	n/a	n/a	n/a	n/a	n/a	n/a	n/a	n/a	n/a	n/a	A progress report is to be provided during the April 2024 public participation process.
		Implementation of waste pickers programme similar to the car guard project	The department is going to roll out a pilot project to formalise waste pickers	Not Applicable	Infrastructure Services	Waste Management	Local	n/a	n/a	n/a	n/a	n/a	n/a	n/a	n/a	n/a	n/a	Feedback will be provided by 30 June 2024.
		Construction of recreational facilities at the open space near the Stellenbosch Correctional Service (Prison)	An investigation will be conducted to determine the feasibility	Not Applicable	Community and Protection Services	Community Services	Local	n/a	n/a	n/a	n/a	n/a	n/a	n/a	n/a	n/a	n/a	A progress report is to be provided during the April 2024 public participation process.



CHAPTER 10:

Financial Plan

The Stellenbosch Municipality's medium-term financial planning and the extent to which it is possible to align the budget to all the priorities of the wards, given our financial constraints and the need to concentrate on basic service delivery.

10.1 Introduction

The long-term financial viability of municipalities depends largely on:

- the extent to which improved and sustainable revenue capacity can be achieved; and
- the sound financial management of its resources.

These imperatives necessitate proper multi-year financial planning. Future impacts of revenue and expenditure streams and the financial implications for the community (i.e., the potential influence on rates, tariffs, and service charges) must be identified and assessed to determine the sustainability of planned interventions, programmes, projects, and sundry service delivery actions.

10.2 Capital and Operating Budget Estimates

10.2.1 Budget Assumptions

The selected key assumptions relating to this budget are as follows:

- Government grants for the years 2024/25 to 2026/27 are as per the Division of Revenue Act and Provincial Gazette (capital and operational); and
- The inflation rate has been estimated at 4.9% for 2024/25.

10.2.2 Operating Budget Estimates

A municipality is a non-profit organisation, and it should break even after contributing to the different funds and reserves and meeting normal operating expenses. With the structuring of rates and tariffs, both the user-pay principle and the full cost recovery principle are applied. It should be noted that the surplus is calculated in terms of the accrual principle and therefore is not 100% cash-backed.



Table 125: Operating Budget Estimates

	(Current) 2023/24 Budget	Year 1 2024/25 Budget	Year 2 2025/26 Budget	Year 3 2026/27 Budget
Revenue Sources	·	,		
Property Rates	473,588,918	509,116,169	527,641,992	557,117,144
Electricity	913,669,187	1,029,705,173	1,167,017,026	1,322,068,289
Water	171,866,497	182,522,220	190,918,243	199,700,482
Sewerage	113,677,435	122,771,630	132,593,361	143,200,831
Refuse	107,653,574	115,081,671	120,375,429	125,912,700
Rental of facilities	13,013,749	13,648,887	14,272,334	14,924,270
Fines	155,565,187	163,379,995	170,694,142	178,336,665
Licences and Permits	7,993,809	8,385,504	8,762,851	9,157,180
Operational and Capital grants	360,991,337	346,563,999	401,450,000	462,265,001
Other Income	138,069,136	141,904,148	143,636,661	148,563,309
Total Operating Revenue	2,456,088,829	2,633,079,396	2,877,362,039	3,161,245,871
Operating Expenditure				
Employee Related Costs	623,835,797	656,454,675	671,808,396	713,730,771
Remuneration of Councillors	22,096,514	23,422,305	24,827,646	26,317,304
Depreciation and Impairment	310,851,696	322,302,833	335,754,119	349,769,705
Finance Charges	68,934,733	69,588,858	64,024,410	56,735,957
Bulk Purchases- Electricity	636,392,814	714,397,202	805,125,647	907,376,604
Other Expenditure	698,265,876	722,081,609	766,948,345	836,488,751
Operating Expenditure	2,360,377,430	2,508,247,482	2,668,488,563	2,890,419,092
Surplus / (Deficit)-Year	95,711,399	124,831,914	208,873,476	270,826,779

Table 126: Capital Budget Estimates

	(Current) 2023/24 Budget	Year 1 2024/25 Budget	Year 2 2025/26 Budget	Year 3 2026/27 Budget
Funding Sources	·	,		
Capital Replacement Reserve	189,255,620	274,794,767	239,164,975	226,708,296
External Loan	146,883,903	200,000,000	200,000,000	200,000,000
National Government	106,571,500	72,056,000	56,820,550	59,215,850
Provincial Government	29,256,573	35,067,000	61,656,000	45,656,000
Development Contribution	19,758,421	38,427,536	33,500,000	12,200,000
Total Funding Sources	491,726,017	620,345,303	591,141,525	543,780,146
Municipal Manager	40,000	40,000	40,000	50,000
Planning and Economic Development	4,619,500	28,244,000	59,470,000	44,045,000
Community and Protection Services	37,114,547	70,757,329	66,130,550	21,300,000
Infrastructure Services	413,449,956	463,483,974	413,130,975	464,435,146
Corporate Services	34,583,166	56,420,000	50,970,000	12,550,000
Financial Services	1,918,848	1,400,000	1,400,000	1,400,000
Capital Expenditure	491,726,017	620,345,303	591,141,525	543,780,146



10.3 Financial Management Arrangements

For the effective and efficient financial management of the municipality, all role-players, including the municipal councillors, must provide an environment conducive to good management. Local government legislation and National Treasury circulars articulate and provide regulatory structure. The council and officials define this environment by developing and accepting policy guidelines to govern financial decision-making and fiscal discipline.

The management arrangements of Stellenbosch Municipality are reflected in the policy documents listed in the table below:

Table 127: Management Arrangements

Document	Purpose	Status
Delegation Register	To provide for administrative, managerial, and institutional arrangements in respect of the delegation of responsibilities.	In place
Credit Control and Debt Collection Policy	 To establish consolidated, sound, and practically executable credit control measures to be applied in respect to all property owners and consumers. To regulate the actions about arrear accounts, including extensions granted, written arrangements to pay off arrears, the monitoring thereof, and legal actions associated with unpaid accounts. 	In place
Indigent Policy	To subsidise indigent households with a specified level of income, enabling them to pay for a basic package of municipal services.	In place
Irrecoverable Debt Policy	To provide a framework for the writing off of irrecoverable debt, to ensure that Council is in a position where it is not carrying debt that has been prescribed or which is irrecoverable on its books.	In place
Tariff Policy	To provide a framework to determine rates and tariffs to finance expenditure.	In place
Rates Policy	To ensure that all the stipulations of the Municipal Property Rates Act are effected administratively and also layout and stipulate all the requirements for rebates for all qualifying property owners.	In place
Special Rating Areas Policy	To strike an appropriate balance between facilitating self / funded community initiatives that aim to improve and / or upgrade neighbourhoods.	In place
Supply Chain Management Policy	To provide a system of procurement that gives effect to the principles of: Fairness; Equity; Transparency; Competitiveness; and Cost-effectiveness.	In place
Budget Implementation and Monitoring Policy	 Sets out the budgeting principles that Stellenbosch Municipality will follow in preparing each annual budget. To give effect to the requirements and stipulations of the Municipal Finance Management Act (MFMA) and Municipal Budget and Reporting Framework in terms of the planning, preparation, and approval of the annual and adjustments budgets. 	In place
Borrowing, Funding and Reserves Policy	To provide a framework to ensure that the annual budget of Stellenbosch Municipality is fully funded and that all funds and reserves are maintained at the required level to avoid future year non-cash-backed liabilities.	In place
Cash Management and Investment Policy	To regulate and provide directives in respect of the investment of funds and to maximise returns from authorised investments, consistent with the primary objective of minimising risk.	In place
Travel and Subsistence Policy	To set out the basis for the payment of subsistence, travel allowance, and hourly rate when applying for official travelling.	In place
Accounting Policy	To provide the accounting framework applicable to the finances of the municipality and is informed by the Local Government: Municipal Finance Management Act, 2003 (Act No. 56 of 2003).	In place



Document	Purpose	Status
Grant-in-aid Policy	To provide the framework for grants-in-aid to NGOs, CBOs or NPOs and bodies that are used by the government as an agency to serve the poor, marginalised or otherwise vulnerable as envisaged by Sections 12 and 67 of the MFMA.	In place
Development Contributions for Bulk Engineering Services	 Local government has the discretionary power when granting development approvals to impose conditions about the provision of engineering services and the payment of money that is directly related to requirements resulting from those approvals in respect of the provision of the necessary services to the land to be developed. To provide the framework for the calculation of these contributions. 	In place
Petty Cash Policy	To stipulate clear processes and procedures to ensure that all transactions are processed effectively and efficiently in a bid to ensure prudent financial control. All purchases below R2 000 are regulated by this policy.	In place
Asset Management Policy	The Municipal Manager as Accounting Officer of municipal funds, assets and liabilities is responsible for the effective implementation of the asset management policy which regulates the acquisition, safeguarding, maintenance of all assets and disposal of assets where the assets are no longer used to provide a minimum level of basic service as regulated in terms of section 14 of the MFMA.	In place
Liquidity Policy	The documented policy sets out the minimum risk management measures that Stellenbosch Municipality has to implement and adhere to ensure that its current and future liquidity position is managed prudently.	In place
Virement Policy	The policy sets out the virement principles and processes which the Stellenbosch Municipality will follow during a financial year. These virements will represent a flexible mechanism to effect budgetary amendments within a municipal financial year.	In place

10.4 Financial Strategies and Programmes

The optimal use of available resources, the maximum raising of revenue, and the sustainable delivery of services are the key elements of a successful financial strategy. The municipality has developed and implemented various strategies in this regard. The table below summarises the key strategies:

Table 128: Key Financial Strategies

Strategy	Currently in Place
Financial viability and sustainability through long-term financial planning	Long-term financial planning tool effective implementation and monitoring.
COVID-19 Policy Initiatives and Incentives to enhance vaccinations	Revise budget and related policies
Clean Audit	 Audit Action Plan Annual Financial Statement compilation standard operating procedure Monthly Reconciliations Training Sessions Participation in Forums
Staffing	Revise OrganogramFill critical vacancies
Capital expenditure	Implementation of Project Management System including in-year reporting
Revenue Enhancement Strategy	 Implementation of Revenue Enhancement Strategy Roll-out of WMD and Pre-payment Water Meters Data cleansing Validity of registered indigent households
Billing system enhancement	 Web-based billing system Review Municipal Account Layout Investigate payment methods
Debt management	 Debt Review Committee Quarterly Report on Debt and Possible Debt to be written off



10.5 Medium – Term Capital Expenditure per Strategic Focus Area

The proposed capital expenditure per strategic focus area over the medium term is illustrated in the table below:

Table 129: Capital Expenditure per Strategic Focus Area

Strategic Goal	2024/25	2025/26	2026/27
SFA 1 - Valley of Possibility	208,397,474	189,521,957	141,312,395
SFA 2 - Green and Sustainable Valley	44,949,985	30,692,500	29,966,750
SFA 3 - Safe Valley	55,543,326	60,400,000	50,434,317
SFA 4 - Dignified Living	244,391,541	258,642,750	286,267,820
SFA 5 - Good Governance and Compliance	67,062,977	51,884,318	35,798,864

Capital Expenditure per Strategic Goal

350,000,000

250,000,000

200,000,000

150,000,000

A Green and Sustainable Valley of Possibility Dignified Living A Safe Valley Good Governance and Compliance

Figure 51: Capital Expenditure per Strategic Focus Area

Source: Capital Budget 2024/25

■ 2024/2025 ■ 2025/2026 ■ 2026/2027

The most capital-intensive strategic focus area is Dignified Living, with an allocation of R244,3 million in the upcoming financial year, totaling R789,3 million over the MTREF. Water and Wastewater Services: Sanitation projects dominate this strategic objective, receiving an investment of R75.7 million in 2024/25, and it is increasing over the outer years.

The second most capital-intensive strategic focus area is the Valley of Possibility, with a total allocation of R539,2 million for the duration of the MTREF. Project highlights include:

- Bien don 66/11kV substation new;
- Electrification INEP;
- Kayamandi(Costa grounds) new substation 11 kV switching station;
- Bulk Water Supply Pipe and Reservoir: Stellenbosch; and
- Bulk Water Supply Pipeline and Reservoir Jamestown.

The Safe Valley strategic focus area receives the 3rd highest capital investment with the total MTREF budget amounting to R166,3 million. The Alternative Energy project takes centre stage as part of the broader Safe Valley Strategy to reduce the impact of loadshedding.



The municipality is also making a concerted effort to improve ICT infrastructure platforms, allocating R31,8 million for this purpose over the multi-year budget period.

10.6 Medium – Term Operational Expenditure

The proposed Operational Expenditure per Strategic Focus Area over the medium term is illustrated in the table below.

Table 130: Operational Expenditure per Strategic Focus Area

Operational Expenditure	2024/25	2025/26	2026/27
SFA 1 - Valley of Possibility	764,879,901	788,873,141	835,224,937
SFA 2 - Green and Sustainable Valley	7,315,028	7,404,429	7,495,618
SFA 3 - Safe Valley	68,849,401	64,174,231	60,041,606
SFA 4 - Dignified Living	1,023,951,833	1,145,981,247	1,299,813,052
SFA 5 - Good Governance and Compliance	569,204,852	584,474,747	606,560,898

10.7 Medium–Term Operational Revenue per Strategic Focus Area

The proposed Operational Revenue per Strategic Focus Area over the medium term is illustrated in the table below.

Table 131: Operational Revenue per Strategic Focus Area

Operational Revenue	2024/25	2025/26	2026/27
SFA 1 - Valley of Possibility	-	-	-
SFA 2 - Green and Sustainable Valley	-	-	-
SFA 3 - Safe Valley	163,379,995	170,694,142	178,336,665
SFA 4 - Dignified Living	1,450,080,694	1,610,904,059	1,790,882,302
SFA 5 - Good Governance and Compliance	1,019,618,707	1,095,763,838	1,192,026,904



10.8 Capital Budget 2024/25 – 2026/27 per Directorate

10.8.1 Capital Budget 2024/25 – 2026/27: Office of the Municipal Manager

Table 132: Capital Budget 2023/24 – 2025/26: Office of the Municipal Manager

Department	Project name	Project name Funding		Proposed budget 2025/26	Proposed budget 2026/27
	MUN	ICIPAL MANAGER			
Municipal Manager	Furniture, Tools, and Equipment: MM	CRR (Own funds)	40 000	40 000	50 000
			40 000	40 000	50 000

10.8.2 Capital Budget 2023/24 – 2025/26- Directorate: Planning and Economic Development

Table 133: Capital Budget 2024/25 – 2026/27- Directorate: Planning and Economic Development

Department	Project name	Funding	Proposed budget 2023/24	Proposed budget 2024/25	Proposed budget 2025/26
	PLANNING AND ECONOMIC	DEVELOPMENT	<u>'</u>		
Economic Development and Tourism	Furniture, Tools, and Equipment: LED	CRR (Own funds)	75,000	75,000	80,000
Economic Development and Tourism	Establishment of the Kayamandi Informal Trading Area	RSEP	1,500,000	-	-
Housing Development	Erf 64, Kylemore	Human Settlements Grant	1,946,000	-	6,000,000
Housing Development	Erf 7001 Cloetesville (380) FLISP	Human Settlements Grant	-	8,000,000	8,000,000
Housing Development	Erf 7001 Cloetesville (380) FLISP	CRR (Own funds)	300,000	-	-
Housing Development	Erven 81/2 and 82/9, Stellenbosch	CRR (Own funds)	250,000	-	-
Housing Development	ISSP Kayamandi	ISUP	2,000,000	2,000,000	1,000,000
Housing Development	Furniture, Tools, and Equipment: Housing Development	CRR (Own funds)	80,000	150,000	150,000
Housing Development	Franschhoek Meerlust: Bosdorp (±200 services and ±200 units)	Human Settlements Grant	-	-	-
Housing Development	Housing Projects (Social housing planning)	CRR (Own funds)	500,000	500,000	1,000,000
Housing Development	Kayamandi Town Centre	ISUP	2,000,000	6,000,000	-
Housing Development	Adam Tas Corridor Precinct 10	Human Settlements Grant	-	16,000,000	16,000,000
Housing Development	Klapmuts La Rochelle (100)	ISUP	2,000,000	-	-
Housing Development	Klapmuts La Rochelle (100)	Human Settlements Grant	8,000,000	21,000,000	-



Department	Project name	Funding	Proposed budget 2023/24	Proposed budget 2024/25	Proposed budget 2025/26
Housing Development	La Motte Old Forest Station (±430 services and ±430 units)	Human Settlements Grant	4,443,000	-	6,000,000
IHS: Informal Settlements	Upgrading of Informal Settlements: General	CRR (Own funds)	1,000,000	1,000,000	1,000,000
IHS: Informal Settlements	Rehabilitation of Langrug Dam and Engineering Services	CRR (Own funds)	500,000	1,000,000	1,000,000
Housing Administration	Flats: Interior Upgrading - Kayamandi	CRR (Own funds)	1,650,000	1,000,000	1,000,000
Housing Administration	Furniture, Tools, and Equipment: Housing Administration	CRR (Own funds)	150,000	150,000	170,000
Development Planning	Furniture, Tools, and Equipment: Spatial Planning	CRR (Own funds)	75,000	75,000	80,000
Housing Administration	Upgrading of Flats: General	CRR (Own funds)	1,000,000	1,000,000	1,000,000
Economic Development and Tourism	Installation of Agricultural Irrigation infrastructure on Farm 502BH (Emerging Farmers)	CRR (Own funds)	300,000	1,000,000	1,000,000
Housing Development	Housing projects	CRR (Own funds)	300,000	310,000	320,000
Town Planning	Furniture, Tools, and Equipment: Town Planning	CRR (Own funds)	75,000	85,000	95,000
Building Control	Furniture, Tools, and Equipment: Building Control	CRR (Own funds)	100,000	125,000	150,000
			28,244,000	59,470,000	44,045,000



10.8.3 Capital Budget 2023/24 – 2025/26- Directorate: Community and Protection Services

Table 134: Capital Budget 2024/25 – 2026/27- Directorate: Community and Protection Services

Department	Project name	Funding	Proposed budget 2024/25	Proposed budget 2025/26	Proposed budget 2026/27
	COMMUNITY AND PROTECTION S	SERVICES	·		
Community Development	Furniture, Tools, and Equipment: Comm Development	CRR (Own funds)	60,000	50,000	50,000
Community Development	SRD Vehicle	CRR (Own funds)	350,000	500,000	-
Community Development	Upgrading and Maintenance: Early Childhood Development Centres	CRR (Own funds)	1,329,003	-	
Community Development	Upgrading and Maintenance: Early Childhood Development Centres	IUDG	5,000,000	-	6,000,000
Community Services: Library Services	Furniture, Tools, and Equipment: Pniël Library	CRR (Own funds)	10,000	10,000	-
Community Services: Library Services	Library Books	CRR (Own funds)	200,000	200,000	200,000
Community Services: Library Services	Upgrading: Cloetesville Library	CRR (Own funds)	450,000	-	-
Community Services: Library Services	Ida's Valley: Furniture, Tools, and Equipment	CRR (Own funds)	500,000	-	-
Community Services: Library Services	Kayamandi: Furniture, Tools, and Equipment	CRR (Own funds)	20,000	500,000	-
Community Services: Library Services	Vehicles	CRR (Own funds)	400,000	400,000	-
Halls	Furniture, Tools, and Equipment: Halls	CRR (Own funds)	200,000	-	-
Halls	Upgrading of Halls	CRR (Own funds)	50,000	-	-
Halls	Vehicle Fleet	CRR (Own funds)	-	500,000	500,000
Sports Grounds and Picnic Sites	Fencing: Sport Grounds (WC024)	DC - Community	1,750,000	-	-
Sports Grounds and Picnic Sites	Furniture, Tools, and Equipment: Sports	CRR (Own funds)	400,000	-	-
Sports Grounds and Picnic Sites	Recreational Equipment Sport	CRR (Own funds)	200,000	-	-
Sports Grounds and Picnic Sites	Upgrade of netball courts	CRR (Own funds)	1,000,000	-	-
Sports Grounds and Picnic Sites	Upgrade of Sport Facilities	CRR (Own funds)	1,000,000	1,000,000	1,000,000
Sports Grounds and Picnic Sites	Installation of cricket nets	CRR (Own funds)	150,000	-	250,000
Sports Grounds and Picnic Sites	Clubhouse Devon Valley Sport Facility	CRR (Own funds)	200,000	2,000,000	-
Sports Grounds and Picnic Sites	Specialised Vehicles	CRR (Own funds)	1,000,000	-	-
Sports Grounds and Picnic Sites	Upgrading of Swimming Pool	CRR (Own funds)	300,000	200,000	-
Environmental Management: Implementation	Furniture, Tools, and Equipment: Environmental Management	CRR (Own funds)	150,000	150,000	200,000
Environmental Management: Implementation	Jonkershoek Picnic Site: Upgrade of Facilities.	CRR (Own funds)	700,000	-	-
Environmental Management: Implementation	Specialised Equipment: Workshop	CRR (Own funds)	1,500,000	-	-



Department	Project name	Funding	Proposed budget 2024/25	Proposed budget 2025/26	Proposed budget 2026/27
Environmental Management: Implementation	Vehicle Fleet: Workshop	CRR (Own funds)	800,000	-	-
Environmental Management: Implementation	Air and Noise Control: FTE	CRR (Own funds)	-	100,000	-
Environmental Management: Urban Forestry	Design and implement electronic Urban Forestry management tool	CRR (Own funds)	250,000	-	-
Environmental Management: Urban Forestry	Furniture, Tools, and Equipment: Urban Forestry	CRR (Own funds)	1,500,000	-	-
Environmental Management: Urban Forestry	Specialised equipment: Urban Forestry	CRR (Own funds)	1,500,000	-	-
Environmental Management: Urban Forestry	Security fencing and gates	CRR (Own funds)	1,000,000	-	-
Environmental Management: Urban Forestry	Urban Forestry: Purchasing of trailer	CRR (Own funds)	-	-	1,000,000
Environmental Management: Urban Forestry	8 Ton Tipper Truck	CRR (Own funds)	-	-	1,200,000
Cemeteries	Calcatta Memorial Park	CRR (Own funds)	5,000,000	6,500,000	-
Cemeteries	Calcatta Memorial Park	IUDG	25,000,000	35,820,550	-
Cemeteries	Vehicle fleet Parks and cemeteries	CRR (Own funds)	500,000	-	1,000,000
Parks and Cemeteries	Beautification of Parks and Cemeteries	IUDG	1,000,000	1,000,000	1,000,000
Parks and Cemeteries	Fencing: Parks and Gardens	IUDG	1,000,000	1,000,000	1,000,000
Parks and Cemeteries	Upgrading of Parks	DC-open erven	-	-	200,000
Parks and Cemeteries	Furniture, Tools, and Equipment: Parks and Cemetries	CRR (Own funds)	50,000	-	300,000
Parks and Cemeteries	Vehicle Fleet: Parks and Cemeteries	CRR (Own funds)	1,000,000	1,000,000	-
Parks and Cemeteries	CBD Beautification	CRR (Own funds)	-	100,000	-
Parks and Cemeteries	Purchase of Specialised Vehicles	CRR (Own funds)	-	-	1,200,000
Parks and Cemeteries	Urban Greening: Beautification: Main Routes and Tourist Routes	CRR (Own funds)	-	-	200,000
Disaster Management	Vehicle fleet: Disaster Management	CRR (Own funds)	-	600,000	-
Fire and Rescue Services	Furniture, Tools, and Equipment: Fire	CRR (Own funds)	50,000	-	500,000
Fire and Rescue Services	Specialised Vehicles: Fire	CRR (Own funds)	3,500,000	-	-
Fire and Rescue Services	Fire Station - Jamestown	CRR (Own funds)	1,150,000	8,000,000	-
Fire and Rescue Services	Rescue equipment	CRR (Own funds)	1,000,000	-	1,000,000
Fire and Rescue Services	Vehicle fleet: Fire Services	CRR (Own funds)	-	1,000,000	-
Disaster Management	Re tarring of the Stellenbosch fire station drill yard	CRR (Own funds)	-	-	1,000,000
Law Enforcement and Security	Furniture, Tools, and Equipment: Law Enforcement	CRR (Own funds)	200,000	-	-
Law Enforcement and Security	Install and Upgrade CCTV/ LPR Cameras In WC024	CRR (Own funds)	1,343,326	1,000,000	1,000,000



Department	Project name	Funding	Proposed budget 2024/25	Proposed budget 2025/26	Proposed budget 2026/27
Law Enforcement and Security	Install Computerised Access Security Systems and CCTV Cameras At Municipal Buildings	CRR (Own funds)	1,000,000	1,000,000	1,000,000
Law Enforcement and Security	Law Enforcement Tools and Equipment	CRR (Own funds)	300,000	-	-
Law Enforcement and Security	Neighborhood Watch Safety equipment	CRR (Own funds)	250,000	-	-
Law Enforcement and Security	Security Upgrades	CRR (Own funds)	650,000	-	-
Law Enforcement and Security	Vehicle Fleet: Law Enforcement	CRR (Own funds)	1,500,000	1,500,000	1,500,000
Traffic Services	Furniture, Tools, and Equipment: Traffic Services	CRR (Own funds)	45,000	-	-
Traffic Services	Specialised Equipment: Traffic	CRR (Own funds)	1,500,000	-	-
Traffic Services	Specialised Vehicles: Traffic	CRR (Own funds)	2,750,000	2,000,000	-
			70,757,329	66,130,550	21,300,000



10.8.4 Capital Budget 2024/25 – 2026/27- Directorate: Corporate Services

Table 135: Capital Budget 2024/25–2026/27- Directorate: Corporate Services

Department	Project name	Funding	Proposed budget 2023/24	Proposed budget 2024/25	Proposed budget 2025/26
	CORPORATE SERVICES	'			
nformation and Communications Technology ICT)	Fibre Optic Implementation	CRR (Own funds)	4,000,000	4,000,000	2,000,000
nformation and Communications Technology ICT)	ICT Cable Reticulation and Management	CRR (Own funds)	500,000	500,000	1,000,000
nformation and Communications Technology ICT)	Purchase and Replacement of Computer / software and Peripheral devices	CRR (Own funds)	1,270,000	1,270,000	1,500,000
nformation and Communications Technology ICT)	Server Storage expansion and upgrades	CRR (Own funds)	1,000,000	1,000,000	2,000,000
nformation and Communications Technology (CT)	Upgrade and Expansion of IT Infrastructure Platforms	CRR (Own funds)	1,000,000	2,000,000	2,000,000
nformation and Communications Technology (CT)	Upgrading Communication Network	CRR (Own funds)	1,500,000	1,500,000	750,000
roperties and Municipal Building Maintenance	Airconditioners	CRR (Own funds)	700,000	200,000	200,000
roperties and Municipal Building Maintenance	Furniture, Tools, and Equipment: Property Management	CRR (Own funds)	250,000	-	-
roperties and Municipal Building Maintenance	Kayamandi: Upgrading of Makapula Hall	CRR (Own funds)	3,000,000	-	-
roperties and Municipal Building Maintenance	Structural Improvement: General	CRR (Own funds)	11,000,000	4,000,000	1,500,000
roperties and Municipal Building Maintenance	Structural Maintenance/Upgrade: Beltana	CRR (Own funds)	25,000,000	35,000,000	-
roperties and Municipal Building Maintenance	Structural Upgrade: Jamestown Ward Office and Library	CRR (Own funds)	3,900,000	-	_
roperties and Municipal Building Maintenance	Upgrade Millenium Hall Pniël	CRR (Own funds)	800,000	-	-
roperties and Municipal Building Maintenance	Upgrading Fencing	CRR (Own funds)	1,500,000	1,000,000	1,100,000
roperties and Municipal Building Maintenance	Upgrading of New Office Space: Ryneveld Street	CRR (Own funds)	1,000,000	500,000	500,000
			56,420,000	50,970,000	12,550,000



10.8.5 Capital Budget 2024/25 – 2026/27- Directorate: Infrastructure Services

Table 136: Capital Budget 2024/25 – 2026/27- Directorate: Infrastructure Services

Department	Project name	Funding	Proposed budget 2023/24	Proposed budget 2024/25	Proposed budget 2025/26
	INFRASTRUCTURE SERVICES	5			·
Infrastructure Services	Furniture, Tools, and Equipment: IS	CRR (Own funds)	85,000	80,000	65,000
Waste Management: Solid Waste Management	Area Cleaning Depot: Franschhoek	CRR (Own funds)	2,500,000	-	-
Waste Management: Solid Waste Management	Expansion of the landfill site (New cells)	External Loan	15,000,000	16,000,000	-
Waste Management: Solid Waste Management	Furniture, Tools, and Equipment: Solid Waste	CRR (Own funds)	100,000	50,000	50,000
Waste Management: Solid Waste Management	Landfill Gas To Energy	External Loan	16,000,000	500,000	17,000,000
Waste Management: Solid Waste Management	Major Drop-Offs: Construction - Franschhoek	External Loan	3,000,000	2,000,000	-
Waste Management: Solid Waste Management	Major Drop-offs: Construction - Klapmuts	External Loan	-	3,000,000	4,000,000
Waste Management: Solid Waste Management	Major Drop-offs: Construction - Klapmuts	DC - Refuse	2,199,985	-	-
Waste Management: Solid Waste Management	Mini Waste drop-off facilities	CRR (Own funds)	100,000	200,000	500,000
Waste Management: Solid Waste Management	Waste containers	CRR (Own funds)	200,000	500,000	200,000
Waste Management: Solid Waste Management	Upgrade Material Recovery Facility	CRR (Own funds)	2,000,000	-	-
Waste Management: Solid Waste Management	Upgrade depot and sites	CRR (Own funds)	-	300,000	-
Waste Management: Solid Waste Management	Plant and Vehicles: Solid Waste	CRR (Own funds)	2,500,000	3,500,000	4,000,000
Waste Management: Solid Waste Management	Waste Minimisation Projects	CRR (Own funds)	800,000	500,000	-
Electrical Services	Ad-Hoc Provision of Streetlighting	CRR (Own funds)	2,500,000	2,500,000	2,289,800
Electrical Services	Alternative Energy	External Loan	20,000,000	24,500,000	26,994,517
Electrical Services	Automatic Meter Reader	CRR (Own funds)	400,000	440,000	484,000
Electrical Services	Bien don 66/11kV substation new	External Loan	7,500,000	20,000,000	44,920,700
Electrical Services	Bien don 66/11kV substation new	DC - Electricity	847,227	-	-
Electrical Services	Cable Network: Franschhoek	CRR (Own funds)	-	500,000	5,000,000
Electrical Services	Cable replacement 66kV	CRR (Own funds)	-	400,000	-
Electrical Services	Cloetesville - Add the third transformer and associated works 20MVA transformer	CRR (Own funds)	500,000	-	-
Electrical Services	Demand Side Management Geyser Control	CRR (Own funds)	500,000	1,000,000	1,000,000



Department	Project name	Funding	Proposed budget 2023/24	Proposed budget 2024/25	Proposed budget 2025/26
	INFRASTRUCTURE SERVICES				,
Electrical Services	Electricity Network: Pniël	External Loan	3,500,000	3,500,000	3,500,000
Electrical Services	Electrification INEP	INEP	5,056,000	11,000,000	9,943,000
Electrical Services	Energy Balancing - Metering and Mini-Substations	CRR (Own funds)	250,000	250,000	250,000
Electrical Services	Energy Efficiency and Demand Side Management	EEDM	5,000,000	5,000,000	5,000,000
Electrical Services	Furniture, Tools, and Equipment: Electrical Services	CRR (Own funds)	100,000	333,182	366,501
Electrical Services	General System Improvements - Franschhoek	CRR (Own funds)	3,500,000	3,500,000	3,500,000
Electrical Services	General Systems Improvements - Stellenbosch	CRR (Own funds)	5,500,000	5,900,000	6,340,000
Electrical Services	Infrastructure Improvement - Franschhoek	External Loan	1,500,000	1,500,000	1,500,000
Electrical Services	Integrated National Electrification Programme	CRR (Own funds)	321,957	321,957	321,957
Electrical Services	Jan Marais Upgrade: Remove Existing Tx and replace with 20MVA	External Loan	2,359,587	-	-
Electrical Services	Kayamandi(Costa grounds)new substation 11 kV switching station	External Loan	7,500,000	15,000,000	7,500,000
Electrical Services	Laterra Substation	External Loan	225,680	-	-
Electrical Services	Meter Panels	CRR (Own funds)	250,000	250,000	250,000
Electrical Services	Network Cable Replace 11 Kv	External Loan	3,000,000	3,300,000	3,630,000
Electrical Services	Replace Control Panels 66 kV and Circuit breakers	External Loan	4,664,498	2,000,000	2,500,000
Electrical Services	Replace Ineffective Meters	CRR (Own funds)	250,000	302,500	332,750
Electrical Services	STB Switchgear (11kV) SF6	External Loan	1,000,000	9,000,000	27,606,738
Electrical Services	Streetlights R304	CRR (Own funds)	1,000,000	1,000,000	1,000,000
Electrical Services	Substation 66kV equipment	External Loan	2,295,974	5,301,136	6,361,363
Electrical Services	System Control Centre and Upgrade Telemetry	External Loan	3,960,000	4,356,000	4,791,600
Electrical Services	Third transformer and associated works 20MVA Cloetesville	CRR (Own funds)	550,000	450,000	-
Electrical Services	Uninterrupted Power Supply for buildings	CRR (Own funds)	2,000,000	2,000,000	-
Electrical Services	Upgrade transformers at Main substation 7.5MVA to 20MVA	External Loan	500,000	7,571,200	27,571,200
Electrical Services	Vehicles: Electrical Services	CRR (Own funds)	3,500,000	-	3,200,000
Project Management Unit (PMU)	Franschhoek Mooiwater 236	ISUP	10,800,000	-	-
Project Management Unit (PMU)	Furniture, Tools, and Equipment: PMU	CRR (Own funds)	75,000	75,000	110,000
Project Management Unit (PMU)	Upgrading Ad hoc Housing Projects	CRR (Own funds)	300,000	350,000	400,000
Project Management Unit (PMU)	Kayamandi: Zone O (±711 services)	ISUP	1,750,000	8,000,000	8,000,000
Water and Wastewater Services: Water	Bulk Water Supply Pipe and Reservoir: Kayamandi	External Loan	298,093	-	-



Department	Project name	Funding	Proposed budget 2023/24	Proposed budget 2024/25	Proposed budget 2025/26
	INFRASTRUCTURE SERVICES				·
Water and Wastewater Services: Water	Bulk Water Supply Pipe and Reservoir: Stellenbosch	External Loan	36,479,298	30,471,664	-
Water and Wastewater Services: Water	Bulk Water Supply Pipe and Reservoir: Stellenbosch	IUDG	5,000,000	-	3,000,000
Water and Wastewater Services: Water	Bulk Water Supply Pipe and Reservoir: Stellenbosch	CRR (Own funds)	33,520,702	19,528,336	-
Water and Wastewater Services: Water	Bulk Water Supply Pipeline and Pumpstations: Franschhoek	External Loan	10,000,000	4,000,000	-
Water and Wastewater Services: Water	Bulk Water Supply Pipe: Cloetesville / Ida's Valley	CRR (Own funds)	1,000,000	7,000,000	14,000,000
Water and Wastewater Services: Water	Bulk Water Supply Pipe: Ida's Valley / Papegaaiberg and Network Upgrades	CRR (Own funds)	2,000,000	-	-
Water and Wastewater Services: Water	Bulk Water Supply Pipeline and Reservoir - Jamestown	External Loan	13,716,870	-	-
Water and Wastewater Services: Water	Bulk Water Upgrades Franschhoek	CRR (Own funds)	-	-	1,000,000
Water and Wastewater Services: Water	Chlorination Installation: Upgrade	CRR (Own funds)	500,000	500,000	500,000
Water and Wastewater Services: Water	Dwarsriver Bulk Supply Augmentation and Network Upgrades	CRR (Own funds)	7,320,153	750,000	1,500,000
Water and Wastewater Services: Water	Furniture, Tools, and Equipment: Water	CRR (Own funds)	150,000	200,000	200,000
Water and Wastewater Services: Water	New Reservoir and Pipeline: Vlottenburg	CRR (Own funds)	1,316,150	-	-
Water and Wastewater Services: Water	New Reservoir and Pipeline: Vlottenburg	DC - Water	5,630,324	-	-
Water and Wastewater Services: Water	New Reservoir and Pipeline: Vlottenburg	IUDG	22,000,000	-	-
Water and Wastewater Services: Water	Reservoirs and Dam Safety	CRR (Own funds)	950,000	500,000	1,000,000
Water and Wastewater Services: Water	Specialised Vehicles: Water	CRR (Own funds)	-	5,500,000	-
Water and Wastewater Services: Water	Uniepark and Helshoogte Storage and Supply scheme	CRR (Own funds)	5,000,000	6,000,000	40,000,000
Water and Wastewater Services: Water	Update Water Masterplan	CRR (Own funds)	500,000	500,000	750,000
Water and Wastewater Services: Water	Upgrade and Replace Water Meters	CRR (Own funds)	1,000,000	1,000,000	2,000,000
Water and Wastewater Services: Water	Vehicles: Water	CRR (Own funds)	1,000,000	1,000,000	-
Water and Wastewater Services: Water	Water Conservation and Demand Management	External Loan	2,000,000	2,000,000	2,000,000
Water and Wastewater Services: Water	Water Telemetry Upgrade	CRR (Own funds)	1,500,000	1,500,000	-
Water and Wastewater Services: Water	Waterpipe Replacement	CRR (Own funds)			8,000,000
Water and Wastewater Services: Water	Waterpipe Replacement	External Loan	6,000,000	6,000,000	-
Water and Wastewater Services: Sanitation	Compilation of Water Service Development Plan (tri-annually)	CRR (Own funds)	300,000	400,000	400,000
Water and Wastewater Services: Sanitation	Dorp Street Bulk Sewer Upgrade	CRR (Own funds)	500,000	-	-
Water and Wastewater Services: Sanitation	Extention of WWTW: Stellenbosch	CRR (Own funds)	4,000,000	15,000,000	15,000,000
Water and Wastewater Services: Sanitation	Furniture, Tools, and Equipment: Sanitation	CRR (Own funds)	400,000	400,000	400,000



Department	Project name	Funding	Proposed budget 2023/24	Proposed budget 2024/25	Proposed budget 2025/26				
INFRASTRUCTURE SERVICES									
Water and Wastewater Services: Sanitation	Pond rehabilitation and pond pumping systems construction WWTW	CRR (Own funds)	1,500,000	1,500,000	-				
Water and Wastewater Services: Sanitation	Refurbish Plant and Equipment - Raithby WWTW	External Loan	4,500,000	4,000,000	-				
Water and Wastewater Services: Sanitation	Sewer Pumpstation and Telemetry Upgrade	CRR (Own funds)	1,500,000	1,500,000	1,500,000				
Water and Wastewater Services: Sanitation	Sewerpipe Replacement	CRR (Own funds)	5,750,000	6,000,000	6,000,000				
Water and Wastewater Services: Sanitation	Specialised Vehicles: Sanitation	CRR (Own funds)	3,000,000	-	-				
Water and Wastewater Services: Sanitation	Update Sewer Masterplan	CRR (Own funds)	500,000	500,000	600,000				
Water and Wastewater Services: Sanitation	Upgrade Laboratory Equipment	CRR (Own funds)	500,000	-	-				
Water and Wastewater Services: Sanitation	Upgrade of WWTW Wemmershoek	External Loan	30,000,000	30,000,000	20,000,000				
Water and Wastewater Services: Sanitation	Upgrade of WWTW: Klapmuts	External Loan	5,000,000	6,000,000	123,882				
Water and Wastewater Services: Sanitation	Upgrade of WWTW: Klapmuts	IUDG			30,272,850				
Water and Wastewater Services: Sanitation	Upgrade of WWTW: Klapmuts	CRR (Own funds)			19,603,288				
Water and Wastewater Services: Sanitation	Vehicles: Sanitation	CRR (Own funds)	1,000,000	2,000,000	-				
Water and Wastewater Services: Sanitation	Vlottenburg Outfall Sewer: Construction of Digteby Sewerpipe	CRR (Own funds)	19,053,526	-	-				
Roads and Stormwater	Adam Tas Road Intersection Upgrades	CRR (Own funds)	300,000	300,000	-				
Roads and Stormwater	Adhoc Minor Upgrading of Roads (WC024)	CRR (Own funds)	300,000	700,000	-				
Roads and Stormwater	Adhoc Reconstruction Of Roads (WC024)	IUDG	3,000,000	3,000,000	3,000,000				
Roads and Stormwater	Adhoc Reconstruction Of Roads (WC024)	CRR (Own funds)	2,000,000	2,000,000	2,000,000				
Roads and Stormwater	Bridge Assessment and Design	CRR (Own funds)	2,000,000	1,000,000	-				
Roads and Stormwater	Furniture, Tools, and Equipment: Roads and Stormwater	CRR (Own funds)	400,000	400,000	400,000				
Roads and Stormwater	Gravel Roads Devon Valley - Safety Improvements Structural Repairs	CRR (Own funds)	500,000	800,000	-				
Roads and Stormwater	Klapmuts Transport Network	CRR (Own funds)	800,000	800,000	800,000				
Roads and Stormwater	Lanquedoc Access road and Bridge	DC - Roads	20,000,000	15,000,000	-				
Roads and Stormwater	Lanquedoc Access road and Bridge	CRR (Own funds)	3,000,000	-	-				
Roads and Stormwater	Parking Area Upgrades - Franschhoek	DC-Parking	500,000	-	-				
Roads and Stormwater	Parking Area Upgrades - Stellenbosch	DC-Parking	500,000	2,000,000	-				



Department	Project name	Funding	Proposed budget 2023/24	Proposed budget 2024/25	Proposed budget 2025/26
	INFRASTRUCTURE SERVICES				
Roads and Stormwater	Reseal Roads - Franschhoek and Surrounding	CRR (Own funds)	100,000	100,000	2,000,000
Roads and Stormwater	Reseal Roads - Klapmuts, Raithby and Surrounding	CRR (Own funds)	1,100,000	100,000	-
Roads and Stormwater	Reseal Roads - Kylemore and Surrounding	CRR (Own funds)	100,000	1,500,000	-
Roads and Stormwater	Reseal Roads - Stellenbosch and Surrounding	CRR (Own funds)	3,000,000	3,000,000	4,000,000
Roads and Stormwater	River Rehabilitation Implementation	CRR (Own funds)	2,100,000	2,100,000	-
Roads and Stormwater	Specialised Vehicles - Digger Loader	CRR (Own funds)	1,500,000	-	-
Roads and Stormwater	Update Stormwater Masterplan	CRR (Own funds)	1,500,000	-	-
Roads and Stormwater	Upgrade Stormwater Retention Facilities	CRR (Own funds)	500,000	500,000	-
Roads and Stormwater	Upgrade Stormwater System	CRR (Own funds)	50,000	200,000	300,000
Roads and Stormwater	Vehicles Replacement: Light Vehicles (LDV)	CRR (Own funds)	200,000	-	-
Roads and Stormwater	Wilderbosch Extention to Technopark	CRR (Own funds)	-	1,000,000	-
Roads and Stormwater	Wilderbosch Extension to Trumali	CRR (Own funds)	1,500,000	3,000,000	2,000,000
Traffic Engineering	Adhoc Intersection Improvements	CRR (Own funds)	-	1,000,000	-
Traffic Engineering	Bird Street Dualling - Adam Tas to Kayamandi	CRR (Own funds)	200,000	10,000,000	15,000,000
Traffic Engineering	Furniture, Tools, and Equipment: Traffic Engineering	CRR (Own funds)	150,000	150,000	150,000
Traffic Engineering	Jamestown Transport Network - School Street	CRR (Own funds)	5,000,000	5,000,000	2,000,000
Traffic Engineering	Main Road Intersection Improvements: Franschhoek	CRR (Own funds)	2,129,950	3,000,000	-
Traffic Engineering	Main road intersection improvements: Helshoogte rd/La Colline	CRR (Own funds)	400,000	2,000,000	4,000,000
Traffic Engineering	Main Road Intersection Improvements: R44 / Merriman Street	DC - Roads	3,000,000	1,500,000	2,000,000
Traffic Engineering	Main Road Intersection Improvements: Strand / Adam Tas / Alexander	DC - Roads	4,000,000	15,000,000	10,000,000
Traffic Engineering	Pedestrian Crossing Implementation	CRR (Own funds)	100,000	100,000	300,000
Traffic Engineering	Raised Intersection Implementation	CRR (Own funds)	600,000	500,000	500,000
Traffic Engineering	Road Safety Improvements	CRR (Own funds)	500,000	-	-
Traffic Engineering	Road Upgrades at School Precincts	CRR (Own funds)	200,000	200,000	-
Traffic Engineering	Specialised Equipment: Roadmarking Machine + Trailer	CRR (Own funds)	1,000,000	-	
Traffic Engineering	Traffic Calming Projects: Implementation	CRR (Own funds)	500,000	500,000	-
Traffic Engineering	Traffic Management Improvement Programme	CRR (Own funds)	1,000,000	1,000,000	1,000,000
Traffic Engineering	Traffic Signal Control: Installation and Upgrading of Traffic Signals and Associated Components	CRR (Own funds)	500,000	500,000	1,700,000
Traffic Engineering	Traffic Signal Management System	CRR (Own funds)	500,000	1,000,000	-



Department	Project name	Funding	Proposed budget 2023/24	Proposed budget 2024/25	Proposed budget 2025/26
	INFRASTRUCTURE SERVICE	S			
Traffic Engineering	Universal Access Implementation	CRR (Own funds)	200,000	-	300,000
Transport Planning	Adam Tas - Corridor Transport	CRR (Own funds)	1,000,000	2,000,000	-
Transport Planning	Adam Tas - Technopark Link Road	CRR (Own funds)	2,500,000	5,000,000	5,000,000
Transport Planning	Bicycle Lockup Facilities	CRR (Own funds)	-	-	500,000
Transport Planning	Comprehensive Integrated Transport Plan	CRR (Own funds)	-	344,000	2,000,000
Transport Planning	Comprehensive Integrated Transport Plan	ITP	628,000	656,000	656,000
Transport Planning	Cycle Plan - Design and Implementation	CRR (Own funds)	500,000	1,000,000	500,000
Transport Planning	Freight Strategy for Stellenbosch and Franschhoek	CRR (Own funds)	500,000	-	-
Transport Planning	Non-Motorised Transport Implementation	CRR (Own funds)	2,000,000	3,000,000	3,000,000
Transport Planning	Non-Motorised Transport Plan	CRR (Own funds)	1,000,000	-	-
Transport Planning	Park and Ride (Transport Interchange)	CRR (Own funds)	700,000	700,000	-
Transport Planning	Pedestrian Streets in Stellenbosch	CRR (Own funds)	1,000,000	-	500,000
Transport Planning	Provision of Bulk Parking Planning and Development	CRR (Own funds)	3,000,000	-	-
Transport Planning	Public Transport Facilities (Taxi Ranks) Adhoc Upgrades	CRR (Own funds)	1,000,000	-	1,000,000
Transport Planning	Public Transport Infrastructure (Public Transport Shelters and Embayments)	CRR (Own funds)	400,000	-	-
Transport Planning	Public Transport Planning - WC024	CRR (Own funds)	1,000,000	1,000,000	1,000,000
Transport Planning	Re-design of Bergzicht Public Transport Facility	CRR (Own funds)	1,000,000	500,000	-
Transport Planning	Stellenbosch - Bicycle network	CRR (Own funds)	-	-	500,000
Transport Planning	Technopark Kerb and Channel Upgrade	CRR (Own funds)	500,000	-	-
			463,483,974	413,130,975	464,435,146



10.8.6 Capital Budget 2023/24 – 2025/26- Directorate: Financial Services

Table 137: Capital Budget 2023/24 – 2025/26- Directorate: Financial Services

Department	Project name	Funding	Proposed budget 2023/24	Proposed budget 2024/25	Proposed budget 2025/26			
	FINANCIAL SERVICES							
Financial Management Services	Furniture, Tools, and Equipment	CRR (Own funds)	100,000	100,000	100,000			
Supply Chain Management	Furniture, Tools, and Equipment	CRR (Own funds)	150,000	150,000	150,000			
Revenue and Expenditure	Furniture, Tools, and Equipment	CRR (Own funds)	150,000	150,000	150,000			
Financial Management Services	Vehicle Fleet: FMS	CRR (Own funds)	1,000,000	1,000,000	1,000,000			
			1,400,000	1,400,000	1,400,000			



10.9 National and Provincial Investment

The following tables depict the National and Provincial allocations to the municipality over the MTREF period. It should be noted that the information is subject to change depending on fiscal constraints and the availability of resources.

The table below sets out the allocations by the national government for the MTREF period for Stellenbosch Municipality.

As indicated in the table below the total National allocation for Stellenbosch amounts to R293 776 million for the 2024/25 financial year.

Table 138: National and Provincial Investment

National Allocations / Provincial	2024/25	2025/26	2026/27			
Stellenbosch Municipality						
Equitable Share	215,604,000	232,617,000	251,231,000			
Integrated Urban Development Grant	64,495,000	42,969,000	46,603,000			
Integrated National Electrification Programme (Municipal) Grant (Schedule 5)	5,056,000	11,000,000	9,943,000			
Energy Efficiency and Demand Side Management Grant	5,000,000	5,000,000	5,000,000			
Local Government Financial Management Grant	1,600,000	1,700,000	1,800,000			
EPWP Integrated Grant for Municipalities	2,021,000	-	-			
Total	293,776,000	293,286,000	314,577,000			

The table below sets out the allocations by the provincial government for the MTREF period for Stellenbosch Municipality.

As indicated in the table below the total Provincial allocation for Stellenbosch Municipality amounts to R52 788 million for the 2024/25 financial year.

Table 139: Provincial allocation to the Stellenbosch Municipality

WCG Departments and funding	2024/25	2025/26	2026/27		
Department of Local Government					
Community Development Workers Operational Support Grant	38,000	38,000	38,000		
Human Settlements					
Informal Settlements Upgrading Partnership Grant: Provinces (BENEFICIARIES)	18,550,000	16,000,000	16,000,000		
Title Deeds Restoration Grant	803,000	369,000	-		
Human Settlements Development Grant	18,692,000	79,143,000	118,500,000		
Environmental Affairs and Development Planning					
Regional Socio-Economic Project / violence through urban upgrading (RSEP/VPUU)	1,500,000	-	-		
Provincial Treasury					
Municipal Accreditation and Capacity Building Grant	249,000	249,000	260,000		
Transport and Public Works					



WCG Departments and funding	2024/25	2025/26	2026/27		
Integrated Transport Planning	628,000	656,000	656,000		
Financial assistance to municipalities for maintenance and construction of transport infrastructure	345,000	350,000	366,000		
Economic Development and Tourism					
Community Library Service Grant	11,333,000	11,359,000	11,868,000		
District Municipality					
Cape Winelands District Grant	650,000	-	-		
Total	52,788,000	108,164,000	147,688,000		



CHAPTER 11: Organisational Scorecard (5 – years)

The Local Government: Municipal Finance Management Act, 2003 (Act No. 56 of 2003) (MFMA) requires that municipalities prepare a Service Delivery and Budget Implementation Plan (SDBIP) as a strategic financial management tool to ensure that budgetary decisions that are adopted by municipalities for the financial year are aligned with their strategic planning tool, the Integrated Development Plan (IDP). The SDBIP is a contract between Council, administration, and the community. It gives effect to the IDP and budget of the municipality.

The municipal budget shall give effect to the Strategic Focus Areas as contained in the IDP. The Top Layer (TL) Service Delivery and Budget Implementation Plan (SDBIP) shall contain details on the execution of the budget and information on programmes and projects. Quarterly, half-yearly and annual performance reports must also be submitted to Council as a means to monitor the implementation of the predetermined objectives as contained in the IDP.

The SDBIP is a one-year detailed implementation plan which gives effect to the IDP and Budget of the municipality. It is a contract between the administration, Council and community expressing the goals and objectives set by the Council as quantifiable outcomes that can be implemented by the administration over the next twelve months. This provides the basis for measuring the performance in service delivery against end-year targets and implementing the budget.

Indicators developed for the Stellenbosch Municipality address the Strategic Focus Areas of the municipality. The municipality utilises the one-year TL SDBIP to ensure that it delivers its service delivery mandate by indicating clear indicators and targets. These indicators also form the basis of the performance plans of the Directors, hence, the Directors are being evaluated on the approved TL SDBIP indicators.

The five necessary components are:

- 1. Monthly projections of revenue to be collected for each month;
- 2. Monthly projections of expenditure (operating and capital) and revenue for each vote;
- 3. Quarterly projections of service delivery targets and performance indicators;
- 4. Ward information for expenditure and service delivery; and
- 5. Detailed capital works plan broken down by ward over three years.

11.1 Five-Year Top-Level Service Delivery and Budget Implementation Plan (SDBIP)

The SDBIP gives effect to the Integrated Development Plan (IDP) and is essentially the management and implementation tool setting out the quarterly service delivery targets.

The Top Layer SDBIP include the main service delivery indicators of the municipality. The following table reflects the 5 Year Implementation Plan of the Integrated Development Plan:



11.2 SFA 1 – Valley of Possibility

							SFA 1 – V	alley of P	ossibility											
IDP Ref No	Directorate	Indicator (Activity / Project / Programme / Key Initiative)	Unit of Measurement	Indicator Type	Wards	Baseline (2021/22)	5-year target	Target 2022/23	Target 2023/24	Target 2024/25	Target 2025/26	Target 2026/27	Outer years 2027 - 2032	NKPA link	NDP Link	PSO (VIP) link	CWDM link	PDO link	SDG LINK	Delivery Indicator
KPI001	Planning and Economic Development	Submission of the Economic Development Strategy to the MayCo	Number of Economic Development Strategies submitted to the MayCo by 31 May	Programme	All	New KPI	1	n/a	n/a	n/a	n/a	n/a	n/a	NKPA 3	NDP 1	VIP 2	CWDM 1	PDO 1.1	SDG 8	Output
KPI002	Planning and Economic Development	Review the Economic Development Strategy	Number of Economic Development Strategies reviewed by 31 March	Programme	All	New KPI	4	n/a	n/a	1	1	1	n/a	NKPA 3	NDP1	VIP 2	CWDM 1	PDO 1.1	SDG 8	Output
KPI003	Planning and Economic Development	The number of jobs created through the municipality's local economic development initiatives including capital projects (NKPI Proxy - MSA, Reg. \$10(d))	Number of job opportunities created through the municipality's local economic development initiatives including capital projects by 30 June	Programme	All	1120	1 100-per annum	1 400	1 100	1 100	1 100	1 100	n/a	NKPA 3	NDP 1	VIP 2	CWDM 1	PDO 1.1	SDG 8	Output
KPI004	Planning and Economic Development	Submission of Land-use applications to the Municipal Planning Tribunal (MPT) within 120 days from the conclusion of	Percentage of Land-use applications submitted to the MPT within 120 days from the conclusion of the administrative	Programme	All	66.66	75% of land- use applications submitted to the Municipal MPT within 120 days from the conclusion of the	75%	75%	75%	75%	75%	n/a	NKPA 3	NDP 1	VIP 2	CWDM 1	PDO 2.4	SDG 11	Outcome



							SFA 1 – V	alley of P	ossibility											
IDP Ref No	Directorate	Indicator (Activity / Project / Programme / Key Initiative)	Unit of Measurement	Indicator Type	Wards	Baseline (2021/22)	5-year target	Target 2022/23	Target 2023/24	Target 2024/25	Target 2025/26	Target 2026/27	Outer years 2027 - 2032	NKPA link	NDP Link	PSO (VIP) link	CWDM link	PDO link	SDG LINK	Delivery Indicator
		the administrative processing of the application	processing of the application				administrative processing of the application													
KPI005	Planning and Economic Development	Provide training opportunities to entrepreneurs and Small, Medium and Micro Enterprises (SMMEs)	Number of quarterly training opportunities provided to entrepreneurs and SMMEs	Programme	All	11	4 per annum	4	4	4	4	4	n/a	NKPA 3	NDP 1	VIP 2	CWDM 1	PDO 1.2	SDG 8	Output
KPI006	Planning and Economic Development	Submission of the revised Spatial Development Framework (SDF) to the Council	Number of revised SDFs submitted to the Council by 30 June	Programme	All	1	1 per annum	1	1	n/a	n/a	n/a	n/a	NKPA 3	NDP 1	VIP 2	CWDM 1	PDO2.4	SDG 11; 15	Output
KPI007	Planning and Economic Development	Submission of the revised Housing Pipeline (document) to the MayCo	Number of revised Housing Pipelines (document) submitted to the MayCo by 31 May	Programme	All	1	1 per annum	1	1	1	1	1	n/a	NKPA 3	NDP 1	VIP 2	CWDM 1	PDO4.1	SDG 11	Output
KPI008	Planning and Economic Development	Submission of the draft Rural Economic Development Strategy to the Municipal	Number of draft Rural Economic Development Strategies submitted to	Key Initiative	All	New KPI	1 per annum	n/a	n/a	n/a	n/a	n/a	n/a	NKPA 3	NDP 1	VIP 2	CWDM 1	PDO 1.1	SDG 8	Output



							SFA 1 – V	alley of P	ossibility											
IDP Ref No	Directorate	Indicator (Activity / Project / Programme / Key Initiative)	Unit of Measurement	Indicator Type	Wards	Baseline (2021/22)	5-year target	Target 2022/23	Target 2023/24	Target 2024/25	Target 2025/26	Target 2026/27	Outer years 2027 - 2032	NKPA link	NDP Link	PSO (VIP) link	CWDM link	PDO link	SDG LINK	Jelivery Indicator
		Manager	the Municipal Manager by 30 June																	



11.3 SFA 2 – Green and Sustainable Valley

						SFA :	2 – Green an	d Sustair	able Va	lley										
IDP Ref No	Directorate	Indicator (Activity / Project / Programme / Key Initiative)	Unit of Measurement	Indicator Type	Wards	Baseline (2021/22)	5-year target	Target 2022/23	Target 2023/24	Target 2024/25	Target 2025/26	Target 2026/27	Outer years 2027 - 2032	NKPA link	NDP link	PSO link	CWDM link	PDO link	SDG link	Delivery Indicator
KPI009	Infrastructure Services	Construction of a new intake substation in Dwarsriver Valley	Number of new intake substations constructed by 30 June	Project	4	New KPI	1 Per annum	n/a	n/a	n/a	1	N/A	n/a	NKPA 8	NDP 2	VIP 2	CWDM 1	PDO 4.1	SDG9	Output
KPI010	Infrastructure Services	Installation of the SCADA Master Station	Number of the SCADA Master Stations installed by 30 June	Project Project	All	New KPI	1 Per annum	n/a	1	n/a	n/a	n/a	n/a	NKPA 8	NDP 2	VIP 2	CWDM 1	PDO 4.1	SDG 9	Output
KPI011	Infrastructure Services	Construction of a new landfill cell at the Stellenbosch Landfill Facility	Number of new landfill cells constructed at the Stellenbosch Landfill Facility by 30 June	Project	All	New KPI	1 Per annum	n/a	1	n/a	n/a	n/a	n/a	NKPA 8	NDP 2	VIP 2	CWDM 1	PDO 4.1	SDG 9	Output
KPI012	Community and Protection Services	Establishment of a Friends Group for the nature reserves and areas	Number of Friends Groups for the nature reserves and areas established by 30 June	Key Initiative	All	New KPI	n/a	n/a	n/a	n/a	n/a	n/a	n/a	NKPA 8	NDP 2	VIP 2	CWDM 1	PDO 2.4	SDG 15	Output
KPI013	Community and Protection Services	Submission of a revised Friends Group Memorandum of Understanding (MOU) to the Municipal Manager	Number of revised Friends Group MOUs submitted to the Municipal Manager by 30 June	Programme	All	New KPI	1 per annum	n/a	n/a	1	n/a	1	n/a	NKPA 8	NDP 2	VIP 2	CWDM 1	PDO 42.4	SDG 11	Output



						SFA 2	2 – Green an	d Sustair	nable Va	lley										
IDP Ref No	Directorate	Indicator (Activity / Project / Programme / Key Initiative)	Unit of Measurement	Indicator Type	Wards	Baseline (2021/22)	5-year target	Target 2022/23	Target 2023/24	Target 2024/25	Target 2025/26	Target 2026/27	Outer years 2027 - 2032	NKPA link	NDP link	PSO link	CWDM link	PDO link	SDG link	Delivery Indicator
KPI014	Planning and Economic Development	Process building plan applications of <500sqm within 30 days after the date of receipt	Percentage of building plan applications of <500sqm processed within 30 days after the date of receipt	Programme	All	62,35%	60% per annum	70%	60%	60%	60%	60%	n/a	NKPA 8	NDP 2	VIP 2	CWDM 1	PDO 4.1	SDG11	Output
KPI015	Infrastructure Services	Submission of a Draft Organic Waste Plan to the Municipal Manager	Number of Draft Organic Waste Plans submitted to the Municipal Manager by 30 June	Key Initiative	All	New KPI	1 per annum	n/a	n/a	n/a	n/a	1	n/a	NKPA 8	NDP 2	VIP 2	CWDM 1	PDO 2.4	SDG 15	Output
KPI016	Infrastructure Services	Reduce organic waste	Percentage of organic waste reduced by 30 June	Programme	All	42%	20% per annum	20%	20%	20%	20%	20%	n/a	NKPA 8	NDP 2	VIP 2	CWDM 1	PDO 2.4	SDG 15	Output
KPI017	Infrastructure Services	Submission of the Fourth Generation Integrated Waste Management (IWMP) Plan to the MayCo	Number of Fourth Generation IWM Plan submitted to the MayCo by 30 June	Programme	All	New KPI	1 per annum	n/a	n/a	n/a	1	n/a	n/a	NKPA 8	NDP 2	VIP 2	CWDM 1	PDO 2.7	SDG 15	Output



						SFA 2	2 – Green an	d Sustair	able Va	lley										
IDP Ref No	Directorate	Indicator (Activity / Project / Programme / Key Initiative)	Unit of Measurement	Indicator Type	Wards	Baseline (2021/22)	5-year target	Target 2022/23	Target 2023/24	Target 2024/25	Target 2025/26	Target 2026/27	Outer years 2027 - 2032	NKPA link	NDP link	PSO link	CWDM link	PDO link	SDG link	Delivery Indicator
KPI018	Infrastructure Services	Submission of a Waste Reclaimers Strategy to the Municipal Manager	Number of Waste Reclaimers Strategies submitted to the Municipal Manager by 30 June	Key Initiative	All	New KPI	1 per annum	n/a	n/a	1	n/a	n/a	n/a	NKPA 8	NDP 2	VIP 2	CWDM 1	PDO 4.1	SDG 15	Output
KPI019	Infrastructure Services	Submission of a Service Level Charter to the Municipal Manager	Number of Service Level Charters submitted to the Municipal Manager by 30 June	Key Initiative	All	New KPI	1 per annum	n/a	1	n/a	n/a	n/a	n/a	NKPA 8	NDP 2	VIP 2	CWDM 1	PDO 4.1	SDG 15	Output
KPI020	Infrastructure Services	Conduct an external audit of the Stellenbosch Municipal Waste Disposal Facilities	Number of external audits of the Stellenbosch Municipal Waste Disposal Facilities conducted by 30 June	Programme	All	1	1 per annum	1	1	1	1	1	n/a	NKPA 8	NDP 2	VIP 2	CWDM 1	PDO 2.1	SDG 15	Output
KPI021	Infrastructure Services	Implementation of identified waste minimisation projects	Number of identified waste minimisation projects implemented by 30 June	Programme	All	2	2 per annum	2	2	2	2	2	n/a	NKPA 8	NDP 2	VIP 2	CWDM 1	PDO 2.1	SDG 15	Output
KP022	Infrastructure Services	Wastewater quality measured ito the Department of Water and	Percentage of wastewater quality compliance as per the	Programme	All	51,75%	70% per annum	70%	70%	70%	70%	70%	n/a	NKPA 6	NDP 2	VIP 2	CWDM 2	PDO 4.4	SDG 6	Outcome



						SFA :	2 – Green an	d Sustair	nable Va	lley										
IDP Ref No	Directorate	Indicator (Activity / Project / Programme / Key Initiative)	Unit of Measurement	Indicator Type	Wards	Baseline (2021/22)	5-year target	Target 2022/23	Target 2023/24	Target 2024/25	Target 2025/26	Target 2026/27	Outer years 2027 - 2032	NKPA link	NDP link	PSO link	CWDM link	PDO link	SDG link	Delivery Indicator
		Sanitation's License Conditions for physical and micro parameters	analysis certificate, measured quarterly																	
KPI023	Community and Protection Services	Submission of the revised Facility Management Plan to MayCo	Number of revised Facility Management Plans submitted to MayCo by 31 May	Programme	All	1	1 per annum	n/a	n/a	n/a	n/a	n/a	n/a	NKPA 9	NDP 8	VIP 5	CWDM 1	PDO 1.1	SDG 9	Output



11.4 SFA 3 – Safe Valley

							SFA	3 – Safe	Valley											
IDP Ref No	Directorate	Indicator (Activity / Project / Programme / Key Initiative)	Unit of Measurement	Indicator Type	Wards	Baseline (2021/22)	5-year target	Target 2022/23	Target 2023/24	Target 2024/25	Target 2025/26	Target 2026/27	Outer years 2027 - 2032	NKPA link	NDP link	PSO link	CWDM link	PDO link	SDG link	Delivery Indicator
KPI024	Community and Protection Services	Submission of the revised Disaster Management Plan to the Municipal Manager	Number of revised Disaster Management Plans submitted to the Municipal Manager by 31 March	Programme	All	1	1 per annum	1	1	1	1	1	n/a	NKPA 9	NDP 8	VIP 5	CWDM 2	PDO 3.1	SDG 13	Output
KPI025	Community and Protection Services	Submission of the revised Safety and Security Strategy to the Municipal Manager	Number of revised Safety and Security Strategies submitted to the Municipal Manager by 30 April	Programme	All	1	1 per annum	1	1	1	1	1	n/a	NKPA 7	NDP 6	VIP 5	CWDM 2	PDO 3.2	SDG 16	Output
KPI026	Community and Protection Services	Submission of the revised Traffic Management Plan to the Municipal Manager	Number of revised Traffic Management Plans submitted to the Municipal Manager by 31 March	Programme	All	1	1 per annum	1	1	1	1	1	n/a	NKPA 7	NDP 6	VIP 5	CWDM 2	PDO 3.2	SDG 16	Output



11.5 SFA 4 – Dignified Living

							SFA 4 -	- Dignifie	d Living											
IDP Ref No	Directorate	Indicator (Activity / Project / Programme / Key Initiative)	Unit of Measurement	Indicator Type	Wards	Baseline (2021/22)	5-year target	Target 2022/23	Target 2023/24	Target 2024/25	Target 2025/26	Target 2026/27	Outer years 2027 - 2032	NKPA link	NDP link	PSO link	CWDM link	PDO link	SDG link	Delivery Indicator
KPI027	Infrastructure Services	Installation of new standpipes	Number of new standpipes installed by 30 June	Programme	All	New KPI	50 new standpipes installed by 30 June	50	n/a	n/a	n/a	n/a	n/a	NKPA 8	NDP 2	VIP 5	CWDM 2	PDO 4.4	SDG 9	Output
KPI028	Infrastructure Services	Provision of waterborne toilet facilities in informal settlements as identified by the Department: Integrated Human Settlements	Number of waterborne toilet facilities provided in Informal settlements as identified by the Department: Integrated Human Settlements by 30 June	Programme	All	0	50 per annum	50	20	25	30	50	n/a	NKPA 2	NDP 2	VIP 5	CWDM 2	PDO 4.4	SDG 9	Output
KPI029	Infrastructure Services	Limit unaccounted electricity to less than 9% annually {(Number of Electricity Units Purchased and / or Generated - Number of Electricity Units Sold (incl. Free basic electricity)) / Number of ElectricityUnits	Percentage of average electricity losses, measured by 30 June	Programme	All	9,60%	<9% per annum	<9%	<9%	<9%	<9%	<9%	n/a	NKPA 9	NDP 8	VIP 5	CWDM 3	PDO 4.4	SDG 12	Outcome



							SFA 4 -	- Dignifie	d Living											
IDP Ref No	Directorate	Indicator (Activity / Project / Programme / Key Initiative)	Unit of Measurement	Indicator Type	Wards	Baseline (2021/22)	5-year target	Target 2022/23	Target 2023/24	Target 2024/25	Target 2025/26	Target 2026/27	Outer years 2027 - 2032	NKPA link	NDP link	PSO link	CWDM link	PDO link	SDG link	Delivery Indicator
		Purchased and/or Generated) x 100}																		
KPI030	Infrastructure Services	Water quality measured quarterly ito the SANS 241 physical and micro parameters	Percentage of water quality level as per the analysis certificate, measured quarterly	Programme	All	95%	90% per annum	90%	90%	90%	90%	90%	n/a	NKPA 2	NDP 2	VIP 2	CWDM 1	PDO 4.4	SDG 7	Outcome
KPI031	Infrastructure Services	Limit unaccounted water to less than 25%	Percentage of average unaccounted water, measured by 30 June	Programme	All	18,70%	<25% per annum	<25%	<25%	<25%	<25%	<25%	n/a	NKPA 3	NDP 3	VIP 5	CWDM 2	PDO 4.5	SDG 7	Outcome
KPI032	Financial Services	Registered indigent formal households with access to free basic water (NKPI Proxy - MSA, Reg. \$10(a), (b)	Percentage of registered indigent formal households with access to free basic water, measured quarterly	Programme	All	100%	100% per annum	100%	100%	100%	100%	100%	n/a	NKPA 6	NDP 2	VIP 5	CWDM 2	PDO 4.4	SDG 7	Outcome



							SFA 4 -	- Dignifie	d Living											
IDP Ref No	Directorate	Indicator (Activity / Project / Programme / Key Initiative)	Unit of Measurement	Indicator Type	Wards	Baseline (2021/22)	5-year target	Target 2022/23	Target 2023/24	Target 2024/25	Target 2025/26	Target 2026/27	Outer years 2027 - 2032	NKPA link	NDP link	PSO link	CWDM link	PDO link	SDG link	Delivery Indicator
KPI033	Financial Services	Registered indigent formal households with access to free basic electricity provided by the municipality (NKPI Proxy - MSA, Reg. \$10(a), (b)	Percentage of registered indigent formal households with access to free basic electricity provided by the municipality, measured quarterly	Programme	All	100%	100% per annum	100%	100%	100%	100%	100%	n/a	NKPA 6	NDP 2	VIP 5	CWDM 3	PDO 4.4	SDG 7	Outcome
KPI034	Financial Services	Registered indigent formal households with access to free basic refuse removal (NKPI Proxy - MSA, Reg. S10(a), (b)	Percentage of registered indigent formal households with access to free basic refuse removal, measured quarterly	Programme	All	100%	100% per annum	100%	100%	100%	100%	100%	n/a	NKPA 7	NDP 3	VIP 5	CWDM 3	PDO 4.4	SDG 7	Outcome
KPI035	Financial Services	Registered indigent formal households with access to free basic sanitation (NKPI Proxy - MSA, Reg. \$10(a), (b)	Percentage of registered indigent formal households with access to free basic sanitation, measured quarterly	Programme	All	100%	100% per annum	100%	100%	100%	100%	100%	n/a	NKPA 8	NDP 4	VIP 5	CWDM 3	PDO 4.4	SDG 7	Outcome



							SFA 4 -	- Dignifie	d Living											
IDP Ref No	Directorate	Indicator (Activity / Project / Programme / Key Initiative)	Unit of Measurement	Indicator Type	Wards	Baseline (2021/22)	5-year target	Target 2022/23	Target 2023/24	Target 2024/25	Target 2025/26	Target 2026/27	Outer years 2027 - 2032	NKPA link	NDP link	PSO link	CWDM link	PDO link	SDG link	Delivery Indicator
KPI036	Financial Services	Formal households with access to water (NKPI Proxy - MSA, Reg. \$10(a))	Number of formal households with access to water, measured quarterly	Programme	All	26 825	27 000 per annum	26 000	27 000	27 000	27 000	27 000	n/a	NKPA 8	NDP 4	VIP 5	CWDM 3	PDO 4.4	SDG 7	Outcome
KPI037	Financial Services	Formal households with access to electricity (NKPI Proxy - MSA, Reg. \$10(a))	Number of formal households with access to electricity, measured quarterly	Programme	All	26 825	27 000 per annum	26 000	27 000	27 000	27 000	27 000	n/a	NKPA 8	NDP 4	VIP 5	CWDM 3	PDO 4.4	SDG 7	Outcome
KPI038	Financial Services	Formal households with access to refuse removal (NKPI Proxy - MSA, Reg. \$10(a))	Number of formal households with access to refuse removal, measured quarterly	Programme	All	26 825	27 000 per annum	26 000	27 000	27 000	27 000	27 000	n/a	NKPA 8	NDP 4	VIP 5	CWDM 3	PDO 4.4	SDG 7	Outcome
KPI039	Financial Services	Formal households with access to sanitation (NKPI Proxy - MSA, Reg. \$10(a))	Number of formal households with access to sanitation, measured quarterly	Programme	All	26 825	27 000 per annum	26 000	27 000	27 000	27 000	27 000	n/a	NKPA 8	NDP 4	VIP 5	CWDM 3	PDO 4.4	SDG 7	Outcome



11.6 SFA 5 – Good Governance and Compliance

					SFA	5 – God	od Gove	rnance o	and Com	pliance										
IDP Ref No	Directorate	Indicator (Activity / Project / Programme / Key Initiative)	Unit of Measurement	Indicator Type	Wards	Baseline (2021/22)	5-year target	Target 2022/23	Target 2023/24	Target 2024/25	Target 2025/26	Target 2026/27	Outer years 2027 - 2032	NKPA link	NDP link	PSO link	CWDM link	PDO link	SDG link	Delivery Indicator
KPI040	Financial Services	Actual expenditure of the approved Capital Budget for the municipality by 30 June (NKPI - MSA, Reg. \$10(c))	Percentage of the approved Capital Budget for the municipality actually spent by 30 June	Programme	All	84,29%	90% per annum	90%	90%	90%	90%	90%	n/a	NKPA 9	NDP 8	VIP 5	CWDM 3	PDO 5.9	SDG 9	Input
KPI041	Planning and Economic Development	Submission of the revised Integrated Zoning Scheme to the MayCo	Number of revised Integrated Zoning Schemes submitted to the MayCo by 30 June	Key Initiative	All	New KPI	1 per annum	1	n/a	n/a	n/a	n/a	n/a	NKPA 11	NDP 4	VIP 5	CWDM 1	PDO 1.3	SDG15	Output
KPI042	Financial Services	Financial viability measured in terms of the available cash to cover fixed operating expenditure (NKPI Proxy - MSA, Reg. \$10(g)(iii))	Cost coverage as at 30 June annually [(Cash and Cash Equivalents - Unspent Conditional Grants - Overdraft) + Short Term Investment) / Monthly Fixed Operational Expenditure excluding (Depreciation)	Programme	All	3	4 per annum	4	4	4	4	4	n/a	NKPA 9	8 AQN	VIP 5	CWDM 3	PDO 5.8	SDG 16	Input
KPI043	Financial Services	Achieve an average payment percentage of 96% by 30 June	(Gross Debtors Opening Balance + Billed Revenue - Gross Debtors Closing Balance -	Programme	All	96%	96% per annum	96%	96%	96%	96%	96%	n/a	NKPA 10	NDP 9	VIP 5	CWDM 3	PDO 5.9	SDG 16	Input



					SFA	5 – God	d Gove	rnance o	and Com	pliance										
IDP Ref No	Directorate	Indicator (Activity / Project / Programme / Key Initiative)	Unit of Measurement	Indicator Type	Wards	Baseline (2021/22)	5-year target	Target 2022/23	Target 2023/24	Target 2024/25	Target 2025/26	Target 2026/27	Outer years 2027 - 2032	NKPA link	NDP link	PSO link	CWDM link	PDO link	SDG link	Delivery Indicator
		(Gross Debtors Opening Balance + Billed Revenue - Gross Debtors Closing Balance - Bad Debts Written Off) / Billed Revenue x 100	Bad Debts Written Off) / Billed Revenue x 100																	
KPI044	Office of the Municipal Manager	Employment equity appointments made within the financial year in the three highest levels of management	Percentage of employment equity appointments made within the financial year in the three highest levels of management, measured by 30 June	Programme	All	33,30%	50% per annum	50%	50%	50%	50%	50%	n/a	NKPA 9	NDP 8	VIP 5	CWDM 3	PDO 5.6	SDG 16	Output
KPI045	Corporate Services	The percentage of the payroll budget spent on implementing the Municipal Workplace Skills Plan (NKPI Proxy-MSA, Reg. \$10(f))	Percentage of the municipality's payroll budget actually spent on implementing its Workplace Skills Plan ((Total Actual Training Expenditure / Total Annual payroll Budget) x 100), measured by 30 June	Programme	All	0.43%	0.20% per annum	0.20%	0.20%	0.20%	0.20%	0.20%	n/a	NKPA 10	NDP 9	VIP 5	CWDM 3	PDO 5.7	SDG 16	Input



					SFA	5 – God	od Gove	rnance o	and Com	pliance										
IDP Ref No	Directorate	Indicator (Activity / Project / Programme / Key Initiative)	Unit of Measurement	Indicator Type	Wards	Baseline (2021/22)	5-year target	Target 2022/23	Target 2023/24	Target 2024/25	Target 2025/26	Target 2026/27	Outer years 2027 - 2032	NKPA link	NDP link	PSO link	CWDM link	PDO link	SDG link	Delivery Indicator
KPI046	Financial Services	Financial viability measured in terms of the municipality's ability to meet its service debt obligations (NKPI Proxy - MSA, Reg. \$10(g)(i))	Debt coverage ratio ((Total operating revenue - operating grants received) / (Debt service payments due within the year)) measured by 30 June	Programme	All	17,55%	15% per annum	15%	15%	15%	15%	15%	n/a	NKPA 5	NDP 8	VIP 5	CWDM 3	PDO 5.6	SDG 16	Input
KPI047	Financial Services	Financial viability measured in terms of the outstanding service debtors (NKPI Proxy - MSA, Reg. \$10(g)(ii))	Service debtors to revenue ratio – (Total outstanding service debtors / revenue received for services) measured by 30 June	Programme	All	15,56%	27% per annum	27%	27%	27%	27%	27%	n/a	NKPA 5	VDP 9	VIP 5	CWDM 3	PDO 5.7	SDG 16	Input
KPI048	Office of the Municipal Manager	Submission of the revised Risk-Based Audit Plan (RBAP) to the Audit and Performance Audit Committee (APAC)	Number of revised RBAPs submitted to the APAC by 30 June	Programme	All	1	1 per annum	1	1	1	1	1	n/a	NKPA 5	NDP 8	VIP 5	CWDM 3	PDO 5.5	SDG 16	Output
KPI049	Office of the Municipal Manager	Submission of the Auditor General of South Africa (AGSA) Audit Action Plan (AAP) to the APAC	Number of AGSA Audit Action Plans submitted to the APAC by 31 March	Programme	All	1	1 per annum	1	1	1	1	1	n/a	NKPA5	NDP 8	VIP 5	CWDM 3	PDO 5.5	SDG 16	Output



					SFA	5 – God	od Gove	rnance c	and Com	pliance										
IDP Ref No	Directorate	Indicator (Activity / Project / Programme / Key Initiative)	Unit of Measurement	Indicator Type	Wards	Baseline (2021/22)	5-year target	Target 2022/23	Target 2023/24	Target 2024/25	Target 2025/26	Target 2026/27	Outer years 2027 - 2032	NKPA link	NDP link	PSO link	CWDM link	PDO link	SDG link	Delivery Indicator
KPI050	Office of the Municipal Manager	Submission of the revised Strategic Risk Register (SRR) to the Risk Management Committee	Number of revised SRRs submitted to the Risk Management Committee by 30 June	Programme	All	1	1 per annum	1	1	1	1	1	n/a	NKPA 5	NDP 9	VIP 5	CWDM 3	PDO 5.6	SDG 16	Output
KPI051	Corporate Services	Submission of the revised Information and Communication Technology (ICT) Backup Disaster Recovery Plan to the ICT Steering Committee	Number of revised ICT Backup Disaster Recovery Plans submitted to the ICT Steering Committee by 31 March	Programme	All	1	1 per annum	1	1	1	1	1	n/a	NKPA 5	NDP 8	VIP 5	CWDM 3	PDO 5.1	SDG 16	Output
KPI052	Corporate Services	Submission of the revised Strategic ICT Plan to the ICT Steering Committee	Number of revised Strategic ICT Plans submitted to the ICT Steering Committee by 31 March	Programme	All	1	1 per annum	1	1	1	1	1	1	NKPA 5	NDP 9	VIP 5	CWDM 3	PDO 5.2	SDG 16	Output
KPI053	Office of the Municipal Manager	Submission of the draft Integrated Development Plan (IDP) to the Council	Number of draft IDPs submitted to the Council by 31 March	Programme	All	1	1 per annum	1	1	1	1	1	n/a	NKPA 5	NDP 4	VIP 5	CWDM 3	PDO 5.4	SDG 16	Output
KPI054	Office of the Municipal Manager	Submission of the IDP / Budget / SDF time schedule (process plan) to the Council	Number of IDP / Budget / SDF time schedules (process plan) submitted to the Council by 31 August	Programme	All	1	1 per annum	1	1	1	1	1	1	NKPA 5	NDP 4	VIP 5	CWDM 3	PDO 5.4	SDG 16	Output



					SFA :	5 – God	od Gove	rnance c	ınd Com	pliance										
IDP Ref No	Directorate	Indicator (Activity / Project / Programme / Key Initiative)	Unit of Measurement	Indicator Type	Wards	Baseline (2021/22)	5-year target	Target 2022/23	Target 2023/24	Target 2024/25	Target 2025/26	Target 2026/27	Outer years 2027 - 2032	NKPA link	NDP link	PSO link	CWDM link	PDO link	SDG link	Delivery Indicator
KPI055	Infrastructure Services	Submission of the revised Wastewater Master Plan to the Municipal Manager	Number of revised Wastewater Master Plans submitted to the Municipal Manager by 30 June	Programme	All	New KPI	1 per annum	1	1	1	1	1	1	NKPA 5	NDP 4	VIP 5	CWDM 3	PDO 5.4	SDG 16	Output
KPI056	Infrastructure Services	Submission of the revised Electrical Master Plan to the Council	Number of revised Electrical Master Plans submitted to the Council by 30 June	Programme	All	New KPI	1 per annum	n/a	1	1	1	1	1	NKPA 5	NDP 8	VIP 5	CWDM 3	PDO 4.4	SDG 16	Output
KPI057	Corporate Services	Submission of the draft Smart City Framework to the Municipal Manager	Number of draft Smart City Frameworks submitted to the Municipal Manager by 31 May	Key Initiative	All	1	1 per annum	n/a	n/a	1	n/a	n/a	n/a	NKPA 5	NDP 4	VIP 5	CWDM 3	PDO 5.4	SDG 16	Output
KPI058	Corporate Services	Submission of an Integrated Property Maintenance Plan to the Municipal Manager	Number of Integrated Property Maintenance Plans submitted to the Municipal Manager by 30 June	Key Initiative	All	New KPI	1 per annum	1	n/a	n/a	n/a	n/a	n/a	NKPA 5	NDP 4	VIP 5	CWDM 3	PDO 5.4	SDG 16	Output
KPI059	Office of the Municipal Manager	Submission of the revised Communication Policy to the MayCo	Number of revised Communication Policies submitted to the MayCo by 31 May	Key Initiative	All	New KPI	1 per annum	1	1	1	1	1	n/a	NKPA5	NDP 4	VIP 5	CWDM 3	PDO 5.4	SDG 16; 17	Output



					SFA	5 – God	od Gove	rnance c	and Com	pliance										
IDP Ref No	Directorate	Indicator (Activity / Project / Programme / Key Initiative)	Unit of Measurement	Indicator Type	Wards	Baseline (2021/22)	5-year target	Target 2022/23	Target 2023/24	Target 2024/25	Target 2025/26	Target 2026/27	Outer years 2027 - 2032	NKPA link	NDP link	PSO link	CWDM link	PDO link	SDG link	Delivery Indicator
KPI060	Infrastructure	Submission of the updated Comprehensive Integrated Transport Plan (CITP) 2023 - 2028 to the MayCo	Number of updated CITPs 2023 - 2028 submitted to the MayCo by 30 June	Programme	All	1	1 per annum	1	1	1	1	1	n/a	NKPA5	NDP 4	VIP 5	CWDM 3	PDO 5.4	SDG 9; 16	Output
KPI062	Planning and Economic Development	Submission of the draft revised Integrated Zoning Scheme to the MayCo	Number of draft revised Integrated Zoning Schemes submitted to the MayCo by 30 June	Programme	All	1	1 per annum	n/a	1	n/a	1	n/a	n/a	NKPA 11	NDP 4	VIP 5	CWDM 1	PDO 1.3	SDG15	Output

Note: The Five-year Municipal Scorecard will be updated in accordance with the approved Top Layer (TL) Service Delivery and Budget Implementation Plan (SDBIP). The TL SDBIP must be approved by the Executive Mayor within 28 days after the adoption of the Municipal Budget, to be tabled in the Council during May.



CHAPTER 12:

Implementation, Monitoring and Review (1 – year)

The Local Government: Municipal Finance Management Act, 2003 (Act No. 56 of 2003) (MFMA) requires that municipalities prepare a Service Delivery and Budget Implementation Plan (SDBIP) as a strategic financial management tool to ensure that budgetary decisions that are adopted by municipalities for the financial year are aligned with their strategic planning tool, the Integrated Development Plan (IDP). The SDBIP is a contract between Council, administration, and the community. It gives effect to the IDP and budget of the municipality.

The municipal budget shall give effect to the Strategic Focus Areas as contained in the IDP. The Top Layer (TL) Service Delivery and Budget Implementation Plan (SDBIP) shall contain details on the execution of the budget and information on programmes and projects. Quarterly, half-yearly and annual performance reports must also be submitted to the Council as a means to monitor the implementation of the predetermined objectives as contained in the IDP.

The SDBIP is a one-year detailed implementation plan which gives effect to the IDP and Budget of the municipality. It is a contract between the administration, Council and community expressing the goals and objectives set by the Council as quantifiable outcomes that can be implemented by the administration over the next twelve months. This provides the basis of measuring the performance in service delivery against end year targets and implementing budget.

Indicators developed for the Stellenbosch Municipality addresses the Strategic Focus Areas of the municipality. The municipality utilises the one-year TL SDBIP to ensure that it delivers of its service delivery mandate by indicating clear indicators and targets. These indicators also form the basis of the performance plans of the Directors, hence, the Directors are being evaluated on the approved TL SDBIP indicators.

The five necessary components are:

- Monthly projections of revenue to be collected for each month;
- Monthly projections of expenditure (operating and capital) and revenue for each vote;
- Quarterly projections of service delivery targets and performance indicators;
- Ward information for expenditure and service delivery; and
- Detailed capital works plan broken down by ward over three years.

Note: This chapter, the one-year Municipal Scorecard, will be updated in accordance with the approved Top Layer (TL) Service Delivery and Budget Implementation Plan (SDBIP) 2024/25 during June 2024 and, therefore, **is subject to change**. The TL SDBIP 2024/25 must be approved by the Executive Mayor within 28 days after the adoption of the Municipal Budget to be tabled in the Council in May 2024.



12.1 SFA 1 – Valley of Possibility

			SFA 1	– Va	lley of	Possibility							
IDP Ref	Directorate	Indicator (Activity / Project /	Unit of Measurement	Indicator Type	Wards	5-year	Baseline (Actual	Annual Target 2024/25	TOP LAY	Impleme	Delivery a ntation Plar 24/25)		Delivery Indicator
No	Directorate	Programme / Key Initiative)	on Measuremen	Indicat	W	target	result (2022/23)	Announ raiger 2024/20	Q1	Q2	Q3	Q4	Delivery
KPI002	Planning and Economic Development	Review the Economic Development Strategy	Number of Economic Development Strategies reviewed by 31 March	Programme	All	1 per annum	New KPI	1 Economic Development Strategy reviewed by 31 March	n/a	n/a	1	n/a	Output
KPI003	Planning and Economic Development	The number of jobs created through the municipality's local economic development initiatives including capital projects (NKPI Proxy - MSA, Reg. \$10(d))	Number of job opportunities created through the municipality's local economic development initiatives including capital projects by 30 June	Programme	ALL	1 100 per annum	1 449	1 100 job opportunities created through the municipality's local economic development initiatives including capital projects by 30 June	330 (330)	660 (660)	990 (990)	1 100 (1 100)	Output
KPI004	Planning and Economic Development	Submission of Land-use applications to the Municipal Planning Tribunal (MPT) within 120 days from the conclusion of the administrative processing of the application	Percentage of Land-use applications submitted to the MPT within 120 days from the conclusion of the administrative processing of the application	Programme	ALL	75% per annum	100%	75% of land-use applications submitted to the MPT within 120 days from the conclusion of the administrative processing of the application	75%	75%	75%	75%	Output
KPI005	Planning and Economic Development	Provide training opportunities to entrepreneurs and Small, Medium and Micro Enterprises (SMMEs)	Number of quarterly training opportunities provided to entrepreneurs and SMMEs	Programme	All	4 per annum	22	4 quarterly training opportunities provided to entrepreneurs and SMMEs	1 (1)	1 (2)	1 (3)	1 (4)	Output
KPI007	Planning and Economic Development	Submission of the revised Housing Pipeline (document) to the MayCo	Number of revised Housing Pipelines (document) submitted to the MayCo by 31 May	Programme	ALL	1 per annum	1	1 revised Housing Pipeline (document) submitted to the MayCo by 31 May	n/a	n/a	n/a	1	Output



12.2 SFA 2 – Green and Sustainable Valley

			SFA 2 – Gre	en a	nd Su	stainable Vo	alley						
IDP Ref	Directorate	Indicator (Activity / Project /	Unit of Measurement	Indicator Type	Wards	5-year	Baseline (Actual	Annual Target 2024/25		ER: Service nentation Pl			Delivery Indicator
No	Directorale	Programme / Key Initiative)	onii oi measoremeni	Indicat	W	target	result (2022/23)	Annual larger 2024/25	Q1	Q2	Q3	Q4	Delivery
KPI013	Community and Protection Services	Submission of a revised Friends Group Memorandum of Understanding (MOU) to the Municipal Manager	Number of revised Friends Group MOUs submitted to the Municipal Manager by 30 June	Programme	All	l per annum	New KPI	1 revised Friends Group MOU submitted to the Municipal Manager by 30 June	n/a	n/a	n/a	1	Output
KPI014	Planning and Economic Development	Process building plan applications of <500sqm within 30 days after the date of receipt	Percentage of building plan applications of <500sqm processed within 30 days after the date of receipt	Programme	All	60% per annum	42.91%	60% of building plan applications of <500sqm processed within 30 days after the date of receipt	60%	60%	60%	60%	Outcome
KPI016	Infrastructure Services	Reduce organic waste	Percentage of organic waste reduced by 30 June	Programme	All	20% per annum	51.30%	20% of organic waste reduced by 30 June	n/a	n/a	n/a	20%	Output
KPI018	Infrastructure Services	Submission of a Waste Reclaimers Strategy to the Municipal Manager	Number of Waste Reclaimers Strategies submitted to the Municipal Manager by 30 June	Key Initiative	All	1 per annum	New KPI	1 Waste Reclaimers Strategy submitted to the Municipal Manager by 30 June	n/a	n/a	n/a	1	Output
KPI020	Infrastructure Services	Conduct an external audit of the Stellenbosch Municipal Waste Disposal Facilities	Number of external audits of the Stellenbosch Municipal Waste Disposal Facilities conducted by 30 June	Programme	All	l per annum	1	1 external audit of the Stellenbosch Municipal Waste Disposal Facilities conducted by 30 June	n/a	n/a	n/a	1	Output
KPI021	Infrastructure Services	Implementation of identified waste minimisation projects	Number of identified waste minimisation projects implemented by 30 June	Programme	All	2 per annum	2	2 identified waste minimisation projects implemented by 30 June	n/a	n/a	1 (1)	1 (2)	Output



			SFA 2 – Gre	en a	nd Su	stainable V	alley						
IDP Ref	Divantavata	Indicator (Activity / Project /	Unit of Measurement	or Type	Vards	5-year	Baseline (Actual	Annual Toward 2004/25		ER: Service I			Indicator
No	Directorate	Programme / Key Initiative)	unit of Measurement	Indicat	W	target	result (2022/23)	Annual Target 2024/25	Q1	Q2	Q3	Q4	Delivery
KPI022	Infrastructure Services	Wastewater quality measured ito the Department of Water and Sanitation's License Conditions for physical and micro parameters	Percentage of wastewater quality compliance as per the analysis certificate, measured quarterly	Programme	All	70% per annum	46.04%	70% of wastewater quality compliance as per the analysis certificate, measured quarterly	70%	70%	70%	70%	Outcome



12.3 SFA 3 – Safe Valley

			S	FA 3 –	Safe V	alley							
IDP Ref	Directorate	Indicator (Activity / Project /	Unit of Measurement	or Type	Wards	5-year	Baseline (Actual	Applied Terrort 2024/24		YER: Serv mplemen 2024	tation Pla		Indicator
No	Directordie	Programme / Key Initiative)	unii oi measuremeni	Indicator	W	target	result 2022/23	Annual Target 2024/24	Q1	Q2	Q3	Q4	Delivery I
KPI024	Community and Protection Services	Submission of the revised Disaster Management Plan to the Municipal Manager	Number of revised Disaster Management Plans submitted to the Municipal Manager by 31 March	Programme	All	l per annum	1	1 revised Disaster Management Plan submitted to the Municipal Manager by 31 March	n/a	n/a	1	n/a	Output
KPI025	Community and Protection Services	Submission of the revised Safety and Security Strategy to the Municipal Manager	Number of revised Safety and Security Strategies submitted to the Municipal Manager by 30 April	Programme	All	l per annum	1	1 revised Safety and Security Strategy submitted to the Municipal Manager by 30 April	n/a	n/a	n/a	1	Output
KPI026	Community and Protection Services	Submission of the revised Traffic Management Plan to the Municipal Manager	Number of revised Traffic Management Plans submitted to the Municipal Manager by 31 March	Programme	All	l per annum	1	1 revised Traffic Management Plan submitted to the Municipal Manager by 31 March	n/a	n/a	1	n/a	Output



12.4 SFA 4 – Dignified Living

				SFA 4	1 – Digr	nified Living							
IDP Ref		Indicator (Activity / Project /		or Type	sp.	5-year	Baseline (Actual				Delivery an an (SDBIP 2		ndicator
No	Directorate	Programme / Key Initiative)	Unit of Measurement	Indicator Type	Wards	target	result (2022/23)	Annual Target 2024/25	Q1	Q2	Q3	Q4	Delivery Indicator
KPI028	Infrastructure Services	Provision of waterborne toilet facilities in informal settlements as identified by the Department: Integrated Human Settlements	Number of waterborne toilet facilities provided in Informal settlements as identified by the Department: Integrated Human Settlements by 30 June	Programme	All	20 per annum	56	20 waterborne toilet facilities provided in Informal settlements as identified by the Department: Integrated Human Settlements by 30 June	n/a	n/a	n/a	25	Output
KPI029	Infrastructure Services	Limit unaccounted electricity to less than 9% annually {(Number of Electricity Units Purchased and / or Generated - Number of Electricity Units Sold (incl. Free basic electricity)) / Number of Electricity Units Purchased and/or Generated) x 100}	Percentage of average electricity losses, measured by 30 June	Programme	All	<9% per annum	4.24%	<9% of average electricity losses, measured by 30 June	n/a	n/a	n/a	<9%	Outcome
KPI030	Infrastructure Services	Water quality measured quarterly ito the SANS 241 physical and micro parameters	Percentage of water quality level as per the analysis certificate, measured quarterly	Programme	All	90% per annum	94.81%	90% of water quality level as per the analysis certificate, measured quarterly	90%	90%	90%	90%	Outcome
KPI031	Infrastructure Services	Limit unaccounted water to less than 25%	Percentage of average unaccounted water, measured by 30 June	Programme	All	<25% per annum	27.42%	<25% of average unaccounted water, measured by 30 June	n/a	n/a	n/a	<25%	Outcome
KPI032	Financial Services	Registered indigent formal households with access to free basic water (NKPI Proxy - MSA, Reg. \$10(a), (b)	Percentage of registered indigent formal households with access to free basic water, measured quarterly	Programme	All	100% per annum	100%	100% of registered indigent formal households with access to free basic water, measured quarterly	100%	100%	100%	100%	Outcome



				SFA 4	4 – Digr	nified Living							
IDP Ref	Discolous	Indicator (Activity / Project /		or Type	Wards	5-year	Baseline (Actual	A		R: Service entation Pl			ndicator
No	Directorate	Programme / Key Initiative)	Unit of Measurement	Indicator Type	W	target	result (2022/23)	Annual Target 2024/25	Q1	Q2	Q3	Q4	Delivery Indicator
KPI033	Financial Services	Registered indigent formal households with access to free basic electricity provided by the municipality (NKPI Proxy - MSA, Reg. \$10(a), (b)	Percentage of registered indigent formal households with access to free basic electricity provided by the municipality, measured quarterly	Programme	All	100% per annum	100%	100% of registered indigent formal households with access to free basic electricity provided by the municipality, measured quarterly	100%	100%	100%	100%	Outcome
KPI034	Financial Services	Registered indigent formal households with access to free basic refuse removal (NKPI Proxy - MSA, Reg. S10(a), (b)	Percentage of registered indigent formal households with access to free basic refuse removal, measured quarterly	Programme	All	100% per annum	100%	100% of registered indigent formal households with access to free basic refuse removal, measured quarterly	100%	100%	100%	100%	Outcome
KPI035	Financial Services	Registered indigent formal households with access to free basic sanitation (NKPI Proxy - MSA, Reg. \$10(a), (b)	Percentage of registered indigent formal households with access to free basic sanitation, measured quarterly	Programme	All	100% per annum	100%	100% of registered indigent formal households with access to free basic sanitation, measured quarterly	100%	100%	100%	100%	Outcome
KPI036	Financial Services	Formal households with access to water (NKPI Proxy - MSA, Reg. \$10(a))	Number of formal households with access to water, measured quarterly	Programme	All	27 000 per annum	26 895	27 000 formal households with access to water, measured quarterly	27 000 (27 000)	27 000 (27 000)	27 000 (27 000)	27 000 (27 000)	Outcome
KPI037	Financial Services	Formal households with access to electricity (NKPI Proxy - MSA, Reg. \$10(a))	Number of formal households with access to electricity, measured quarterly	Programme	All	27 000 per annum	26 895	27 000 formal households with access to electricity, measured quarterly	27 000 (27 000)	27 000 (27 000)	27 000 (27 000)	27 000 (27 000)	Outcome
KPI038	Financial Services	Formal households with access to refuse removal (NKPI Proxy - MSA, Reg. \$10(a))	Number of formal households with access to refuse removal, measured quarterly	Programme	All	27 000 per annum	26 895	27 000 formal households with access to refuse removal, measured quarterly	27 000 (27 000)	27 000 (27 000)	27 000 (27 000)	27 000 (27 000)	Outcome



	SFA 4 – Dignified Living												
IDP Ref No	Directorate	Indicator (Activity / Project / Programme / Key Initiative)	Unit of Measurement	or Type	s p	5-year	Baseline (Actual		TOP LAYER: Service Delivery and Bud Implementation Plan (SDBIP 2024/2				Indicator
				Indicato	Ward	target	result (2022/23)	Annual Target 2024/25	Q1	Q2	Q3	Q4	Delivery I
KPI039	Financial Services	Formal households with access to sanitation (NKPI Proxy - MSA, Reg. \$10(a))	households with access to	Programme	All	27 000 per annum	26 895	27 000 formal households with access to sanitation, measured quarterly	27 000 (27 000)	27 000 (27 000)	27 000 (27 000)	27 000 (27 000)	Outcome



12.5 SFA 5 – Good Governance and Compliance

			SFA 5 – Go	ood G	overna	nce and Cor	mpliance						
IDP Ref No	Directorate	Indicator (Activity / Project / Programme / Key Initiative)	Unit of Measurement	2 = '	5-year target	Baseline (Actual result 2022/23)	Annual Target 2024/25	TOP LAYER: Service Delivery and Bud Implementation Plan (SDBIP 2024/2				Delivery Indicator	
KPI040	Financial Services	Actual expenditure of the approved Capital Budget for the municipality by 30 June (NKPI - MSA, Reg. S10(c))	Percentage of the approved Capital Budget for the municipality actually spent by 30 June	Programme In	All	90% per annum	84.79%	90% of the approved Capital Budget for the municipality actually spent by 30 June	10%	30%	60%	90%	Input
KPI042	Financial Services	Financial viability measured in terms of the available cash to cover fixed operating expenditure (NKPI Proxy - MSA, Reg. \$10(g)(iii))	Cost coverage as at 30 June annually [(Cash and Cash Equivalents - Unspent Conditional Grants - Overdraft) + Short Term Investment) / Monthly Fixed Operational Expenditure excluding (Depreciation)	Programme	All	2 per annum	4.04	2	n/a	n/a	n/a	2 (months)	Input
KPI043	Financial Services	Achieve an average payment percentage of 96% by 30 June (Gross Debtors Opening Balance + Billed Revenue - Gross Debtors Closing Balance - Bad Debts Written Off) / Billed Revenue x 100	(Gross Debtors Opening Balance + Billed Revenue - Gross Debtors Closing Balance - Bad Debts Written Off) / Billed Revenue x 100	Programme	All	96% per annum	95.06%	96%	n/a	n/a	n/a	96%	Input
KPI044	Office of the Municipal Manager	Employment equity appointments made within the financial year in the three highest levels of management	Percentage of employment equity appointments made within the financial year in the three highest levels of management, measured by 30 June	Programme	All	50% per annum	37.50%	50% of employment equity appointments made within the financial year in the three highest levels of management, measured by 30 June	n/a	n/a	n/a	50%	Output



			SFA 5 – Go	ood G	overna	ınce and Con	npliance						
IDP Ref	Directorate	Indicator (Activity / Project / Programme / Key Initiative)	Unit of Measurement	Indicator Type	Wards	5-year target	Baseline (Actual result	Annual Target 2024/25		TOP LAYER: Service Delivery and Budge Implementation Plan (SDBIP 2024/25)			
NO				Indico	>	larger	2022/23)		Q1	Q2	Q3	Q4	Delivery Indicator
KPI045	Corporate Services	The percentage of the payroll budget spent on implementing the Municipal Workplace Skills Plan (NKPI Proxy- MSA, Reg. S10(f))	Percentage of the municipality's payroll budget actually spent on implementing its Workplace Skills Plan ((Total Actual Training Expenditure / Total Annual payroll Budget) x 100), measured by 30 June	Programme	All	0.20% per annum	0.89%	0.20% of the municipality's payroll budget actually spent on implementing its Workplace Skills Plan ((Total Actual Training Expenditure / Total Annual payroll Budget) x 100), measured by 30 June	n/a	n/a	n/a	0.20%	Input
KPI046	Financial Services	Financial viability measured in terms of the municipality's ability to meet its service debt obligations (NKPI Proxy - MSA, Reg. \$10(g)(i))	Debt coverage ratio ((Total operating revenue - operating grants received) / (Debt service payments due within the year)) measured by 30 June	Programme	All	15% per annum	33.22%	15%	n/a	n/a	n/a	15%	Input
KPI047	Financial Services	Financial viability measured in terms of the outstanding service debtors (NKPI Proxy - MSA, Reg. S10(g)(ii))	Service debtors to revenue ratio – (Total outstanding service debtors / revenue received for services) measured by 30 June	Programme	All	27% per annum	30%	27%	n/a	n/a	n/a	27%	Input
KPI048	Office of the Municipal Manager	Submission of the revised Risk- Based Audit Plan (RBAP) to the Audit and Performance Audit Committee (APAC)	Number of revised RBAPs submitted to the APAC by 30 June	Programme	All	l per annum	1	1 revised RBAP submitted to the APAC by 30 June	n/a	n/a	n/a	1	Output
KPI049	Office of the Municipal Manager	Submission of the Auditor General of South Africa (AGSA) Audit Action Plan (AAP) to the APAC	Number of AGSA Audit Action Plans submitted to the APAC by 31 March	Programme	All	l per annum	1	1 AGSA Audit Action Plan submitted to the APAC by 31 March	n/a	n/a	1	n/a	Output
KPI050	Office of the Municipal Manager	Submission of the revised Strategic Risk Register (SRR) to the Risk Management Committee	Number of revised SRRs submitted to the Risk Management Committee by 30 June	Programme	All	l per annum	1	1 revised SRR submitted to the Risk Management Committee by 30 June	n/a	n/a	n/a	1	Output



			SFA 5 – Go	ood G	overna	nce and Cor	mpliance						
IDP Ref	Directorate	Indicator (Activity / Project / Programme / Key Initiative)	Unit of Measurement	Indicator Type	Wards	5-year target		Annual Target 2024/25		nd Budget 2024/25)	Delivery		
No		rrogramme / Rey minumer		Indice	3	idigei	2022/23)		Q1	Q2	Q3	Q4	De
KPI051	Corporate Services	Submission of the revised Information and Communication Technology (ICT) Backup Disaster Recovery Plan to the ICT Steering Committee	Number of revised ICT Backup Disaster Recovery Plans submitted to the ICT Steering Committee by 31 March	Programme	All	1 per annum	1	1 revised ICT Backup Disaster Recovery Plan submitted to the ICT Steering Committee by 31 March	n/a	n/a	1	n/a	Output
KPI052	Corporate Services	Submission of the revised Strategic ICT Plan to the ICT Steering Committee	Number of revised Strategic ICT Plans submitted to the ICT Steering Committee by 31 March	Programme	All	1 per annum	1	1 revised Strategic ICT Plan submitted to the ICT Steering Committee by 31 March	n/a	n/a	1	n/a	Output
KPI053	Office of the Municipal Manager	Submission of the draft Integrated Development Plan (IDP) to the Council	Number of draft IDPs submitted to the Council by 31 March	Programme	All	1 per annum	1	1 draft IDP submitted to the Council by 31 March	n/a	n/a	1	n/a	Output
KPI054	Office of the Municipal Manager	Submission of the IDP / Budget / SDF time schedule (process plan) to the Council	Number of IDP / Budget / SDF time schedules (process plan) submitted to the Council by 31 August	Programme	All	1 per annum	1	1 IDP / Budget / SDF time schedule (process plan) submitted to the Council by 31 August	1	n/a	n/a	n/a	Output
KPI055	Infrastructure Services	Submission of the revised Wastewater Master Plan to the Municipal Manager	Number of revised Wastewater Master Plans submitted to the Municipal Manager by 30 June	Programme	All	1 per annum	0	1 revised Wastewater Master Plan submitted to the Municipal Manager by 30 June	n/a	n/a	n/a	1	Output
KPI056	Infrastructure Services	Submission of the revised Electrical Master Plan to the Council	Number of revised Electrical Master Plans submitted to the Council by 30 June	Key Initiative	All	1 per annum	New KPI	1 revised Electrical Master Plan submitted to the Council by 30 June	n/a	n/a	n/a	1	Output
KPI057	Corporate Services	Submission of the draft Smart City Framework to the Municipal Manager	Number of draft Smart City Frameworks submitted to the Municipal Manager by 31 May	Key Initiative	All	l per annum	New KPI	1 draft Smart City Framework submitted to the Municipal Manager by 31 May	n/a	n/a	1	n/a	Output



			SFA 5 – G	ood G	overna	nce and Cor	mpliance						
IDP Ref	Directorate	Indicator (Activity / Project / Programme / Key Initiative)	Unit of Measurement	lor Type	Wards	5-year	Baseline (Actual result 2022/23)	Annual Target 2024/25	TOP LAYER: Service Delivery and Budge Implementation Plan (SDBIP 2024/25)				
No				Indicato	×	target			Q1	Q2	Q3	Q4	Delivery
KPI059	Office of the Municipal Manager	Submission of the revised Communication Policy to the MayCo	Number of revised Communication Policies submitted to the MayCo by 31 May	Programme	All	1 per annum	New KPI	1 revised Communication Policy submitted to the MayCo by 31 May	n/a	n/a	n/a	1	Output
KPI060	Infrastructure Services	Submission of the updated Comprehensive Integrated Transport Plan (CITP) 2023 - 2028 to the MayCo	Number of updated CITPs 2023 - 2028 submitted to the MayCo by 30 June	Programme	All	1 per annum	1	1 updated CITP 2023 - 2028 submitted to the MayCo by 30 June	n/a	n/a	n/a	1	Output

